
## AMENDED AND SECOND REVIEW BERGRIVIER MUNICIPALITY

(FOURTH GENERATION)

#### **INTEGRATED DEVELOPMENT PLAN**

2017 - 2022



#### Contents

EXECUT	IVE SUMMARY	17
INTRO	DUCTION	17
OVER\	/IEW OF THE CHAPTERS CONTAINED IN THE INTEGRATED DEVELOPMENT PLAN	19
СНА	PTER 1: Purpose of the IDP	19
СНА	PTER 2: Vision, Mission, Strategic Goals, Strategic Objectives and Values	19
CHA	PTER 3: Alignment: International, National, Provincial and District levels	2
CHA	PTER 4: 'Baseline' – A Situational Analysis	3
CHA	PTER 5: The process of public participation	5
		7
		7
_		_
2017 – 2	2022	14
THE FOL	JRTH GENERATION INTEGRATED DEVELOPMENT PLAN	15
1.1	LEGAL FRAMEWORK	16
1.1.1	1 THE CONSTITUTION	16
1.1.2	2 THE MUNICIPAL SYSTEMS ACT	17
1.1.3	THE MUNICIPAL PLANNING AND PERFORMANCE MANAGEMENT REGULATIONS	19
1.1.4	4 MUNICIPAL FINANCE MANAGEMENT ACT (MFMA)	21
1.2	THE FORMAT OF THE FOURTH GENERATION IDP	22
CHAPTE	R 2: VISION, STRATEGIC GOALS, STRATEGIC OBJECTIVES AND VALUES OF BERGRIVIE	R
MUNICI	PALITY	<b>2</b> 3
2.1	INTRODUCTION: VISION, MISSION AND STRATEGIC OBJECTIVES: 2017 - 2022	24
2.2	VISION AND MISSION	25
2.3	CORE VALUES	25
2.4	DEVELOPMENT PRIORITIES	25
2.5	STRATEGIC GOALS AND OBJECTIVES	26
2.5.1	Strategic Goal 1: Strengthen Financial Sustainability and further enhancing Good Governance	26
2.5.2	CHAPTER 1: Purpose of the IDP CHAPTER 3: Alignment: International, National, Provincial and District levels CHAPTER 3: Alignment: International, National, Provincial and District levels CHAPTER 3: Alignment: International, National, Provincial and District levels CHAPTER 3: Alignment: International, National, Provincial and District levels CHAPTER 3: Alignment: International, National, Provincial and District levels CHAPTER 5: The process of public participation CHAPTER 6: Needs Identified through Public Participation Process CHAPTER 6: Needs Identified through Public Participation Process CHAPTER 7: Ward Plans CHAPTER 8: Sector Plans and other Frameworks CHAPTER 9: Municipal Programmes linked to Strategic Goals CHAPTER 10: The Alignment of the IDP with the Budget CHAPTER 11: PERFORMANCE MANAGEMENT 13  ART II: CHAPTER 1- THE PURPOSE OF THE INTEGRATED DEVELOPMENT PLAN FOR THE PERIOD DIT - 2022 14  HE FOURTH GENERATION INTEGRATED DEVELOPMENT PLAN 1.1. LEGAL FRAMEWORK 1.1.1 THE CONSTITUTION 1.1.2 THE MUNICIPAL SYSTEMS ACT 1.1.3 THE MUNICIPAL PLANNING AND PERFORMANCE MANAGEMENT REGULATIONS 1.9  1.1.4 MUNICIPAL FINANCE MANAGEMENT ACT (MFMA) 2.1  THE FORMAT OF THE FOURTH GENERATION IDP 2.2  HAPTER 2: VISION, STRATEGIC GOALS, STRATEGIC OBJECTIVES AND VALUES OF BERGRIVIER UNICIPALITY 2.1 INTRODUCTION: VISION, MISSION AND STRATEGIC OBJECTIVES: 2017 - 2022 2.2 VISION AND MISSION 2.5  CORE VALUES 2.5 STRATEGIC GOALS AND OBJECTIVES 2.5 STRATEGIC GOALS AND OBJECTIVES 2.6 STRATEGIC GOALS AND OBJECTIVES 2.7 STRATEGIC GOALS AND OBJECTIVES 2.8 STRATEGIC GOALS AND OBJECTIVES 2.9 STRATEGIC GOALS AND OBJECTIVES 2.9 STRATEGIC GOALS AND OBJECTIVES 2.9 STRATEGIC GOALS AND OBJECTIVES 2.1 STRATEGIC GOALS AND OBJECTIVES 2.2 STRATEGIC GOALS AND OBJECTIVES	
2.5.3		
		29
2.5.5	Strategic Goal 5: A sustainable, inclusive and integrated living environment	29
CHAPTE	R 3: ALIGNMENT WITH INTERNATIONAL, NATIONAL, PROVINCIAL AND DISTRICT	
FRAME	NORKS	31
3.1	INTEGRATION WITH INTERNATIONAL, NATIONAL AND PROVINCIAL SECTOR DEPARTMENT	
PROGI	RAMMES	32
3 1 1	I GLOBAL PLANNING FRAMEWORK	32

	B PROVINCIAL PLANNING FRAMEWORK	35 40
3.1.4	DISTRICT FRAMEWORK	47
3.1.5	A SUMMARY OF THE ALIGNMENT OF THE VARIOUS SPHERES' STRATEGIC GOALS	48
3.2	INTEGRATION OF NATIONAL AND PROVINCIAL SECTOR DEPARTMENT PROGRAMMES	49
3.3 LAWS		SY-
СНАРТЕ	R 4: BASELINE – SITUATIONAL ANALYSIS	64
4.1	GEOGRAPHIC OVERVIEW	65
4.2	WARD DELIMITATION	65
4.3	SITUATIONAL ANALYSIS	67
4.3.1	PURPOSE OF SITUATION ANALYSIS	67
4.3.2	DEMOGRAPHIC PROFILE	67
4.3.3	SOCIAL PROFILE	79
4.3.4	THE LOCAL ECONOMY	101
4.3.5	STATUS QUO OF BULK INFRASTRUCTURE AND ACCESS TO BASIC SERVICES	110
4.3.6	5 HOUSING	125
4.4	THE NATURAL ENVIRONMENT	128
4.4.1	BIODIVERSITY	129
3.1.4 DISTRICT FRAMEWORK 3.1.5 A SUMMARY OF THE ALIGNMENT OF THE VARIOUS SPHERES' STRATEGIC GOALS 3.2 INTEGRATION OF NATIONAL AND PROVINCIAL SECTOR DEPARTMENT PROGRAMMES 3.3 ALIGNMENT BETWEEN MUNICIPAL SECTOR PLANS, FRAMEWORKS, PROGRAMMES AND BY-LAWS 63 3.4 ALIGNMENT BETWEEN MUNICIPAL SECTOR PLANS, FRAMEWORKS, PROGRAMMES AND BY-LAWS 63 3.6 CHAPTER 4: BASELINE – SITUATIONAL ANALYSIS 4.1 GEOGRAPHIC OVERVIEW 4.2 WARD DELIMITATION 4.3 SITUATIONAL ANALYSIS 4.3.1 PURPOSE OF SITUATION ANALYSIS 4.3.2 DEMOGRAPHIC PROFILE 4.3.3 SOCIAL PROFILE 4.3.3 SOCIAL PROFILE 4.3.4 THE LOCAL ECONOMY 4.3.5 STATUS QUO OF BULK INFRASTRUCTURE AND ACCESS TO BASIC SERVICES 4.3.6 HOUSING 4.4 THE NATURAL ENVIRONMENT 4.4.1 BIODIVERSITY 4.4.2 CLIMATE CHANGE 4.4.3 COASTAL MANAGEMENT 4.4.4 AIR QUALITY 4.5 BERGRIVIER IN SUMMARY 2. CHAPTER 5: THE PROCESS OF PUBLIC PARTICIPATION IN DRAFTING THE FOURTH GENERATION OPP 5.1 IDP REVIEW PROCESS 5.1.1 PUBLIC PARTICIPATION MECHANISMS AND PROCEDURES 5.1.2 TIME SCHEDULE OF KEY DEADLINES (PROCESS PLAN) 5.1.3 MECHANISMS FOR PUBLIC PARTICIPATION 5.1.1 MECHANISMS FOR PUBLIC PARTICIPATION 6.1.1 DEVELOPMENTAL NEEDS IDENTIFIED THROUGH PUBLIC PARTICIPATION PROCESS 6.1 INTRODUCTION 6.1.1 DEVELOPMENTAL NEEDS IDENTIFIED THROUGH PUBLIC PARTICIPATION 6.1.2 PROJECTS IDENTIFIED BY THE WARD COMMITTEES 6.1.3 SUMMARY OF STRATEGIC SESSION OF COUNCIL HELD ON 23 NOVEMBER 2016 6.1.4 IDP FORUM ENGAGEMENT 20 PURPOSE OF WARD PLANS 20 WARD COMMITTEE MEMBERS 20 WARD COMMITTEE MEMBERS	132	
4.4.3	COASTAL MANAGEMENT	132
4.4.4	AIR QUALITY	136
4.5	BERGRIVIER IN SUMMARY	136
CHAPTE IDP	R 5: THE PROCESS OF PUBLIC PARTICIPATION IN DRAFTING THE FOURTH GENERATION	ON
CHAPTE IDP 5.1	R 5: THE PROCESS OF PUBLIC PARTICIPATION IN DRAFTING THE FOURTH GENERATION IN DRAFTING THE FOURTH FO	ON 138
CHAPTE IDP 5.1 5.1.1	IDP REVIEW PROCESS  PUBLIC PARTICIPATION IN DRAFTING THE FOURTH GENERATION IN DRAFTING THE FOURTH FOURTH FOURTH GENERATION IN DRAFTING THE FOURTH FOURTH FOURTH FOURTH FOURTH FO	ON 138 139
CHAPTE IDP 5.1 5.1.2	IDP REVIEW PROCESS  PUBLIC PARTICIPATION IN DRAFTING THE FOURTH GENERATION IN DRAFTING THE FOURTH FOURTH FOURTH GENERATION IN DRAFTING THE FOURTH FOURTH FOURTH FOURTH FOURTH FO	ON 138 139
CHAPTE IDP 5.1 5.1.2 5.1.3	IDP REVIEW PROCESS  PUBLIC PARTICIPATION IN DRAFTING THE FOURTH GENERATION IN PROCEDURES  TIME SCHEDULE OF KEY DEADLINES (PROCESS PLAN)  MECHANISMS FOR PUBLIC PARTICIPATION	ON 138 139 139
CHAPTE  5.1  5.1.2  5.1.3  CHAPTE	IDP REVIEW PROCESS  PUBLIC PARTICIPATION IN DRAFTING THE FOURTH GENERATION IN PROCEDURES  TIME SCHEDULE OF KEY DEADLINES (PROCESS PLAN)  MECHANISMS FOR PUBLIC PARTICIPATION  R 6: COMMUNITY NEEDS IDENTIFIED THROUGH PUBLIC PARTICIPATION PROCESS	ON 138 139 139 139 140
CHAPTE IDP 5.1 5.1.2 5.1.3 CHAPTE 6.1	IDP REVIEW PROCESS  PUBLIC PARTICIPATION IN DRAFTING THE FOURTH GENERATION IN PROCEDURES TIME SCHEDULE OF KEY DEADLINES (PROCESS PLAN) MECHANISMS FOR PUBLIC PARTICIPATION  R 6: COMMUNITY NEEDS IDENTIFIED THROUGH PUBLIC PARTICIPATION PROCESS INTRODUCTION	ON 138 139 139 139 140 148
CHAPTE 5.1. 5.1.2 5.1.3 CHAPTE 6.1.	IDP REVIEW PROCESS  PUBLIC PARTICIPATION IN DRAFTING THE FOURTH GENERATION IN PROCEDURES TIME SCHEDULE OF KEY DEADLINES (PROCESS PLAN) MECHANISMS FOR PUBLIC PARTICIPATION  R 6: COMMUNITY NEEDS IDENTIFIED THROUGH PUBLIC PARTICIPATION PROCESS INTRODUCTION DEVELOPMENTAL NEEDS IDENTIFIED THROUGH PUBLIC PARTICIPATION	ON 138 139 139 140 148 149
CHAPTE 5.1. 5.1.3 5.1.3 CHAPTE 6.1 6.1.3	IDP REVIEW PROCESS  PUBLIC PARTICIPATION IN DRAFTING THE FOURTH GENERATION  TIME SCHEDULE OF KEY DEADLINES (PROCESS PLAN)  MECHANISMS FOR PUBLIC PARTICIPATION  R 6: COMMUNITY NEEDS IDENTIFIED THROUGH PUBLIC PARTICIPATION PROCESS  INTRODUCTION  DEVELOPMENTAL NEEDS IDENTIFIED THROUGH PUBLIC PARTICIPATION  PROJECTS IDENTIFIED BY THE WARD COMMITTEES	ON 138 139 139 140 148 149
CHAPTE  5.1. 5.1.2 5.1.3 CHAPTE  6.1 6.1.2 6.1.3	IDP REVIEW PROCESS  PUBLIC PARTICIPATION MECHANISMS AND PROCEDURES TIME SCHEDULE OF KEY DEADLINES (PROCESS PLAN) MECHANISMS FOR PUBLIC PARTICIPATION  R 6: COMMUNITY NEEDS IDENTIFIED THROUGH PUBLIC PARTICIPATION PROCESS  INTRODUCTION DEVELOPMENTAL NEEDS IDENTIFIED THROUGH PUBLIC PARTICIPATION PROJECTS IDENTIFIED BY THE WARD COMMITTEES SUMMARY OF STRATEGIC SESSION OF COUNCIL HELD ON 23 NOVEMBER 2016	ON 138 139 139 140 148 149 149
CHAPTE 5.1.2 5.1.3 5.1.3 CHAPTE 6.1 6.1.3 6.1.4	IDP REVIEW PROCESS  PUBLIC PARTICIPATION IN DRAFTING THE FOURTH GENERATION IN PROCESS  TIME SCHEDULE OF KEY DEADLINES (PROCESS PLAN)  MECHANISMS FOR PUBLIC PARTICIPATION  R 6: COMMUNITY NEEDS IDENTIFIED THROUGH PUBLIC PARTICIPATION PROCESS  INTRODUCTION  DEVELOPMENTAL NEEDS IDENTIFIED THROUGH PUBLIC PARTICIPATION  PROJECTS IDENTIFIED BY THE WARD COMMITTEES  SUMMARY OF STRATEGIC SESSION OF COUNCIL HELD ON 23 NOVEMBER 2016  IDP FORUM ENGAGEMENT	ON 138 139 139 140 148 149 149 244 246
CHAPTE 5.1.2 5.1.3 5.1.3 CHAPTE 6.1 6.1.3 6.1.4	IDP REVIEW PROCESS  PUBLIC PARTICIPATION IN DRAFTING THE FOURTH GENERATION  TIME SCHEDULE OF KEY DEADLINES (PROCESS PLAN)  MECHANISMS FOR PUBLIC PARTICIPATION  R 6: COMMUNITY NEEDS IDENTIFIED THROUGH PUBLIC PARTICIPATION PROCESS  INTRODUCTION  DEVELOPMENTAL NEEDS IDENTIFIED THROUGH PUBLIC PARTICIPATION  PROJECTS IDENTIFIED BY THE WARD COMMITTEES  SUMMARY OF STRATEGIC SESSION OF COUNCIL HELD ON 23 NOVEMBER 2016  IDP FORUM ENGAGEMENT  CHAPTER 7 – WARD 1 – WARD PLAN	ON 138 139 139 140 148 149 149 244 246 250
CHAPTE 5.1.2 5.1.3 5.1.3 CHAPTE 6.1 6.1.3 6.1.4 PART III	IDP REVIEW PROCESS  PUBLIC PARTICIPATION IN DRAFTING THE FOURTH GENERATION  TIME SCHEDULE OF KEY DEADLINES (PROCESS PLAN)  MECHANISMS FOR PUBLIC PARTICIPATION  R 6: COMMUNITY NEEDS IDENTIFIED THROUGH PUBLIC PARTICIPATION PROCESS  INTRODUCTION  DEVELOPMENTAL NEEDS IDENTIFIED THROUGH PUBLIC PARTICIPATION  PROJECTS IDENTIFIED BY THE WARD COMMITTEES  SUMMARY OF STRATEGIC SESSION OF COUNCIL HELD ON 23 NOVEMBER 2016  IDP FORUM ENGAGEMENT  CHAPTER 7 — WARD 1 — WARD PLAN  PURPOSE OF WARD PLANS	138 139 139 140 148 149 149 244 246 250 252
CHAPTE IDP  5.1 5.1.3 5.1.3 CHAPTE  6.1 6.1.3 6.1.4 PART III	IDP REVIEW PROCESS PUBLIC PARTICIPATION IN DRAFTING THE FOURTH GENERATION IN PROCEDURES TIME SCHEDULE OF KEY DEADLINES (PROCESS PLAN) MECHANISMS FOR PUBLIC PARTICIPATION  R 6: COMMUNITY NEEDS IDENTIFIED THROUGH PUBLIC PARTICIPATION PROCESS INTRODUCTION DEVELOPMENTAL NEEDS IDENTIFIED THROUGH PUBLIC PARTICIPATION PROJECTS IDENTIFIED BY THE WARD COMMITTEES SUMMARY OF STRATEGIC SESSION OF COUNCIL HELD ON 23 NOVEMBER 2016 IDP FORUM ENGAGEMENT CHAPTER 7 – WARD 1 – WARD PLAN PURPOSE OF WARD PLANS WARD COMMITTEE MEMBERS	ON 138 139 139 140 148 149 149 244 246 250 252 254

7.1.3.	2 Demographic Profile ulation & Household	<b>258</b> 258
· ·	ulation Groups	259
-	ployment	260
7.1.3.	3 Social Profile	261
Edu	cation and Skills	261
Hea	lth	261
7.1.3.	4 Access to Municipal Services	262
7.1.4	INFRASTRUCTURE DEVELOPED and/or MUNICIPAL SERVICES DELIVERED IN W	/ARD 1 &
WARD 2	2 COMBINED	263
7.1.4.	1 Access to Basic Services	263
7.1.4.	2 Capital spend on bulk infrastructure	264
7.1.4.	3 Housing applicants	264
7.1.4.	4 Libraries	265
7.1.4.	5 Museums	266
7.1.4.	6 Sport Development	266
7.1.4.	7 Law enforcement	266
7.1.5	TOWN PLANNING	266
7.1.5.2	1 Spatial Planning	267
7.1.5.	2 Land Use Management	267
7.1.5.	3 Change Detection	268
7.1.5.	4 Development priorities	269
7.1.6	LOCAL ECONOMIC DEVELOPMENT	269
7.1.7	BERGRIVIER TOURISM	270
7.1.8	CLIMATE CHANGE AND BIODIVERSITY	270
7.1.9	NEEDS IDENTIFIED BY WARD 1 FOR THE FOURTH GENERATION IDP	271
7.1.10	BUDGET & CAPITAL PROGRAMME: 2017/18 – 2019/2020	274
7.1.11	EMERGENCY NUMBERS AND OTHER CONTACT DETAILS	277
PART III	I: CHAPTER 7 – WARD PLANS – WARD 2	279
7.2.1	PURPOSE OF WARD PLANS	281
7.2.2	WARD COMMITTEE MEMBERS	282
7.2.3	PROFILE OF WARD 2	283
7.2.3.1		283
7.2.3.		285
	ulation & Household	285

Indigent Households Population Groups Employment		
<b>7.2.3.</b> 3 Educ Heal	cation and Skills	<b>288</b> 288 289
7.2.3.4	Access to Municipal Services	289
7.2.4	INFRASTRUCTURE DEVELOPED and/or MUNICIPAL SERVICES DELIVERED IN WARD 2	291
7.2.4.1	Access to Basic Services	291
7.2.4.2	2 Capital spend on bulk infrastructure	291
7.2.4.3	3 Housing applicants	292
7.2.4.4	1 Libraries	292
7.2.4.5	Sport Development	293
7.2.4.6	5 Law enforcement	293
7.2.5	TOWN PLANNING	294
7.2.5.1	Spatial Planning	294
7.2.5.2 Land Use Management		294
7.2.5.3 Change Detection		295
7.2.5.4	Development priorities	296
7.2.6	LOCAL ECONOMIC DEVELOPMENT	296
7.2.7	BERGRIVIER TOURISM	297
7.2.8	CLIMATE CHANGE AND BIODIVERSITY	298
7.2.9	NEEDS IDENTIFIED BY WARD 2 FOR THE FOURTH GENERATION IDP	298
7.2.10	BUDGET & CAPITAL PROGRAMME: 2017/18 – 2019/2020	301
7.2.11	EMERGENCY NUMBERS AND OTHER CONTACT DETAILS	305
PART III	: CHAPTER 7 – WARD PLANS – WARD 3	306
7.3.1	PURPOSE OF WARD PLANS	308
7.3.2	WARD COMMITTEE MEMBERS	309
7.3.3	PROFILE OF WARD 3	310
7.3.3.1	Geographical Description of Ward 3	310
Indig Popi	Demographic Profile ulation and Household gent Households ulation Groups bloyment	311 311 312 312 313

<b>7.3.3.3</b> Educ Heal	cation and Skills	<b>314</b> 314 314
7.3.3.4	Access to Municipal Services	316
7.3.4	INFRASTRUCTURE DEVELOPED and/or MUNICIPAL SERVICES DELIVERED IN WARD 3	317
7.3.4.1	Access to Basic Services	317
7.3.4.2	2 Capital spend on bulk infrastructure	318
7.3.4.3	B Housing applicants	318
7.3.4.4	1 Libraries	319
7.3.4.5	5 Museums	319
7.3.4.6	Sport Development	320
7.3.4.7	Zero Law enforcement	320
7.3.5	Town Planning	320
7.3.5.1	. Spatial Planning	321
7.3.5.2	2 Land Use Management	321
7.3.5.3	3 Change Detection	322
7.3.5.4	Development Priorities	323
7.3.6	LOCAL ECONOMIC DEVELOPMENT	323
7.3.7	BERGRIVIER TOURISM	324
7.3.8	CLIMATE CHANGE AND BIODIVERSITY	324
7.3.9	NEEDS IDENTIFIED BY WARD 3 FOR THE FOURTH GENERATION IDP	325
7.3.10	BUDGET & CAPITAL PROGRAMME: 2017/18 – 2019/2020	327
7.3.11	EMERGENCY NUMBERS AND OTHER CONTACT DETAILS	330
PART III	: CHAPTER 7 – WARD PLANS – WARD 4	331
7.4.1	PURPOSE OF WARD PLANS	332
7.4.2	WARD COMMITTEE MEMBERS	334
7.4.3	PROFILE OF WARD 4	335
7.4.3.1	Geographical Description of Ward 4	335
Indig Popu	Demographic Profile  ulation & Household  gent Households  ulation Groups  loyment	336 336 337 338 339
<b>7.4.3.3</b> Educ	S Social Profile cation and Skills	<b>340</b> 340

Н	ealth		341
7.4.	3.4	Access to Municipal Services	341
7.4.4	//	IFRASTRUCTURE DEVELOPED and/or MUNICIPAL SERVICES DELIVERED IN WARD 4	343
7.4.	4.1	Access to Basic Services	343
7.4.	4.2	Capital spend on bulk infrastructure	343
7.4.	4.3	Housing applicants	344
7.4.	4.4	Libraries	344
7.4.	4.5	Sport Development	345
7.4.	4.6	Law enforcement	345
7.4.5	T	OWN PLANNING	346
7.4.	5.1	Spatial Planning	346
7.4.	5.2	Land Use Management	346
7.4.	5.3	Change Detection	347
7.4.	5.4	Development Priorities	348
7.6	LOC	AL ECONOMIC DEVELOPMENT	348
7.7	BER	GRIVIER TOURISM	349
7.8	CLIN	MATE CHANGE AND BIODIVERSITY	349
7.9	NEE	DS IDENTIFIED BY WARD 4 for the FOURTH GENERATION IDP	350
7.10	BUE	OGET & CAPITAL PROGRAMME: 2017/18 – 2019/2020	353
7.11	EME	RGENCY NUMBERS AND OTHER CONTACT DETAILS	357
PART	III: C	HAPTER 7 – WARD PLANS – WARD 5	358
7.5.1	P	URPOSE	360
7.5.2	и	VARD COMMITTEE MEMBERS	361
7.5.3	P	ROFILE OF WARD 5	362
7.5.		Geographical Description of Ward 5	362
7.5.		Demographic Profile	363
		ion and Household	363
In	digen	t Households	364
	-	ion Groups	365
Eı	mploy	ment	366
7.5.	3.3	Social Profile	367
		on and Skills	367
Н	ealth		367
7.5.	3.4	Access to Municipal Services	368

7.5.4	NFRASTRUCTURE DEVELOPED AND/OR MUNICIPAL SERVICES DELIVERED	IN WARD 5370
7.5.4.	Access to Basic Services	370
7.5.4.	Capital spend on bulk infrastructure	370
7.5.4.	Housing applicants	371
7.5.4.	Libraries	371
7.5.4.	Sport Development	371
7.5.4.	Law enforcement	372
7.5.5	Town Planning	372
7.5.5.	Planning Applications	372
7.5.5.		372
	Change Detection	
7.5.5.	Development Priorities	374
7.5.6	LOCAL ECONOMIC DEVELOPMENT	374
7.5.7	BERGRIVIER TOURISM	375
7.5.8	CLIMATE CHANGE AND BIODIVERSITY	376
7.5.9	NEEDS IDENTIFIED BY Ward 5 FOR THE FOURTH GENERATION IDP	376
7.5.10	BUDGET & CAPITAL PROGRAMME: 2017/18 – 2019/2020	379
7.5.11	EMERGENCY NUMBERS AND OTHER CONTACT DETAILS	381
PART III	CHAPTER 7 – WARD PLANS – WARD 6	382
7.6.1	PURPOSE OF WARD PLAN	384
7.6.2	WARD COMMITTEE MEMBERS	385
7.6.3	PROFILE OF WARD 6	386
7.6.3.	Geographical Description of Ward 6	386
7.6.3.	Demographic Profile	387
Pop	ation & Household	387
	nt Households	388
•	ation Groups	388
Emp	yment	390
7.6.3.	Social Profile	391
	tion and Skills	391
Hea		391
7.6.3.	Access to Municipal Services	392
7.6.4	NFRASTRUCTURE DEVELOPED AND/OR MUNICIPAL SERVICES DELIVERED	
7.6.		394
7.6.	·	394
7.6.	5	395
7.6.	4 Libraries	395

7.6.4 7.6.4	·	395 396
7.6.5	TOWN PLANNING	396
7.6.5.1	Spatial Planning	396
7.6.5.2		397
7.6.5.2	· ·	398
7.6.5.3	B Development Priorities	399
7.6.6	LOCAL ECONOMIC DEVELOPMENT	<b>39</b> 9
7.6.7	BERGRIVIER TOURISM	400
7.6.8	CLIMATE CHANGE AND BIODIVERSITY	400
7.6.9	NEEDS IDENTIFIED BY WARD 6 FOR THE FOURTH GENERATION IDP	401
7.6.10	BUDGET & CAPITAL PROGRAMME: 2017/18 – 2019/2020	404
7.6.7	EMERGENCY NUMBERS AND OTHER CONTACT DETAILS	407
PART III:	CHAPTER 7 – WARD PLANS – WARD 7	408
7.7.1	PURPOSE OF WARD PLAN	410
7.7.2	WARD COMMITTEE MEMBERS	411
7.7.3	PROFILE OF WARD 7	412
7.7.3.1	Geographical Description of Ward 7	412
7.7.3.2	2 Demographic Profile	413
Popu	ulation & Household	413
_	gent Households	414
•	ılation Groups	415
Empl	loyment status	416
7.7.3.3	Social Profile	417
Educ	ration and Skills	417
Heal	th	417
7.7.3.4	Access to Municipal Services	418
7.7.4	INFRASTRUCTURE DEVELOPED AND/OR MUNICIPAL SERVICES DELIVERED I	N WARD 7420
7.7.4	Access to Basic Services	420
7.7.4	Capital spend on bulk infrastructure	420
7.7.4	5 11	421
7.7.4		421
7.7.4		421
7.7.4	·	422
7.7.4		422
7.7.5	TOWN PLANNING	422
7.7.5.1	Spatial Planning	422

7.7.5.	2 Land Use Management	423
7.7.5.	3 Change Detection	424
7.7.5.	4 Development Priorities	425
7.7.6 LOCAL ECONOMIC DEVELOPMENT		425
7.7.7 BERGRIVIER TOURISM		426
7.7.8	CLIMATE CHANGE AND BIODIVERSITY	426
7.7.9	NEEDS IDENTIFIED BY WARD 7 FOR THE FOURTH GENERATION IDP	427
7.7.10	BUDGET & CAPITAL PROGRAMME: 2017/18 – 2019/2020	430
7.7.11	EMERGENCY NUMBERS AND OTHER CONTACT DETAILS	433
PART I	: CHAPTER 8: THE MUNICIPALITY AS THE ENABLER IN IMPLEMENTING THE IDP – SEC	TOR
PLANS A	AND FRAMEWORKS	434
8.1	INTRODUCTION	435
8.2	COMPOSITION OF THE MUNICIPALITY	435
8.2.	1 POLITICAL STRUCTURES	435
8.2.	2 THE ADMINISTRATION	438
8.2.	3 COMMUNITY AND COMMUNITY STRUCTURES	439
8.3	POWERS AND FUNCTIONS	440
8.4	HIGH LEVEL FRAMEWORKS AND SECTOR PLANS	442
8.4.	1 BERGRIVIER MUNICIPALITY SPATIAL DEVELOPMENT FRAMEWORK (2013)	444
8.4.	2 DISASTER MANAGEMENT PLAN (2015)	461
8.4.		473
8.4.		474
8.4.		482
8.4.		484
8.4.		486
8.4.		487
8.4. 8.4.		491 495
8.4.		490
8.4.		497
8.4.		502
8.4.	· ,	507
8.4.	· · ·	511
8.4.	17 SECTOR PLANS AND FRAMEWORKS IN THE DEPARTMENT HUMAN RESOURCE MANAGEMENT	514
8.4.	18 PROGRAMMES, SYSTEMS AND BY-LAWS	520
	R 9: MUNICIPAL PROGRAMMES LINKED TO THE STRATEGIC GOALS AND STRATEGIC	
OBJECT	IVES	522
9.1	INTRODUCTION	523
9.2	PROGRAMMES AND PROJECTS LINKED TO STRATEGIC GOALS AND OBJECTIVES	523
9.2.	1 STRATEGIC GOAL 1: A FINANCIALLY VIABLE AND SUSTAINABLE MUNICIPALITY	525
9.2.	2 STRATEGIC GOAL 2: SUSTAINABLE SERVICE DELIVERY	535

	9.2.3	STRATEGIC GOAL 3: FACILITATE AN ENABLING ENVIRONMENT FOR ECONOMIC GROWTH TO ALLE	EVIATE
	POVER	TY	547
	9.2.4	STRATEGIC GOAL 4: PROMOTE A SAFE, HEALTHY, EDUCATED AND INTEGRATED COMMUNITY	552
	9.2.5	STRATEGIC GOAL 5: A SUSTAINABLE, INCLUSIVE AND INTEGRATED LIVING ENVIRONMENT	564
PAF	RT IV -	CHAPTER 10: ALIGNMENT OF THE IDP WITH THE BUDGET	570
1	0.1 B	SUDGET AND FINANCIAL PLAN	571
	10.1.1	CAPITAL PROGRAMME	572
	10.1.2	MEDIUM TERM REVENUE AND EXPENDITURE FRAMEWORK	583
PAF	RT VI -	CHAPTER 11: EVALUATION OF THE ORGANISATION IN THE IMPLEMENTATION OF	THE
IDP	AND B	BUDGET (PERFORMANCE MANAGEMENT).	585
1	1.1 P	ERFORMANCE MANAGEMENT	586
Abk	reviat	ions	623

#### Foreword replaced with the following foreword:



#### FOREWORD BY THE EXECUTIVE MAYOR

This document constitutes the Fourth Generation Integrated Development Plan (IDP) for 2017 – 2022 for Bergrivier Municipality. We are proud to present it to you. It is called the "Fourth Generation" as it depicts the fourth five-year plan that Local Government did after the new democratic dispensation was launched in Local Government in 2000, following on the democratic changes in SA during 1994.

After the August 2016 election of the new democratic Council for Bergrivier Municipality, the Council formulated the new vision for Bergrivier as: *Bergrivier - A prosperous community where all want to live, work, learn and play in a dignified manner.* We refined our strategic goals, strategic objectives and game changers to ensure that we are able to make the biggest possible impact on the economic - and social development of our communities during the next 5 years, while strengthening our financial sustainability, further enhancing our level of good governance and ensuring sustainable service delivery to all.

We continuously strive towards a more integrated planning approach whereby we seamlessly integrate our IDP, budget and performance management system with one another while simultaneously aligning our planning to National, Provincial and District plans and frameworks. The latter refers specifically to the National Development Plan 2030 and Provincial Strategic Plan (2014 – 2019) which sets out the Western Cape Government's vision and strategic priorities for their current term of office.

Our strategic development goals and - objectives are clearly set out in this IDP. We prioritised 5 strategic goals namely:

Strategic goal 1: Strengthen financial sustainability and further enhancing good governance;

Strategic goal 2: Sustainable service delivery;

Strategic goal 3: Facilitate an enabling environment for economic growth to alleviate poverty;

Strategic goal 4: Promote a safe, healthy, educated and integrated community; and

Strategic goal 5: Create a sustainable, inclusive and integrated living environment.

The global and national economic recession, climate change and the current drought in the Western Cape has an impact on our municipality and manifests in poverty and difficulty for many residents to pay for municipal service charges. We have therefore judiciously reviewed our financial policies in a bid to ensure that we meet the basic needs of the community and that our services are equitable and accessible. We are proudly propor and endeavour to accommodate the poorest in our communities without risking the financial sustainability of our municipal area.

We also focus on the economic – and social development of our community, especially the creation of an enabling environment for economic growth. Good municipal infrastructure, service delivery and clean governance are pre-requisites to attracting investment and development within in our municipal area. Our capital development programme reflects our commitment to infrastructure development and service delivery and we place a strong emphasis on good governance, especially financial management, performance management and compliance with laws and regulations. We are pleased to say that our 2017/18 audit outcome was unqualified with no matters (clean audit) and we need to maintain and improve on this achievement.

The constitution places a developmental duty on municipalities which requires us to structure and manage our administration, budgeting and planning processes in a manner that gives priority to the basic needs of the community whilst promoting social and economic development. We would not be able to fulfil this obligation without the input of all our valuable partners and stakeholders. On behalf of Bergrivier Municipality I would like to express our gratitude to all our clients for participating in the development of this IDP as well as our other municipal processes and encourage you to continue doing so. I would also like to extend a special word of thanks to our ward committee members who provided valuable contributions to this IDP. Lastly, I would like to extend a word of thanks to my fellow Councillors, Municipal Manager, Senior Management and all of our staff for their on-going, unyielding support and hard work as well as their passion to improve the lives of all who lives, work, learn and play within Bergrivier Municipality.

#### **ALDERMAN RAY VAN ROOY**

#### **EXECUTIVE MAYOR**



#### FOREWORD BY THE MUNICIPAL MANAGER

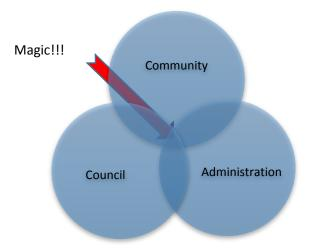
I am very proud to present you with the Fourth Generation (2017 - 2022) Integrated Development Plan (IDP) of Bergrivier Municipality. This document represents the second review and an amendment of the IDP. Since the election of our new council in August 2016, we have focused on strategic planning in line with the National and Provincial direction. Our focus is to ensure Bergrivier Municipality works for the poorest of the poor so that all communities within our municipal area may prosper and live in a dignified manner.

In this IDP we altered the format to make it much more user-friendly for the benefit of all our communities. We based our strategic planning on in-depth research on the current situation and we would like to thank our colleagues from Provincial Government (Department of Environmental Affairs and Development Planning) for collating reliable updated statistics that formed the baseline in profiling the Bergrivier community. We appreciate their support and expertise. We had extensive public participation to acknowledge and understand the real developmental needs in our communities and used the information collated to inform our strategic direction, planning and budget.

Municipalities are required to adhere to the principles of co-operative governance and work co-operatively with other spheres of government to ensure that the IDP is not just a municipal plan, but also a "Single window of co-ordination" for relationships between local and district municipalities and other spheres of government. Bergrivier Municipality is proud to be known for our innovative partnerships with different stakeholders to really ensure maximum co-operation and focused, seamless development throughout our area. In May 2019 there will be a National and Provincial election and the newly elected teams will review their strategic plans. We are committed to continuing to work seamlessly with Provincial and National Government to improve the lives of our citizens. We align our strategic plans with the National Development Plan 2030 (NDP) and the Provincial Strategic Plan (2019 – 2024).

It is with this in mind that the Western Cape Government has developed a new Provincial Strategic Plan for 2014 – 2019, which is informed by and aligns to the National Development Plan 2030 (NDP). The municipality aligns to this Provincial Strategic Plan through an initiative known as the Joint Planning Initiative (JPI) and we are very pleased to mention that this initiative provided us with the opportunity to have all our key stakeholders in one room jointly identifying our challenges and planning together for a better future. We are continuing to work seamlessly with Provincial and National Government to improve the lives of our citizens.

Following this, I truly feel that we epitomise the working partnership between the community, municipal council and administration as envisaged by the Local Government Systems Act and which is depicted below.



Our partnership has gone from strength to strength and I would like to express my sincerest gratitude to all of our partners for the energy and dedication that they expend on working with us to make this partnership a success. It is only through working together that we can ensure the sustainable development of our municipal area and we look forward to more joint planning and implementation in the future. We are truly better together. During the next five years we will focus on strengthening our ward committees even further to ensure direct public participation throughout the municipality. During the next few years we will focus on the sustainable development goals (SDG's) and implementing sustainable solutions throughout our communities.

Our logo "we serve with pride" indicates that we are proud to be part of your lives and that we want to work humbly together to serve all our communities and deliver services in a manner that shows that we are proud to be a part of Bergrivier Municipality. We will create We stand by our vision: Bergrivier: A prosperous community where all want to live, work, learn and play in a dignified manner.

We will continue to work together with all our strategic partners and build long-lasting relationships for the benefit of all our communities. We truly serve with pride.

#### We declared 2019 the value-driven year and focus on our 9 core values:



"Bergrivier: 'n Vooruitstrewende gemeenskap waar almal wil leef, werk, leer en speel op 'n menswaardige manier." Bergrivier

Munisipaliteit / Umasipala

Waarde-gedrewe / Value driven

We will continue to work together with all our strategic partners and build long-lasting relationships for the benefit of all our communities. We truly serve with pride.

**ADV H LINDE** 

**MUNICIPAL MANAGER** 

#### **EXECUTIVE SUMMARY**

#### **INTRODUCTION**

Bergrivier Municipality is one of 30 municipalities in the Western Cape and is known for its beautiful agricultural landscapes with vast wheat fields, sandy areas known for potato growing and immensely picturesque mountains where fruit for the export market is grown. It further has a beautiful untouched coast line with historical industries such as "bokkoms" (Salted dried fish).

Like most South African areas, Bergrivier, must, however, also be seen against the backdrop of a series of interrelated challenges flowing from the slowdown in economic growth, reduced employment, impacts of climate changes and serious social ills facing the wellbeing of our communities.

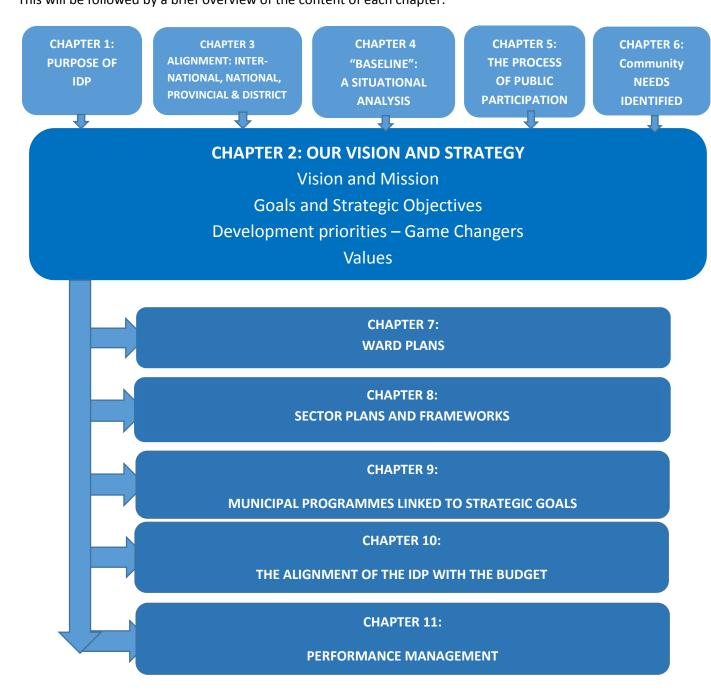
All municipalities country wide must prepare strategies through the Fourth Generation Integrated Development Plans (IDP) for the 2017/18 – 2021/2022 financial years. IDP's must be prepared within the ambit of legal frameworks and compliance, but the most important philosophical principle for IDP's stays the development of a strategy to *bring about change for the better of all who live in Bergrivier Municipal Area*. This strategy must therefore clearly identify a vision with measurable strategic goals and objectives to achieve the vision and thereby unlocking the full potential for all residents. As Bergrivier Municipality cannot achieve the vision on its own, it is important to align the strategy with the National Development Plan (NDP), which commits South Africa to ending poverty by 2030; as well as to the Medium-Term Strategic Framework (2014-19), (the national implementation framework for the NDP). The IDP of Bergrivier Municipality must also be aligned with the Provincial Growth Strategy and Provincial Spatial Development Framework – a critical enabler for development – and the longer-term OneCape 2040 vision.

Integrated Development Planning is therefore a participatory process aimed at developing a strategic plan that guides all planning, budgeting, management and decision-making in a municipality. It entails the entire municipality and all its citizens finding the best solutions to achieve long term sustainable development. Important aspects of the IDP include the fact that:

- It is a legislated process;
- It is a five-year strategic plan;
- It is the principle strategic planning and development document of the Municipal Area; and
- It must be developed to respond to the needs identified by the community, as well as institutional requirements that will enable the municipality to address these needs.

The draft Fourth Generation Integrated Development Plan (IDP) was approved by Council on 28 March 2017 and the final document on 30 May 2017. This document is compiled in terms of Section 34(a) of the Local Government: Municipal Systems Act, 2000, (Act 32 of 2000) (Systems Act.

The IDP comprises 11 Chapters and the following diagram depicts the integration of the various chapters. This will be followed by a brief overview of the content of each chapter.



#### OVERVIEW OF THE CHAPTERS CONTAINED IN THE INTEGRATED DEVELOPMENT PLAN

The following is a brief overview of each chapter:

#### CHAPTER 1: Purpose of the IDP

Integrated development planning is both a process and a plan that is undertaken in terms of legislation and within the parameters of National, Provincial and District planning frameworks. The integrated development planning process is a consultative process that solicits input from a wide range of stakeholders.

The IDP process aims to identify and prioritise Municipal and Community needs and integrate them into a singular local level plan which indicates how resources will be allocated to address these needs over the five year cycle of the IDP. The IDP also identifies critical development needs which fall within the functional mandate of the West Coast District Municipality, National and Provincial Government Departments and their Public Entities and indicates how these needs will be addressed in the short, medium and long term (where information is available) and how they align to municipal planning.

#### CHAPTER 2: Vision, Mission, Strategic Goals, Strategic Objectives and Values

#### \* STRATEGY

Chapter 2 is the most important Chapter of the IDP as it explains the vision, mission, strategic goals and strategic objectives of Bergrivier Municipality. It also sets out the development priorities. Bergrivier's strategy remains a high level strategy that links IDP strategic goals and strategic objectives to functional development priorities. Development priorities derive from community needs, institutional needs and the Municipal Frameworks and Sector Plans. Key Performance Indicators have been developed to measure the extent to which we have achieved our strategic objectives and game changers.

#### \* VISION AND MISSION

The vision and mission of Bergrivier Municipality have been redrafted given the new situational analysis and mandate of Council. They are as follows:

#### **VISION**

Bergrivier: a prosperous community where all want to a live, work, learn and play in a dignified manner.

Bergrivier: 'n Vooruitstrewende gemeenskap waar almal wil leef, werk, leer en speel op 'n

menswaardige manier.

#### **MISSION**

Commitment to sustainable development and the delivery of services that are responsive to the developmental needs of all communities in Bergrivier Municipality.

#### \* GOALS, OBJECTIVES AND DEVELOPMENT PRIORITIES

The following table sets out the newly formulated strategic goals and strategic objectives. These goals and objectives have been aligned with the National and Provincial strategic goals and contains game changers identified by the municipality to ensure that certain areas enjoy dedicated attention and will have an impact on addressing developmental aspects.

The table following outlines the game changers identified per strategic goal and objective.

# Bergrivier: A prosperous community where all want to live, work, learn and play in a dignified manner.





10 core values of Bergrivier
Ons dien met trots! We serve with pride! Sisebenza Ngocuzingca!

#### The table following outlines the game changers identified per strategic goal and objective:

STRATEGIC GOAL	STRATEGIC OBJECTIVES	(NEW) GAME CHANGERS
	To budget strategically, grow and diversify our revenue and ensure value for money-services	Thorough financial planning based directly on community needs
		Affordable tariffs
		Ensure 100% revenue collection
Strengthen Financial Sustainability and further enhancing Good Governance	To create an efficient, effective, economic and accountable administration	A stable administration and continuity in senior management
	To provide a transparent and corruption free municipality	Zero tolerance to corruption
	To communicate effectively with the	Well-functioning ward committee system
	public	Develop a well-functioning communications department
	To develop and provide bulk infrastructure  To maintain existing bulk infrastructure and services	Proper planning for all bulk services
		Building innovative partnerships with government to ensure the timeous development of infrastructure
Sustainable service		Promote Bergrivier as a destination for investors and establish partnerships with investors for the codevelopment of infrastructure.
delivery		The development of a maintenance plan for all services
		The development of innovative methods to manage droughts and water supply
		The development of innovative methods to manage energy supply and/or alternative means of energy
	inment for business	Use procurement policy and procedures to stimulate the domestic economic development, redistribute wealth and promote social justice
Facilitate an enabling environment for		Link Economic and Social Development to existing standing committees to mainstream and fast track projects  Replace:
economic growth to alleviate poverty		Establish an Economic Development Portfolio Committee to ensure the mainstreaming of economic development in the organisation
	To facilitate an environment for the creation of jobs	Develop a programme for SMME development with municipal opportunities such as clear public open spaces, manufacturing of pavers and hardening of pavements, EPWP programmes.

		Develop an investment programme to fast track new business development
	To improve transport systems and enhance mobility of poor isolated	Develop an Integrated Transport Plan
	com-munities in partner-ship with sector departments	Implement a programme to enhance local mobility through business development
	To alleviate poverty	Develop a programme for food security in conjunction with sector departments and investors.
	To promote healthy life styles through the provision of sport and other facilities and opportunities	Development of a Sport Programme
		Local Drug Action Campaign
	To promote a safe environment for all who live in Bergrivier	Develop a zero-tolerance programme for law transgressions
Promote a safe, healthy, educated and	To create innovative partnerships with sector departments for improved education outcomes and opportunities for youth development	Establishment of Youth Cafés
integrated community		Develop and implement a Youth programme
		Link responsibilities to free basic services and amendment of the policy for an indigent family to provide proof that the child is at school to enhance a learning culture and cut back on the drop-out rate
	To develop, manage and regulate the built environment	100% enforcement of building regulations
		Lawful and dignified services to backyard dwellers
		RSEP programme in Piketberg
A sustainable, inclusive and integrated living		Precinct Plan in Velddrif
environment		Precinct Plan in Porterville
	To conserve and manage the natural environment and mitigate the impacts of climate change	Develop Bergrivier as the first municipality that has a zero-carbon footprint in collaboration with sector departments

#### CHAPTER 3: Alignment: International, National, Provincial and District levels

#### \* LEGAL FRAMEWORK

The IDP is compiled in terms of the following key legislation:

• The Constitution of South Africa, (1996).

- The Local Government: Municipal Systems Act, 2000 (Act 32 of 2000) (Municipal Systems Act) read together with the Municipal Planning and Performance Regulations, Regulation 796 of 2001 (Municipal Planning and Performance Regulations);
- The Local Government: Municipal Finance Management Act, 2003 (Act 56 of 2003) (MFMA).

#### \* PLANNING FRAMEWORK

This IDP aligns to Global, National, Provincial and District Planning Frameworks, the most significant being the following:

CATEGORY	FRAMEWORK			
Global planning Frameworks	* 2030 Agenda for Sustainable Development			
National Planning Frameworks	* National Development Plan, 2030			
	* The Medium Term Strategic Framework: 2014-2019 (MTSF)			
	* National Key Performance Areas (KPA) of Local Government			
	Back to Basics			
Provincial Planning	* Provincial Strategic Plan (2014 -2019)			
Frameworks	* Joint Planning Initiative (JPI)			
	* One Cape 2040			
	* Western Cape Spatial Development Plan			
District Planning Frameworks	* IDP must align with the West Coast District Municipality IDP and their			
	regional strategies.			

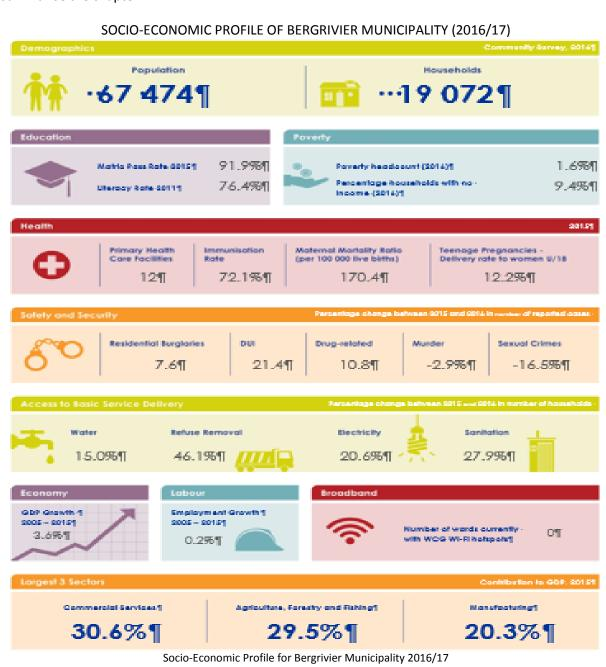
#### CHAPTER 4: 'Baseline' – A Situational Analysis

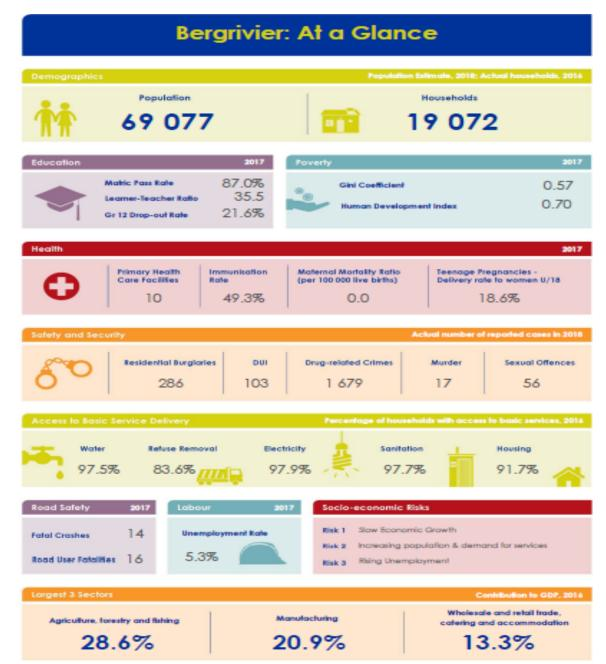
Bergrivier Municipality is situated in the West Coast District of the Western Cape Province.



The Municipality covers a geographic area of approximately 4 407.04 km<sup>2</sup>. The Municipality is geographically diverse and includes 9 urban settlements, approximately 40 kilometres of coastline and a vast rural area. The main urban settlements that constitute the Municipality are: Piketberg which is the administrative seat, Porterville, Velddrif (which includes Laaiplek and Noordhoek), Dwarskersbos, Eendekuil, Aurora, Redelinghuys, Goedverwacht and Wittewater. Bergrivier Municipality was demarcated into 7 wards for the 2016 Municipal Election in terms of the Municipal Demarcation Act, 1998 (Act 27 of 1998).

Chapter 4 is a very important chapter as it provides a baseline in profiling Bergrivier Municipal Area leading to the formulation of strategic goals and strategic objectives. As this chapter is comprehensive, the dashboard information from the *Socio-Economic Profile* from Western Cape Provincial Government is used to summarise the chapter:





#### Replace above SEP 2016 with SEP 2018

Socio-Economic Profile 2018

#### CHAPTER 5: The process of public participation

#### INTEGRATED DEVELOPMENT PLAN: PROCESS

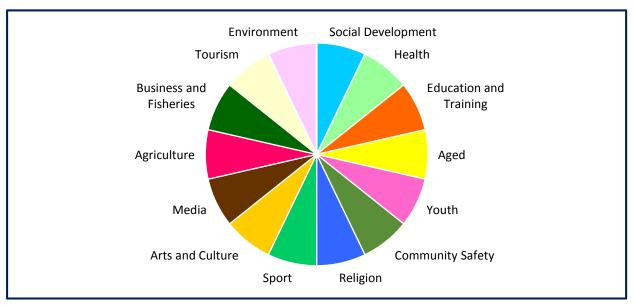
The IDP process took place in accordance with a Time Schedule of Key Deadlines (Process Plan) that was approved by the Municipal Council on 28 August 2016 in terms of Sections 21(1) (b) and 53(1) (b) of the MFMA read together with Sections 28 and 34 of the Municipal Systems Act. The IDP and budget processes are two distinct but integrally linked processes which must be coordinated to ensure that they consistently align to one another.

The Time Schedule of Key Deadlines (Process Plan) made provision for public participation mechanisms and procedures to allow the public to provide input onto the IDP review. Due to the amendment of the Spatial Development Framework (SDF), the IDP needs to be amended as well. Processes for the amendment of the SDF co-incided with the public participation processes during the Second Review process of the IDP. Tme frames for the SDF amendment and IDP Second Review have thus been planned to ensure that an Amended Integrated Development Plan can be submitted and made public as prescribed.

The public participation mechanisms include:

#### INDIVIDUAL SECTOR ENGAGEMENTS

The Municipality has embarked on a process of enhancing its public participation through individual sector engagements which are proving to be very effective as they focus on issues as well as ways and means of resolving issues jointly. Sector engagements always commence in September/October of a financial year during which inputs from the sectors are being requested and ends in April/May of the same financial year during which feedback is given on the inputs received. The Municipal Area was divided into the following sectors:



The Executive Mayor and Municipal Manager meet twice annually with sectoral leaders from all sectors to gather input from the community leaders into the strategic direction of the Municipality.

#### WARD COMMITTEE MEETINGS

In terms of the approved Time Schedule of Key Deadlines, two series of Ward Committee Meetings are convened as part of the IDP/budget process. The first series of meetings are held in September/October of each financial year and is aimed to identify the various needs and priorities of communities and wards. The second series of Ward Committee Meetings is held in March/April of the same financial year and is aimed to provide Ward Committees with the opportunity to comment on the Draft IDP and Budget.

#### TOWN BASED PUBLIC MEETINGS

In terms of the approved Time Schedule of Key Deadlines, two series of town based public meetings are convened as part of the IDP / budget process. The first series of public meetings is held in September/ October of a financial year together with the ward committee meetings to explain the IDP/budget process, and to determine the needs of the communities. The second series of meetings is held in March/April of the same financial year and is aimed at providing the Community with the opportunity to comment on the Draft IDP and Budget.

#### **IDP REPRESENTATIVE FORUM**

On 28 August 2012, the Municipal Council approved the establishment of an IDP Representative Forum in terms of Section 15 of the Local Government: Municipal Planning and Performance Management Regulations of 2001. \_\_IDP Representative Forums are convened geographically in 2 of the 3 largerst town during September and April of each financial year. The format of the IDP Representative Forum was changed and is normally thematic. Representatives from the District Municipality, Provincial Government Departments, Ward Committees, NGO's and Sector Representatives are normally invited together with sector leaders in the community. The workshops aim to re-affirm critical development challenges and identify potential game changers and interventions. This forum is facilititated jointly by the Executive Mayor and the Municipal Manager and strategically used to unite all key stakeholders in the whole of Bergrivier Municipal Area behind the vision and Integrated Development Plan.

#### CHAPTER 6: Needs Identified through Public Participation Process

During October 2016 a comprehensive process has been followed to determine the real needs of the communities, including needs addressed by sector departments. These needs have been captured and regular feedback will be given to ward committees on progress with regard to these needs. Needs that can be addressed by operational daily processes, will also be addressed. These needs are being reviewed on an annual basis and the reviewed needs have been included in Chapter 6.

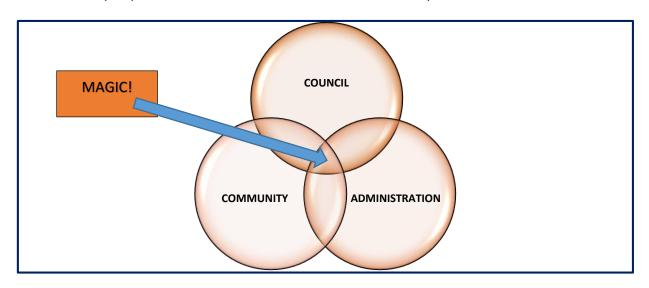
#### **CHAPTER 7: Ward Plans**

Ward plans for each ward have been compiled based on the data available. One of the constraints in compiling detailed ward plans is the lack of reliable accredited information and the remainder of the Fourth Generation IDP time span will be used to update the information on a continuous basis. The primary goal of the ward plans include providing a profile of the ward, the needs as identified by the communities and the envisaged planning and budgeting on addressing these needs. The contact details of the ward committee members and emergency phone number of the various towns are also included in the various ward plans. We urge Statistics SA to expand their 2016 Community Survey and all future census/surveys, to be able to break down the information up to ward level.

#### CHAPTER 8: Sector Plans and other Frameworks

#### COMPOSITION OF THE MUNICIPALITY

Bergrivier Municipality is established in terms of Section 12 of the Local Government: Municipal Structures Act, 1998 (Act 117 of 1998) as a Municipality with an Executive Mayoral System combined with a Ward Participatory System. Section 2(b) of the Municipal Systems Act states that a Municipality is constituted by its political structures, administration and community.



At Bergrivier Municipality we believe that we are 3 equal partners and that when we work seamlessly together, that is where the magic happens.

#### Political structures include:

- The Municipal Council which comprises 13 Councillors, seven of whom are Ward Councillors and six
   of whom are Proportional Representation (PR) Councillors;
- o The Office of the Speaker: the Speaker is the Chairperson of the Municipal Council;
- o The Executive Mayor and Executive Mayoral Committee; and
- Portfolio Committees for each Directorate.

The Administration, which comprises the Office of the Municipal Manager and 4 Directorates, namely a Corporate Services, Community Services, Technical Services and Financial Services Directorates. The Senior Management positions are all filled, except the position of the Director Community Services which is a new position and will be filled after the approval of the new budget. This position has been filled in 2018. Bergrivier Municipality is fortunate that all Section 57 appointments (Directors) are permanent positions.

Community Structures include Ward Committees, the IDP Representative Forum and Sector Engagements, Local Drug Action Committees (LDAC), Community Policing Forums, SMME Forums and many more where the municipality engage meaningfully with community leaders and – members.

#### \* POWERS AND FUNCTIONS

Section 156, read together with Schedules 4B and 5B of the Constitution sets out the functions of a Municipality. Section 84 of the Municipal Structures Act regulates the division of these functions between the District and Local Municipality.

#### \* HIGH LEVEL FRAMEWORKS AND SECTOR PLANS

The Municipality has a number of high level frameworks and sector plans that must be read in conjunction with this newly formulated fouth generation IDP. These are frameworks and plans that are required in terms of legislation. The table below provides an overview of these frameworks and plans and the status thereof.

FRAMEWORK / SECTOR PLAN	STATUS
Spatial Development Framework (SDF) (2013)	Approved by the Municipal Council on 26 February 2013 and valid until February 2018. Sufficient budget is provided to draft new SDF during the 2017/18 financial year. Amended in 2018/19 financial year
Revised Disaster Management Plan (DMP) and Risk	Approved by Municipal Council on 26 May 2014
Preparedness Plans (Contingency Plans) (2014)	
Human Settlements Pipeline (2012)	Approved by the Municipal Council in August 2012 and valid for 10 years
Water Services Development Plan (2010).	Originally approved by the Municipal Council in 2010. A revised WSDP has been developed and approved in March 2016
LED Strategy (2010)	Approved by the Municipal Council in May 2015. Reviewed in 2018/19 financial year.
Bergrivier Municipality Biodiversity Report (2010)	Approved by the Municipal Council in 2010
Local Biodiversity Strategy and Action Plan (LBSAP) (2011)	Approved by the Municipal Council in 2016/17
2016/17 2017/18 Strategic Risk Register	Approved by the Municipal Council on an annual basis
Air Quality Management Plan (2012)	Approved by the Municipal Council in May 2012.
Employment Equity Plan	Reviewed and approved on an annual basis. Latest plan is 2014 – 2018

FRAMEWORK / SECTOR PLAN	STATUS		
Integrated Waste Management Plan	A revised IWMP was developed and approved in 2014/15		
Information Communication Technology Plan (ITC)	Approved by Council in June 2013. 3 ITC policies reviewed		
(2013)	and approved in April/May 2017		
Strategic ICT Plan	Approved by Council in June 2014		
Climate Change Adaption Plan (2014)	Approved by the Municipal Council in March 2014		
Workplace Skills Plan	Consulted by Training Committee and approved by Municipal Manager on an annual basis. Latest April 2017 for 2017/18 financial year		
Integrated Coastal Management Plan	ICMP developed for Bergrivier by WCDM and was adopted by Council in 2014/15		
Integrated Transport Plan	Plan approved by WCDM that covers Bergrivier Municipality.		
Municipal Infrastructure Plan (MIP)	Completed. Draft to be submitted to Council for approval		
Community Safety Plan (2014)	Approved on 24 June 2014.		

#### \* PROGRAMMES, SYSTEMS AND BY-LAWS

The Municipality also has a number of programmes, plans and systems in place namely:

#### INTEGRATED MUNICIPAL INFORMATION SYSTEM

Bergrivier Municipality identified the need for an integrated document and records management system that supports the medium to long term information needs of the municipality. This was addressed by a fully functional IMIS system. Furthermore, greater attention was given to the governance of IT through the policies and applications that are in operation.

#### **COMMUNICATION**

The Municipality publishes bi-annual newsletters to inform residents about important Municipal matters and has its own website www.bergmun.org.za on which news, general information, public documents and calls for tenders and quotes are placed. A position of a Communication Officer has been created in the new micro-structure in the Office of the Municipal Manager to enhance communication externally and internally. This position was filled in 2018. The Municipal Manager has a bi-monthly column in the local "Piketberger" to enhance communication with the community.

#### PERFORMANCE MANAGEMENT

Performance Management is done in terms of the Performance Management Policy approved in
 2017. The Performance Management System is an internet based system that uses the approved

Service Delivery Budget Implementation Plan (SDBIP) as its basis. The SDBIP is a layered plan comprising a Top Layer SDBIP and Departmental SDBIPs. The Top Layer SDBIP is developed following the approval of the budget and comprises quarterly high level service delivery targets. Performance reporting on the Top Layer SDBIP is done to the Mayoral Committee and Council on a quarterly, half yearly (Mid-year Budget and Performance Assessment Report) and annual basis (Annual Report). These performance reports are made available on our website. The Ignite system is being used for performance management.

#### **COMPLIANCE MANAGEMENT**

 Compliance is managed through an internet based compliance management system, Eunomia, and reports on compliance is submitted regularly.

#### **AUDIT QUERY MANAGEMENT**

The management of internal and external audit queries is managed through an internet based audit query management system from Ignite, namely Audit Assist. A report on outstanding audit queries is submitted to the Performance Audit Committee and relevant Portfolio Committee on a quarterly basis.

#### **RISK MANAGEMENT**

The Municipality's risks are managed in terms of a strategic and operational risk register which is managed through an internet based risk management system. A report on the management of risks is submitted to the Risk Committee and relevant Portfolio Committee on a quarterly basis

#### **COMMUNITY DEVELOPMENT**

Designivier Municipality is committed to the Constitutional mandate of Local Government to view all functions of Municipalities through the lens of the objects for local government as provided in Section 152 of the Constitution of South Africa. This section stipulates that the promotion of social and economic development is an important object that Municipalities must take into account while delivering on their services. It is our function to know where the needs are and to know and explore the resources to fulfil these needs, and then to bring these two together through effective networking, co-operation and the building of sustainable partnerships;

#### **MUNICIPAL BY-LAWS**

o By-laws are in place and are revised as and when required.

#### CHAPTER 9: Municipal Programmes linked to Strategic Goals

The municipality as the enabler and facilitator of the Integrated Development Plan needs to plan programmes and projects for the period 2017 – 2022. These plans must be linked to the strategic goals and objectives as outlined in Chapter 2 and must ensure that the identified goals and objectives are being reached. These programmes/projects can at the time of drafting the IDP either be funded or unfunded, but needs to be incorporated into the IDP to ensure that the planning process is complete. Funding for the unfunded programmes/projects necessarily needs to be sourced.

This chapter is an overview of the focus areas per directorate linked to the identified strategic goals and strategic objectives. The purpose of this chapter is therefore to give an overview of the intended programmes for the period 2017 - 2022.

#### CHAPTER 10: The Alignment of the IDP with the Budget

#### \* BUDGET INTEGRATION

The Fourth Generation IDP is characterized by a concerted effort to ensure that the IDP and the budget are aligned and that the needs identified by the communities are reflected in the budget. Considerable research was also done by the Directorate Technical Services to determine the status quo of bulk infrastructure in Bergrivier as to determine affordability and sustainability of services in future.

The following table sets out the Municipality's capital expenditure over the next three years:

Original BUD1819	Adjustment BUD1819	Final BUD1920	Final BUD2021	Final BUD2122
45 663 869.65	45 857 674.00	47 177 565.00	42 345 826.00	43 362 826.00

The following table sets out the capital expenditure per town:

Row Labels	Sum of Original BUD1819	Sum of Adjustment BUD1819	Sum of Final BUD1920	Sum of Final BUD2021	Sum of Final BUD2122
AU	285 000.00	285 000.00	1 440 435.00	380 000.00	2 894 000.00
BR	14 340 174.00	13 722 174.00	11 021 174.00	14 024 000.00	20 593 000.00
DKB	55 000.00	37 000.00	680 000.00	780 000.00	900 000.00
EK	-	-	869 271.00	1 404 348.00	200 000.00
EK/PV	-	-	-	-	90 000.00
РВ	3 803 000.00	3 998 500.00	7 496 183.00	4 765 640.00	2 508 000.00
РВ	350 000.00	350 000.00	600 000.00	-	-
PB & PV	150 000.00	150 000.00	820 000.00	250 000.00	250 000.00
PB/RH	-	-	85 000.00	90 000.00	-
PB+Aur+ RH	250 000.00	250 000.00	-	300 000.00	-
PV	13 525 000.00	13 735 000.00	8 036 201.00	3 630 000.00	6 290 000.00
PV & VD	350 000.00	350 000.00	1 000 000.00	450 000.00	500 000.00

Row Labels	Sum of Original BUD1819	Sum of Adjustment BUD1819	Sum of Final BUD1920	Sum of Final BUD2021	Sum of Final BUD2122
RH	375 000.00	575 000.00	2 334 348.00	300 000.00	400 000.00
RH & EK	100 000.00	100 000.00	10 000.00	1	1
VD	6 671 695.65	6 896 000.00	12 354 953.00	15 971 838.00	8 737 826.00
VD & AUR	-	-	10 000.00	-	-
VD + PB	700 000.00	700 000.00	420 000.00	-	-
VD, EK, PV	4 709 000.00	4 709 000.00	-	-	-
Grand Total	45 663 869.65	45 857 674.00	47 177 565.00	42 345 826.00	43 362 826.00

Projects listed as Bergrivier are projects where the funding will be allocated to two or more towns or the Municipal Area in its totality.

#### CHAPTER 11: PERFORMANCE MANAGEMENT

The implementation of this IDP will be measured by key performance indicators that are contained in the Municipality's Service Delivery Budget Implementation Plan (SDBIP). The Draft SDBIP is described in Chapter 11. The final SDBIP will be approved by the Mayor within 28 days of the approval of the budget. Reporting on the SDBIP's takes place on a quarterly, half yearly and annual basis and the performance reports are made available on the Municipal website <a href="https://www.bergmun.org.za">www.bergmun.org.za</a>. Formal performance evaluations for the Directors and the Municipal Manager is conducted in terms of legislation bi-annually by a panel constituted in terms of law and which consist of representatives for all 3 circles of a municipality.

### PART II: CHAPTER 1 - THE PURPOSE OF THE INTEGRATED DEVELOPMENT PLAN FOR THE PERIOD 2017 – 2022



Redelinghuys: The Town with Pictures Photographer unknown. Photo provided

#### THE FOURTH GENERATION INTEGRATED DEVELOPMENT PLAN

The Integrated Development Plan (IDP) is a *process and a plan* that is undertaken in terms of legislation and within the parameters of National, Provincial and District planning frameworks.

The integrated development planning process is a consultative process that solicits input from a wide range of stakeholders including communities, community organisations, business sectors, relevant departments from the various spheres of government and departments within the municipality.

The IDP process aims to identify and prioritise community needs – and therefore municipal needs - and integrate them into a singular local level plan which indicates how municipal resources will be allocated to address these needs over the five year cycle of the IDP.

The IDP also identifies critical development needs which fall within the functional mandate of the West Coast District Municipality, National and Provincial Government Departments and their public entities and indicates how these needs will be addressed in the short, medium and long term (where information is available) within the municipal area of jurisdiction and how these plans will align to municipal planning.

Bergrivier Municipality's draft 4th generation IDP (2017/18 – 2021/22) will be submitted to Council for approval on 28 March 2017 and the final IDP will be considered by Council on 30 May 2017 after all comments from stakeholders/public have been incorporated. The IDP was approved by Council as stated and this version represents an amendment to the IDP due to the amended SDF, as well as simultaneously the second review of the approved IDP. IDP's for the term of office of the newly elected municipal councils that commence in August 2016, are referred to as the 4th generation IDP as it is the fourth IDP cycle since 2000. The essence of the 4th generation IDP is that it is a:

"Single window of co-ordination" for:

- Internal relationships within municipalities;
- \* Relationships between local and district municipalities, neighbouring municipalities and other spheres of government; and
- \* Relationships between local municipalities, other key stakeholders and the broader community.

The following diagram indicates the lifespan of the 4th generation IDP, the manner in which it will be reviewed and the stage in the process reflected by this document.

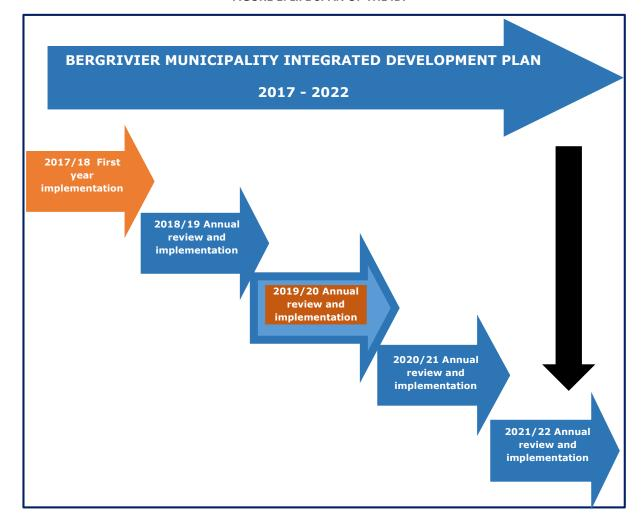


FIGURE 1: LIFE SPAN OF THE IDP

#### 1.1 LEGAL FRAMEWORK

This IDP is compiled in terms of the following key legislation:

- \* The Constitution of the Republic of South Africa, 1996 (the Constitution).
- \* The Local Government: Municipal Systems Act, 2000 (Act 32 of 2000) (Municipal Systems Act) read together with the Local Government: Municipal Planning and Performance Management Regulations, RGN 796, 2001 (Municipal Planning and Performance Management Regulations); and
- \* The Local Government: Municipal Finance Management Act, 2003 (Act 56 of 2003) (MFMA).

#### 1.1.1 THE CONSTITUTION

Sections 40 and 41 of the Constitution require the three spheres of government (National, Provincial and Local) to co-operate with one another and adhere to the principles of co-operative government and intergovernmental relations.

Section 152 (1) of the Constitution sets out the objects of local government namely:

• To provide democratic and accountable government for local communities;

- To ensure the provision of services to the communities in a sustainable manner;
- To promote social and economic development;
- To promote a safe and healthy environment; and
- To encourage the involvement of communities and community organisations in the matters of local government.

Municipalities must therefore give effect to their developmental duty which requires them to structure and manage their administration, budgeting and planning processes in a manner that gives priority to the basic needs of the community whilst promoting social and economic development of the community. Municipalities must also participate in National and Provincial Development Programmes (Section 153). The powers and functions of municipalities are set out in Schedules 4B and 5B of the Constitution, and the application of these schedules to Bergrivier Municipality is elaborated on under Chapter 8 of this document.

#### 1.1.2 THE MUNICIPAL SYSTEMS ACT

Integrated development planning is regulated by Chapter 5 of the Municipal Systems Act, 2000 (Act 32 of 2000). This Chapter must be read together with Chapter 6 which regulates Performance Management as well as the Municipal Planning and Performance Management Regulations.

The main provisions of Chapter 5 (Integrated Development Planning) are set out below:

- Municipalities must undertake developmentally orientated planning so as to ensure that they strive to achieve the local government objects as set out in Section 152 of the Constitution;
- Municipalities must work together with other organs of state to contribute to the progressive realisation of the fundamental rights to environment, property, housing, health care, food, water and social security as well as education, as contained in the Bill of Rights, Chapter 2 of Constitution.
- Each municipal council must adopt a single, inclusive and strategic plan for the development of the municipality within a prescribed period after the start of its elected term (Section 25 (1));
- The IDP must contain the following core components (Section 26):
  - The municipal council's vision for the long term development of the municipality that emphasises its critical development and internal transformation needs; (See Chapter 2 of the IDP);
  - An assessment of the existing level of development in the municipality, including the identification
    of communities who do not have access to basic municipal services; (See Chapter 4 of the IDP);
  - The municipal council's development priorities and objectives for its elected term, including its local economic development and internal transformation needs; (See Chapter 9 of the IDP);
  - The municipal council's development strategies which must be aligned with any National and Provincial sector plans and planning requirements binding on the Municipality in terms of legislation;

- A Spatial Development Framework (SDF) which must include basic guidelines for a land use management system of the municipality; (See Chapter 3 of the IDP);
- The municipal council's operational strategies; (See Chapter 9 of the IDP);
- Disaster Management plans; (See Chapter 8 of the IDP);
- A financial plan, which must include a budget projection for at least the next three years; (See Chapter 10 of the IDP);
- Key performance indicators (KPI) and performance targets determined in terms of section 41; (See Chapter 11 of the IDP);
- District municipalities must in consultation with local municipalities adopt a framework for integrated development planning in the area as a whole within a prescribed period, which binds both the District and Local Municipalities (Section 27);
- Each municipal council must adopt a process plan which sets out how it will plan, draft, adopt and review its IDP within a prescribed period. This process plan must align to the District Municipality's Framework (Section 28);
- The IDP process must include procedures and mechanisms through which the municipality can consult with the community on their development needs and priorities and enable them to participate in the drafting process. It must also provide for the identification of all plans and planning requirements binding on the municipality in terms of Provincial and National legislation (Section 29) (See Chapter 5 of the IDP);
- Municipalities must review their IDP's annually (Section 34);
- Municipalities must give effect to their IDP and conduct their affairs in a manner consistent with their IDP (Section 36); and
- Section 38 defines the status of an IDP and provides that it is the principal strategic planning instrument of the municipality that guides and informs all planning and development and all decisions pertaining to planning, management and development in the municipality. It also binds the municipality in the exercise of its executive authority.

The main provisions of Chapter 6 (Performance management) are set out below:

- Municipalities must set appropriate Key Performance Indicators (KPI's) to measure their performance in relation to the development priorities and objectives set out in the Integrated Development Plan (Section 41); and
- Municipalities must include the General Key Performance Indicators prescribed by the Municipal Planning and Performance Regulations, Regulation 796 of 2001 (Section 43).

#### 1.1.3 THE MUNICIPAL PLANNING AND PERFORMANCE MANAGEMENT REGULATIONS

The main provisions of the Municipal Planning and Performance Management Regulations in so far as they relate to integrated development planning are set out below:

- The IDP must include the municipality's institutional framework, investment initiatives in the municipality, development initiatives in the municipality, all known projects plans and programmes to be implemented in the municipality by any organ of state and the Municipality's key performance indicators. The IDP must also contain a financial plan and must reflect the municipality's spatial development framework (SDF) (Section 2);
- The municipality's IDP must inform its annual budget which must in turn be based on the development priorities and objectives set by the municipal council for its elected term of office, including its local economic development and institutional transformation needs (Section 6).

The main provisions of the Municipal Planning and Performance Management Regulations in so far as they relate to Performance Management are set out below:

- The municipality must set key performance indicators, including input, indicators, output indicators and outcome indicators, in respect of all development priorities and objectives in the IDP. Key performance indicators must be measurable, relevant, objective and precise. These key performance indicators must inform the development of indicators for the entire Municipality's administrative units and employees, as well as every municipal entity and service provider with whom the municipality has entered into a service delivery agreement (Section 9);
- Section 10 sets out the General Key Performance Indicators referred to under Section 43 of the Municipal Systems Act. These include:
  - a) The percentage of households with access to basic level of water, sanitation, electricity and solid waste removal;
  - b) the percentage of households earning less than R 1 100 per month with access to free basic services; (Note: The Council of Bergrivier Municipality determined the monthly income to be R 4 000 per month as indigent as to qualify for free basic services).
  - c) the percentage of a municipality's capital budget actually spent on capital projects identified for a particular financial year in terms of the municipality's integrated development plan;
  - d) the number of jobs created through the municipality's local economic development initiatives, including capital projects;
  - e) the number of people from employment equity target groups employed in the three highest levels of management in compliance with the municipality's approved employment equity plan;
  - f) the percentage of a municipality's budget actually spent on implementing its workplace skills plan; and

- g) Financial viability as expressed by the following ratios:
  - (i)  $A = \frac{B C}{D}$

'A' represents debt coverage

'B' represents total operating revenue received

'C' represents operating grants

'D' represents debt service payments (i.e. interest + redemption) due within the financial year:

(ii)  $A = \frac{B}{C}$ 

'A' represents outstanding service debtors to revenue

'B' represents total outstanding service debtors

'C' represents annual revenue actually received for services:

(iii)  $A = \frac{B+C}{D}$ 

'A' represents cost coverage

'B' represents all available cash at a particular time

'C' represents investments

'D' represents monthly fixed operating expenditure.

- The Municipality must review its key performance indicators on an annual basis during the annual performance review process as well as when it amends its integrated development plan in terms of section 34 of the Systems Act (Section 11).
- Section 15 sets out the manner in which community participation must take place in respect of integrated development planning and performance management and states that:
  - "(1) (a) In the absence of an appropriate municipal wide structure for community participation, a municipality must establish a forum that will enhance community participation in—
    - (i) the drafting and implementation of the municipality's integrated development plan: and
    - (ii) the monitoring, measurement and review of the municipality's performance in relation to the key performance indicators and performance targets set by the municipality.
    - (b) Before establishing a forum in terms of paragraph (a), a municipality must, through appropriate mechanisms, invite the local community to identify persons to serve on the forum, including representatives from ward committees, if any.
    - (c) A forum established in terms of paragraph (a) must be representative of the composition of the local community of the municipality concerned.
    - (2) A municipality must-
      - (a) convene regular meetings of the forum referred to in sub regulation (1) to-

- (i) discuss the process to be followed in drafting the integrated development plan;
- (ii) consult on the content of the integrated development plan;
- (iii) monitor the implementation of the integrated development plan;
- (iv) discuss the development, implementation and review of the municipality's performance management system; and
- (v) monitor the municipality's performance in relation to the key performance indicators and performance targets set by the municipality: and
- (b) allow members of the forum at least 14 days before any meeting of the forum to consult their respective constituencies on the matters that will be discussed at such a meeting.
- 3) A municipality must afford the local community at least 21 days to comment on the final draft of its integrated development plan before the plan is submitted to the council for adoption".

#### 1.1.4 MUNICIPAL FINANCE MANAGEMENT ACT (MFMA)

Section 21 of the Municipal Finance Management Act, 2003 (Act 56 of 2003) regulates the budget preparation process and requires the mayor of a municipality to co-ordinate the processes of preparing the annual budget and reviewing the municipality's integrated development plan and budget related policies to ensure that the tabled budget and any revisions of the integrated development plan and budget-related policies are mutually consistent and credible.

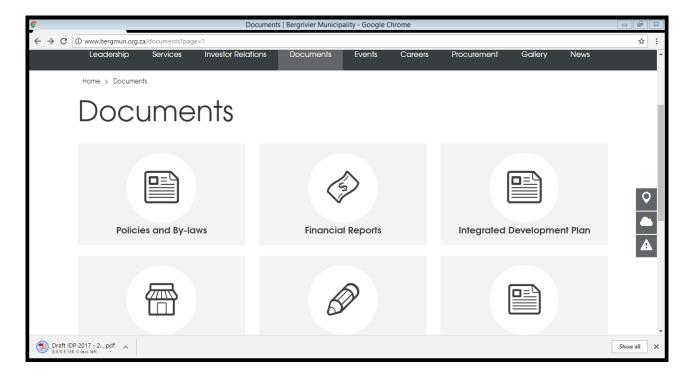
The mayor must at least 10 months before the start of the budget year, table in the municipal council a time schedule outlining key deadlines for:

- i. the preparation, tabling and approval of the annual budget;
- ii. the annual review of the integrated development plan in terms of Section 34 of the Municipal Systems Act;
- iii. budget-related policies; and
- iv. any consultative processes forming part of the processes referred to in subparagraphs (i), (ii) and (iii)".

Section 53(1)(b) provides that the mayor of a municipality must co-ordinate the annual revision of the integrated development plan in terms of Section 34 of the Municipal Systems Act and the preparation of the annual budget, and determine how the integrated development plan is to be taken into account or revised for the purposes of the budget.

#### 1.2 THE FORMAT OF THE FOURTH GENERATION IDP

The main purpose of the IDP is to be a strategic planning tool for all stakeholders. The previous format of the IDP is not necessarily user-friendly and for these purposes it was decided to have the new 2017-2022 IDP in 2 formats. The first format is the written document that will be available on request and hard copies will be available at each of the municipal libraries. The second format will be an electronic version available on the website. This format will be divided into the various chapters and will be a visual representation of the written IDP. Any user can select the various sections of the IDP as needed and can work on key search words or on the maps with the various overlays. The website address for the electronic version of the IDP is www.bergmun.org.za



# CHAPTER 2: VISION, STRATEGIC GOALS, STRATEGIC OBJECTIVES AND VALUES OF BERGRIVIER MUNICIPALITY



Sunset in Velddrif Photographer: Karen van Niekerk

## 2.1 INTRODUCTION: VISION, MISSION AND STRATEGIC OBJECTIVES: 2017 - 2022

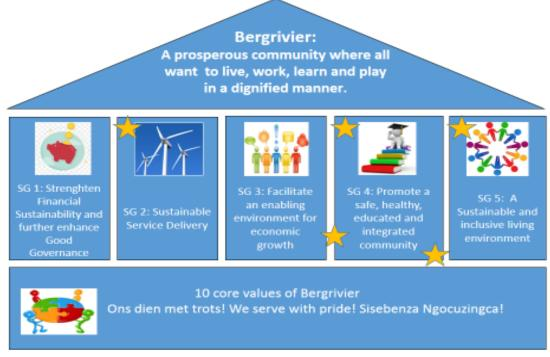
This Chapter sets out the strategic direction of Bergrivier Municipality for the 2017 – 2022 IDP cycle and is the most important part of the IDP. The Council of Bergrivier reviewed the vision and mission in November 2016 to firstly facilitate better alignment to the Key Performance Areas of Local Government, the National Development Plan (2030) and the Constitutional Objectives of Local Government and secondly to ensure alignment with the political mandate of Council.

The process needs to facilitate improved integration between the IDP and the budget (specifically that budgets are aligned with the developmental needs as identified and prioritised by communities) and with performance management as to ensure continuous monitoring of the implementation of the IDP through inverse performance reporting (as prescribed by National Treasury).

The strategy of Bergrivier Municipality remains a high level strategy that links the IDP goals and strategic objectives to functional development priorities. Development priorities derive from community needs, institutional needs and the Municipal Frameworks and Sector plans referred to in Chapter 8 and Chapter 9 of the IDP.

Chapter 11 contains the Municipality's Key Performance Indicators that will enable the Municipality to measure to what extent it has delivered on its development priorities and in so doing achieved its strategic objectives.

The following is a visual representation of the vision and the newly formulated strategic goals of Bergrivier Municipality:



(Note: Images to be replaced with original images)

#### 2.2 VISION AND MISSION

The vision of Bergrivier Municipality is:

Bergrivier: a prosperous community where all want to a live, work, learn and play in a dignified manner.

Bergrivier: 'n vooruitstrewende gemeenskap waar almal wil leef, werk, leer en speel op 'n menswaardige manier.

The mission of Bergrivier Municipality is:

Commitment to sustainable development and the delivery of services that are responsive to the developmental needs of all communities in Bergrivier Municipality

#### 2.3 CORE VALUES

The core values of Bergrivier Municipality are:

- We are all part of Bergrivier Municipality;
- We strive to render good service to ensure that all people can live together in a dignified manner;
- We are unashamedly pro-poor;
- We believe in good relationships;
- We believe in close innovative partnerships;
- ❖ We believe in social and economic development of the area;
- We are disciplined;
- We care about our work and our colleagues; and
- We serve with pride.

#### 2.4 DEVELOPMENT PRIORITIES

The development priorities of Bergrivier Municipality are based on:

- Municipal frameworks and sector plans which have been approved by the Municipal Council (See Chapter
   8);
- Existing programmes, systems and by-laws (See Chapter 8 and 9);
- The outcomes of the ward committee planning sessions, town based meetings and IDP representative forum meetings that were scheduled as part of the IDP public participation process (See Chapter 5);
- Strategic planning sessions of all the Directorates held during November 2016 of each financial year and developed with full cognisance of the developmental needs of the public and institutional needs of the Municipality; and
- A full council and senior management strategic planning session held in November of each financial year.
   on 23 November 2016.

#### 2.5 STRATEGIC GOALS AND OBJECTIVES

The Municipality's strategic goals and objectives are aligned to the core functions and the identified game changers for the period of the Fourth Generation IDP. Game changers are specific interventions that will be implemented to address the major challenges in the implementation of the strategic goal. The following is an overview of the strategic goals with the relevant strategic objectives and game changes as to ensure that the strategic goals are achieved:

# 2.5.1 Strategic Goal 1: Strengthen Financial Sustainability and further enhancing Good Governance

Bergrivier Municipality is committed to ensuring that all governance practices are continuously in place and that all who live in Bergrivier Municipality receive value for money. In the context of this strategic goal, the following strategic objectives and game changers have been identified:

**TABLE 1: STRATEGIC GOAL 1** 

PRIORITY THEMES (FORMER GAME CHANGERS)	STRATEGIC OBJECTIVES (NEW) GAME CHANGERS			FUNCTIONAL AREAS
		To budget strategi-	Thorough financial planning based directly on community needs	Budgeting and treasury office Debtors and creditors
		cally, grow and diversify our revenue and ensure value for	Affordable tariffs	Expenditure Supply chain Indigent
		money-services	Ensure 100% revenue collection	management Financial systems and valuations Asset Register Financial viability
	Strengthen financial sustainability and further enhancing good governance	To create an efficient, effective, economic and accountable administration	A stable administration and continuity in senior management	Corporate services Human resource management Skills development Employment Equity Occupational Health and Safety Clean audit Risk Councillor activities Policy development By-laws
		To provide a transparent and corruption free municipality	Zero tolerance to corruption	Performance management Law enforcement Compliance Budget & Treasury Office

To communicate effectively with the public	Well-functioning ward committee system	Municipal Planning (IDP) Customer Services Intergovernmental relations Ward committees
	Develop a well-functioning communications department	Strategic Services

# 2.5.2 Strategic Goal 2: Sustainable service delivery

Bergrivier Municipality is committed to ensuring that all inhabitants of Bergrivier have access to equal basic services and a high level of basic services, infrastructure development and sustainable maintenance that will contribute to the socio-economic growth of the municipal area. In the context of this strategic goal, the following strategic objectives and game changers have been identified:

**TABLE 2: STRATEGIC GOAL 2** 

PRIORITY THEMES (FORMER GAME CHANGERS)	STRATEGIC GOAL	STRATEGIC OBJECTIVES	(NEW) GAME CHANGERS	FUNCTIONAL AREAS
Priority 3 - Infrastructure	Sustainable service delivery	To develop and provide bulk infrastructure  To maintain existing bulk infrastructure and services  To be responsive to the developmental needs of the communities	Proper planning for all bulk services  Building innovative partnerships with government to ensure the timeous development of infrastructure  Promote Bergrivier as a destination for investors and establish partnerships with investors for the co-development of infrastructure.  The development of a maintenance plan for all services  The development of innovative methods to manage droughts and water supply  The development of innovative methods to manage energy supply and/or alternative means of energy	Water Roads (incl curbs & pavements) Sanitation Storm water Solid waste management Electricity

# 2.5.3 Strategic Goal 3: Facilitate an enabling environment for economic growth to alleviate poverty.

Bergrivier Municipality is committed to creating an enabling environment conducive to economic growth, attracting investment and creating local jobs to alleviate poverty. In the context of this strategic goal, the following strategic objectives and game changers have been identified:

**TABLE 3: STRATEGIC GOAL 3** 

PRIORITY THEMES (FORMER GAME CHANGERS)	STRATEGIC GOAL	STRATEGIC OBJECTIVES	(NEW) GAME CHANGERS	FUNCTIONAL AREAS
	Priority 2 - Economic Development  Economic Development for economic growth to alleviate poverty  Economic Development for economic growth to alleviate poverty	To improve the regulatory environment	Use procurement policy and procedures to stimulate the domestic economic development, redistribute wealth and promote social justice	Preferential Procurement/ Supply Chain Strategic Services
÷		for ease of doing business	Establish an additional Article 80 committee for Economic and Social Development to streamline and fast track projects	Strategic Services
nomic Developme		To facilitate an envi- ronment for the creation of jobs	Develop a programme for SMME development with municipal opportunities such as clear public open spaces, manufacturing of pavers and hardening of pavements, EPWP programmes.	Project management
rity 2 - Ecc			Develop an investment programme to fast track new business development	Strategic Services
Prio		To improve transport systems and	Develop an Integrated Transport Plan	Technical Services
	enhance mobility of poor isolated communities in partnership with sector departments	Implement a programme to enhance local mobility through business develop- ment	Strategic Services	
		To alleviate poverty	Develop a programme for food security in conjunction with sector departments and investors.	Strategic Services

# 2.5.4 Strategic Goal 4: Promote safe, healthy, educated and integrated communities

Bergrivier Municipality is committed to ensuring to be the leader in creating integrated communities with emphasis on high level education for all, and a safe and healthy life environment, by fostering innovative partnerships with all relevant stakeholders and facilitate a better community for all. In the context of this strategic goal, the following strategic objectives and game changers have been identified:

**TABLE 4: STRATEGIC GOAL 4** 

PRIORITY THEMES (FORMER GAME CHANGERS)	STRATEGIC GOAL	STRATEGIC OBJECTIVES	(NEW) GAME CHANGERS	FUNCTIONAL AREAS
		To promote healthy life styles through the provision of sport and	Development of a Sport Programme	Sport development Resorts Community facilities
oment		other facilities and opportunities	Local Drug Action Campaign	Strategic Services
Priority 4: Social Develop	Priority 1: Education and Priority 4: Social Development  be b	To promote a safe environment for all who live in Bergrivier	Develop a zero-tolerance pro- gramme for law trans- gressions	Cemeteries Law enforcement and traffic Vehicle licensing Fire and Disaster Management Control of animal Building control
ation and		To create innovative	Establishment of Youth Cafés	Libraries (Agency Function Strategic Services
1: Educa		partnerships with sector departments	Develop and implement a Youth programme	Sport development Resorts Community facilities  Strategic Services  Cemeteries Law enforcement and traffic Vehicle licensing Fire and Disaster Management Control of animal Building control Libraries (Agency Function
Priority	— opportunit	for improved edu- cation outcomes and opportunities for youth development	Investigate responsibilities linked to free basic services, such as amendment of policy for an indigent family to provide proof that the child is at school	Financial Services

## 2.5.5 Strategic Goal 5: A sustainable, inclusive and integrated living environment

Bergrivier Municipality is committed to improving the sustainability of the environment and inclusivity of urban and rural settlements in the municipal area. In the context of this strategic goal, the following strategic objectives and game changers have been identified:

**TABLE 5: STRATEGIC GOAL 5** 

PRIORITY THEMES (FORMER GAME CHANGERS)	STRATEGIC GOAL	STRATEGIC OBJECTIVES	(NEW) GAME CHANGERS	FUNCTIONAL AREAS						
			100% enforcement of building regulations							
		To develop, manage and regulate the built environment	and regulate the built	and regulate the built	Lawful and dignified services to back yard dwellers	Human Settlements (Agency) Spatial Planning				
	A sustainable,								RSEP programme in Piketberg	Rural Development Building control
	inclusive and integrated living									Precinct Plan in Velddrif
	environment		Precinct Plan in Porterville							
		To conserve and manage the natural environment and mitigate the impacts of climate change	Develop Bergrivier as the first municipality that has a zero- carbon footprint in collaboration with sector departments	Air pollution Environmental (climate change) Coastal management Recycling						

# CHAPTER 3: ALIGNMENT WITH INTERNATIONAL, NATIONAL, PROVINCIAL AND DISTRICT FRAMEWORKS



Verlorenvlei Estuary, Redelinghuys from a different view point Photographer unknown: Photo provided

# 3.1 INTEGRATION WITH INTERNATIONAL, NATIONAL AND PROVINCIAL SECTOR DEPARTMENT PROGRAMMES

The IDP process aims to identify and prioritise community (and municipal) needs and integrate them into a singular local level plan which indicates how resources will be allocated to addressing these needs over the five year cycle of the IDP. The IDP therefore also acknowledges and identifies critical development needs which fall within the functional mandate of the West Coast District Municipality, Western Cape Provincial Government and National Government Departments (and their Public Entities) and indicates how these needs will be addressed in the short, medium and long term (where information is available) by all involved and how they align to municipal planning.

This IDP aligns to Global, National, Provincial and District Planning Frameworks, the most significant being the following:

**TABLE 6: ALIGNMENT OF FRAMEWORKS** 

CATEGORY	FRAMEWORK
Global Planning Framework	Agenda for Sustainable Development ( A furtherance of the Millenium Goals previously referred to as the Millenium Development Goals)
National Planning Frameworks	<ul> <li>National Development Plan 2030</li> <li>The Medium Term Strategic Framework: 2014-2019 (MTSF)</li> <li>National Key Performance Areas (KPA) of Local Government</li> <li>Back to Basics Programme</li> </ul>
Provincial Planning Frameworks	<ul> <li>* Provincial Strategic Plan (2014 -2019)</li> <li>* Joint Planning Initiative (JPI)</li> <li>* One Cape 2040</li> <li>* Western Cape Spatial Development Plan (WCSDF)</li> </ul>
District Planning Framework	* Alignment with West Coast District Municipality IDP

(Note: The electronic format of the IDP will have an electronic link to all the complete plans and strategies of national, provincial and district where the reader can study these plans further)

#### 3.1.1 GLOBAL PLANNING FRAMEWORK

The following paragraphs provide an overview of the Global Planning Framework that this IDP aligns to.

## 3.1.1.1 2030 AGENDA FOR SUSTAINABLE DEVELOPMENT

This Agenda is a plan of action for people, planet and prosperity. It seeks to strengthen universal peace in larger freedom. The plan recognises that eradicating poverty in all its forms and dimensions, including extreme poverty, is the greatest global challenge and an indispensable requirement for sustainable development. All countries and all stakeholders, acting in collaborative partnership, need to implement this

plan. The 17 Sustainable Development Goals and 169 targets demonstrate the scale and ambition of the new universal Agenda. It seeks to build on the Millennium Development Goals and complete what these did not achieve. The focus is also on the human rights of all and to achieve gender equality and the empowerment of all women and girls as it is integrated and indivisible and balance the three dimensions of sustainable development: the economic, social and environmental. The Goals and targets will stimulate action over the next fifteen years in areas of critical importance for humanity and the planet:

#### **People**

The plan aims to end poverty and hunger, in all its forms and dimensions, and to ensure that all human beings can fulfil their potential in dignity, equality and in a healthy environment.

#### **Planet**

The plan aims to protect the planet from degradation, including through sustainable consumption and production, sustainably managing its natural resources and taking urgent action on climate change, so that it can support the needs of the present and future generations.

#### **Prosperity**

The plan aims to ensure that all human beings can enjoy prosperous and fulfilling lives and that economic, social and technological progress occurs in harmony with nature.

#### Peace

The plan aims to foster peaceful, just and inclusive societies which are free from fear and violence. There can be no sustainable development without peace and no peace without sustainable development.

#### **Partnership**

The plan aims to mobilize the means required to implement this Agenda through a revitalised Global Partnership for Sustainable Development, based on a spirit of strengthened global solidarity, focussed in particular on the needs of the poorest and most vulnerable and with the participation of all countries, all stakeholders and all people.

The above goals and discussion can be outlined as follows:



Bergrivier Municipality, in partnership with Heist-op-den-Berg, co-signed the Agenda for Sustainable Development in Antwerpen in 2016 as part of the programme to work together for a better world. The photo depicts the ceremony where the agreement was co-signed:



#### 3.1.2 NATIONAL PLANNING FRAMEWORKS

The following paragraphs provide an overview of the National Planning Framework that this IDP aligns to.

#### 3.1.2.1 NATIONAL DEVELOPMENT PLAN: VISION 2030

The National Development Plan: Vision 2030 (NDP) is a long term plan for the nation which was released in November 2011 and which focuses on "writing a new story for South Africa". The NDP was preceded by the National Planning Commission's Diagnostic Report which was released in June 2011 and which set out South Africa's achievements and shortcomings since 1994. It identified a failure to implement policies and an absence of broad partnerships as the main reasons for slow progress, and set out nine primary challenges:

- 1. Too few people work;
- 2. The quality of school education for black people is poor;
- 3. Infrastructure is poorly located, inadequate and under-maintained;
- 4. Spatial divides hinders inclusive development;
- 5. The economy is unsustainably resource intensive;
- 6. The public health system cannot meet demand or sustain quality;
- 7. Public services are uneven and often of poor quality;
- 8. Corruption levels are high; and
- 9. South Africa remains a divided society.

The NDP focuses on reducing poverty and inequality by putting in place the basic requirements that people need, to take advantage of available opportunities. The plan prioritises increasing employment and improving the quality of education while advocating an integrated approach to addressing these challenges. The NDP is divided into 15 Chapters. Chapters 3 to 15 set out objectives and actions for 13 strategic outcomes. The table below contains an extract from these chapters and shows the objectives and actions that impact on local government and to which the Municipality can make a contribution.

TABLE 7: OUTCOMES, OBJECTIVES AND ACTIONS OF THE NDP

	······································									
CHAPTER	OUTCOME		OBJECTIVES IMPACTING ON LOCAL GOVERNMENT			REL	ATED A	CTIONS*		
3	Economy	and	0	Public	employment	0	Remove	the	most	pressing
	employment			programmes	should reach 1		constraint	s on g	rowth, ir	nvestment
				million by 2	015 and 2 million		and job o	reation	, includi	ng energy
				people by 20	30		generatio	n and	distributi	on, urban
							planning,	etc E	Broaden	expanded

CHAPTER	OUTCOME	OBJECTIVES IMPACTING ON LOCAL GOVERNMENT	RELATED ACTIONS*
			public works programme to cover 2 million fulltime equivalent jobs by 2020.
4	Economic infrastructure	<ul> <li>The proportion of people with access to the electricity grid should rise to at least 90% by 2030, with non-grid options available for the rest.</li> <li>Ensure that all people have access to clean, potable water and that there is enough water for agriculture and industry, recognising the trade-offs in the use of water.</li> <li>Reduce water demand in urban areas to 15% below the business-as-usual scenario by 2030.</li> <li>Competitively priced and widely available broadband.</li> </ul>	<ul> <li>Move to less carbon-intensive electricity production through procuring at least 20 000 MW of renewable energy, increased hydro-imports from the region and increased demand-side measures, including solar water heating.</li> <li>Establishing a national, regional and municipal fibre-optic network to provide the backbone for broadband access; driven by private investment, complemented by public funds required to meet social objectives.</li> </ul>
5	Environmental sustainability and resilience	<ul> <li>Absolute reductions in the total volume of waste disposed to landfill each year.</li> <li>At least 20 000 MW of renewable energy should be contracted by 2030.</li> </ul>	<ul> <li>Carbon price, building standards, vehicle emission standards and municipal regulations to achieve scale in stimulating renewable energy, waste recycling and in retrofitting buildings.</li> </ul>
6	Inclusive rural economy	No direct impact.	
7	South Africa in the region and the world	No direct impact.	
8	Transforming human settlements	<ul> <li>Strong and efficient spatial planning system, well integrated across the spheres of government.</li> <li>Upgrade all informal settlements on suitable, well located land by 2030.</li> <li>More people living closer to their places of work.</li> <li>More jobs in or close to dense, urban townships.</li> </ul>	<ul> <li>Reforms to the current planning system for improved coordination.</li> <li>Develop a strategy for densification of cities and resource allocation to promote better located housing and settlements.</li> <li>Introduce spatial development framework and norms, including improving the balance between location of jobs and people.</li> </ul>

CHAPTER	OUTCOME	OBJECTIVES IMPACTING ON LOCAL GOVERNMENT	RELATED ACTIONS*
9	Improving education, training and innovation	<ul> <li>Make early childhood development a top priority among the measures to improve the quality of education and long-term prospects of future generations.</li> </ul>	
10	Health care for all	No direct impact	
11	Social protection	<ul> <li>Ensure progressively and through multiple avenues that no one lives below a defined minimum social floor.</li> <li>All children should enjoy services and benefits aimed at facilitating access to nutrition, health care, education, social care and safety.</li> </ul>	<ul> <li>Pilot mechanisms and incentives to assist the unemployed to access the labour market.</li> <li>Expand existing public employment initiatives to create opportunities for unemployed.</li> </ul>
12	Building safer communities	<ul> <li>No specific objective</li> </ul>	<ul> <li>Municipalities contribute through traffic policing, bylaw enforcement and disaster management</li> </ul>
13	Building a capable and developmental state	<ul> <li>Staff at all levels have the authority, experience, competence and support they need to do their jobs.</li> <li>Relations between national, provincial and local government are improved through a more proactive approach to managing the intergovernmental system.</li> </ul>	<ul> <li>Formulate long-term skills development strategies for senior managers, technical professionals and local government staff.</li> <li>Use assessment mechanisms such as exams, group exercises and competency tests to build confidence in recruitment systems.</li> <li>Use placements and secondments to enable staff to develop experience of working in other spheres of government.</li> <li>Use differentiation to ensure a better fit between the capacity and responsibilities of provinces and municipalities. Take a more proactive approach to resolving coordination problems and a more long-term approach to building capacity.</li> <li>Develop regional utilities to deliver some local government services on an agency basis, where municipalities or districts lack capacity.</li> </ul>

CHAPTER	OUTCOME	OBJECTIVES IMPACTING ON LOCAL GOVERNMENT	RELATED ACTIONS*
14	Fighting corruption	<ul> <li>A corruption-free society, a high adherence to ethics throughout society and a government that is accountable to its people.</li> </ul>	No specific action
15	Nation building and social cohesion	Our vision is a society where opportunity is not determined by race or birth right; where citizens accept that they have both rights and responsibilities. Most critically, we seek a united, prosperous, non-racial, non - sexist and democratic South Africa.	<ul> <li>Improving public services and spaces as well as building integrated housing and sport facilities in communities to ensure sharing of common spaces across race and class.</li> <li>Promote citizen participation in forums such as IDP's and Ward Committees.</li> <li>Work towards a social compact for growth, employment and equity.</li> </ul>

## 3.1.2.2 THE MEDIUM TERM STRATEGIC FRAMEWORK: 2014-2019 (MTSF)

The National Cabinet approved the new Medium Term Strategic Framework (MTSF) for 2014 to 2019 as the national implementation framework for the NDP. The MTSF defines the strategic objectives and targets for the National Government's current term of office. The MTSF is structured around 13 priority outcomes which cover the focus areas identified in the NDP, namely:

- i. Providing quality basic education;
- ii. Improving health care; or the health system;
- iii. Reducing crime;
- iv. Creating jobs;
- v. Developing the skills and infrastructure required by the economy;
- vi. Promoting rural development;
- vii. Creating sustainable human settlements;
- viii. Delivering effective and efficient local government and public service;
- ix. Protecting the environment;
- x. Fostering better international relations;
- xi. Enhancing social development;
- xii. Promoting social cohesion; and
- xiii. Nation building.

#### 3.1.2.3 NATIONAL KEY PERFORMANCE AREAS OF LOCAL GOVERNMENT

The National Government Strategic Plan for 2006 - 2011 set out Key Performance Areas (KPA) of Local Government. These remain relevant and this IDP has been developed to align to these KPA's and are:

- 1. Municipal transformation and institutional development;
- 2. Basic service delivery;
- 3. Local economic development;
- 4. Municipal financial viability and management;
- 5. Good governance and public participation.

#### 3.1.2.4 BACK TO BASICS

On 18 September 2014 a Back to Basics Local Government Summit was held in Midrand, Johannesburg and all Mayors and Municipal Managers were invited. The Back2Basics Programme is the planned programme of action for Local Government for 2014-2019 and must be implemented as a Presidential priority.

The Department of Co-operative Governance and Traditional Affairs (COGTA) assessed municipalities according to the following criteria:

- Political stability;
- \* Governance;
- \* Service delivery;
- \* Financial Management;
- \* Institutional management; and
- \* Community satisfaction.

Municipalities were then categorised into 3 groups on the basis of their performance.

**TABLE 8: NATIONAL BACK TO BASICS CLASSIFICATION OF MUNICIPALITIES** 

CATEGORY	CHARACTERISTICS
ТОР	<ul> <li>Above average performance;</li> <li>Deliver on developmental mandate;</li> <li>Innovation.</li> </ul>
MIDDLE	<ul> <li>Basics being performed;</li> <li>Acceptable service delivery;</li> <li>Functioning below acceptable level.</li> </ul>
воттом	<ul> <li>Municipalities performing unacceptably;</li> <li>Corruption;</li> <li>Negative Audits;</li> <li>Poor service delivery;</li> </ul>

	No community engagement.
--	--------------------------

**Bergrivier Municipality falls within the top category**. The following table provides an overview of the indicators of a municipality falling within the top category.

#### **TABLE 9: INDICATORS OF TOP PERFORMING MUNICIPALITIES**

#### TOP PERFORMING MUNICIPALITY INDICATORS

- Strong political and administrative leadership;
- Characterised by political stability;
- Councils meeting as legislated;
- Functional council and oversight structures;
- Regular report back to communities;
- Low vacancy rates;
- Collection rates above 80% on average;
- Spending on capital budgets above 80%;
- Continuity in the administration;
- Consistent spending of capital budgets;
- Consistent unqualified audit outcomes;
- Responsive to service delivery need;
- o Evidence of good administrative and financial management; and
- Performance driven by Integrated Development Plans, Budgets Compliance and Innovation.

Bergrivier was also, based on the above, rated as the 3<sup>rd</sup> best municipality in the country for 2016.

#### 3.1.3 PROVINCIAL PLANNING FRAMEWORK

# 3.1.3.1 PROVINCIAL STRATEGIC PLAN (2014 -2019)

The Provincial Strategic Plan sets out the Western Cape Government's vision and strategic priorities for their current term of office. It is informed by and aligns to the NDP. The Province's Vision for 2040 is:

"a highly skilled, innovation-driven, resource-efficient, connected, high-opportunity society for all".

The Provincial Strategic Plan was released by the Office of the Premier in 2014 and has 11 strategic objectives. The Provincial Strategic Plan focuses on "less for more" (fewer goals, select catalytic initiatives) and has 5 strategic goals. Each strategic goal has Strategic Objectives, Problem Statements, Game-changers, Strategic Priorities and Outcome Indicators and is meant to be backed by a plan to maintain continuous improvement on the lives of residents.

The following figure sets out the 5 strategic goals of the Provincial Strategic Plan. This was followed by the 3<sup>rd</sup> Presidential Local Government Summit on 6-7 April 2017 where the Back 2 Basics Phase 2 Programme was launched.

STRATEGIC GOAL 2: STRATEGIC GOAL 4: STRATEGIC GOAL 3: STRATEGIC GOAL 1: Improve education Enable a resilient, increase wellness, sustainable, quality Create opportunities outcomes and safety and tackle social opportunities for youth and inclusive living for growth and jobs development environment STRATEGIC GOAL 5: Embed good governance and integrated service delivery through partnerships and spatial alignment

FIGURE 2: WESTERN CAPE PROVINCIAL STRATEGIC GOALS (2014-2019)

Within the Provincial Strategic Plan, the Western Cape Government commits to seven priority interventions which are called game changers. These game changers are bold interventions that focus on either leveraging the best opportunities or tackling some of our greatest challenges in the Province. The game changers were identified from the strategic goals. Game changers focus on very particular, intractable problems and opportunities that need bold, innovative solutions. They should bring about transformative change that citizens can see and feel. The game changers focus on:

Project Khulisa Energy Security Broadband

Water and Sanitation for all New Living Model

Reduce the impact of alcohol E-Learning Engage Youth After School

FIGURE 3: PROVINCIAL GAME CHANGERS

The following table provides an overview of the alignment between the Provincial Strategic Goals, Objectives and Game Changers.

TABLE 10: ALIGNMENT BETWEEN PROVINCIAL STRATEGIC GOALS, OBJECTIVES AND GAME CHANGERS

PSG NO	PROVINCIAL STRATEGIC		OBJECTIVES	GAME CHANGERS	
	GOAL				
1	Create opportunities for growth and jobs	0	<ul> <li>Accelerating economic growth and job creation in our region.</li> <li>Grow the economy and create jobs through Tourism.</li> <li>Grow the economy and create jobs through Agri-processing.</li> <li>Grow the economy and create jobs through Oil &amp; Gas.</li> <li>Energy security for Western Cape business and investment growth.</li> </ul>	1)	Project Khulisa ("to grow")
2	Improve education outcomes and opportunities for youth development	0 0 0 0	Improve the level of language and maths. Increase the number and quality of passes in the NSC. Increase the quality of education provision in poorer communities. Provide more social and economic opportunities for our youth. Improve family support to children and youth and facilitate development.	2) 3)	E-Learning After School/ Engaged Youth
3	Increase wellness, safety and tackle social ills	0 0 0 0	Healthy communities. Healthy workforce. Healthy families. Healthy youth. Healthy children.	4)	Reduce the impact of alcohol
4	Enable a resilient, sustain- nable, quality and inclusive living environment	0 0 0	Enhanced management and maintenance of the ecological and agricultural resourcebase. Improved climate change response. Sustainable and integrated urban and rural settlements. Better living conditions for households, especially low income and poor households.	5) 6)	Water and sanitation for all New living model (Live- Work-Play)
5	Embed good governance and integrated service delivery through partner-ships and spatial alignment	0 0	Enhanced governance (including strategic partnerships). Inclusive society. Integrated management.	7)	Broadband

# 3.1.3.2 JOINT PLANNING INITIATIVE

The Municipality aligns to the Provincial Strategic Plan through the Joint Planning Initiative. The Joint Planning Initiative aims to facilitate and achieve joint planning and joint delivery of the National Development

Plan (Vision 2030), One-Cape 2040, the 5-year Medium Term Strategic Framework, the 5-year Provincial Strategic Plan and municipal Integrated Development Plans.

In October 2014, the joint planning process was rolled-out throughout the Province and is being implemented on an annual basis. Provincial departments meet regularly with municipalities in all five districts to identify long and medium-term joint priorities for possible implementation within the municipal milieu. It needs to be mentioned that the JPI programme is not being facilitated anymore.

During the public meeting in Dwarskersbos it was very clear that the heavy truck transport through the town and the lack of law enforcement of truck drivers, should be elevated to a JPI level. The upgrading of the road, pavements for pedestrians, speed calming measures and stop streets need to be investigated. It is clear that this problem is also being experienced from Elands Bay to Velddrif and that any new applications for mining should be viewed within the context of the impact heavy traffic has on this particular road.

The following projects were identified for implementation in the Bergrivier Municipal Area.

#### **TABLE 11: BERGRIVIER JOINT PLANNING INITIATIVES**

		AGREED JPI PROJECTS			
			DEPARTMENT		
1	Economic Growth Initiatives	1) Bergrivier Municipality to participate in the Berg River Improvement Project (BRIP)	DEA&DP		
		2) Task Team Communication to multi stakeholders on plans and progress			
		3) Community awareness and education to broaden participation in the Project			
		4) Enhance protected area status of other CBA's			
		5) Validate whether current initiatives need to be harnessed to provide more opportunities			
		6) Determine the need for more funding for the Berg River Estuary			
		1) Source funding for the implementation of the Harbour Development Plan and Precinct Plan (Pelican and Laaiplek harbours)	DEDAT		
		2) Explore tourism opportunities along river, coupled with Agri-tourism			
2	Education and Skills Development	1) Service level agreement between Social Development and Education	DSD		
		2) Adjustment of Curriculum to Suit Skills Need in the Municipality			
		3) Look at resourcing of the curriculum changes. Need to attract the correct skills in terms of educators and provide incentives in this regard			
		4) ABET initiative			
		5) FET Intervention: Satellite FET			
		6) Accommodation in terms of Education Facilities			
		7) Integration in Schools and Prioritise Infrastructure			
		8) Education in Farming Communities			
3	Investment in Bulk Infrastructure	Water and Infrastructure	DLG		
		Integrated Planning, Implementation and Funding for Appropriate Infrastructure and Enhanced Mobility			
		Joint planning and implementation			
		3) Integrated funding			
		4) Prioritisation of infrastructure projects  4. Prioritisation of infrastructure projects			
		,			
		<ul><li>7) Correct application of IDP as tool for integrated planning and infrastructure</li><li>8) Planning and funding for maintenance</li></ul>			
		9) Continuous engagements between various role-players			
		10) Rationalise various for optimal use			
4	Social Initiatives	Elevate the Status of the Community Safety Plan	DoCS		
4	Social illitiatives	1. Reduction of crime rates through the provision of resources and review of boundary delimitations of police stations.	DOCS		
		<ol> <li>Reduction of crime rates through the provision of resources and review of boundary definitiations of police stations.</li> <li>Implement mechanisms to limit the impact of heavy vehicles on infrastructure and ambience of towns.</li> </ol>			
		3. Reduction of crime rates through the provision of resources and review of boundary delimitations of police stations.			
		4. Implement mechanisms to limit the impact of heavy vehicles on infrastructure and ambience of towns.			

#### 3.1.3.3 ONE CAPE 2040

The One Cape 2040, which was published on 19 October 2012, is the Western Cape's agenda for joint action on economic development. Like the National Development Plan (NDP), it should be viewed as a vision and strategy for society, rather than a plan of government, despite the fact that all three spheres of government are essential for implementation. One Cape 2040 is designed to complement national planning while honing in on the regional uniqueness of the Western Cape. It aligns many of the conclusions of the National Development Plan, but has a narrower regional focus.

The One Cape 2040 challenge is;

"Creating a resilient, inclusive and competitive Western Cape with higher rates of employment, producing growing incomes, greater equality and an improved quality of life".

The One Cape 2040 vision is;

"A highly-skilled, innovation-driven, resource-efficient, connected, high opportunity and collaborative society".

One Cape 2040 identifies six transition areas with goals and primary change levers.

TABLE 12: ONE CAPE 2040 TRANSITION AREAS, GOALS AND PRIMARY CHANGE LEVERS

TRANSITION	GOALS	PRIMARY CHANGE LEVER
Knowledge transition	Every person will have access to a good education that will ensure he or she is	Working with parents and teachers to improve the learning and development
(Educating Cape)	appropriately skilled for opportunity.	environment of children.
	The Western Cape will enjoy a global reputation as a location of ecological, creative, scientific and social innovation excellence.	Structured innovation networks linking researchers with investors and entrepreneurs.
Economic access	Any person who wants to be economically	Intensive subsidised work experience
transition (Enterprising Cape)	active is able to secure work.	creation supplemented by job intermediation services.
	The Western Cape is recognised internationally as an entrepreneurial destination of choice.	Focus on social enterprise as a vehicle for economic growth and jobs.
Ecological transition	All people have access to water, energy and	Energy and water infrastructure and
(Green Cape)	waste services that are delivered on a sustainable resource-efficient manner.	regulation geared to sustainable resource use.
	The Western Cape is a recognised leader and innovator in the green economy.	Focus on social enterprise as a vehicle for economic growth and jobs.

TRANSITION	GOALS	PRIMARY CHANGE LEVER
Cultural transition (Connecting Cape)	The communities that make up the Western Cape are confident, welcoming, inclusive and integrated.	Programmes to build inter-community partnerships and cohesion.
	The Western Cape is regarded as a global meeting point between East and West and an important connector with the new markets of Africa, Asia and Latin America.	Expanded cultural and trade ties with targeted regions in Africa, Latin America and Asia.
Settlement transition (Living Cape)	The neighbourhoods and towns of the region are provide good quality of life to all and are accessible, have good public services and are rich in opportunity.	Shift from provision of subsidised housing to better household and community services including major improvement in public transport and pedestrian access.
	The Western Cape is ranked as one of greatest places to live in the world.	Fast, cheap and reliable broadband and a safe living environment.
Institutional transition	Ambitious socially-responsible leadership exists at all levels in our society.	Multi-level collaborations for innovation (EDP eco-system).
(Leading Cape)	The Western Cape is home to many world- class institutions in both the public and private spheres.	Leadership development to cultivate ambition and responsibility at all levels.

# 3.1.3.4 PROVINCIAL SPATIAL DEVELOPMENT FRAMEWORK (PSDF)

The purpose of the PSDF is inter alia to guide municipal integrated development plans (IDPs) and spatial development frameworks (SDFs). The PSDF aligns to the core spatial goals of ONE CAPE 2014. The PDSF identified 3 main areas of intervention which are subdivided into 9 objectives, each with its own action plans and policies. The following table provides an overview of the intervention areas and objectives of the PSDF.

**TABLE 13: INTERVENTION AREAS AND OBJECTIVES OF THE PSDF** 

INTERVENTIO	ON AREAS	OBJECTIVES		
Socio development	economic	1. Align the future settlement pattern of the Province with areas of economic potential and the location of environmental resources.		
		2. Deliver human development programmes and basic needs programmes wherever they are required.		
		3. Strategically invest scarce public resources where they will generate the highest socio economic returns.		
		4. Support land reform.		

INTERVENTION AREAS	OBJECTIVES
	5. Conserve and strengthen the sense of place of important natural, cultural and productive landscapes, artefacts and buildings.
Urban restructuring	6. End the apartheid structure of urban settlements.
	7. Conveniently locate urban activities and promote public and non-motorized transport.
Environmental	8. Protect biodiversity and agricultural resources.
sustainability	9. Minimize the consumption of scarce environmental resources particularly water, fuel, building materials, mineral resources, electricity and land.

#### 3.1.4 DISTRICT FRAMEWORK

The IDP of Bergrivier Municipality aligns to the strategic direction of the West Coast District Municipality (WCDM) as set out in its IDP and SDF. WCDM's vision, mission and strategic objectives are set out below.

The vision of the West Coast District Municipality is:

"A quality destination of choice through an open opportunity society"

The mission of the West Coast District Municipality is:

# "To ensure outstanding service delivery on the West Coast by pursuing the West Coast District Municipality's strategic objectives"

The strategic objectives of the West Coast District Municipality are:

- 1. To ensure the environmental integrity of the district is improved.
- 2. To pursue economic growth and the facilitation of job opportunities.
- 3. To promote the social well-being of residents, communities and targeted social groups in the district.
- 4. To provide essential bulk services to the district.
- 5. To ensure good governance and financial viability

Furthermore, the West Coast District Municipality has a number of regional strategies which Bergrivier Municipality recognizes in the planning process. These regional strategies are:

- Regional economic development strategy;
- Tourism strategy;
- o Integrated environmental strategy;
- Estuary management plan;
- Integrated coastal management plan;

- Disaster management plan;
- o District spatial development framework;
- GLS Master plan for bulk water system;
- o Bulk Infrastructure Master Plan;
- o Integrated Transport Plan;
- o Integrated waste management plan;
- Feasibility study on alternative water sources;
- Air quality management plan;
- Communication strategy; and
- Regional Climate change strategy.

## 3.1.5 A SUMMARY OF THE ALIGNMENT OF THE VARIOUS SPHERES' STRATEGIC GOALS

The following table is an overview of the alignment of the strategic goals of Bergrivier Municipality with the National Development Plan, the Western Cape Provincial Strategic Plan and the West Coast District Municipality.

**TABLE 14: ALIGNMENT OF STRATEGIC GOALS** 

NATIONAL DEVELOPMENT PLAN	WESTERN CAPE PROVINCIAL STRATEGIC PLAN	WEST COAST DISTRICT MUNICIPALITY	BERGRIVIER MUNICIPALITY
Economy and Employment	Embed good governance and integrated service delivery through partnerships and spatial alignment	To ensure good governance and financial viability	Strengthen financial sustainability and further enhancing good governance
Building a capable and developmental state	Embed good governance and integrated service delivery through partnerships and spatial alignment	To ensure good governance and financial viability	Strengthen financial sustainability and further enhancing good governance
Municipal Transformation and institutional development	Embed good governance and integrated service delivery through partnerships and spatial alignment	To ensure good governance and financial viability	Strengthen financial sustainability and further enhancing good governance
Basic Service Delivery	Embed good governance and integrated service delivery	To provide essential bulk services to the district	Sustainable service delivery

NATIONAL DEVELOPMENT PLAN	WESTERN CAPE PROVINCIAL STRATEGIC PLAN	WEST COAST DISTRICT MUNICIPALITY	BERGRIVIER MUNICIPALITY	
	through partnerships and spatial alignment			
Local Economic Develop- ment	Create opportunities for growth and jobs	To pursue economic growth and facilitation of job opportunities	Facilitate an enabling environment for economic growth to alleviate poverty	
Municipal financial viability and management		To ensure good governance and financial viability	Strengthen financial sustainability and further enhancing good governance	
Good governance and public participation	Embed good governance and integrated service delivery through partnerships and spatial alignment	To ensure good gover- nance and financial viability	Strengthen financial sustainability and further enhancing good governance	
Improving education, training and innovation	Improve education outcomes and opportunities for youth development		Promote a safe, healthy, educated and integrated community	
Building safer communities	Increase wellness, safety and tackle social ills	To promote the social well-being of residents, communities and targeted social groups in the district	Promote a safe, healthy, educated and integrated community	
Environmental sustainability and resilience	Enable a resilient, sustainable, quality and inclusive living environment	To ensure the environ- mental integrity of the district is improved	Create a sustainable, inclusive and integrated living environment	

# 3.2 INTEGRATION OF NATIONAL AND PROVINCIAL SECTOR DEPARTMENT PROGRAMMES

It is important to outline the medium-term macro-economic framework for the national and provincial budgets and the growth assumptions and fiscal policy targets on which the fiscal framework is based:

**TABLE 15: MACRO-ECONOMIC FRAMEWORK** 

2016/17			201	7/18	2018/19		2019/20
R billion/percentage of	2016	2017	2017	2018	2018	2019	
GDP	Budget						
Gross domestic product	4 388.4	4 409.8	4 750.7	4 741.2	5 161.3	5 129.2	5 545.5
Real GDP growth	1,20%	1,00%	1,90%	1,30%	2,50%	2,10%	2,30%
GDP inflation	6,40%	6,90%	6,30%	6,10%	6,00%	6,00%	5,70%
National budget framework							
Revenue	1 162.0	1 136.9	1 264.3	1 242.4	1 388.7	1 351.0	1 471.5
Percentage of GDP	26,50%	25,80%	26,60%	26,20%	26,90%	26,30%	26,50%
Expenditure	1 318.3	1 307.4	1 421.7	1 409.2	1 540.0	1 522.2	1 652.2
Percentage of GDP	30,00%	29,60%	29,90%	29,70%	29,80%	29,70%	29,80%
Main budget balance <sup>1</sup>	-156,3	-170,5	-157,4	-166,8	-151,3	-171,2	-180,7
Percentage of GDP	-3,60%	-3,90%	-3,30%	-3,50%	-2,90%	-3,30%	-3,30%
A positive number reflects a surplus and a negative number a deficit							
Source: National Treasury							

Source: 2017 Division of Revenue Act.

The following table and figures indicate provisional National and Provincial Department investment in the Bergrivier Municipal Area *and/or the need* for investment over the next 5 financial years. It is therefore important to distinguish between funded projects and projects listed that have been identified in community meetings, but not necessarily funded yet. The following table and figures indicate provisional National and Provincial Department investment in the Bergrivier Municipal Area and/or the need for investment over the next 5 financial years.

For <u>Bergrivier Municipality</u>, a total of <u>14 infrastructure projects</u> are planned by Provincial Departments for the MTEF period 2017/18 to 2019/20, as set out in more detail below. <sup>1</sup> **Note:** Attention is drawn to the fact that the infrastructure projects and related capital projects are in various different stages of implementation, with some being in the planning phase, others in implementation with construction happening, and some

<sup>&</sup>lt;sup>1</sup> Source: Western Cape Government: Provincial Treasury. Budget Estimates of Provincial Revenue and Expenditure, 2017. ISBN 978-0-621-45141-2. Published March 2017.

are in the process of being finalized and therefore in the 'close-out' phase. The information may be subject to change, depending on fiscal constraints and the availability of resources.

The summary of infrastructure and capital related projects, as classified in the Estimates of Provincial Revenue and Expenditure (EPRE 2017) are as follows:

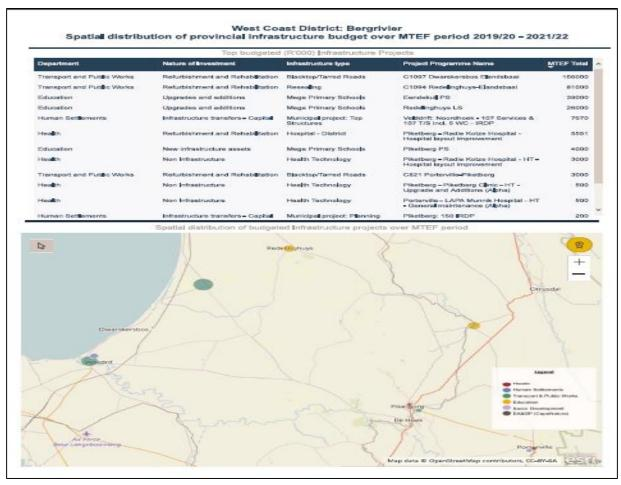
- i. The <u>Department of Transport and Public Works</u> have 9 infrastructure and/or capital expenditure projects listed over the MTEF for implementation with a budgeted allocation value of R 255 million over the period 2017/18 to 2019/20. All 9 projects are classified to achieve 'Economic Affairs' outcomes in other words, investment aims to support economic outcomes. The nature of the projects includes refurbishments, rehabilitation, upgrades and additions to roads;
- ii. The <u>Department of Education</u> listed 1 infrastructure and/or capital expenditure project which is in the process of close-out. No budgetary allocation over the MTEF exists. The classification is aimed at achieving 'Education' outcomes; and
- iii. The <u>Department of Health</u> listed 4 infrastructure and/or capital expenditure projects with a total MTEF budget of R 6,325 million aiming to achieve 'Health' outcomes. The projects include investment in health technology, and 2 projects involve refurbishments, upgrades and additions. No new infrastructure is planned for the MTEF period.

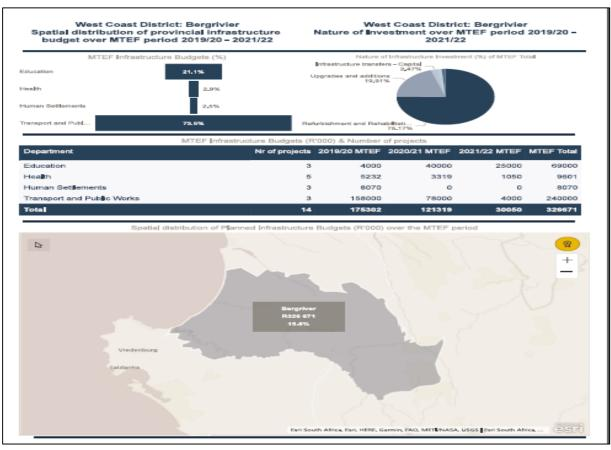
The specific projects listed in the Budget EPRE 2017 are as follows:

Number of Infra- structure Projects	Project Name	Type of Project		Economic Classification [e.g. outcome focus areas]
Western Cape: Department of	C821 Porterville-Piketberg	Refurbishment rehabilitation	and	Economic affairs
Transport and Public Works	C917 Piketberg-Velddrif	Refurbishment	and	Economic affairs
[9 Projects]	C835 Redelinghuys-Aurora rehabilitation		Economic affairs	
	regravel	Refurbishment rehabilitation	and	Economic affairs
	C981 De Hoek-Aurora-Versveldt Pass reseal	Refurbishment rehabilitation	and	Economic affairs
	C1094 Redelinghuys-Elandsbaai	Refurbishment	and	Economic affairs
	C835.1 Redelinghuys-Elandsbaai	rehabilitation		Economic affairs
	C916 Hopefield-Velddrif	Upgrades and additions		Economic affairs
	C917 PRMG Piketberg-Velddrif	Refurbishment rehabilitation	and	Economic affairs

Number of Infra- structure Projects	Project Name	Type of Project	Economic Classification [e.g. outcome focus areas]
	C981 PRMG De Hoek-Aurora-Versveld Pass reseal	Refurbishment and rehabilitation  Refurbishment and rehabilitation	
Western Cape: Department of Education [1 project]	Willemsvallei PS	Inappropriate structures - Primary School	Education
Western Cape: Department of Health [4 Projects]	CI830116: Piketberg - Radie Kotze Hospital - Hospital Layout Improvement  CH830091: Piketberg - Radie Kotze Hospital - HT - Psychiatric Examining Room	Hospital - District  Health Technology	Health Health
	CI810077: Piketberg - Piketberg Clinic - Upgrade and Additions CH810126: Velddrif - Velddrif Clinic - HT	PHC - Clinic  Health Technology	Health Health

The following is an overview of the Provincial capital spend in the Bergrivier municipal area for the new MTRF:





Planned and estimated expenditure for infrastructure can be depicted as follows:



The following table is an outline of current needs and/or newly expressed needs for infrastructure applicable to the relevant sector department:

## **TABLE 16: NATIONAL AND PROVINCIAL DEPARTMENT PROJECTS**

DEPARTMENT	NAME OF PROJECT:	PROJECT VALUE	MUNICIPALITY / LOCALITY	PROJECT DESCRIPTION	PROJECT TIMEFRAME	NEEDS IDENTIFIED BY COMMUNITY
	Water Quality Monitoring		Stellenbosch, Draken- stein and Bergrivier Municipalities	Monitoring points along the Berg and Breede Rivers (around potential pollution sources i.e., settlements, industry, agriculture)	2017/18 - 35 monitoring sites	Clean drinking water
	Training	R 67,040.00	Not specified	Training on integrated waste management principles		Effective waste management
Environmental Affairs and Development	Public Launching Sites	R 138,000.00	Not specified	Listing of Public Launch Sites across the Western Cape.( Jetty)		
Planning	RSEP		Bergrivier	Development of an integrated spatial plan for Piketberg	2017/18 – 2019/20	
	SDF	R 1 000 000.00	Bergrivier	Application for funding to review Bergrivier SDF	2017/18	
	Mismanagement of dunes in Kersbosstrand		Bergrivier - Dwarskersbos			Mismanagement of dunes in Kersbosstrand
	MIG Projects (MIG Values)	R 3,376,076.00	Porterville	New Bulk Water Ph2: Deepening of Dam		
	,	R 1,388,546.00	To be determined	Upgrade Sports Fields	2016/17	
Local		R 800,710.00	Piketberg	Cricket Fields		
Government	MIG Projects (MIG Values)	R 6,000,000.00	Piketberg	New 2Ml Reservoir		
		R 800,000.00	Porterville	Upgrade Waste Water Treatment Plant	2016/17	
		R 4,345,000.00	Eendekuil & Redelinghuys	New Solid Waste Collection Sites		

DEPARTMENT	NAME OF PROJECT:	PROJECT VALUE	MUNICIPALITY / LOCALITY	PROJECT DESCRIPTION	PROJECT TIMEFRAME	NEEDS IDENTIFIED BY COMMUNITY
		R 3,000,000.00	To be determined	Upgrade Sports Fields		
		R 14,200,000.00	Porterville	Upgrade Waste Water Treatment Plant	2016/17 & 2017/18	
		R 2,655,000.00	Eendekuil & Redelinghuys	New Solid Waste Collection Sites	2017/18	
	Review of Integrated Transport Plan	R 1,466,666.00	West Coast District and 5 B-Municipalities	Compliance with Section 36 of the National Land Transport Act (Act 5 of 2009).	2015/16	
	Roads Maintenance	R 15,243,000.00	Bergrivier	Reseal	2015/16	
		R 1,746,000.00		Rehabilitation		
		R 7,598,000.00		Regravelling		
		R 28,148,000.00		Upgrade to surfaced		
		R 28,809,000.00	Bergrivier	Reseal	2016/17	
		R 0.00		Rehabilitation		
		R 34,707,000.00		Regravelling		
		R 2,217,000.00		Upgrade to surfaced		
		R 1,054,000.00	Bergrivier	Reseal	2017/18	
Transport and		R 359,000.00		Rehabilitation		
Public Works		R 995,000.00		Regravelling		

DEPARTMENT	NAME OF PROJECT:	PROJECT VALUE	MUNICIPALITY / LOCALITY	PROJECT DESCRIPTION	PROJECT TIMEFRAME	NEEDS IDENTIFIED BY COMMUNITY
		R 0.00		Upgrade to surfaced		
	Upgrading of Road			Road between Velddrif and Piketberg	2016/17	
	Upgrading of road			Road between Piketberg and Porterville	2016-2018	
	Upgrading of road			Road between Porterville and Saron	2016-2018	
	Upgrading of road					Road between Aurora and Redelinghuys
	Properties			Maintenance of all properties in Bergrivier	Continuous	Maintenance of all properties in Bergrivier
	Signage			Signage for school children on farm roads in Ward 1		Signage for school children on farm roads in Ward 1
	Reconstruction of Pass			Reconstruction of Dasklip Pass		Reconstruction of Dasklip Pass
	Funding for Precinct Plan			Funding for Precinct Plan in Porterville – redesign of Voortrekker Road		Funding for Precinct Plan in Porterville – redesign of Voortrekker Road
	Access road across N7			Access road across N7 in Piketberg		Access road across N7 in Piketberg
	Road and bridge			Improvement of road and bridge in Eendekuil		Improvement of road and bridge in Eendekuil

DEPARTMENT	NAME OF PROJECT:	PROJECT VALUE	MUNICIPALITY / LOCALITY	PROJECT DESCRIPTION	PROJECT TIMEFRAME	NEEDS IDENTIFIED BY COMMUNITY
	Reseal of road			Reseal of road through Dwarskersbos		Reseal of road through Dwarskersbos
	Pedestrian crossing			Pedestrian crossing in Dwarskersbos		Pedestrian crossing in Dwarskersbos
	Embankments			Rehabilitation of embankments at Carinus Bridge in Velddrif		Rehabilitation of embank- ments at Carinus Bridge in Velddrif
	Clinics			Clinic in Redelinghuys		Clinic in Redelinghuys
	Clinics			Mobile clinics in Bergrivier		Mobile clinics in Bergrivier
	Day care facility			Day care facility for the elderly in Porterville		Day care facility for the elderly in Porterville
	Clinic			Extension of clinic in Wittewater and Goedverwacht		Extension of clinic in Wittewater and Goedverwacht
Dept of Health	Clinic and hospital			Upgrading of clinic and hospital in Piketberg		Upgrading of clinic and hospital in Piketberg
	Rehabilitation centre			Rehabilitation centre in Wittewater and Goed-verwacht		Rehabilitation centre in Wittewater and Goed- verwacht
	Clinic			Extension of clinic and wheelchair friendly in Noordhoek		Extension of clinic and wheelchair friendly in Noordhoek

DEPARTMENT	NAME OF PROJECT:	PROJECT VALUE	MUNICIPALITY / LOCALITY	PROJECT DESCRIPTION	PROJECT TIMEFRAME	NEEDS IDENTIFIED BY COMMUNITY
	Clinic and hospital			Extension of clinic and hospital in Velddrif		Extension of clinic and hospital in Velddrif
	School			New School in Piketberg for Grade R		New School in Piketberg for Grade R
	Hostels			Hostels to be kept open in Steynville every weekend		Hostels to be kept open in Steynville every weekend
	School for disabled			School for disabled in Porterville (Monte Bertha)		School for disabled in Porterville (Monte Bertha)
	School		Porterville	Development of a new high school in Porterville		New High school in Porterville
Dept of Education	ECD		Piketberg	New ECD crèche in Ward 3 and Eendekuil (Ward 5)		New ECD crèche in Ward 3 and Eendekuil (Ward 5)
	Technical Training		Piketberg	Establishment of a Technical training facility in Piketberg for the whole region		Establishment of a Technical training facility in Piketberg for the whole region
	Afterschool programme			Development of an Afterschool Care Programme		Development of an After- school Care Programme
	Maths literacy			Programme for maths literacy		Programme for maths literacy
	Xhosa Primary School			Xhosa Primary School in Noordhoek		Xhosa Primary School in Noordhoek

DEPARTMENT	NAME OF PROJECT:	PROJECT VALUE	MUNICIPALITY / LOCALITY	PROJECT DESCRIPTION	PROJECT TIMEFRAME	NEEDS IDENTIFIED BY COMMUNITY
	Schools			Amalgamation of schools in Noordhoek having 1 primary and 1 secondary school		Amalgamation of schools in Noordhoek having 1 primary and 1 secondary school
	Youth Café			Youth Café in Velddrif		
	Youth Café			Youth Café expanded to Piketberg		Youth Café expanded to Piketberg
	LDAC			Local Drug Action Committee and Programme in all Bergrivier towns		
	Creches on farm			Creches on farms in Ward 1		Creches on farms in Ward 1
Dept of Social Services	Soup kitchen and night shelter			Soup kitchen and night shelter in Piketberg and Redelinghuys		Soup kitchen and night shelter in Piketberg and Redelinghuys
	Home for elderly and disabled			Home for elderly and disabled in Piketberg, Eendekuil and Wards 6 & 7		Home for elderly and disabled in Piketberg and Eendekuil and Wards 6 & 7
	Teenage pregnancy			Teenage pregnancy programmes in Eendekuil		Teenage pregnancy programmes in Eendekuil
	Elderly			Support programmes needed for elderly		Support programmes needed for elderly
Dept of Sport & Cultural Affairs	Libraries			One combined library for Piketberg		One combined library for Piketberg

DEPARTMENT	NAME OF PROJECT:	PROJECT VALUE	MUNICIPALITY / LOCALITY	PROJECT DESCRIPTION	PROJECT TIMEFRAME	NEEDS IDENTIFIED BY COMMUNITY
Office of the Premier	E-Centres			E-centres in Piketberg, Porterville, Redeling- huys, Aurora, Goedverwacht & Wittewater		E-centres in Piketberg, Porterville, Redelinghuys, Aurora, Goedverwacht & Wittewater
National and/ or Provincial Treasury	Internal Audit			Funding for additional audit capacity		Funding for additional audit capacity
	Housing on farms			Housing on farms in Ward 1 & 5 (Piket-boberg)		Housing on farms in Ward 1 & 5 (Piket-bo-berg)
	Housing needs in Ward 2, 4, 5, 6			Housing needs in Ward 2, 4, 5, 6		Housing needs in Ward 2, 4, 5, 6
Department of Human Settlement	Toilets and bathrooms to be build inside house in Redelinghuys			Toilets and bathrooms to be build inside house in Redelinghuys		Toilets and bathrooms to be build inside house in Redelinghuys
	Replace "pit latrines" in Eendekuil			Replace "pit latrines" in Eendekuil		Replace "pit latrines" in Eendekuil
	Toilets and bathrooms to be build inside house in Noordhoek & Laaiplek			Toilets and bathrooms to be build inside house in Noordhoek & Laaiplek		Toilets and bathrooms to be build inside house in Noordhoek & Laaiplek
Department of Water and Sanitation	Sanitation for farm workers			Sanitation for farm workers in Ward 1		Sanitation for farm workers in Ward 1

DEPARTMENT	NAME OF PROJECT:	PROJECT VALUE	MUNICIPALITY / LOCALITY	PROJECT DESCRIPTION	PROJECT TIMEFRAME	NEEDS IDENTIFIED BY COMMUNITY
	Services			Services to be delivered in Wittewater and Goedverwacht		Services to be delivered in Wittewater and Goed- verwacht
	Construction of roads			Construction of roads in Wittewater and Goedverwacht		Construction of roads in Wittewater and Goed- verwacht
Private property	Streetlights			Streetlights in Goedverwacht and Wittewater		Streetlights in Goed- verwacht and Wittewater
	Maintenance of marine water ways			Maintenance of marine water ways in Port Owen		Maintenance of marine waterways in Port Owen
	Launching site			Repair of launching site in Rooibay, Velddrif		Repair of launching site in Rooibay, Velddrif
Department of Justice	Magistrates			Complaints about magistrates in Porterville		Complaints about magistrates in Porterville
South African Police Services	Police services			Inadequate policing services in Porterville		Inadequate policing services in Porterville

# 3.3 ALIGNMENT BETWEEN MUNICIPAL SECTOR PLANS, FRAMEWORKS, PROGRAMMES AND BY-LAWS

The above discussion depicts how the Municipality's development priorities relate to specific sector plans, frameworks and programmes. In some cases a development priority addresses more than one sector plan, framework and programme. This overlap occurs as a result of an integrated approach to the development of plans. The following table reflects the inter-relatedness between the municipal sector plans, frameworks and programmes.

TABLE 17: ALIGNMENT BETWEEN MUNICIPAL SECTOR PLANS, FRAMEWORKS & PROGRAMMES

FRAMEWORK / SECTOR PLAN	SDF	DMP	HP	WSDP	LED	LBSAP	RISK REG	AQMP	IWMP	CCAP	CSP	ICT Plan
Spatial Development Framework (SDF)			1	√	٧	√						
Revised Disaster Management Plan (DMP)				1		1	1	1		1		
Housing Pipeline (HP)	1		٧	1			1		1	1	1	
Water Services Development Plan (WSDP)	1	1	1			1		1				
LED Strategy (2015)	٧						1				1	
Local Biodiversity Strategic And Action Plan (LBSAP)	1	1		1				1	1	1		
Risk Register (RR)		1			1						1	1
Air Quality Management Plan (AQMP)		1				1			1	1		
Integrated Waste Management Plan (IWMP)		1	1	1	1	1		1		1		
Climate Change Adaption Plan (CCAP)		1	1	1		1		1	1			
Community Safety Plan (CSP)			1		1		1				1	
CT Strategic Plan (ICT)							1					1

# CHAPTER 4: BASELINE - SITUATIONAL ANALYSIS



**Beautiful West Coast coastline between Velddrif and Dwarskersbos** 

Photographer unknown: Photo provided

## 4.1 GEOGRAPHIC OVERVIEW

Bergrivier Municipality is situated in the West Coast District of the Western Cape Province. The Municipality is bordered to the north by Cederberg Municipality, to the west by Saldanha Bay Municipality, to the south by Swartland Municipality and to the east by Drakenstein and Witzenberg Municipalities.

The Municipality covers a geographic area of approximately 4 407, 04 km² and is geographically diverse. It includes 9 urban settlements, approximately 40 kilometres of coastline and a vast rural area. The main urban settlements that constitute the Municipality are: Piketberg which is the administrative seat, Porterville, Velddrif (which includes Port Owen, Laaiplek and Noordhoek), Dwarskersbos, Eendekuil, Aurora, Redelinghuys, Goedverwacht and Wittewater. The latter two are Moravian settlements on private land.

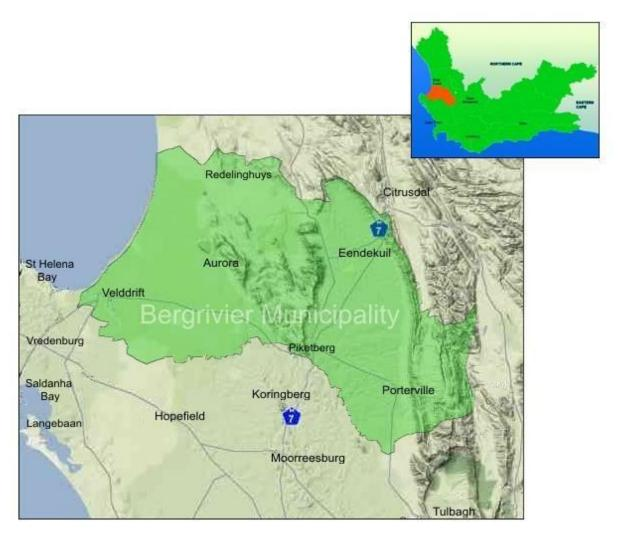


FIGURE 4: MAP OF BERGRIVIER MUNICIPALITY

## 4.2 WARD DELIMITATION

The ward demarcation of Bergrivier Municipality was changed for the 2016 municipal election in accordance with the Local Government Municipal Demarcation Act, 1998 (Act 27 of 1998) (Demarcation Act) and was

demarcated into 7 (seven) wards. Although the Municipality had 7 wards prior to this, the new demarcation brought about significant changes which impact on municipal planning, information management and community participation practices. The following is a table outlining the new ward demarcation in comparison to the former demarcation:

**TABLE 18: COMPARISON OF WARD DEMARCATIONS** 

WARD	2016 ELECTION DEMARCATION	FORMER DEMARCATION
1	Comprises Porterville Town, Voorberg and the rural area to the North of Porterville	Porterville Town and the rural area to the North of Porterville
2	Comprises the remainder of Porterville (Monte Bertha) and the rural area to the South of Porterville	The remainder of Porterville (Monte Bertha), the rural area to the South of Porterville and the Voorberg prison
3	Comprises the Western and Southern portion of Piketberg Town, De Hoek, Wittewater and Goedverwacht	Western and Southern portion of Piketberg Town, Eendekuil and an extensive rural area;
4	Predominantly urban and comprises the North Eastern portion of Piketberg Town	Predominantly urban and comprises the North Eastern portion of Piketberg Town
5	Comprises the Western and Southern portion of Eendekuil, Redelinghuys and Genadenberg which belong to the Moravian Church of South Africa	Predominantly rural with a smattering of private settlements including Wittewater, Goedverwacht and Genadenberg which belong to the Moravian Church of South Africa and De Hoek, a private residential area situated on the premises of the Pretoria Portland Cement factory (PPC) a few kilometres to the south of Piketberg
6	Predominantly rural and comprises the towns of Aurora, Noordhoek and Dwarskersbos and the rural areas between these settlements	Predominantly rural and comprises the towns of Aurora, Redelinghuys and Dwarskersbos and the rural areas between these settlements
7	Predominantly urban coastal settlement and comprises Velddrif which includes Port Owen and Laaiplek	Predominantly urban coastal settlement and comprises  Velddrif which includes Noordhoek, Port Owen and Laaiplek

(Note: Maps indicating individual wards are contained in the ward plans / profiles in Chapter7 of the IDP.)

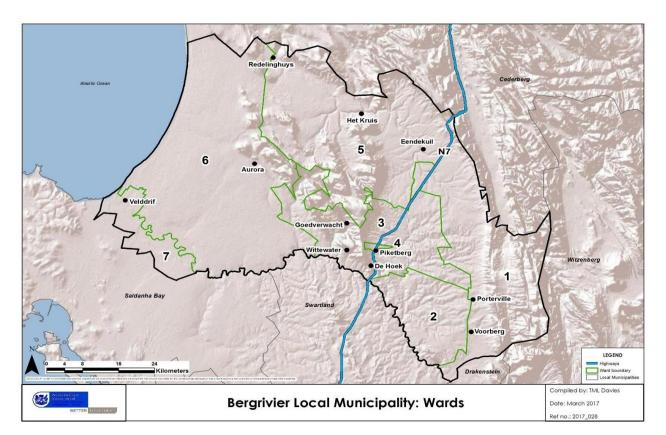


FIGURE 5: NEW WARD DEMARCATION

## 4.3 SITUATIONAL ANALYSIS

#### 4.3.1 PURPOSE OF SITUATION ANALYSIS

This Chapter provides an overview of the current state of development within the Municipality and includes a demographic, social, economic and environmental profile. A profile of the community's access to basic services, including housing, is also included. This overview is important as it provides a baseline that needs to inform future planning and needs to ensure that the major challenges are being addressed.

#### 4.3.2 DEMOGRAPHIC PROFILE

Demographics is broadly defined as the study of population dynamics that include number of people living in an area, number of households, birth and death rates, migration patterns, age, race, gender and life expectancy. It is important to understand the profile of a community as it forms the basis of the socioeconomic reality of the area.

Various sources of statistics have been used as the statistics of 2011 conducted by Statistics South Africa is outdated. Where statistics have not been available for specific aspects, StatsSA is still used. The sources are predominantly the MERO (Municipal Economic Review Outlook)-2015 report and the Social Economic Profile (SEP) compiled by the Western Cape Government. The sources for the ward plans, however, also

include a basic survey undertaken by the municipality in consultation with the West Coast District Municipality and funded by Provincial Treasury. The survey was conducted in March 2017.

The purpose of this section is therefore to provide statistics of Bergrivier Municipality as a whole as to develop a holistic profile of the municipal area. Detailed ward level statistics are included in the Ward Plans (See Chapter 7.)

## 4.3.2.1 POPULATION

## i. South African population

55, 9 million people (June 2016) currently live in South Africa.

#### ii. Western Cape Population

The population of the Western Cape is as follows:

## Total Population

2011 Census	2016 Community Survey
5 822 734	6 279 730

#### Households

2011 Census	2016 Community Survey
1 634 000	1 933 876

# • Population Growth Rate in Western Cape:

Per annum 2001-2011	
2.6%	

## iii. West Coast District Population

The West Coast District Population is outlined in the table below. Bergrivier Municipality has the second smallest population in the West Coast District.

TABLE 19: WEST COAST DISTRICT POPULATION

		Male			Female			Total
Black African	Coloured	Indian/ Asian	White	Black African	Coloured	Indian/ Asian	White	Total

DC1: West Coast	38508	145239	770	32642	32606	152188	306	34144	436 403
WC011: Matzikama	2615	28804	-	4371	1599	29303	22	4333	71 047
WC012: Cederberg	3396	19924	-	3456	2864	20187	-	3122	52 949
WC013: Bergrivier	1398	24871	80	6219	1388	26711	-	6807	67 474
WC014: Saldanha Bay	19462	29351	164	6608	17427	31207	14	6940	111 173
WC015: Swartland	11638	42290	526	11989	9327	44780	269	12943	133 762

Community Survey 2016

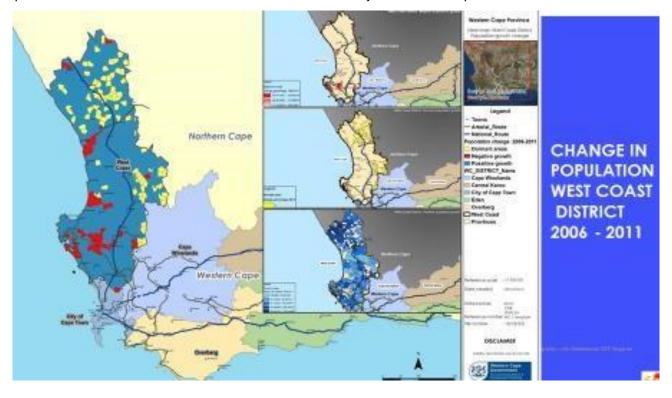
It needs to be recognized that other sources provide different figures and the projections of the study of PWC differ slightly from the projections from the Community Survey 2016:

TABLE 20: PROJECTIONS OF POPULATION IN WEST COAST: PWC

	Populat	tion Projections	for DC1 Loca	al Municipalities:	2011 to 2040	
Year	Matzikama	Cederberg	Bergrivier	Saldanha Bay	Swartland	Total
2011	67,147	49,770	61,896	99,192	113,767	391,773
2012	67,927	50,387	62,901	101,255	115,425	397,895
2013	68,712	50,999	63,900	103,312	117,072	403,995
2014	69,495	51,603	64,892	105,351	118,704	410,045
2015	70,274	52,198	65,874	107,366	120,314	416,025
2016	71,047	52,782	66,847	109,355	121,898	421,929
	Populatio	n Projections fo	or DC1 Local I	Municipalities: 20	011 to 2040	
Year	Matzikama	Cederberg	Bergrivier	Saldanha Bay	Swartland	Total
2017	71,813	53,355	67,807	111,315	123,452	427,742
2018	72,569	53,917	68,754	113,238	124,970	433,447
2019	73,315	54,464	69,686	115,124	126,448	439,037
2020	74,049	54,999	70,600	116,972	127,884	444,503
2021	74,770	55,520	71,497	118,778	129,278	449,843
	1		72,375	120,542	130,629	455,052
2022	75,478	56,028	72,373	120,342	130,023	433,032

2024	76,852	54,000	74,073	123,951	133,210	465,086
2025	77,521	57,467	74,892	125,600	134,440	469,921
2026	78,175	57,923	75,693	127,219	135,632	474,642
2027	78,814	58,366	76,476	128,810	136,791	479,257
2028	79,440	58,796	77,241	130,376	137,919	483,772
2029	80,050	59,217	77,989	131,920	139,017	488,192
2030	80,645	59,627	78,722	133,444	140,086	492,524
2031	81,224	60,025	79,441	134,949	141,130	496,768
2032	81,785	60,414	80,147	136,435	142,148	500,929
2033	82,329	60,791	80,840	137,904	143,142	505,006
2034	82,854	61,159	81,520	139,354	144,112	508,999
2035	83,362	61,517	82,187	140,786	145,055	512,908
2036	83,850	61,865	82,841	142,200	145,977	516,733
2037	84,321	62,203	83,482	143,593	146,873	520,472
2038	84,772	62,528	84,110	144,966	147,746	524,122
2039	85,203	62,844	84,724	146,315	148,594	527,680
2040	85,615	63,147	85,325	147,641	149,417	531,145
Growth	18,468	13,377	23,429	48,449	35,650	139,372
% Growth	0.82%	0.84%	1.11%	1.38%	0.94%	1.06%

The following map provides a regional perspective on the change in population in the West Coast for the period 2006 – 2011 with a clear indication of where the major nodal developments are:



It is important to list the collective major areas of concern in the West Coast as to contextualise the major challenges of Bergrivier. These major areas of concern for the whole of the West Coast District include:

- Rising population and poor households;
- Households with no income;
- High unemployment rate and in-migration;
- Cost of housing;
- Informal dwellers;
- Teenage pregnancies;
- ART and TB patient loads;
- Lower immunisation coverage;
- Sustainability of service levels;
- Shortage of relevant and appropriate human resource;
- Water & other resources, including funding;
- · Increasing cost and unaffordability of basic services; and
- Climate change and effect on agriculture.

# iv. Bergrivier Municipality Population

## Population statistics

The following sources of statistics estimate the population of Bergrivier municipal area:

**TABLE 21: SOURCES OF STATISTICS** 

Source	Total estimated population size in 2017	Total estimated population size in 2020	Total estimated population size in 2023	Total estimated population size in 2030	Total estimated population size in 2040
SEP (2017)	<del>67 807</del> 68 751	70 597	<del>73 234</del> 73 232	Not provided	Not provided
Community Survey 2016	67 474	Not provided	Not provided	Not provided	Not provided
PriceWaterhouse Coopers	67 807	70 600	73 234	78 722	85 325

(The population figure for Bergrivier Municipality in 2001 was 46 327 and increased substantially to 61 897 in 2011, which was indicative of extensive migration into the Municipal Area. This translates to a population

growth of 2.8% per annum.). It need to be emphasized that the growth rate per annum varies from source to source as the PWC growth rate is stated as 1.11 % and the Social-Economic Profile of 2017 states it as 1.3

%. The above variation in population statistics can best be outlined in the following figure:



FIGURE 6: VARIATION IN POPULATION STATISTICS

## Population per town

The following table indicates the population dispersion by town / area:

**TABLE 22: POPULATION PER TOWN** 

TOWN / AREA	2011	2016
Redelinghuys	581	574
Bergrivier Rural Area	21 758	24 497
Eendekuil	841	1 530
Dwarskersbos	341	670
Aurora	342	578
Velddrif	7 327	11 017
Goedverwacht	No data	1 979
Beaverlac	59	64
Piketberg	9 271	12 075

TOWN / AREA	2011	2016
De Hoek	330	360
Wittewater	849	848
Porterville	5 864	7 057
TOTAL	61 897	64 474

Statistics South Africa: Census 2011 and Community Survey 2016 and Source: DEADP / Stats SA Notes:

- 1. Bergrivier has a relatively large non-urban population (39.6 %, 2011);
- 2. Bergrivier had a relatively large and proportionately stable rural population in the period 2001 to 2011 (40.9 %, 2001; 39.6 %, 2011). The rural population grew by 2.6 % per annum on average from 2001 to 2011 while the settlement population grew by 3.2 % on average in the same period. Bergrivier population growth slowed to 1.7 % per annum in the period 2011-2016;
- 3. The main urban centres of Piketberg (19.5 % pop.), Velddrif (17.8 % pop.) and Porterville (11.4 % pop.) have grown at 30 %, 50 % and 20 % respectively from 2001 to 2011;
- 4. Municipal Population growth from 2011 to 2016 was 1.7 % per annum which was down from the 2.6 % from 2001 to 2011.

The following map outlines the distribution of the population per town:

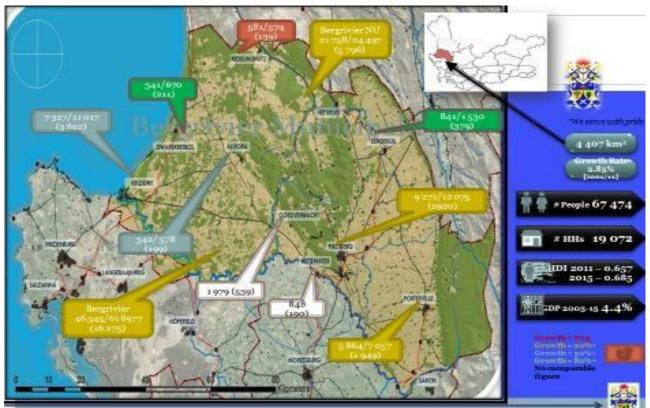


FIGURE 7: POPULATION DISTRIBUTION PER TOWN

Population statistics per gender

The gender composition between 2001 and 2011 remained relatively unchanged and well balanced, with a slightly higher ratio of females to males. However, it is projected that the split between males (48, 6 %) and females (51, 4 %) in 2017 will change slightly in 2023 with males on 48,5 % and females 51,5 %. The following figure outlines the gender dispersion:

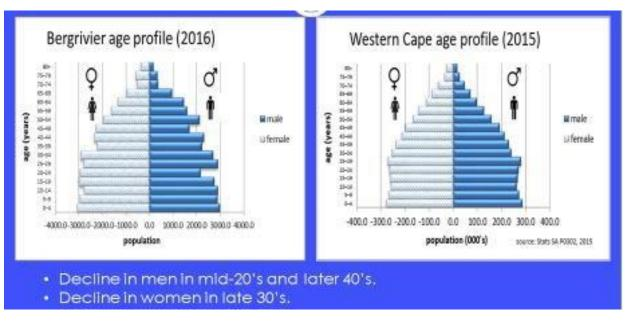


**FIGURE 8: GENDER DISPERSION** 

Source: Community Survey 2016

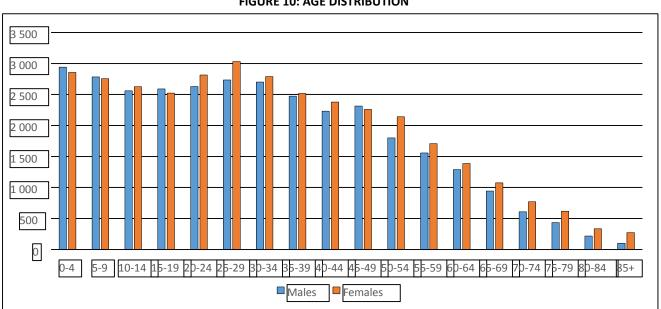
## Population statistics per age

The population is predominantly youthful with 58 % of the population falling within the national definition of youth (under 35). There is a significant increase of 24.2 % in this age group. (See section on youth).



**FIGURE 9: AGE DISPERSION** 

The following figure outlines the age distribution of Bergrivier according to SEP 20167:



**FIGURE 10: AGE DISTRIBUTION** 

Socio-Economic Profile: 2016 2017

As can be seen above, the majority of Bergrivier municipality's population in within the younger age category. It is also noticeable that the concentration of female is lower than males in the younger age groups, but from age 20, the female concentration in each age group is generally greater than that of males. The reason for this could be that males leave the region for work opportunities (*Source: SEP 2017*)

#### • Population statistics per race

The racial composition between 2001 and 2011 has changed slightly, with the Black African population increasing by 5.3 % and the Coloured population diminishing by 4.8 %. The following figure outlines the statistics of the 2016 Community Survey on the racial composition:

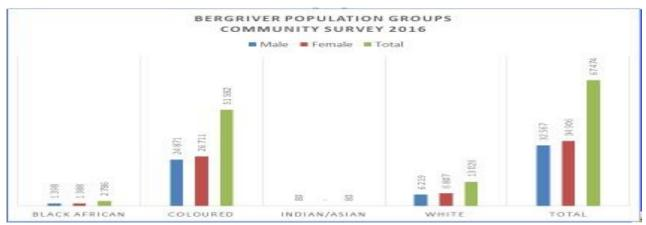
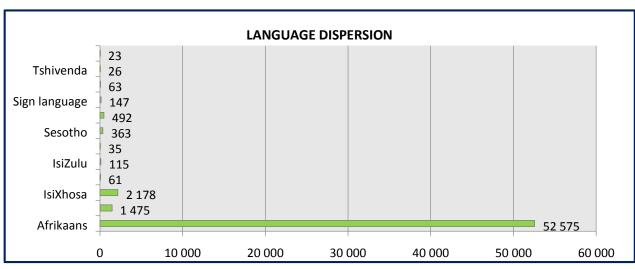


FIGURE 11: RACIAL COMPOSITION

Source: Community Survey 2016

#### Population statistics per language

The predominant language in the Municipal Area remains Afrikaans which is spoken by 91 % of the population. This is also the predominant language in all wards, followed by isiXhosa and English. In Wards 1, 4, 5 and 7, isiXhosa is the second most predominant language while in Wards 2, 3 and 6 English is the second most predominant language.



**FIGURE 12: LANGUAGE DISPERSION** 

(Statistics South Africa: Census 2011)

## 4.3.2.2 HOUSEHOLDS

Basic service delivery should be informed by credible and accurate number of households within a municipal area. There were 16 275 households in 2011 (Census 2011) and the Community Survey 2016 estimate is a number of 19 072 households.

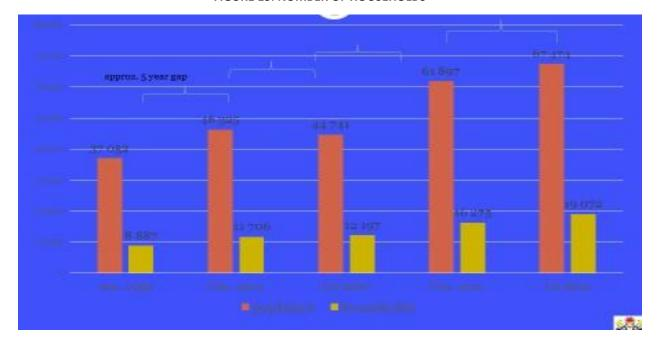


FIGURE 13: NUMBER OF HOUSEHOLDS

## Age Cohort

Bergrivier experience rising dependency ratios as seen below. Higher dependency ratios imply that economic dependents (children and elderly) can have implications for social, economic and labour market and therefore greater pressure on social systems and the delivery of basic services.

**YEAR CHILDREN 0-14 YEARS WORKING AGE 15 – 65 YEARS AGED 65+ DEPENDENCY RATIO** 2011 <del>15 431</del> 15 428 42 1348 42 140 4 328 46.9 <del>2017</del> 2019 <del>16 528</del> 17 681 <del>45 896</del> 45 273 5 383 7 618 47.7 46.3 <del>2023</del>-2024 48.9 49.1 <del>17 420</del> 19770 49 170 49 615 6 644 9 667

**TABLE 22: DEPENDENCY RATIO** 

Source: SEP 2018

An important source of statistics is also the number of refuse removal accounts as at the end of the previous financial year. This is considered to be a reliable data source as Bergrivier does not have informal

townships and each and every household receive an account for refuse removal. There is a total of  $9\,210$  9 523 urban households in the Municipality to which the municipality renders a service to (2015/16) of which  $1\,793$  1 753 are poor (indigent). This figure constitutes  $19.46\,\%$  18.41 % of the total number of households and is a decrease from the previous years where indigent households constituted 20.12 % of the total number of households. Indigent households are defined as households where the combined monthly income of the household is less than the equivalent of two state pensions plus  $10\%\,40\,\%$ .

**HOUSEHOLDS** 2012/13 2013/14 2014/15 ■ Total households ■Indigent households ■ Non-indigent households

FIGURE 14: HOUSEHOLD DISPERSION

(Annual Report of 2014/15)

The map below is an overview of the socio-economic index of all the municipal areas in the Western Cape and clearly contextualise Bergrivier in relation to the other municipal areas.



FIGURE 15: SOCIO- ECONOMIC INDEX OF WESTERN CAPE

## 4.3.3 SOCIAL PROFILE

This section provides a brief social profile of the Bergrivier Municipality in terms of:

- 4.3.3.1 Education
- 4.3.3.2 Youth
- 4.3.3.3 Health care
- 4.3.3.4 Poverty
- 4.3.3.5 Safety and Security
- 4.3.3.6 Social Wellness: Substance Abuse

#### **4.3.3.1 EDUCATION**

Education is the functional mandate of the Department of Education, but the impact of shortcomings within the education system and the lack of skills impact on the Municipality. The Municipality therefore has a vested interest in working co-operatively with the Department of Education and related departments whose functional mandates fall within the realm of social development.

Skills are an essential contributor to the development of individuals, businesses, societies and economies. Their importance is even more pronounced in the South African context where high levels of structural

unemployment among the youth is still more prevalent than in other emerging economies. According to the National Planning Commission (2012; 98), South Africa is experiencing a youth bulge, and this represents an opportunity for positive growth if young people are meaningfully employed, but poses a potential for grave social instability if they are not. While low skill levels and lack of experience are widely known as the primary causes of unemployment amongst youth, it is also becoming increasingly apparent that a large number of young graduates are unable to find employment due to an education system that is supplying industry with skills that are either inadequate or irrelevant. Globally, apprenticeship based learning remains the most effective learning methodology that produces high quality workers that have the skills that employers actually need. One of the biggest challenges facing the Western Cape and the rest of the country is the millions of young South Africans who want to work but cannot find a job. The Labour Force Surveys released by Stats SA on a quarterly basis reveal that the unemployment rate among youth (aged 15-34 years) is consistently higher than the adult unemployment rate in all provinces. For instance, as of 2015 the South African unemployment rate amongst adults (35-64 years) was estimated at 17 %, while it was a staggering 37 % amongst young people.

It is estimated that approximately half a million jobs remain vacant because of a lack of the appropriate skills. These shortages are felt particularly in the fields of maths and science, with a lack of skills in fields such as engineering and ICT as well as a growing shortage of vocational and technical skills (artisans) such as electricians, welders and mechanics, which is seriously hampering economic growth. The national scarce skills list released by national government reveals that 18 of the top 31 scarce skills in the country fall within the artisan sector. The shortage is set to worsen with the National Development Plan envisaging that the country will need to produce 30 000 qualified artisans a year by 2030, while the current annual production rate is only 13 000 – and just under 1 000 in 2015 in the Western Cape.

There are a number of reasons for these shortages, which include:

- Poor maths and science pass rates at schools;
- Lack of awareness of scarce skills and related employment opportunities;
- Learners preferring to enrol at universities, which they view as superior to technical colleges;
- Negative societal perceptions of the status of artisans; and
- A shortage of funding and workplace based learning opportunities.

Education and skills will improve access to available employment opportunities. The low education and skills levels of the Bergrivier Community are contributing to unemployment and poverty and are cause for

concern. Furthermore there appears to be a mismatch between the available job opportunities and the skills base within the Community.

Education and training opportunities are limited by the absence of any tertiary (or technical) education facilities in the Municipal Area. Bergrivier is the only Municipality in the West Coast District without a FET

College. This is evidenced by the fact that only 6 % of school leavers have some form of tertiary education. The following Educational indicators for Bergrivier Municipal Area provide a dashboard overview of the status quo of education in the area:

**TABLE 23: EDUCATIONAL INDICATORS: BERGRIVIER MUNICIPALITY** 

INDICATOR	2014	2015	2016	2017
Learner enrolment	<del>8 709-</del> <b>7 981</b>	<del>10 304</del> 8 126	8 212	8 309
Average learner / teacher Ratio	<del>2,76%</del> 27.6	<del>2,52%</del> 33.4	31.5	35.5
Average dropout rate	40%	-	31.7%	21.6%
Drop % in FET phase	28%	-		
INDICATOR	2014	2015	2016	2017
No of schools	20	20	20	20
▲ Primary	21	21	21	21
▲ Secondary	4	4	4	4
No of no fee schools	8	8	8	8
Matric pass rate	92,4%	93.3%	92.6%	87.0

Department of Education MERO 2018

The following table provides an overview of the number of learners in Bergrivier since 2012 on an annual basis:

**TABLE 24: BERGRIVIER MUNICIPALITY LEARNER ENROLMENT FIGURES** 

TOTA	. GR R LEAI	RNERS	NERS TOTAL GR 1-7 LEARNERS			тс	TAL GR 8-	12 LEARNE	RS	
2012	2013	2014	2012	2013	2014	2015	2012	2013	2014	2015
633	737	715	5 647	5 694	5 662	6 790	2 426	2 350	2332	3 448

Western Cape Government: Bergrivier Municipality Consolidated Joint Planning Initiative (JPI) Report 2014

Learner enrolment in Bergrivier dropped by 46 learners between 2013 and 2014 which might be due to the inclusion of data on learners with special education needs in the 2013 WCED survey. Subsequently, learner enrolment increased with 145 learners between 2014 and 2015.

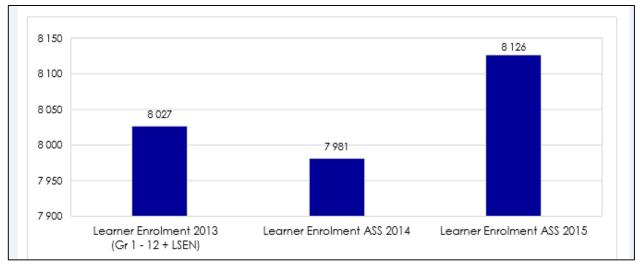


FIGURE 16: LEARNER ENROLMENT IN BERGRIVIER: 2013 - 2015

Socio-Economic Profile: WC Provincial Government

It is important to emphasize that the drop out rate is 31,7 % from Grade 10 in 2014 to Grade 12 in 2016. This is higher than the drop-out rate for the District on 29,2 %. It is important to emphasize that the drop-out rate has decreased from 40 % in 2012 to 21.6 % in 2017. Bergrivier has the second lowest percentage of no-fee schools in the district as research indicates that learners often drop-out of school due to lack of money. The learner-teacher ratio is also an important indicator and has deteriorated in Bergrivier in die period 2012 – 2013, improved in 2014 and deteriorated again to 33.4 % in 2015 and improved in 2016. Factors influencing the learner teacher ratio include the ability of schools to employ more educators and the ability to collect fees.

The following figure outlines the educational facilities in Bergrivier:

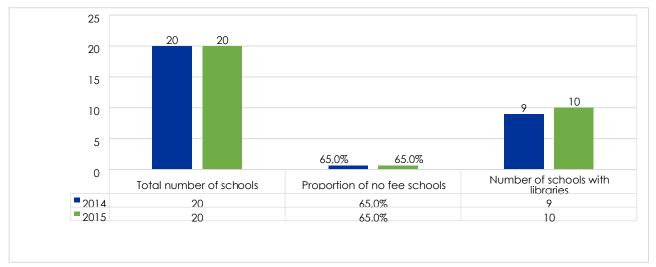


FIGURE 17: EDUCATIONAL FACILITIES

Socio-Economic Profile: WC Provincial Government

Bergrivier had 20 schools which had to accommodate  $\frac{8.126}{8.212}$  learners in 2015. To alleviates funding challenges, some of the fee-paying schools became no-fee schools and represented in 2015 65 % of schools in the area. Currently  $\frac{50\%}{65\%}$  of public schools in the Bergrivier area are equipped with a library reflecting an improvement. The following figure outlines the educational outcomes in the period 2013 – 2015 per municipal area in the West Coast District and the increase of pass rate is remarkable. However, the pass rate for 2017 was 87 % which is a decline from the 92.6 % in 2016.

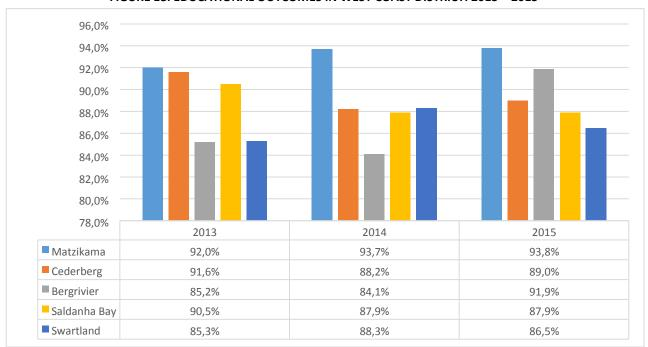


FIGURE 18: EDUCATIONAL OUTCOMES IN WEST COAST DISTRICT: 2013 - 2015

Socio-Economic Profile: WC Provincial Government

An overview of the highest education levels also provide an indication of the future job market. The following table is an overview of the highest education levels:

**TABLE 25: HIGHEST EDUCATION LEVELS** 

LEVEL	NUMBER
Grade 0 - No schooling	5 046
Grade 1 / Sub A - Grade 5 / Std 3/ABET 2	10 094
Grade 6 / Std 4 - Grade 11 / Std 9 / Form 4	25 195
Grade 12 / Std 10 / Form 5	8 976
NTC I / N1/ NIC/ V Level 2 - Post Higher Diploma Masters: Doctoral Diploma	2 419
Bachelors Degree - Higher Degree Masters / PhD	760

(Statistics South Africa: Census 2011)

The problem in education and readiness for the employment market is exacerbated by a low literacy rate, which is an indicator of the levels of education and skill in the economy. The literacy rate is calculated as the proportion of persons 14 years and older who have successfully completed a minimum of 7 years of formal education.

According to the Western Cape Government: Provincial Treasury: Municipal Economic Review and Outlook (MERO) 2015, the Municipality's literacy level was 76.4 % in 2011 which is significantly lower than the Provincial and District norms of 87.2 % and 79.1 % respectively. A positive is that it has increased by 6 % since 2001. No information on the current literacy level is available as to compare an improvement or deterioration in literacy levels since 2011.

A major concern is that the number of children of school going aged is increasing yet learner enrolments are decreasing. The relatively high matric pass rate is also of little significance if it is considered that 33 % 21.6 % of the learners are dropping out before matric. Teenage pregnancies are also contributing significantly to the school dropout rate.

Skills development is, in the light of the above problematique, a serious challenge given that the youth is not prepared for the potential employment market. The overall picture in skills development in Bergrivier is discouraging as 58,6 % 55.5 % of the population is considered "low-skilled". The following table provides an overview of the skills levels in Bergrivier:

**TABLE 26: SKILLS LEVELS IN BERGRIVIER** 

Formal Employment by Skill	201	Skill Level Contribution 2013 (%)		Average Growth 2003 – 2013 (%)			
Skilled	12,6	<del>%</del>	<del>2,1%</del>		<del>3 033</del>		
Semi-skilled	28,7	<del>%</del>	<del>-0,4%</del>		<del>6 905</del>		
<del>Low skilled</del>	58,6	<del>%</del>	-0,4%		<del>14 084</del>		
Total BRM	100	<del>%</del>	<del>-0,16%</del>		<del>-0,16%</del>		<del>24 022</del>
Formal Employment by Skill	Skill Level Contribution 2016 (%)	Avera 2006 – 2016	ge Growth 2013 – 2017e		nber of Jobs 16 - 2017e		
Skilled	13.8	2.6	2.8	3 063	3 070		
Semi-skilled	30.7	-0.3	1.6	6 826	6 717		
Low skilled	55.5	-1.7	2.7	12 322	12 081		
Total BRM	100	-0.8	2.4	2.4 22 211			

## MERO 2017/18

The Municipality actively engages with all Government Departments constituting what is known as the Social Cluster in the Municipal Area (Health, Social Development and Community Safety) in a bid to collectively address these issues and forms an integral component of the Municipalities IDP Representative Forum. Education was the highest priority on the Joint Planning Initiative.

## 4.3.3.2 YOUTH: A VULNERABLE GROUP

As stated, 58 % of the population of Bergrivier is 35 years of age and younger. This high percentage justifies a specific section on the profile of youth in the municipal area as it will have a direct impact on the future of Bergrivier. (Note: This section overlap with other sections in the chapter, but is being included to ensure a focussed analysis of the youth in Bergrivier.)

Introduction:

There are far too many young people in the Western Cape Province, and therefore also Bergrivier, who are leaving school each day and entering unsafe, violent neighbourhoods and homes with no adult supervision. This leaves them at high risk of destructive and anti-social behaviour including abusing alcohol and drugs, engaging in sex and becoming involved in gangs, which threatens their futures and, more often than not, leaves them trapped in a cycle of poverty. According to a UNODC survey of substance abuse, risk-taking behaviour and mental health of grade 8-10 learners in the province, 44 % of grade 10 learners are sexually active, 27.6 % of youth at school are regular smokers, 22.4 % of youth at school are daily drinkers, 10 % are regular cannabis users and 2.5 % are hard drug users. In Bergrivier, 33 % drop out of school before their matric which is ascribed in part to falling behind academically and experiencing a lack of belonging. It is clear that a dedicated focus on the youth is needed to ensure a better living for all. The map below provides an overview of the youth index in the Western Cape with a comparison between the various regions:



Indicators that will be used to develop a profile of the youth in Bergrivier include education, employment, crime/safety, poverty, teenage pregnancies and health.

#### Education

The following statistics is relevant:

- 62.5 % of the youth aged between 16 and 17 completed grade 9 or higher of which the female youth population has the highest pass rate of 70 %. (The ratio for the West Coast is 64, 5 %);
- 32.5 % of the youth between the ages of 20 to 24 completed matric or higher;
- 2 % of the youth completed tertiary education; and

• 32 % of the youth between ages 15 and 24 attended an educational institution. 88 % of the age 15 has an attendance rate of 88 % and 3 % for the age of 23 and 24.

#### Employment

25,5 % of the youth is not employed or is busy with education or training (of which 28 % of those are female and 25 % are males). Comparing the youth with their households, it is proved that 8.3 % of the youth lives in a household without an employed adult. 92 % of the youth thus lives in a household with at least one employed adult. This rate is higher than those of the West Coast as well as those of the Western Cape Province. This means that the 92 % of the youth are being fed by these households, even though only one adult in these households are employed. The figure below indicates the inactivity rate in South Africa since 2009 and shows little improvement in the lives of the youth.

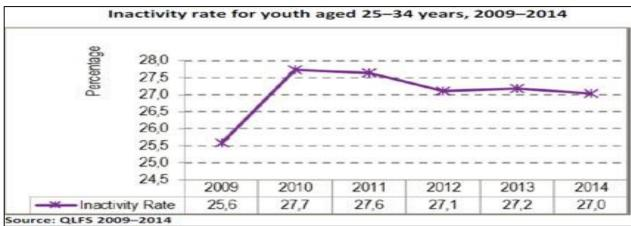


FIGURE 19: INACTIVITY RATE OF YOUTH

## Crime/Safety

The safety of the youth in the Bergrivier area is important and crime statistics are reported to the SAPS. Crimes reported refer to the years 2014-15. Contact crime is related to murder, sexual crime, attempted murder, robbery etc.

The statistics of youth being victims of contact crime are as follow:

Type of crime	Statistics
Aggravated robbery	3
Assault with purpose to inflict harm	53
Attempted murder	0
Common assault	64

**TABLE 27: YOUTH BEING VICTIMS OF CONTACT CRIME** 

Type of crime	Statistics
Common robbery	3
Murder	0
Sexual offences	13

From the above information, most of the youth in the Bergrivier area are victims of common assault and a percentage of youth members are victims of attempted murder and murder. The number of youth accused of contact crime from the years 2010/11 - 2015 are as follows:

**TABLE 28: NUMBER OF YOUTH ACCUSED OF CONTACT CRIME** 

YEAR	NUMBER
2010-11	153
2011-12	151
2012-13	194
2013-14	164
2014-15	150

From the above information, the highest figure of youth accused of crime is between the years 2012-13 and declined until the years 2014 - 15. The male groups are mostly accused of contact crime with a figure of 326 and 65 are females accused of contact crime. A rate of 52.5 of 10, 000 population are property related crime in the Bergrivier area. The figures are as follow from the years 2010/11 - 2014/15:

**TABLE 29: PROPERTY RELATED CRIME** 

DATE	NUMBER
2010-11	224
2011-12	258
2012-13	326
2013-14	269
2014-15	322

Poverty

38 % of the youth in Bergrivier live in households that are classified as poor. Of these youth in poor households, 43 % are coloured, 7 % white and 26 % black. Multidimensional poverty comprises of various components selected specifically to reflect the unique experiences of the current South African

youth cohort. It draws on the Census 2011 10 % sample to estimate multidimensional poverty among youth at the local municipality level. Based on the Bergrivier area, 19 % of the youth are multidimentionally poor with a distribution of 27 % black African, 20 % coloured, 13 % Indian or Asian, 7 % white and 11 % of other races.

The following figure provides an overview of the poverty levels of youth in South Africa as distributed amongst the provinces. (Statistics of the 2011 survey is used as no updated statistics is available)

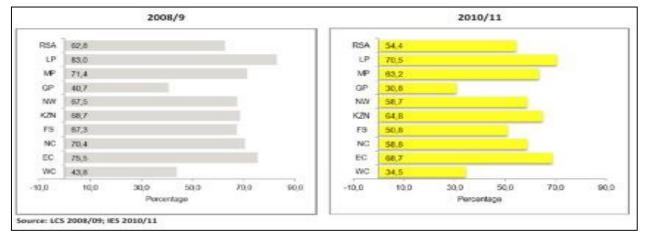
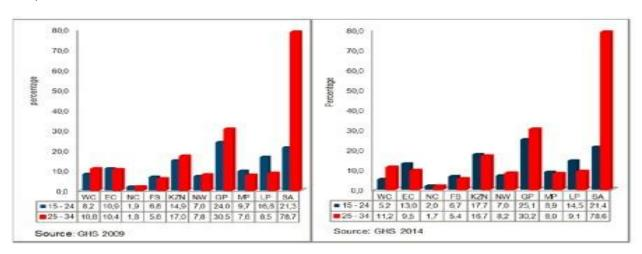


FIGURE 20: YOUTH LIVING BELOW POVERTY LINE BY SEX AND PROVINCE

### Teenage Pregnancies

The figure below provides an overview of the number of "Youth headed Households" as per province and as a comparison between 2009 and 2014:



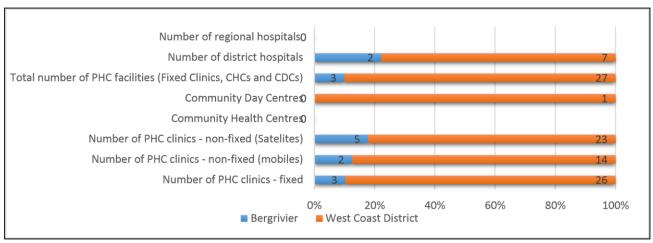


The statistics for Bergrivier area is that 11.2 % female youth under the age of 18 years fell pregnant in 2014-15. The rate declined from 2012-13 which was 13.3 %.

### 4.3.3.3 HEALTH CARE

Good health is vital in achieving and maintaining a high quality of life. The information provided by the Department of Health pertains only to public sector health institutions and it should be acknowledged that health include factors such as control of diseases, clean water, sanitation and removal of solid waste which falls within the mandate of municipalities.

Bergrivier has a high percentage of households with no access to private healthcare institutions and are dependent on the availability and access to public health care facilities. Health care in South Africa is geared in such a way that people have to move from primary, with a referral system, to secondary and tertiary levels. Bergrivier has 14 health care facilities in the Municipal Area, including 3 clinics, 5 satellite clinics, 4 mobile clinics, and 2 district hospitals. The Municipality has the lowest number of health facilities in the District. There is a need for improved access to service delivery points especially in rural areas, where people have to commute great distances to access services.



**FIGURE 22: HEALTHCARE FACILITIES** 

Socio-Economic Profile: WC Provincial Government

Access to emergency medical services is crucial for rural citizens due to distances from health facilities. Bergrivier has 0.87 1.8 ambulances per 10 000 population which is slightly higher than the district average of 0.64 1.5. In terms of health care facilities, in 2018, Bergrivier had 3 (fixed) primary health care clinics, 7 mobile/satellite clinics, 2 districts hospitals, 8 ART clinics/treatment site and 14 TB clinics/treatment sites which serve the area.

HEALTH INDICATOR	BERGRIVIER	WEST COAST
EMS Operational ambulances	6	28
Population (2017)	67 807	427 742

**TABLE 30: EMERGENCY HEALTH CARE FACILITIES** 

No of operational ambulances per 10	<del>0.87</del> - 1.8	<del>0.64</del> 1.5
000 people		

Socio-Economic Profile: WC Provincial Government 2017

Critical health issues in the Bergrivier Municipal Area are:

Migration and the influx of seasonal workers which result in a higher burden of diarrhoea and an increase
in TB and other infectious diseases. The number of TB patients in the West Coast District has increased
over the past few years reaching 3 806 in 2015/16 treated at 76 clinics or treatment sites. In the
Bergrivier municipal area, patient load has shown a slight decrease in the last year. The prevalence of
TB is as follows:

500 487 484 490 480 470 460 450 440 425 430 420 410 400 Number of TB patients 2013/14 Number of TB patients 2014/15 Number of TB patients 2015/16

FIGURE 23: TUBERCULOSIS (TB)

Socio-Economic Profile: WC Provincial Government

Health care facilities have difficulty in treating diseases such as HIV/AIDS and TB, because migrates move
on without completing treatment courses. 946 1 062 persons received anti-retroviral treatment (ART)
and 246 245 new ART patients received treatment from 9 treatment sites in the Bergrivier municipal
area.

 HEALTH INDICATOR
 Bergrivier
 West Coast

 Total registered patients receiving ART
 946
 7 651

 No of new ART patients
 246
 1 790

 HIV Transmission Rate
 1.40%

**TABLE 31: HIV/AIDS** 

**TABLE 32: HIV/AIDS** 

Area	Registered patients receiving ART		Number of new ART patients		HIV Transmission Rate	
Aled	2016/17	2017/18	2016/17	2017/18	2016/17	2017/18
Bergrivier	1 062	1 263	245	242	16.7	4.2
West Coast District	8 910	10 588	1 835	2 217	1.8	2.9

Socio-Economic Profile: WC Provincial Government (2018)

#### Child Health

The immunisation coverage rate for the West Coast in 2015 was 81,7 % and in the Bergrivier Municipal area it has declined marginally from 72,1 % in 2015 to 69.9 % in 2016. It is an improvement from 65 % in 2014. Children of migrates also tend to miss out on vital lifesaving vaccinations. The number of malnourished children under 5 years in West Coast was 2,3 % in 2015 and Bergrivier was 0 % being the lowest in the District. Bergrivier's neonatal mortality rate is 2 % (District 3,6 %) which is well below the target of Province of 6,0 per 1 000 live births by 2019. 17 % of the babies born were born underweight (District 14 % and Province 14,5 %).

**TABLE 33: CHILD HEALTH** 

HEALTH INDICATOR	BERGRIVIER	WEST COAST
Immunisation	<del>72,1 %</del>	<del>81,7 %</del>
Malnutrition	0.0	<del>2.3</del>
Neonatal mortality rate	<del>2.0</del>	<del>3.6</del>
Low birth weight	<del>17,0 %</del>	<del>14,0 %</del>

Socio-Economic Profile: WC Provincial Government

Area	Immunisa	tion Rate	Malnutrition		Neonatal Mortality Rate		Low birth weight	
	2016/17	2017/18	2016/17	2017/18	2016/17	2017/18	2016/17	2017/18
Bergrivier	58.2	49.3	0.2	0.8	4.1	0.0	206.5	140.1
West Coast District	70.5	63.3	1.6	1.7	6.8	9.2	132.6	133.5

Socio-Economic Profile: WC Provincial Government (2018)

### Maternal Health

The maternal mortality ratio for Bergrivier is 170,4 per 100 000 live births compared to the District of 70,7. Although the ratio has improved significantly from 2015, it is still considerably more than the provincial target of 65 by 2019.

In 2015 the delivery rate of women under 18 years was 12,2 % which was the highest in the West Coast District. The delivery rate of women under the age of 18 years is 18.6 and although positive, it remains above the district average. Termination of pregnancy – rate has increased in 2016 from 0.1 to 0.3 in 2018. The major concern remains the delivery rate of babies born to teenage mothers and it is also a major cause of school drop outs and this is major concern. However, the child and maternal health have improved in the last year in Bergrivier in achieving the provincial health targets.

- Oral Health, especially the high burden of dental caries amongst young children;
- Increase in violence-related injuries most of which arise as a result of substance abuse.<sup>2</sup>

The Municipality actively engages with all Government Departments constituting what is known as the Social Cluster (Health, Social Development and Community Safety) in a bid to collectively address these issues.

Area	Maternal Mortality Rate		Delivery Rate to woman under 18 years		Termination of Pregnancy Rate	
	2016/17	2017/18	2016/17	2017/18	2016/17	2017/18
Bergrivier	58.2	49.3	0.2	0.8	4.1	0.0
West Coast District	70.5	63.3	1.6	1.7	6.8	9.2

Socio-Economic Profile: WC Provincial Government (2018)

#### 4.3.3.4 POVERTY

High poverty levels impact on the well-being of the community and the sustainability of the Municipality as it reduces the ability of people to pay for services and increases dependency on indigent grants which the Municipality finances from its equitable share.

The intensity of poverty and the poverty headcount of municipalities are measured. The intensity of poverty is measured by calculating the Poverty Gap Index which is the average poverty gap in the population as a proportion of the poverty line. The Poverty Gap Index estimates the depth of poverty by considering how far, on the average, the poor are from that poverty line. The Poverty Gap Index is a percentage between 0 and 100 percent. A theoretical value of zero implies that no one in the population is below the poverty line. Individuals whose income is above the poverty line have a gap of zero, while individuals whose income is below the poverty line would have a gap ranging from 1 % to 100 %, (with a theoretical value of 100 % implying that everyone in the population has an income that is below the poverty line or zero). A higher poverty gap index means that poverty is more severe.

<sup>&</sup>lt;sup>2</sup> Western Cape Government: Bergrivier Municipality Consolidated Joint Planning Initiative (JPI) Report 2014.

## **Poverty Headcount and Intensity:**

The higher poverty headcount indicate that the proportion of poor people in Bergrivier has increased from 1 % (2011) to 1,6 % (2016).

**TABLE 34: POVERTY HEADCOUNT AND INTENSITY** 

AREA	Poverty Headcount (Percentage)		Poverty Intensi	ty (percentage)
	2011 2016		2011	2016
Bergrivier	1.0	1.6	43.7	41.5
West Coast District	2.0	2.9	41.9	44.5
Western Cape	3.6	2.7	42.6	40.1

Socio-Economic Profile: WC Provincial Government (2017)

The intensity of poverty, i.e. the proportion of poor people that are below the poverty line within the Bergrivier area decreased from 43,7 % in 2011 to 41,5 % in 2016.

#### Household Income

The annual income for household living in Bergrivier is divided into 3 categories, namely the proportion of people that fall within the low, middle and high income brackets. Poor households fall in the low income bracket which ranges from no income to R 50 000 annually (R 4 166/ month). Increase in living standards is evidenced then by a rising number of households entering the middle and high income brackets. An estimated 48.9% 49% of households in Bergrivier fall within the low income bracket of which 9,4% have no income. 44.9% 45% of the households fall in the middle income group with 6.1% 6% in the higher income group.

**TABLE:35: HOUSEHOLD INCOME** 

Amount (2016)	West Coast District	Bergrivier	
No Income	10.7	9.4	Low Income
Amount (2016)	West Coast District	Bergrivier	
R1 - R6 327	1.8	1.5	
R6 328 - R12 653	3.1	1.9	
R12 654 - R25 306	14.0	13.7	
R25 307 - R50 613	21.8	22.4	
R50 614 – R101 225	19.2	21.8	Middle Income

R101 226 – R202 450	13.2	14.0	
R202 451 – R404 901	9.4	9.1	
R404 902 – R809 802	4.9	4.5	
R809 803 – R1 619 604	1.3	0.8	High Income
R1 609 605 – R3 239 208	0.4	0.4	High Income
R3 239 209 or more	0.3	0.4	

Socio-Economic Profile: WC Provincial Government

# Indigent households

The non-financial census of municipalities released by Statistics South Africa in 2016 indicates increases or decreases of indigent households per municipal area between 2014 and 2015. The Bergrivier area experienced a decrease in the number of indigents between 2014 and 2015 which can imply a reduced burden on municipal resources.

**TABLE 36: INDIGENT HOUSEHOLDS** 

AREA	<del>2014</del>	<del>2015</del>	CHANGE
Bergrivier	<del>1 946</del>	<del>1 798</del>	-148
West Coast District	<del>19 194</del>	<del>22 083</del>	<del>2 889</del>
Western Cape	<del>413 259</del>	<del>360 238</del>	<del>-53 021</del>

Socio-Economic Profile: WC Provincial Government

# **Indigent Households**

AREA	2013/14	2014/15	2015/16	2016/17	2017/18
Bergrivier	1 946	1 798	1 793	1 711	1 753
West Coast District	19 194	22 083	Not available	Not available	Not available
Western Cape	413 259	360 238			

# **Bergrivier Billing Reports 2017/18**

The following table provides a summary of Bergrivier Municipality's development indicators:

# **TABLE 37 SUMMARY OF DEVELOPMENT INDICATORS**

INDICATOR	DESCRIPTION	BERGR	RIVIER	WEST COAST	WESTERN CAPE
		2001	2014	2014	2014

Poverty Rate (2010)	The poverty rate is the percentage of people living in households with an income less than the poverty income. The poverty income is defined as the minimum monthly income needed to sustain a household and varies according to household size.	34.2%	33.8%	30.4%	22.1%
Gini coefficient (2011)	The Gini coefficient is a summary statistic of income inequality, which varies from 0 (in the case of perfect equality where all households earn equal income) to 1 (in the case where one household earns all the income and other households earn nothing).	0.58	0.54	0.58	0.58
Human Development Index (2012)	The HDI is a composite, relative index that quantifies the extent of human development of a community. It is based on measures of life expectancy, literacy and income.	0.66	0.66	0.67	0.68

Western Cape Government: Provincial Treasury: Municipal Economic Review and Outlook (2015)

#### Food security

One of the key components of poverty is food security. No official statistics is yet available on households not having food or the frequency of households not having food. It is, however, known that 20 % of South African households have inadequate or severely inadequate food access. More than 14 million people (35 % of South African population) is estimated to be vulnerable to food security and 1,5 million children (25 % of South African children) under the age of 6 is stunted by malnutrition. It has also been found that food insecurity is more prevalent in rural areas and in single mother families. In the Western Cape, households experiencing hunger amounts to 29,3 % with Eastern Cape being the highest at 66,7 %.

#### 4.3.3.5 SAFETY AND SECURITY

Safety of person and property is upheld in the Constitution and is important to the physical and emotional well-being of people and business. The extent of crime in South Africa impacts on the livelihood of families and affects the economy in general. This section must be read together with the section on Youth (Par 4.3.3.2).

#### Murder

Bergrivier's murder rates has declined by 1 per 100 000 between 2015 and 2016. The 2016 murder rate in Bergrivier (18 per 100 000 population) is below the rate of the District (32 per 100 000).

**TABLE 38: MURDER STATISTICS** 

AREA	2015	2016	% Change
West Coast District (per 100 000)	33	32	-4,1
Bergrivier (per 100 000)	19	18	-2,9

Socio-Economic Profile: WC Provincial Government

# Sexual Offences

Bergrivier recorded in 2016 105 sexual offences per 100 000 population. It is a decrease to 2015 of 125 offences per 100 000 population. The rate is lower than the rate in the District.

**TABLE 39: SEXUAL OFFENCES** 

AREA	2015	2016	% Change
West Coast District (per 100 000)	147	147	-9,7
Bergrivier (per 100 000)	125	105	-16,6

Socio-Economic Profile: WC Provincial Government

# **Drug-related Crimes**

Drug-related crimes increased from 1 970 to 2 183 per 100 000 population in Bergrivier between 2015 and 2016. This is above the District rate. This aspect of safety and security is clearly the most concerning aspect that will have to enjoy dedicated attention.

**TABLE 40: DRUG-RELATED CRIMES** 

AREA	2015	2016	% Change
West Coast District (per 100 000)	1 314	1 313	0.0
Bergrivier (per 100 000)	1 970	2 183	10.8

Socio-Economic Profile: WC Provincial Government

# Driving under the influence

Driving under the influence of alcohol or drugs has increased sharply in Bergrivier from 131 to 159 per 100 000 population between 2015 and 2016. This is in contrast to the decline in the District.

**TABLE 41: DRIVING UNDER THE INFLUENCE** 

AREA	2015	2016	% Change
West Coast District (per 100 000)	119	112	-6,1
Bergrivier (per 100 000)	131	159	21,4

Socio-Economic Profile: WC Provincial Government

# Residential burglaries

The incidence of residential burglaries in Bergrivier increased from 476 to 512 per 100 000 population in the period 2015 – 2016. This rate is lower that the District, but the increase necessarily remains a concern.

**TABLE 42: RESIDENTIAL BURGLARIES** 

AREA	2015	2016	% Change
West Coast District (per 100 000)	667	717	7.4
Bergrivier (per 100 000)	476	512	7.6

Socio-Economic Profile: WC Provincial Government

#### 4.3.3.6 Social Wellness: Substance Abuse

South Africa is ranked by the World Health Organization (WHO) as the country with the highest alcohol consumption per capita on the African continent, and the fourth highest in terms of consumption per drinker. According to WHO, of all DALY (disability adjusted life year) which measures overall disease burden, 41.2 % is attributable to both intentional and unintentional injuries, of which the latter is 25 %. The histogram below indicates that alcohol is the most harmful of a selection of 20 drugs when combining harms to both users and others. It particularly shows that unlike many other drugs, alcohol harm has a significant impact on others due to violence, road traffic injuries and domestic violence compared to the impact on the user.

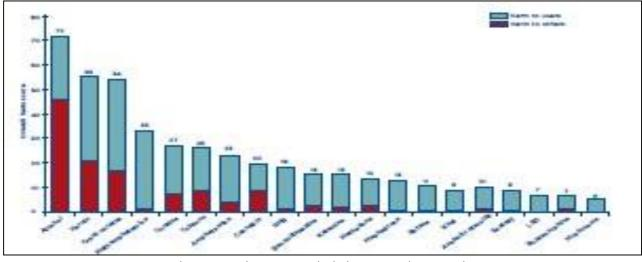


FIGURE 24: SOCIAL HARMS DOMINATE INDIVIDUAL HARMS

Game Changer Roadmap 2016: Alcohol Harms Reduction: July 2016

The tangible financial cost to the South African economy of harmful alcohol use is estimated to be R 37.9 billion. The latest 2015 Injury Morbidity Surveillance report completed in the three targeted areas found that alcohol use was reported or suspected in 53 % of all injury admissions at sentinel trauma units. Among males and females, 56.6 % and 45 % of injuries were associated with alcohol. Studies of patients presenting at emergency treatment centres demonstrate a link between violence and alcohol. A StatsSA study found that both victim and perpetrator were reported to have been under the influence of alcohol or drugs in 72.1 % of sexual incidents taking place outdoors and 23.3 % of incidents taking place at home. Furthermore, Rates of Fetal Alcohol Spectrum Disorder (FASD) within South Africa are highest in the Western Cape

Province, with levels as high as 18 - 26 % in certain communities among Grade 1 learners. Road fatalities are a major problem in South Africa, with approximately 17,000 people killed on our roads every year. Medical Research Council figures show that in South Africa, 50 % of drivers and 60 % of pedestrians killed were over the legal Blood Alcohol Concentrations for driving.

In the Western Cape, there is an embedded pattern of violence and injury due to alcohol abuse. Recent studies reveal that alcohol is the dominant substance of abuse, with alcohol harms being more acute than in other provinces. A major driver of criminal activity is the prevalence of illegal liquor outlets, alcohol and drug abuse.

A study undertaken in 2012 on substance abuse and sexual activities of the youth indicate clear decline in moral values and the effect on the moral fibre of communities. Over 20 000 children were surveyed in total, ensuring that a statistically significant cohort was covered in each of the 49 circuits. Issues covered included drug and alcohol use, risky sexual behaviour, violence and mental health. The research methodology and protocol were approved by the UCT research ethics committee in 2011.

The following tables give an overview of the problem related to substance abuse and moral decline:

Substance Percentage Tobacco 47.4 % of learners reporting lifetime use, and 40 % current users Alcohol 66 % lifetime use, 10% drunk on a weekly basis Cannabis 25 % lifetime use, and around 10 % regular use Methamphetamine 2 % lifetime use Mandrax 2.1 % lifetime use Cocaine 1 % lifetime use Heroin 1 % lifetime use

**TABLE 43: GENERAL OUTCOME OF STUDY ON SUBSTANCE ABUSE** 

#### Some of the findings include:

- 41.4 % of learners were classified as medium risk and 14.9 % as high risk for mental health problems;
- Almost a third of learners (31.6 %) reported having had sex in their lifetime. Of these:
- Nearly 60 % reported having had unprotected sex on at least one occasion
- 25 % reported alcohol or drug use before sex.
- 20 % reported having had anal sex.
- 7 % of all learners had been forced to have sex in the 12 months preceding the study.

- Almost two thirds of learners were in the 'medium risk' category for aggressive behaviour and 6.9 % were at high risk for aggressive behaviour; this was consistent across the grades, districts and gender groups.
- 18.5 % reported that they had stolen something, and just over 5 % reported having damaged property in the 12 months preceding the study.
- 15 % of learners reported having been threatened by a gang, and more than 10 % reported that they themselves had been members of a gang in the 12 months preceding the study.
- About 12 % of learners had been offered drugs by someone in their community in the previous 12 months.

Within the above context, the findings for Bergrivier include:

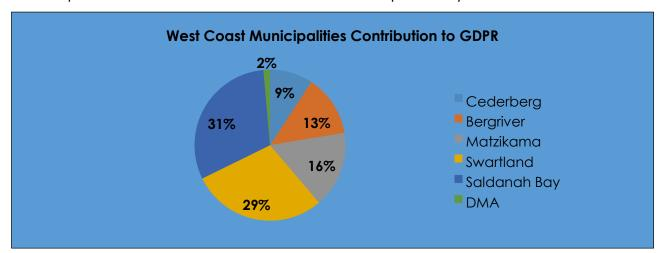
**TABLE 44: OVERVIEW OF FINDINGS** 

	Alcohol (Lifetime)		Dagga (Lifetime)	Dagga(3 0 Days)				Mandrax (30 Days)		Other (30 Days)	Areas
1	71.7	29.1	20.2	4.1	0.7	0.7	2.5	0.7	0.8	0.3	Malmesbury
2	73.3	25.0	22.2	5.9	7.4	2.5	6.9	1.0	3.0	1.0	Piketberg, Mooreesburg, Porterville
3	58.0	14.3	16.7	4.2	1.6	0.0	1.5	0.8	1.0	0.3	Velddrif, Vredenburg
4	72.9	30.8	4.8	0.0	0.0	0.0	0.0	0.0	0.0	0.0	Citrusdal, Clanwilliam Graafwater
5	74.2	23.3	16.1	4.6	1.3	0.3	2.1	0.3	0.7	0.4	Lutzville, Nuwerus, Vanrhynsdorp, Vredendal

Source

#### 4.3.4 THE LOCAL ECONOMY

Global, national, provincial and regional economic trends impact on the local economy. Economic growth at a local level is essential for economic development, reduction of poverty and improved accessibility. Economic growth is measured by Regional Gross Domestic Product (GDPR) and is driven by two components, namely population growth and labour productivity. Labour productivity reflects the ability to provide increased output from the existing quantity of labour in the economy. Various government agencies and independent analysts produce measures of labour productivity. For high-level analyses of the second component of economic growth, a productivity measure using overall economic production provides the most comprehensive and consistent measurement of economic productivity.

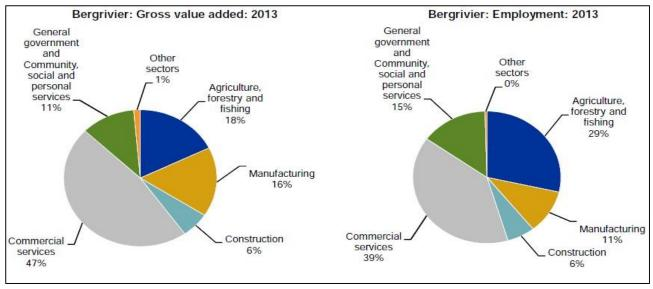


Bergrivier comprised R 2 851 billion (or 14,87 %) of the District's total R 19,16 billion GDPR at the end of 2015. Bergrivier municipal area is the third largest local economy within the West Coast District, with regional gross domestic product amounting to R 4 002.4 billion in 2016. The West Coast District (WCD) economy was affected by the global recession. During 2013 the real GDPR only grew by 2 % and in 2014 it dropped to 1,1 %. The growth rates of the WCD of 2013/14 are below the average rate of 2, 6 % which occurred between 2010 – 2014. For the 2015 - 2020 forecast period the estimated average annual growth is projected at 2, 6 % (Western Cape Government: Municipal Economic Review & Outlook: West Coast District 2015, 2<sup>nd</sup> Draft).

Bergrivier employed 16,1 % of the West Coast labour force in 2015 and employment growth remained stagnant with an average of 0,2 % per annum since 2005. The average employment growth rate of the District was 1,11 % per annum. Bergrivier has experienced significant job losses prior to and during the recession, but these jobs have been recovered and an estimated 586 (net) additional jobs have been created since 2005. The majority of the formally employed workforce operate within the low-skill sector (45,9 % 55.5 %). Most of the job losses was then also in this sector. The semi-skilled sector employed 2,6 % of the workforce and declined by 0,4 % per annum since 2005. The informal sector employs 19,1 % of the workforce and grew substantially at a rate of 5,1 % per annum as it absorbed most of the job losses from

the low and semi-skilled sectors. The skilled sector employed only  $\frac{2.789}{3.063}$  workers and grew at a slow rate of 1,8 % per annum since 2005.

The following table shows the growth rates across the five West Coast district municipalities. When studying the table one will notice that Saldanha Bay municipality has been growing the fastest with a rate of 4.1 % per annum during 2005-2013. Swartland municipality comes in second with a rate of 3.7 % per annum. In the Bergrivier, Cederberg and Matzikama municipalities where the growth rate was slower, the growth of construction activity was relatively higher. However, these three municipalities had a decrease in the Agricultural GDPR.



The following table indicates the growth across sectors for the period 2000 - 2011. As can be seen, the agriculture, forestry and fishing sector remains in decline.

TABLE 45: WEST COAST DISTRICT: SECTORAL GROWTH ACROSS THE FIVE MUNICIPALITIES, 2005-2013

Industry	Bergrivier	Cederberg	Matzikama	Saldanha Bay	Swartland	West Coast District
Agriculture, forestry and fishing	-2.7	-1.5	-0.3	3.7	0.3	-0.3
Manufacturing	2.3	-1.9	-0.2	-4.1	2.1	-0.3
Construction	9.2	10.0	7.5	3.4	5.1	6.2
Commercial Services	6.4	4.0	2.6	6.9	7.7	6.1
General government % Community, social & personal services	-1.7	4.3	2.3	6.4	-2.8	2.8
Other	-7.2	-1.1	-10.0	3.0	0.3	-3.0
West Coast District	2.2	1.6	1.0	4.1	3.7	3.0

(Western Cape Government: Municipal Economic Review & Outlook: West Coast District 2015 MERO 2017)

Mining and quarrying, electricity gas and water and general government sectors have also declined. The construction, wholesale and retail trade, catering and accommodation, transport, storage and communication, finance, insurance, real estate and business services and community, social and personal services sectors have experienced some growth.

The following table shows the Real GDPR forecast for the period 2015 - 2020. The estimated average annual recovery growth rate is expected to be 2.6 % for the period 2015 - 2020. The table shows that during 2015 and 2016 the forecast is below the estimated average annual recovery growth rate of 2.6 %. However, from 2017 onwards the GDPR forecast growth is higher than the average annual recovery growth rate.

TABLE 46: WEST COAST DISTRICT: REAL GDPR FORECAST BY BROAD SECTOR: 2015 - 2020

Forecast %										
Sector	2015	2016	2017	2018	2019	2020	2015-2020			
Agriculture, forestry & fishing	0.3	0.5	1.0	0.8	0.9	1.1	0.8			
Mining & quarrying	1.3	1.0	1.0	0.8	1.3	1.6	1.2			
Manufacturing	0.6	1.8	2.1	2.1	2.7	2.6	2.0			
Electricity, gas & water	-1.3	1.3	1.3	1.4	2.0	2.4	1.2			
Construction	3.3	2.7	4.6	4.8	4.7	5.0	4.2			
Wholesale & retail trade, catering and accommodation	1.7	2.1	3.0	3.1	3.7	3.7	2.9			
Transport, Storage, and communication	2.5	2.4	3.8	4.0	4.0	4.1	3.5			
Finance, insurance, real estate and business services	3.5	2.9	3.8	3.8	3.9	4.4	3.7			
Community, social and personal services.	1.3	1.6	2.4	2.5	2.4	2.5	2.1			
General Government	1.2	1.0	1.7	1.6	1.8	1.9	1.5			
Total	1.8	1.9	2.7	2.8	3.0	3.2	2.6			

(Western Cape Government: Municipal Economic Review & Outlook: West Coast District <del>2015-2018</del>).

The following table shows the sectoral composition of the municipalities' GDPR. The Commercial Services sector is the most significant contributor, followed by the manufacturing sector.

TABLE 47: WEST COAST DISTRICT: SECTORAL COMPOSITION OF GDPR ACROSS WEST COAST DISTRICT

MUNICIPALITIES, 2015

Industry	Bergrivier	Cederberg	Matzikamma	Saldanha Bay	Swartland	West Coast District
Agriculture, forestry fishing	18.1	26.2	19.2	7.0	14.3	14.3
Manufacturing	18.9	11.8	18.9	12.6	20.1	16.6
Construction	5.5	5.2	4.0	3.1	4.7	4.3
Commercial services	46.1	39.6	42.7	52.2	51.3	48.4
General government & Community, social & personal services	10.5	16.4	13.1	23.3	7.7	14.9
Other	0.8	0.8	2.0	1.7	1.8	1.6
West Coast District	100.0	100.0	100.0	100.0	100.0	100.0

(Western Cape Government: Municipal Economic Review & Outlook: West Coast District 2015)

The following table indicates the sector composition of the Municipalities GDPR. The wholesale & retail trade, catering and accommodation sector is the most significant contributor, followed by the manufacturing sector and the agriculture, forestry & fishing sector. The wholesale and retail trade sector includes the tourism sub sector, which has been identified as a sector for future economic growth in the Municipal Area.

TABLE 48: SECTORAL COMPOSITION ACROSS MUNICIPALITIES (GDPR) (2011)

INDUSTRY	BERGRIVIER	CEDERBERG	MATZIKAMA	SALDANHA	SWARTLAND	WEST COAST
Agriculture, forestry & fishing	18.4%	25.7%	18.9%	7.9%	14.3%	14.9%
Mining & quarrying	0.2%	0.8%	1.0%	1.2%	0.0%	0.7%
Manufacturing	20.6%	12.8%	19.9%	13.3%	21.2%	17.8%
Electricity, gas & water	0.6%	0.0%	1.0%	0.5%	1.9%	1.0%
Construction	5.4%	5.1%	3.8%	3.3%	4.8%	4.3%
Wholesale & retail trade, catering and accommodation	22.5%	17.3%	10.5%	10.1%	11.0%	12.8%
Transport, storage and Communication	6.5%	6.9%	16.2%	9.3%	4.9%	8.5%
Finance, insurance, real estate and business services	14.6%	15.3%	15.2%	31.7%	33.7%	25.1%

INDUSTRY	BERGRIVIER	CEDERBERG	MATZIKAMA	SALDANHA	SWARTLAND	WEST COAST
Community, social & personal services	1.4%	6.2%	5.7%	5.1%	2.8%	4.1%
General government	9.6%	9.8%	7.7%	17.7%	5.5%	10.7%
Total	100%	100%	100%	100%	100%	100%

(Western Cape Government: Municipal Economic Review & Outlook: West Coast District 2013).

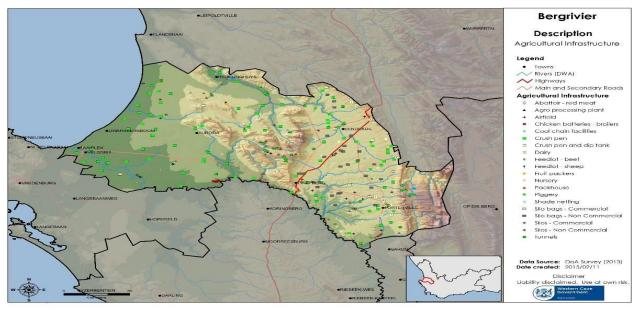
The following table indicates the number of people employed in the six most predominant sectors in the West Coast District.

TABLE 49: WEST COAST DISTRICT: SECTORAL EMPLOYMENT CREATION ACROSS FIVE MUNICIPALITIES, 2005-2013

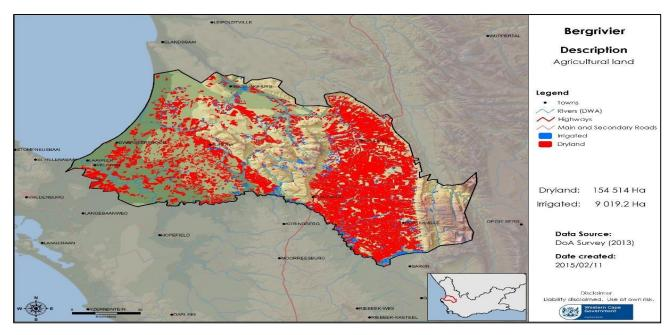
Industry	Bergrivier	Cederberg	Matzikamma	Saldanha Bay	Swartland	West Coast District
Agriculture, Forestry and Fishing	-5 385	-4 086	-3 325	-3 177	-4 707	-20 804
Manufacturing	-310	-522	-32	-2 566	-773	-4 108
Construction	-26	14	14 -146 -665 -611		-611	-1 395
Commercial Services	1 947	550	-160	3 872	3 047	9 566
General government & Community, social and personal services	-828	824	360	2 925	-1 669	1 741
Other	-2	58	-13	293 16		385
West Coast District	-4 604	-3 162	-3 316	681	-4 698	-14 615

(Western Cape Government: Municipal Economic Review & Outlook: West Coast District 2015)

Of particular interest to note is that the agriculture, forestry and fishing sectors have always been regarded as the Municipalities' most dominant employment sector, but this picture changed in 2009 when the wholesale and retail trade, catering and accommodation sector became most dominant. Between 2000 and 2011, a total of 11 277 jobs were lost in the agriculture, forestry and fishing Sector. Agriculture nevertheless remains a very important economic driver of the Bergrivier economy and it is imperative that the Municipality focus on ways to support this sector. The maps below is a visual representation of the agricultural infrastructure and land in Bergrivier:



Tourism is part of the Wholesale and retail trade, catering and accommodation sector and is one of the largest sources of employment in the country and uses a high rate of unskilled labour. The Bergrivier Tourism Survey 2015 indicated that the 183 registered tourism products in the Bergrivier Municipal Area create an estimated 427 permanent jobs and 191 temporary jobs during high season. National, Provincial and Regional strategies are placing a high priority on marketing, brand management and stimulating regional and domestic tourism and interventions include the development of business and events tourism, niche product, rural tourism (small town) development, responsible tourism development, increasing investment in tourism development, increasing investment in the tourism sector, transformation of the sector, promoting decent work, improving service excellence, addressing community beneficiation and effective co-operative partnerships. The Bergrivier Tourism Organisation is currently working on three route developments to raise the standards of product offerings in the area. Each offering ample skills development opportunities. (*Note: the link to the strategy of the Bergrivier Tourism Organisation will be available in the electronic format of the IDP*)



Events tourism is highlighted as a growth area in all the strategies. It is estimated that the 350 visitors to Porterville in 2013, to participate in the Paragliding World Cup, has contributed approximately R 4 million to the local economy over an eight day period. Events such as these provide ample free marketing opportunities. The development and improvement of public and private tourism infrastructure is critical for sustainable growth. The standard of facilities, comfort, convenience and points of interest are vital to persuade the traveller to spend time and money in the Municipal Area rather than just passing through. During 2013 an ad hoc survey amongst estate agents in Velddrif indicated that up to 50 % of new property owners were exposed to the area during a family holiday. In Dwarskersbos the number was even higher at 85 % and in Port Owen 90 % of property owners confirmed that their decision to buy was influenced by holiday experiences.

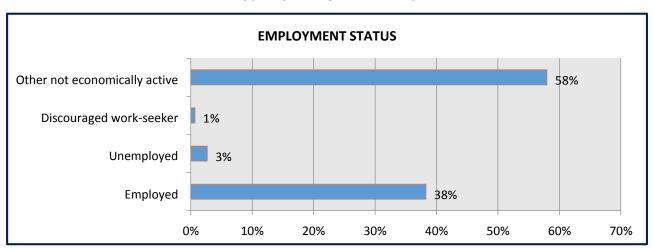
# **EMPLOYMENT**

High poverty levels are exacerbated by unemployment. Data sets indicate that 38 % of the economically active population are employed and only 4 % of the economically active population (18 - 65 years) are unemployed or discouraged from seeking work. This means that 58 % of the population between the ages of 18 and 65 who could be economically active, are not economically active for various reasons and this translates to high levels of dependency on the economically active population. The unemployment rate is believed to be somewhat optimistic, if compared to income and poverty levels within the Municipality and job losses that have been suffered. Another factor that needs to be taken cognisance of is the fact that a high proportion of the Municipality's economically active population are seasonal workers in the agricultural sub sector who only work during certain times of year. There is a gender imbalance in terms of employment and 5 % more men are employed than women. The economically inactive population indicates that 7 % more women are economically inactive than men. The

unemployed and discouraged work seekers are almost on a par. This attests to a need to empower women.

The following figure and table graphically depicts the Municipality's employment levels

**FIGURE 25: EMPLOYMENT LEVELS** 



**TABLE 50: EMPLOYMENT STATISTICS (18-65 YEARS)** 

CATEGORY	MALE	FEMALE
EMPLOYED		
Black African	1 584	1 004
Coloured	9 472	7 720
Indian or Asian	55	37
White	2 235	1 499
Other	129	26
Total	13 475	10 286
UNEMPLOYED		
Black African	191	179
Coloured	575	629
Indian or Asian	2	4
White	61	81
Other	8	3
Total	837	896
DISCOURAGED WORK-SEEKER		

Black African	18	26
Coloured	177	191
Indian or Asian	-	-
White	21	30
Other	1	-
Total	216	247
OTHER NOT ECONOMICALLY ACTIVE		
Black African	1 443	2 557
Coloured	11 262	13 890
Indian or Asian	86	71
White	2 688	3 841
Other	54	49
Total	15 533	20 408

Unemployment leads to poverty which impacts negatively on the Municipality's income as it reduces the ability of people to pay for services and people become dependent on indigent grants which the Municipality has to finance through its equitable share as well as other grants provided by other government agents such as SASSA.

The Municipality faces a number of challenges relating to unemployment, the most fundamental being that it must find ways and means to stimulate the local economy which will in turn lead to job creation. Coupled to this is the need to facilitate the establishment of education and training facilities in the Municipal Area that will provide access to training and skills development. This will enable the local community to take advantage of available employment opportunities. A further challenge is ensuring that job opportunities within the Municipal Area are utilised by local communities. There is dissatisfaction in the Community because migrant labour is being brought in from other places to work on farms. The extent and reasons for this trend are not known and need to be investigated through engagement with appropriate stakeholders.

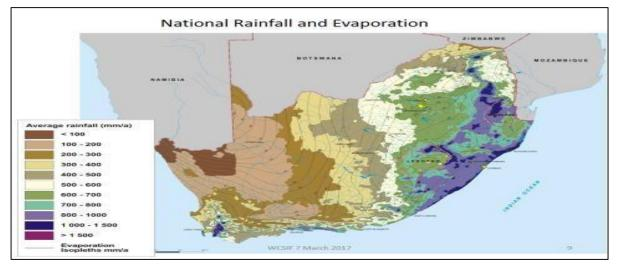
It needs to be emphasized that a new Economic Development Strategy is currently being drafted and will be available before the end of the 2018/19 financial year. The strategy will replace the above mentioned discussion on economic development.

# 4.3.5 STATUS QUO OF BULK INFRASTRUCTURE AND ACCESS TO BASIC SERVICES Bulk Infrastructure

Climate change is already having an effect and the following is a visual presentation of the global source of water:



The following map is an overview of the annual rainfall in South Africa with clear indications of the rain fall averages for the West Coast District:



The unique situation in the Western Cape is that 90% of the rain falls in the winter when the water consumption is 25 %, whilst the consumption in summer is 75 % when the rain fall is only 10 %. Water from the winter runoff thus needs to be stored in dams to be available in summer for irrigation and other human needs.

The current availability from the water catchment areas are: (Million m₃/a)

**TABLE 51: WATER AVAILABILITY FROM CATCHMENT AREAS** 

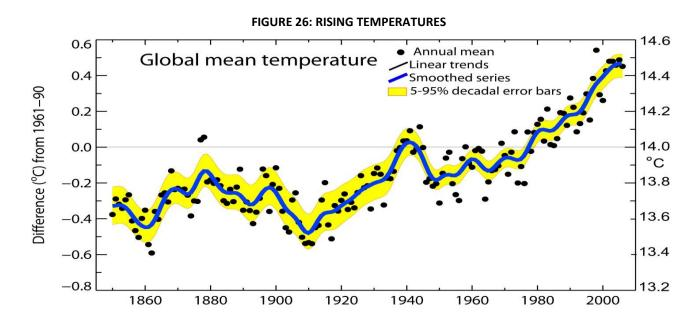
WMA	Natural MAR	Ecological Reserve	Yield	Irrigation use	Other use	Total use	Balance
Gouritz	1 679	325	275	254	84	338	-63
Olifants/ Doorn	1 108	156	335	356	17	373	-35
Breede	2 472	217	864				
			-196				
			668	576	56	632	36
Berg	1 429	217	482				
			196				
			678	301	403	704	-26

With the impact of the drought over the last years, and the winter rains starting very late (first significant rains in 2016 only in July), the impact on the water levels in the major storage dams are as follows:

**TABLE 52: WATER LEVELS IN MAJOR STORAGE DAMS** 

Area	% on 6/3/ 2017	% on 6/3/2016	% on 6/3/2015
Berg	37.7	36.6	65.6
Breede	27.9	37.2	58.0
Olifants/Doorn	31.7	25.1	38.1
Gouritz	26.0	52.5	51.7
WC Province	30.1	38.4	66.2
Cape Town supply	31.0	38.5	66.2

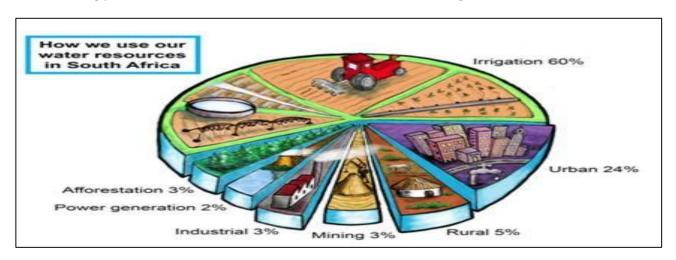
Together with the drought, is the rising temperatures and the following is an overview of the rising temperatures:



The impact of the above is that South Africa is now in an era where imperatives are competing for the same resources:

- Agricultural land displaces natural areas, resulting in declining bio-diversity;
- Urbanisation displaces agricultural land (up to 2 % by 2030);
- Food crops and bio-fuel crops compete for agricultural land;
- Energy, mining, agriculture and households compete for water resources which, in turn, are compromised by their waste;
- Water resources are becoming increasingly energy/carbon intensive, due to deeper well, more interbasin pumping and more reliance on de-salination.

The following presentation is an overview on how water resources is being utilized:



Given the above global and South African impact, the Directorate Technical Services conducted a 112 | Page

comprehensive study on the current status of bulk infrastructure in Bergrivier and the cost to ensure continuous provision of bulk services and the maintenance of the infrastructure. This is especially important in the light of climate change and the current drought being experienced. (An electronic link to the complete study will be available with the electronic IDP).

The following table is a visual presentation of the bulk capacity constraints in Bergrivier Area (with the following legend:

Red	Upgrading needed before 2020
Yellow	Upgrading needed between 2020 – 2025
Green	Upgrading needed between 2025 – 2035
WTW	Water Treatment Works
WWTW	Waste Water Treatment Works

**TABLE 53: BULK CAPACITY CONSTRAINTS** 

Town	Water Source	WTW	wwrw	Electricity	Storage
Piketberg	00				<b>()</b>
Porterville	· ·		00		
Velddrif					
<u>Eendekuil</u>			•		
Redelinghuys			Septic Tanks		· ·
Aurora			Septic Tanks		
Dwarskersbos			$\odot$	· ·	· ·

The infrastructure with the red faces in the above table indicates urgent attention, the yellow faces need to be upgraded between 2020 and 2025 and the green faces has capacity until 2035. Underneath is the prioritised lists and cost estimates of infrastructure needed. A concern is the huge infrastructure cost versus the funding available to upgrade the infrastructure.

**TABLE 54: INFRASTRUCTURE PRIORITIES** 

Prio	ity Project	Priorities Ten Year Plan		Existing Capacity		Additional Capacity	Unit	Town	Start	End	Cost Estimates (Million)
1	Upgrade Water Infrastructure	PV/PB Water Purification	14/15 17/18	750	1500	750	KI/d	PV			

Priority	Project	Priorities Ten Year Plan		Existing Capacity	Capa city	Additional Capacity	Unit	Town	Start	End	Cost Estimates (Million)
2	Reservoir	Velddrif Reservoir	1415 15/16	5	10	5	MI	VD	16-Jul	Des 16	R 23,63
3	Upgrade WWTW	Porterville WWTW	1516 16/17	750	1500	750	KI/d	PV	17- Jan	19- Jan	R 31,80
4	Reservoir	Piketberg Reservoir	15/16	5,7	8,2	2,5	MI	РВ	Des 19	Des 20	R11,82
5	Upgrade WWTW	Velddrif WWTW	18/19 19/20	2000	3500	1500	Mva	VD	20-Jul	Des 21	R 47,70
6	Electric	Velddrif Electric	20/21	8	16	8	Kva	VD	20-Jul	21- Jul	R 8,00
7	Electric	Piketberg Electric	22/23	315	1000	685	KI	EK	Des 20	Des 21	R 0,69
8	Electric	Velddrif Electric		500	1000		kl/d	Au	21-Jul	22- Jul	R 0,50
9	Reservoir	Velddrif Reservoir		400	1000		kl/d	EK	Des 21	Des 22	R 2,84
10	Upgrade WTW	Velddrif WTW		200	450		kl/d	EK	22-Jul	23- Jul	R 1,78
11	Upgrade WWTW	Velddrif WWTW		140	250		kl/d	EK	22-Jul	23- Jul	R 4,66
12	Upgrade WWTW	Velddrif WTW		220	450		Mva	Au	23-Jul	24- Jul	R 1,64
13	Upgrade WWTW	Velddrif WTW		3200	4500		KI	РВ	23-Jul	24- Jul	R 9,28
14	Electric	Velddrif Electric		6	8,5		kl/d	PB	24-Jul	Des 24	R 2,50
15	Reservoir	Velddrif Reservoir		3985	5000		KI	PV	Des 24	25- Jul	R 4,50
16	Upgrade WWTW	Velddrif WWTW		1500	2000		KI	PV	Des 24	26- Jul	R 21,20
17	Upgrade WTW	Velddrif WTW		1500	2250		МІ	PV	25-Jul	26- Jul	R 5,35
18	Reservoir	Velddrif Reservoir		550	600		МІ	Au	Des 25	26- Jul	R 0,24
19	Reservoir	Velddrif Reservoir		8,2	10,7		KI/d	РВ	26-Jul	Des 26	R 11,82
20	Reservoir	Velddrif Reservoir		10	15		MI	VD	27-Jul	27- Jul	R 23,63
21	Upgrade WWTW	Velddrif WWTW		3500	5000		KI/d	VD	27-Jul	Des 28	R 47,70
22	Verdiep dam	Velddrif Dam		480	550		MI	PV	27-Jul	28- Jul	R 1,00
23	Electric	Velddrif Electric		500	600		Kva	DKB	29-Jul	30- Jul	R 0,10
24	Upgrade WTW	Velddrif WTW		290	400		KI	DKB	Des 32	Des 33	R 0,79
25	Upgrade WTW	Velddrif WTW		4500	6000		KI/d	РВ	Jul33	Jul34	R 10,71

Priority	Project	Priorities Ten Year Plan	Existing Capacity	Capa city	Additional Capacity	Unit	Town	Start	End	Cost Estimates (Million)
26	Upgrade WWTW	Velddrif WWTW	4500	5500		KI/d	РВ	Jul34	Des 35	R 42,40
27	Electric	Velddrif Electric	8,5	10		Mva	РВ	Jul34	Jul35	R 1,50
										R 318,07

#### **Access to Basic Services:**

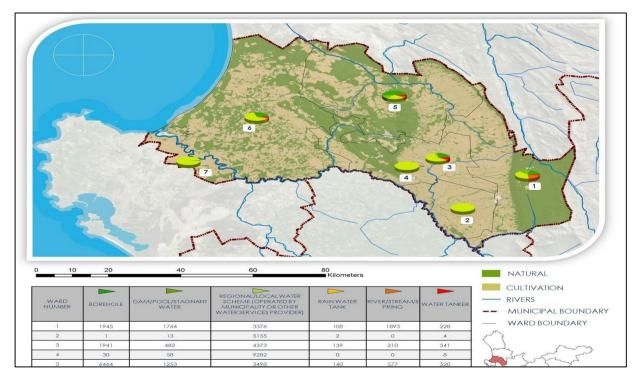
The Municipality is required to provide basic services to its Community. Basic services are a package of services necessary for human well-being and typically include water, sanitation, electricity and waste management. The Municipality is granted an equitable share which it receives from national government in terms of the Division of Revenue Act (DORA) for the provision of free basic services to households who cannot afford to pay for their services. National policy requires that poor households should receive 50 kWh of free basic electricity, 6Kl of free basic water, free basic sanitation and free weekly refuse removal. There is a total of 1 793 poor (indigent) households on the Municipality's indigent register who are provided with indigent support in terms of the Municipality's Indigent Policy.

#### 4.3.5.1 WATER

Access to minimum water standards is defined as access to 25 litres of potable water per day supplied within 200 m of a household and with a minimum flow of 10 litres per minute. Access to piped water is defined as 6 000 litres of potable water supplied per formal connection per month. National policy also requires that poor households should receive 6 kl of free basic water per month.

The Municipality is a Water Services Provider in terms of the Water Services Act, 1997 (Act 108 of 1997) and provides water services to all towns in its area of jurisdiction with the exception of Goedverwacht, Wittewater and De Hoek which are private towns. Water is provided to the former two towns at cost when so requested. All urban households have access to minimum standards of water and all indigent households get their first 6 kl of water free.

The following map provides an overview of the sources of water per ward in Bergrivier:



The Municipality has no informal townships, and all erven have access to water. There are therefore no backlogs in respect of service provision to existing erven. A challenge that is emerging is the expanding presence of backyard dwellers due to home owners renting out structures on their properties. It is difficult to ensure that these backyard dwellers have access to sufficient water and a survey is being undertaken to assess the extent of this challenge. The following table provides an overview of the level of services that are available.

TABLE 55: ACCESS TO BASIC WATER SERVICES IN URBAN AREAS

TOWN	SERVICE LEVEL							
	URBAN	RDP	INFORMAL					
Velddrif	98%	2%	0%					
Aurora	98.1%	1.9%	0%					
Dwarskersbos	97.4%	2.6%	0%					
Eendekuil	98%	2%	0%					
Piketberg	95.6%	4.4%	0%					
Porterville	95.6%	4.4%	0%					
Redelinghuys	100%	100% 0%						

Umvoto Africa: Western Cape All Towns Study: Reconciliation Strategies (2011)

There is a direct correlation between water backlogs and housing backlogs and planning for the housing pipeline will address these backlogs. The Municipality needs urgently upgrade its bulk and service infrastructure. In that regard the Municipality compiled a 10 year infrastructure and housing plan. (Note: the infrastructure and housing plan will be available on a link with the electronic IDP). Adequate bulk and service infrastructure is also a prerequisite to attracting development and investment in the Municipal Area. The estimated costs to upgrade the bulk and service water infrastructure per town are as follows:

TABLE 56: COST ESTIMATE: UPGRADING OF WATER INFRASTRUCTURE IN MUNICIPAL SERVICE AREAS

Priority	Project	Priority Ten Year Plan	Capacity	Additional Capacity	Unit	Town	Cost Estimates (Million)
1	Upgrade Water Infrastructure	PV/PB Water Purification	1500	750	kl/d	PV	
2	Reservoir	Velddrif Reservoir	10	5	MI	VD	R 23.63
4	Reservoir	Piketberg Reservoir	8.2	2.5	МІ	PB	R 11.82
9	Reservoir	Velddrif Reservoir	1000	600	KI	EK	R 2.84
10	Upgrade WTW	Velddrif WTW	450	250	kl/d	EK	R 1.78
12	Upgrade WTW	Velddrif WTW	450	230	kl/d	Au	R 1.64
13	Upgrade WTW	Velddrif WTW	4500	1300	kl/d	РВ	R 9.28
15	Reservoir	Velddrif Reservoir	5000	1015	KI	PV	R 4.80
17	Upgrade WTW	Velddrif WTW	2250	750	KI	PV	R 5.35
18	Reservoir	Velddrif Reservoir	600	50	KI	Au	R 0.24
19	Reservoir	Velddrif Reservoir	10.7	2.5	MI	PB	R 11.82
20	Reservoir	Velddrif Reservoir	15	5	MI	VD	R 23.63
22	Verdiep Dam	Velddrif Dam	550	70	МІ	PV	R 1.00
24	Upgrade WTW	Velddrif WTW	400	110	KI	DKB	R 0.79
25	Upgrade WTW	Velddrif WTW	6000	1500	kl/d	РВ	R 10.71

De Hoek's infrastructure is adequate. The estimated costs to upgrade the Goedverwacht and Wittewater water infrastructure are estimated at R 4 800 000.00 and R 2 280 000.00 respectively. Bergrivier municipality is more than aware of the seriousness of climate change and the effects of the current drought. For these reasons, a comprehensive study was undertaken to determine the sustainability of water resources given the expectation of higher economic growth and investments. (*The complete study will be available on a link in the electronic format of the IDP.*)

**BLUE DROP STATUS** 

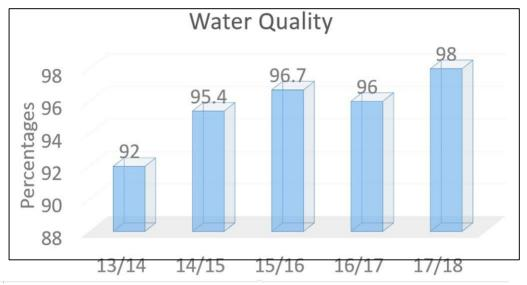
The Municipality's water is of a good quality and complies with National Standard SANS 242. The Department of Water Affairs has implemented the Blue Drop Certification Programme to enable it to assess the standard of water services provided by Municipalities. It entails the assessment of 5 key performance areas, namely risk management, process management and control, drinking water quality, compliance management, accountability and local regulation and asset management. In order to qualify for a Blue Drop Award a Municipality must achieve an average of 95% for all key performance areas.

Water Quality is determined against four criteria, namely Microbiological (Health), Chemical (Health) Physical (Non Health), SANS 241. On average per town our water quality increase from 92 % to 96.7 % during the past two years. The Municipality continuously strive to increase the water quality in the region.



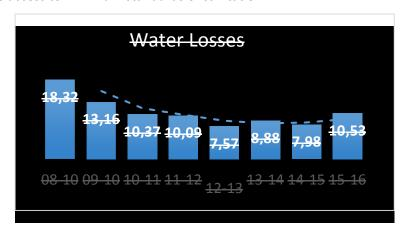
Graph indicating water quality since the 13/14 – 2017/18 financial years





The management of water losses is one of the highlights for Bergrivier and the municipality has been successful in ensuring water losses of less than 10% per annum on average. Some of the towns' losses are higher, but still within the national norm.

Access to minimum sanitation services is defined as a ventilated pit latrine (VIP). The Municipality provides sanitation services to all towns in its area of jurisdiction with the exception of Goedverwacht, Wittewater and De Hoek which are private towns. Indigent households receive free basic sanitation. All urban households have access to minimum standards of sanitation.





The Municipality has no informal townships and all erven have access to sanitation. There are therefore no backlogs in respect of service provision to existing erven. The challenge pertaining to access to services by backyard dwellers is even more pertinent in relation to sanitation and will also be assessed through the survey that is being undertaken. There is a direct correlation between sanitation backlogs and housing backlogs and planning for the housing pipeline will address these backlogs. The following table provides an overview of the level of services that are available.

TABLE 57: ACCESS TO BASIC SANITATION SERVICES IN URBAN AREAS

TOWN	SERVICE LEVE .		
	SEPTIC TANKS	WATER BORNE	
Velddrif	58% 42%		
Aurora	100%	0%	

Dwarskersbos	100%	0%	
Eendekuil	65%	35%	
Piketberg	0%	100%	
Porterville	0% 100%		
TOWN	SERVICE LEVE L		
	SEPTIC TANKS	WATER BORNE	
Redelinghuys	100%	0%	

Bergrivier Municipality: Water Services Development Plan 2010 (Revised statistics)

Concerns raised by the community regarding the improvement of existing sanitation service levels necessitated the Municipality to urgently upgrade its bulk and service infrastructure. In that regard the Municipality compiled a 10 year infrastructure and housing plan. (*The complete study will be available on a link in the electronic format of the IDP*). The Community strives to improved service levels, and include the refurbishment of toilets inside the home of the owner, water borne sewerage instead of septic tanks, etc. In Redelinghuys the septic tanks at the low cost houses need to be upgraded. Phase 1 has been completed after Council approval, but additional funding is required to complete the upgrading. Services also needed to be upgraded in the informal settlement known as Block F in Velddrif, a project which was completed in the 2015/16 financial year as part of the Municipality's Housing Pipeline.

Adequate bulk and service infrastructure is also a prerequisite to attracting development and investment in the Municipal Area. The estimated cost to upgrade the bulk and service sanitation infrastructure per town is as follows:

TABLE 58: COST ESTIMATE: UPGRADING OF SANITATION INFRASTRUCTURE IN MUNICIPAL SERVICE AREAS

Priority	Project	Priority Ten Year Plan	Capacity	Additional Capacity	Unit	Town	Cost Estimates (Million)
3	Upgrade WWTW	Porterville WWTW	1500	750	kl/d	PV	R 31.80
5	Upgrade WWTW	Velddrif WWTW	3500	1500	kl/d	VD	R 47.70
11	Upgrade WWTW	Velddrif WWTW	250	110	kl/d	EK	R 4.66
16	Upgrade WWTW	Velddrif WWTW	2000	500	kl/d	PV	R 21.20
21	Upgrade WWTW	Velddrif WWTW	5000	1500	kl/d	VD	R 47.70
26	Upgrade WWTW	Velddrif WWTW	5500	1000	kl/d	РВ	R 42.40
							R 195

The estimated costs to upgrade the Goedverwacht and Wittewater sanitation infrastructure are estimated at R 8 800 000. 00 and R 220 000. 00 respectively. De Hoek's infrastructure is adequate.

#### **GREEN DROP STATUS**

The Department of Water Affairs has implemented the Green Drop Certification Programme to enable it to assess the standard of the Municipality's waste water. This assessment is based on a number of key performance areas including management, publication of waste water quality performance, waste water treatment works capacity, by-laws, storm water management, management of waste water, quality failures, waste water quality compliance, submission of waste water quality results, waste water quality sample analysis and the waste water quality monitoring programme. The Municipality's waste water is of an acceptable quality, although it does not comply fully with National Standard SANS 241. This is primarily due to ageing infrastructure. Evaluations were undertaken in February 2013, and the outcomes are still being awaited.

Risk-based Regulation in South Africa

The Green Drop criteria have been designed to assess the entire business of the municipal wastewater services. Wastewater treatment still remains the key risk component within this production chain, and as such present a critical barrier in preventing pollution of water resources. Wastewater risk abatement planning and implementation is part of this set of Green Drop criteria and is using the Cumulative Risk Ratios (CRR) to track progress on a year-to-year basis. This allows the Regulator to have insight into the treatment component of the municipal, private and public wastewater treatment business.

Risk-based regulation allows the municipality to identify and prioritise the critical risk areas within its wastewater treatment process and to take corrective measures to abate these. Risk analysis is used by the Regulator to identify, quantify and manage the corresponding risks according to their potential impact on the water resource and to ensure a prioritised and targeted regulation of municipalities whose facilities fall in high and critical risk parameters. Such 'risk' is defined and calculated as follows: **Cumulative Risk Rating**  $(CRR) = (A \times B) + C + D$  where:

A = Design Capacity of plant which also represent the hydraulic loading onto the receiving water body

B = Operational flow exceeding- on- and below capacity

C = Number of non-compliance trends in terms of effluent quality as discharged to the receiving water body

D = Compliance or non-compliance i.t.o. technical skills

A CRR value is calculated for each municipal wastewater treatment facility in South Africa, as provided in this Green Drop Progress Report. From 2012, private and public plants have also been included in this profile.

A CRR% deviation is used throughout the Report to indicate that variance of a CRR value before it reaches its maximum CRR value. The higher the CRR % deviation value, the closer the CRR risk is to the maximum value it can obtain. Example 1: a 95 % CRR % deviation value means the plant has only 5 % space remaining before the system will reach its maximum critical state (100 %). Example 2: a 25 % CRR % deviation value means the plant holds a low and manageable risk position and is not close to the limits that define a critical state (90-100 %).

CRR % deviation is calculated as CRR value / CRRmax X100 = CRR % deviation (as %)

Velddrif	Dwarskersbos	Piketberg	Porterville	Eendekuil
76%	41%	59%	65%	35%

#### 4.3.5.3 ELECTRICITY

Access to minimum electricity standards is defined as an electricity connection at the dwelling. National policy also requires that poor households should receive 50 kWh of free basic electricity per month.

The Municipality is responsible for the distribution of electricity in all urban areas with the exception of Goedverwacht, Wittewater and De Hoek which are private towns. The Municipality only distributes electricity to a small portion of Eendekuil where the low cost houses are situated (162 households). ESKOM distributes electricity to the areas not serviced by the Municipality. The only alternative energy source at this stage is the installation of LED lights. The Department of Energy has awarded a private company a license as a provider of solar energy to be fed into the Eskom grid for the provision of solar energy in the vicinity of Aurora, which provides corporate social beneficiation to this Community. All indigent households and households who are prepared to install a 20 AMP Circuit Breaker, get their first 50 KwH free.

The Municipality has no informal townships and all erven have access to electricity. There are therefore no backlogs in respect of service provision to existing erven within the Municipality's area of supply. There is also street lighting in all towns.

There is a direct correlation between electricity backlogs and housing backlogs and planning for the housing pipeline will address these backlogs. The IDP Public Participation process revealed that there are areas within the Municipal and ESKOM supply area where existing services need to be upgraded. There is also a need for enhanced maintenance of street lighting. This coupled with the need for development within the Municipal area necessitates upgrading of the electrical service infrastructure. The estimated costs to upgrade the electrical infrastructure per town are as follows:

TABLE 59: COST ESTIMATE: UPGRADING OF ELECTRICAL INFRASTRUCTURE IN MUNICIPAL SUPPLY AREAS

TOWN	COST
Velddrif and Dwarskersbos	R 3 000 000.00
Aurora	RO
Eendekuil	R 671 000.00
Piketberg	R 4 550 000.00
Porterville	R 5 250 000.00
Redelinghuys	R 900 000.00
Total	R 14 371 000.00

The estimated costs to upgrade the Goedverwacht and Wittewater electrical infrastructure are estimated at R 3 900 000. 00 and R 2 650 000. 00 respectively. De Hoek's infrastructure is adequate.

### 4.3.5.4 REFUSE REMOVAL AND WASTE MANAGEMENT

Basic level services for refuse removal is defined as free weekly refuse removal. All households in urban areas, including Goedverwacht and Wittewater, have access to weekly refuse removal services. Business and other waste is removed by order. Refuse is taken to refuse transfer stations at Piketberg, Porterville and Aurora from where it is transported to the Highlands landfill near Malmesbury in accordance with an agreement concluded with Swartland Municipality. After lengthy discussions, an agreement was also signed between Bergrivier Municipality and Saldanha Bay Municipality in terms of which waste from the Velddrif Transfer Station will be disposed of at the Vredenburg landfill site. Although the dumping rate is higher than at Highlands, the cost of transporting the waste has decreased significantly.



Applications for closure permits for the previously used landfill sites were granted by the Department of Environmental Affairs and Development Planning (DEA&DP), and the National Department of Environmental Affairs assisted the municipality by undertaking the process. The rehabilitation costs of these sites remain a challenge. The rehabilitation of the Piketberg site is estimated to cost R 25.983 million, while the Porterville site will cost R 23.535 million. The rehabilitation cost of the Piketberg site and Porterville site are estimated at R 84 million. The Municipality does not have the cash reserves for this expenditure, but nevertheless regard it as a priority and will endeavour to obtain funding. The closure and rehabilitation of the Velddrif site forms part of a land exchange in terms of which the new owner will bear the rehabilitation costs.

The Municipality has completed the developing a 2<sup>nd</sup> generation Integrated Waste Management Plan (IWMP). It was approved by the DEA&DP and this will be elaborated on under Chapter 4. (*The complete plan will be available on a link in the electronic format of the IDP.*) One of the Municipality's key objectives in terms of the 2nd generation Integrated Waste Management Plan (IWMP) is the reduction of waste transportation costs, which is being done through the separation of waste at source and recycling. Licences for the recycling facilities in Piketberg and Velddrif were issued by DEA&DP.

#### 4.3.5.5 ROADS AND STORM WATER

The municipality is responsible for the development and maintenance of its roads network and storm water infrastructure. Storm water is a challenge in Piketberg and Porterville due to the geographical nature of the towns and the cost involved in ensuring sufficient storm water channels. This is mainly applicable to the previous disadvantaged areas which need to be given dedicated attention.

The maintenance and upgrading of the roads network is a challenge in the whole of the Bergrivier Municipal Area. Roads, pavements and storm water have also been identified as one of the highest priorities by communities. This necessarily include provincial roads and considerable attention is given to provincial roads in the Bergrivier municipal area. Construction of roads and storm water channels in low cost housing areas has also been highlighted as a priority.

The municipality developed a Storm Water Master Plan to ensure the systematic upgrading and maintenance of the storm water systems. It also makes provision for additional storm water inlets, especially to steep areas such as Piketberg. One of the master plans is the Pavement Management System which will be electronically linked to the IDP.







# 4.3.6 HOUSING

The majority of households in Bergrivier area reside in formal dwellings (91,6 %) whilst 8,4 % of the households reside in either in informal, traditional and other dwellings in 2016. Access to formal dwellings increased by 15,1 % from 15 193 households in 2011 to 17 487 households in 2016 and by 18,7 % across the District over the same period.

Housing is a concurrent National and Provincial competency in terms Part A of Schedule 4 of the Constitution. Section 10 of the Housing Act, 1997 (Act 107 of 1997) sets out the responsibilities of municipalities in relation to the provision of housing. Housing is included in this section as a basic service as there is a direct correlation between the provision of basic services and housing. This correlation makes it a complex function that relies on high levels of cooperation between the Municipality and the Provincial and National Departments responsible for Housing. However, it needs to be emphasized that the municipality is only the implementing agent with regard to housing and the management thereof. The table below provides an overview of these roles and responsibilities.

TABLE 60: ROLES AND RESPONSIBILITIES IN RELATION TO HOUSING PROVISION

ROLE PLAYER	RESPONSIBILITIES	
Bergrivier Municipality	<ul> <li>Ensure that the IDP addresses the right to adequate housing on a progressive basis;</li> </ul>	

	Set housing delivery goals in respect of the Municipal Area;	
ROLE PLAYER	RESPONSIBILITIES	
	Plan, co-ordinate, facilitate. promote and facilitate housing Municipal Area;	g development in the
	Identify and designate land for housing development;	
	Plan and manage land use and development (township estable consolidation, rezoning etc.);	olishment, subdivision,
	Provision of bulk engineering services;	
	Provision of services in respect of water, sanitation, electricit drainage etc.;	ty. roads, storm water
	Maintenance of a housing data base.	
Western Cape	Develop Provincial Housing Policies;	
Department of Human	Co- ordinate housing development in the Province; Prepare and maintain a multi-year plan in respect of each N	   Jational and Provincial
Settlement	Housing Programme to access finance from the National Hous	
	Fund the erection of top structures;	
	Fund the purchase of land in the event that the Municipality h	as no land available;
	Capacity development of municipalities to enable them to per in terms of housing delivery;	form their obligations
	Appointment of developers/contractors.	
National Department of	Develop National Housing policy as well as norms and standar	ds;
Human Settlement	Set National housing delivery goals;	
	Monitor performance in terms of housing delivery;	
	Assist provinces to develop the administrative capacity requexercise of their powers and performance of their duties idevelopment;	
	Support and strengthen the capacity of municipalities to mar and to exercise their powers and perform their duties in development;	•
	Promote consultation and communication on matters regarding development;	ng housing
	Administer the National Housing Fund and allocation of fundi	ng to Provinces.

There is a need for housing throughout the Municipal Area. The tables below indicates the housing needs per town as reflected by the Municipality's Housing Waiting List as at June 2015 as well as the housing needs per financial year.



**TABLE 60: HOUSING BACKLOGS PER FINANCIAL YEAR** 

<sup>\*</sup>The Municipality cannot provide housing on private land — Names of towns indicate town of origin of applicant.

(Bergrivier Municipality Annual Report 2014/15)

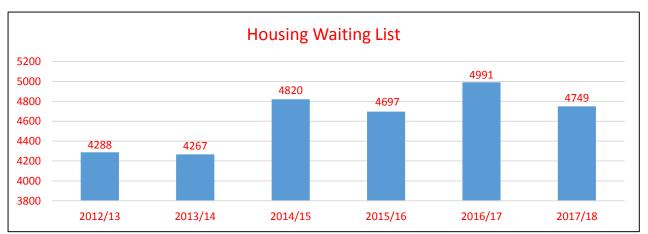


FIGURE 26: BERGRIVIER MUNICIPALITY HOUSING WAITING LIST AS AT JUNE 2018

TABLE 61: HOUSING NEEDS PER TOWN

FEBRUARY 2017			
TOWN RDP GAP TOTAL			
AURORA	70	1	<del>70-7</del> 1
EENDEKUIL	210	3	213

FEBRUARY 2017			
TOWN	RDP	GAP	TOTAL
GOEDVERWACHT	17	4	21
PIKETBERG	1942	123	<del>2035-</del> 2 065
PORTERVILLE	995	32	<del>989-</del> 1 027
REDELINGHUYS	244	5	249
VELDDRIF	1298	32	<del>1297-</del> 1 330
WITTEWATER	15	1	16
TOTAAL - BERGRIVIER	4791	201	4 <del>991</del> 4 992

The Municipal Council approved a 10 year Human Settlements Pipeline in August 2012, which indicates how these backlogs will be addressed jointly over the next five years by the Provincial Department of Human settlements and the Municipality. Housing implementation is done through a Professional Resource Team (PRT) (A multidisciplinary team of professionals appointed by the Department of Human Settlement). (*The complete plan will be available on a link in the electronic format of the IDP.*)

# 4.4 THE NATURAL ENVIRONMENT

The Environment is a concurrent National and Provincial competency in terms Part A of Schedule 4 of the Constitution. The Municipal Systems Act requires municipalities to work together with other organs of state to contribute to the progressive realisation of the right to environment (Section 23). The Bill of rights (Section 24) states that

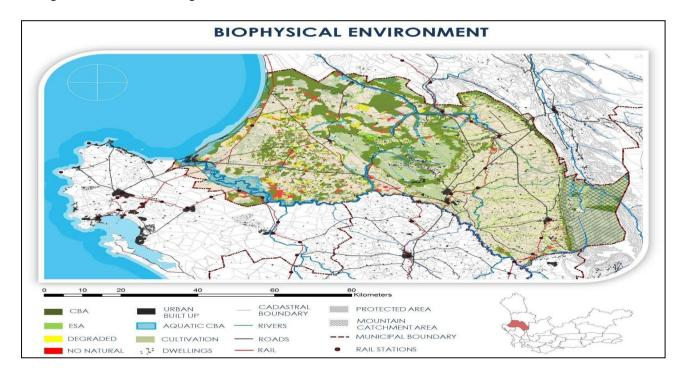
"Everyone has the right -

- "(a) to an environment that is not harmful to their health or well-being:
- (b) to have the environment protected, for the benefit of present and future generations; through reasonable legislative and other measures that:
  - (i) prevent pollution and ecological degradation;
  - (ii) promote conservation; and
  - (iii)secure ecologically sustainable development and use of natural resources while promoting justifiable economic and social development"

In addition, there are numerous other statutes that give a defined role to municipalities in the conservation and sustainable development of the environment. There are also statutes that regulate the way in which municipalities perform their functions to ensure minimal negative impact to the environment.

Bergrivier Municipality consciously strives to conserve the natural environment by minimising the impact of its own activities. It also strives to minimise the impact of other parties' activities through the utilisation of mechanisms provided by law. There are a number of factors that impact on the environment, one of the most critical being poverty which forces impoverished people to rely on natural resources which are often used unsustainably. Conversely private and public development initiatives which are needed to address poverty also have the potential to impact negatively on the environment if not managed correctly. The challenge that the Municipality faces is to ensure that all development is done in a sustainable manner.

The Municipality received accolades for its work in climate change adaptation and biodiversity management in the Greenest Municipality Competition. This is the second year in a row that the Municipality's climate change initiatives were recognised.



# 4.4.1 BIODIVERSITY

The National Biodiversity Strategy and Action Plan (NBSAP) is a long term plan of action for the conservation and sustainable use of South Africa's biodiversity and the equitable sharing of benefits derived from its use. The goal of the NBSAP is to "Conserve and manage terrestrial and aquatic biodiversity to ensure sustainable and equitable benefits to the people of South Africa, now and in the future."

The Municipality is part of the Local Action for Biodiversity (LAB) Programme, which is run by ICLEI – Local Governments for Sustainability's Global Biodiversity Centre, in partnership with International Union for Conservation of Nature (IUCN). As part of this programme, the Municipality commissioned a Biodiversity

Report. The report states unequivocally that the Municipality's biodiversity is under threat from human occupation and activity. (*The complete plan will be available on a link in the electronic format of the IDP.*)

Critical aspects facing the Municipality in the conservation of its biodiversity are:

- \* The Conservation and management of freshwater aquatic biodiversity: Water is one of the most important ecosystem services and an adequate supply of water of an acceptable quality is a prerequisite to human well-being, as well as social and economic development. There is a direct correlation between the health of freshwater aquatic ecosystems and the quantity and quality of water they provide. The Municipality's water resources are scarce and the quality is deteriorating.
- \* Conservation, management and development of the Berg River Estuary: The Berg River Estuary is the most valuable biodiversity asset in the Municipality and is home to a multitude of birds, fish and invertebrates and has its own unique vegetation. It is also a provider of a range of ecosystem services that support the local economy (fishing, salt production etc.). It is ranked as the third most important estuary of conservation importance in South Africa, yet its only protection is the broad parameters of National legislation.
- \* The impact of waste and pollution on biodiversity: Waste and pollution have a severe effect on biodiversity. The Municipality runs an efficient cleansing and waste removal service for domestic and business waste in urban areas, but our un-rehabilitated waste disposal sites are a threat to biodiversity and human well-being. The Municipality is in process of addressing the rehabilitation of these sites and is also actively busy with recycling initiatives to minimise waste and pollution. (Bergrivier Municipality Local Biodiversity Strategic and Action Plan 2010).
- \* Chapter 3 of the National Water Act (NWA), Act No. 36 of 1998 provides for the protection of water resources through the implementation of resource directed measures which includes the classification of water resources, setting the Reserve and determination of Resource Quality Objectives. The 7-step procedure established by the Department of Water Affairs in 2011 (DWA, 2011) is being applied to determine the Resource Quality Objectives (RQOs) for river, estuary, wetland, dam and groundwater resources in the Berg Catchment. Steps 1 and 2 have already been conducted as part of the Classification process.

Step 1:	Delineate the Integrated Units of Analysis (IUAs) and define the Resource Units (RUs)
Step 2:	Establish a vision for the catchment and key elements for the IUAs
Step 3:	Prioritise and select preliminary Resource Units for RQO determination

Step 4:	Prioritise sub-components for RQO determination, select indicators for monitoring and propose the direction of change
Step 5:	Develop draft RQOs and Numerical Limits
Step 6:	Agree Resource Units, RQOs and Numerical Limits with stakeholders
Step 7:	Finalise and Gazette RQOs

Part 3 within Chapter 3 of the National Water Act, deals with the Reserve. Compliance to this will be ensured for the use of any water resource in any development taking place within the Bergrvier municipal jurisdiction area. The Reserve consist of two parts:

- \* the basic human needs reserve and the ecological reserve.
- \* The basic human needs reserve provides for the essential needs of individuals served by the water resource in question and includes water for drinking, for food preparation and for personal hygiene. The ecological reserve relates to the water required to protect the aquatic ecosystems of the water in the resource, and will vary depending on the class of the resource. The Minister is required to determine the Reserve, for all or part of any significant water resource. If a resource has not yet been classified, a preliminary determination of the Reserve may be made and later superseded by a new one. Once the Reserve is determined for a water resource it is binding in the same way as the class and the resource quality objectives.

The map below is an overview of the Biodiversity of the Bergrivier municipal area:



#### 4.4.2 CLIMATE CHANGE

National Government acknowledges that there is undisputed evidence that climate change is occurring and that further climate change is inevitable. South Africa needs to adapt to the impact of climate change by managing its climate and weather-related risks to reduce its vulnerability (National Climate Change Response Strategy: White Paper 2010). Climate change is a cross cutting issue and relies on a coordinated approach by all spheres of government, the private sector and broader public. The National Climate Change Response Strategy advocates that in addition to top down approaches, a bottom up approach must all be adopted which is informed by local government and their communities. From this it is evident that the Municipality has a defined role to play in the mitigation of and adaption to the impacts of climate change.

The Western Cape is particularly vulnerable to climate change and the hotter drier conditions predicted for the West Coast could have far reaching impacts. The Bergrivier Municipality's local economy is driven by agriculture and there is concern about the negative impacts of climate change on the agricultural sector which will in turn impact on the local economy. Although there is day to day evidence of what may be climate change (fruit not ripening at the right time, increased activity of baboons in residential areas), it is difficult to predict how climate change will affect the Bergrivier municipal area and the Municipality needs to put climate change mitigation and adaption plans in place.

A Climate Change Adaption Plan was developed for the Municipality in partnership with the Climate Change Sub Directorate of the Western Cape Department of Environmental Affairs and Development Planning as part of their Municipal Support Programme. This plan was approved by the Council in March 2014. (*The complete plan will be available on a link in the electronic format of the IDP.*)

An initiative arising from this was a Climate Change Knowledge Sharing Network which was initiated and funded by the ACDI (African Climate Change Development Initiative) of the University of Cape Town. The Bergrivier Climate Knowledge Network was established as a trans- and interdisciplinary network comprising academics from the University of Cape Town, government practitioners and local community members who focus on climate change issues within the Bergrivier Municipal Area and the Berg River. This has resulted in academic research taking place in our area and a wealth of expertise and resources being on hand when required. Further investigations are underway to put the climate change mitigation and adaptation plans in place, given that there are no budget or resources within the municipality to monitor implementation.

# 4.4.3 COASTAL MANAGEMENT

The Municipality has 40 Kilometres of coast line which includes the Berg River Estuary. These are valuable resources that contribute significantly to the local economy, especially the tourism and fishing sub sectors.

The National Environmental Management: Integrated Coastal Management Act, 2008 (Act No. 24 of 2008) aims to establish a system of integrated coastal and estuarine management. This Act places a number of obligations on municipalities and defines a municipality as being "a metropolitan, district or local municipality established in terms of the Local Government: Municipal Structures Act, 1998 (Act No. 117 of 1998). In areas where jurisdiction is shared by a district and local municipality, the district municipality is responsible for the implementation of the provisions of this Act unless the district municipality has by agreement assigned the implementation of any of the provisions of the Act to the local municipality.

The West Coast District Municipality (WCDM) adopted an Integrated Coastal Management Plan (ICMP) in 2013 and has also developed one for the Bergrivier Municipality which will be adopted by the Municipal Council in 2014/15. (*The complete plan will be available on a link in the electronic format of the IDP.*) The Department of Environmental Affairs and Development Planning (DEA&DP) assisted us with the determination of setback lines for our coastal areas and we provided a grant in aid to the Berg Estuary Management Forum (BEMF) which enabled them to appoint a ranger to regulate and monitor the Berg River Estuary. The Bergrivier ICMP is pending adoption in anticipation of a presentation by DEA & DP.

The Integrated Coastal Management (ICMA) Act, Act no.24 of 2008) provides guidelines for the establishment, use and management of the coastal protection zone (CPZ), Section 2. Subsection 4 was added to provide clarity on ownership and status of assets owned by organs of state within coastal public property (CPP). CPP, sections 7, 11 and 12 defined as

- Coastal waters,
- land submerged by coastal waters,
- any natural island in coastal waters,
- the seashore,
- any Admiralty Reserve owned by the State,
- any other state land declared as coastal public property,
- land reclaimed for other purposes,
- any natural resources.

Section 7 is amended to clarify that Coastal Public Property does not include assets of infrastructure above or below the HWM, and is rearranged to clearly state what does and does not form part of Coastal Public Property.

The purpose of Coastal public property is established in Section 7 A:

- To improve coastal public access to the seashore;
- To protect sensitive coastal ecosystems;
- To secure the natural functioning of dynamic coastal processes;
- To protect people, property and economic activities from risks arising from dynamic coastal processes, including the risk of sea-level rise; and
- To facilitate the achievement of any of the objects of the ICM Act.

Section 7 B indicates the reclamation of land for state infrastructure and 7 C for land for purposes other than state infrastructure.

Section 13 prescribes the imposition of a maximum access fee by the Minister to streamline the application and standardize access fees. Clarity is provided in respect to access fees and commercial fees for access to specific facilities and activities within CPP. The term 'Access fee' is now listed and defined.

As defined in Section 14 of ICM Act; The High-Water Mark (HWM) is defined as the highest line reached by the coastal waters, but does not include any line reached as a result of abnormal weather or sea conditions or estuaries that are closed to the sea. If the HWM moves landward of the coastal property boundary, the owner of that property determined by the HWM loses ownership rights of any coastal land that falls below that mark. It then becomes CPP. This is usually due to natural elements such as coastal erosion and sea level rises. If the HWM moves towards the ocean side then that land which formed part of the seashore when the ICM Act took effect remains CPP.

Landowners who loose ownership of land will not be entitled to compensation unless the change in position of the HWM was the result of an intentional or negligent act or omission by an organ of state, and it was a reasonably foreseeable outcome.

Section 16 explains the Coastal Protection Zone (CPZ) and consist of a continuous strip of land, starting from the HWM and extending inland for a default distance, either 100 m or 1000 m depending on circumstance, or in a manner that will include specific sensitive features, strategically located properties and flood prone areas. As a consequence of climate change, the spatial extent of flood prone areas is increased. Rivers were previously omitted from the coastal zone and are now included. Flooding is detailed in respect to flooding from the sea and within the coastal zone, where the 1: 1000-year flood line is more appropriate.

The ICM Act makes provision for the establishment of coastal management lines (CML) with the intention to protect or preserve:

CPP such as beach amenities and other infrastructure such as parking;

- CPP such as private residences and business properties;
- Public safety in the face of extreme weather and other natural events;
- The CPZ as described in Section 16 & 17; and
- The aesthetics or 'sense-of-place' of the coastal zone.

The term 'coastal set-back line' is changed to 'coastal management line' to prevent confusion with EIA development set-back lines. The Member of the Executive Council (MEC) is responsible for establishing CML's in Provinces. The MEC is given power to establish or change coastal management lines by way of a Gazette notice. The cross-cutting nature of CMLs requires that a range of stakeholders be consulted through this process. CMLs contribute to spatial planning and disaster risk management and as such, they may have an impact on land ownership and land uses along the coast. The CMLs fulfil the function of a planning tool in terms of the ICM Act and are best effected when incorporated into other broader planning processes such as Spatial Development Frameworks (SDFs) and Land Use Schemed, etc.., so as to ensure that integrated and harmonious development planning that takes all affected stakeholders into account.

The purpose of the National Estuarine Management Protocol, Government Notice no 341 of 10 May 2013, published in Government Gazette No. 36432 is:

- To determine a strategic vision and objectives for achieving effective integrated management of estuaries;
- To set standards and guidelines for estuary management;
- To establish procedures or provide guidance regarding how estuaries must be managed and how the management responsibilities are to be exercised by different organs of state and other parties;
- To establish minimum requirements for estuarine management plans;
- To identify who must prepare estuarine management plan and the process to be followed in doing so;
   and
- To specify a review process for estuarine management plans to ensure compliance to the ICM Act.

Section 34 deals with Estuarine Management Plans; the compilation of a management plan, and monitoring and reporting on progress thereof is mentioned. The procedure cycle for the development of Estuarine Management Plan consist of the following phases; Scoping phase and then Objective Setting Phase and lastly the Implementation phase and then this cycle is repeated every five years.

The Berg River Estuarine Management Plan (Draft 2017) was developed by Province and to be presented to and approved by Bergrivier Municipal Council in 2019/20. By law relating to the management and use of the 135 | Page

Berg River Estuary is in draft, but in the final process to be approved by Bergrivier Municipal Council and with a proposed date of implementation being the 1<sup>st</sup> of July 2019.

#### 4.4.4 AIR QUALITY

The Municipal Council adopted an Air Quality Management Plan (AQM) in May 2012. The plan was developed by the West Coast District Municipality for adoption or adoption with amendments by the local municipalities. EnvirWorks has been appointed by West Coast District Municipality (WCDM) to review and update the WCDM's Air Quality Management Plan for the Local Municipalities within 2019.

An Air Pollution Control By – law has also been approved by Council in November 2013. The West Coast District Municipality has funded and installed an ambient air quality monitoring station located at Velddrif within the Bergrivier Municipality. Data collection takes place daily for the Hydrogen Sulphide (H2S) levels monitored for the region by Argos Scientific. Levels of this pollutant is captured in the monthly reports submitted to the West Coast District Municipality and distributed from there to the Bergrivier municipality.

Bergrivier Municipality take part in the following two forums/ working groups:

West Coast Air Quality Working Group (WCAQWG). This working group is chaired by the WCDM Air Quality Officer and is attended by representatives of all listed activities within the area of jurisdiction of the West Coast District Municipality;

**Joint Municipal Air Quality Working Group (JMAQWG)**. To improve communication and cooperation between District and Local Municipal Air Quality Officers a communication platform has been established on 17 February 2015. A memorandum of understanding (MoU) is in place.

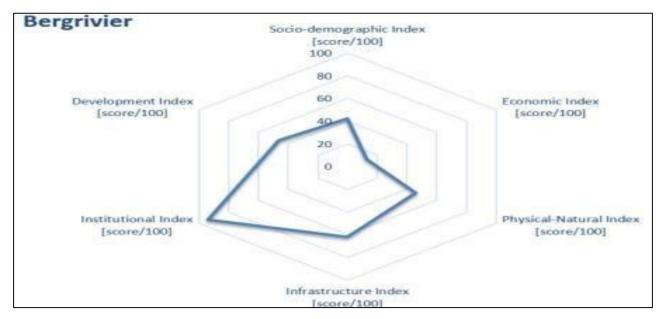
The Air Quality Officer for Bergrivier Municipality was delegated and appointed on 31/07/2019.

Capacity is required for the execution of some of the functions delegated to the Air Quality officer, such as monitoring of all emissions noted within the entire Bergrivier Municipal District area. All non-listed facilities and emitters are the responsibility of the Local Municipality and listed facilities and controlled emitters are the responsibility of West Coast District Municipality (Amawandle Pelagic and PPC de Hoek).

# 4.5 BERGRIVIER IN SUMMARY

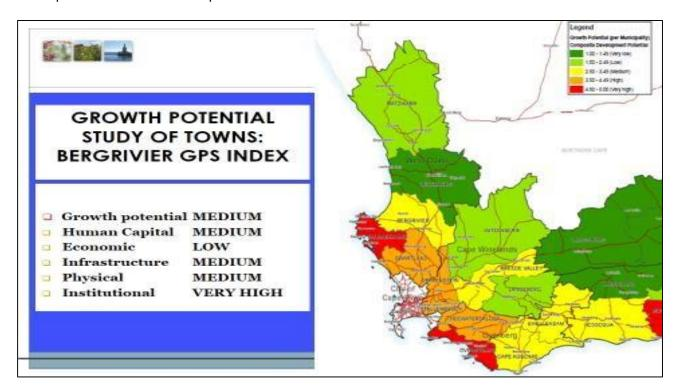
Municipalities in South Africa are being evaluated in terms of its capacity to develop and/or to indicate the potential to develop according to the GPS Index. Bergrivier Municipality is classified as a "medium" municipality given the constraints in terms of the profile of the area as described above. The critical challenges of skills development, economic growth and sustainable service delivery will have to be the main themes for Council to become an area of high development.

The following figure outlines the evaluation of Bergrivier area in terms of the GPS index:



**FIGURE 27: BERGRIVIER GPS INDEX** 

Given the above GPS index for Bergrivier Municipality, the following map is an overview of the GPS Index all municipalities in the Western Cape:



It is thus clear from the situational analysis that Bergrivier Municipality needs to focus on economic Development, human capital and infrastructure to ensure sustainable growth.

# CHAPTER 5: THE PROCESS OF PUBLIC PARTICIPATION IN DRAFTING THE FOURTH GENERATION IDP



Our beautiful valley Photographer unknown

# 5.1 IDP REVIEW PROCESS

# 5.1.1 PUBLIC PARTICIPATION MECHANISMS AND PROCEDURES

The public participation strategy of Bergrivier Municipality is based on the definition of a Municipality as contained in Section 2 of the Municipal Systems Act that states that a municipality consists of:

- The political structures of the municipality (Council);
- The administration of the municipality; and
- The community within the municipal area.

A municipality functions in its geographic area in accordance with the political, statutory and other relationships between its political structures, political office bearers, administration and its community. This relationship can be depicted as follows:

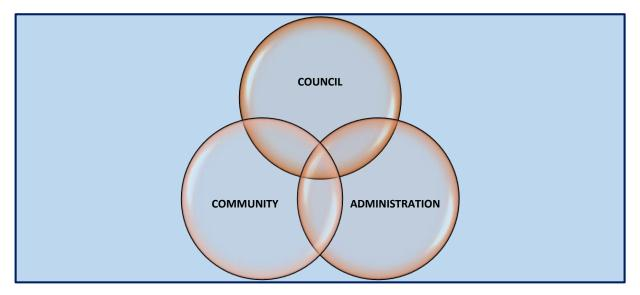


FIGURE 28: COMPOSITION OF A MUNICIPALITY

The mechanisms for public participation comprise of:

- Sector engagements
- Ward Committees
- Public meetings
- IDP Representative Forums

# 5.1.2 TIME SCHEDULE OF KEY DEADLINES (PROCESS PLAN)

The community participation process to develop the Fourth Generation IDP took place in accordance with a Time Schedule of Key Deadlines (Process Plan) that was approved by the Municipal Council on 23 August 2016 in terms of Sections 21(1) (b) and 53(1) (b) of the MFMA read together with Sections 28 and 34 of the Municipal Systems Act. The IDP and budget processes are two distinct, but integrally linked processes which must be co-ordinated to ensure that they consistently align to one another. See Annexure 1.

The Time Schedule of Key Deadlines (Process Plan) makes provision for public participation mechanisms and procedures to allow the public to provide input into the IDP as outlined above. The following figure outlines the schedule of meetings to be held every financial year of the 4<sup>th</sup> Generation IDP and provides an overview of the rhythm of the IDP:

**Planning** August September **Public Participation (Inputs)** Management Planning **October November** Mayoral Committee / Council Planning Budget Process / IDP Development December -March **Draft IDP Review and Budget Approvals April** Public participation (Report back) May Final approval Of IDP Review and Budget June Performance System Development (SDBIP)

FIGURE 29: SCHEDULE OF KEY DEADLINES: SUMMARY

#### 5.1.3 MECHANISMS FOR PUBLIC PARTICIPATION

The objective of the public participation process is to solicit inputs for the 4<sup>th</sup> Generation IDP and the following annual reviews and the Municipality established the following mechanisms to facilitate public participation:

#### INDIVIDUAL SECTOR ENGAGEMENTS

In a bid to enhance the quality of public participation outcomes, Bergrivier is divided into 14 sectors and conduct engagement with individual sectors and its registered stakeholders on a continuous basis. Formal sector engagements take the form of on-going two way dialogues between and amongst sector representatives and the Municipality. It proofs to be very effective as the sectors focus on issues and means of resolving issues jointly. These sectors also enable the Municipality to solicit more detailed inputs than is

possible in public meetings. The following diagram illustrates the sectorial division of the Bergrivier Community.

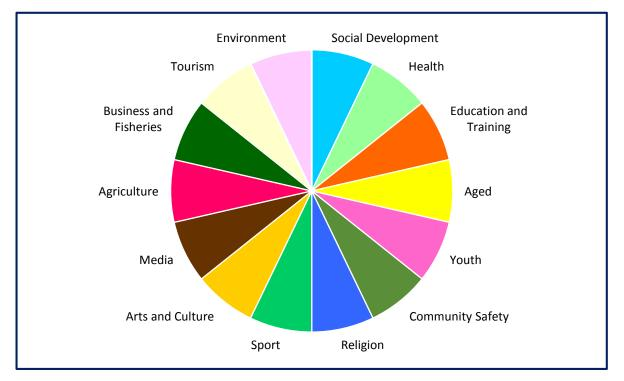


FIGURE 30: SECTORS WITHIN BERGRIVIER MUNICIPALITY

#### WARD COMMITTEE MEETINGS

Ward committees are the most important mechanism for public participation. The new term of office of the ward committees commenced in October 2016 after elections were held. Ward committees consist of not more than 10 members and are either elected as per sectors (as identified in the ward committee policy) or per geographical area or a combination of both. Due to the unique nature of wards, different compositions of ward committees may apply.

In terms of the approved Time Schedule of Key Deadlines, two series of Ward Committee Meetings are specifically convened as part of the IDP/budget process. The first series of meetings are was held in September/ October 2016 of each year and is aimed at soliciting input from communities on their needs and to prioritise the needs by the various sectors represented on the Ward Committees. The second series of Ward Committee Meetings is are to be held in April 2017 of each financial year and is aimed at providing Ward Committees with the opportunity to comment on the Draft IDP Revision and Budget. The remainder of ward committee meetings are held to monitor progress and to implement their own projects as per identified priorities.

However, as the Spatial Development Framework (SDF) was reviewed in the financial year, it was decided to co-incide the ward committee meetings with the public participation processes required to review the SDF.

According to the Time Schedule of Key Deadlines, the following ward committee meetings were and/or are to be held in the past and current financial year in preparation for the new Fourth Generation IDP:

TABLE 62: WARD COMMITTEE MEETINGS 2016/17

WARD	DATE	TOWN
1	6 October 2016	Porterville
1	17 October 2016	Porterville
1	23 January 2017	Porterville
1	3 April 2017	Porterville
2	6 October 2016	Porterville
2	18 October 2016	Porterville
2	23 January 2017	Porterville
2	3 April 2017	Porterville
3	10 October 2016	Piketberg
3	19 October 2016	Piketberg
3	24 January 2017	Piketberg
3	4 April 2017	Piketberg
4	10 October 2016	Piketberg
4	20 October 2016	Piketberg
4	24 January 2017	Piketberg
4	4 April 2017	Piketberg
5	11 October 2016	Eendekuil
5	24 October 2016	Eendekuil
5	25 January 2017	Eendekuil
5	5 April 2017	Eendekuil
6	12 October 2016	Noordhoek
6	25 October 2016	Noordhoek
6	26 January 2017	Noordhoek

WARD	DATE	TOWN
6	6 April 2017	Noordhoek
7	13 October 2016	Velddrif
7	26 October 2016	Velddrif
7	26 January 2017	Velddrif
7	6 April 2017	Velddrif

TABLE 63: WARD COMMITTEE MEETINGS 2018/19

WARD	DATE	TOWN
All ward committees (Combined)	15 August 2018	Piketberg
6	19 November 2018	Dwarskersbos
7	19 November 2018	Velddrif
5	20 November 2018	Eendekuil
3	21 November 2018	Piketberg
4	21 November 2018	Piketberg
1	22 November 2018	Porterville
2	22 November 2018	Porterville
6	18 February 2019	Aurora
7	18 February 2019	Velddrif
5	19 February 2019	Redelinghuys
3	20 February 2019	Piketberg
4	20 February 2019	Piketberg
1	21 February 2019	Porterville
2	21 February 2019	Porterville
All ward commitees (Combind)	06 April 2019	Piketberg
6	10 June 2019	Venue to be confirmed
7	10 June 2019	Venue to be confirmed
5	11 June 2019	Venue to be confirmed

WARD	DATE	TOWN
3	12 June 2019	Venue to be confirmed
4	12 June 2019	Venue to be confirmed
1	13 June 2019	Venue to be confirmed
2	13 June 2019	Venue to be confirmed

# TOWN BASED PUBLIC MEETINGS

Town based public meetings are convened as part of the IDP/budget process. The first series of public meetings are normally held in September/October of each year and comprise of 8 public meetings which are being convened in each and every town in Bergrivier municipal area. During the first series of meetings, input from the community on needs and the prioritisation thereof is solicited and aligned with the needs identified by the ward committees. The major aim of these meetings are therefore:

- \* Providing feedback to the Community on progress made with the addressing of previously identified needs;
- \* Explaining the IDP Revision / Budget process;
- \* Presenting and confirming the ward needs review and re-prioritisation done by the Ward Committees;
- \* Providing an opportunity for additional input; and
- Prioritising the needs of the community.

The second series of meetings are held in April of the next calendar year (but still within the same financial year) and provide an opportunity to the community to comment on the Draft IDP and budget. The following table indicates the public meeting schedule where inputs were/are solicited for the Fourth Generation IDP:

**TABLE 64: TOWN BASED PUBLIC MEETINGS SCHEDULE** 

DATE	WARD	TOWN
17 October 2016	1	Porterville
18 October 2016	2	Porterville
10 April 2017	1 & 2	Porterville
19 October 2016	3	Piketberg
19 October 2016	3 & 4	Wittewater & Goedverwacht
11 April 2017	3	Piketberg
11 April 2017	3 & 4	Wittewater & Goedverwacht

DATE	WARD	TOWN
20 October 2016	4	Piketberg
11 April 2017	4	Piketberg
24 October 2016	5	Eendekuil
24 October 2016	5	Redelinghuys
12 April 2017	5	Eendekuil
12 April 2017	5	Redelinghuys
25 October 2016	6	Dwarskersbos
25 October 2016	6	Aurora
25 October 2016	6	Noordhoek
13 April 2017	6	Dwarskersbos
13 April 2017	6	Aurora
13 April 2017	6	Noordhoek
26 October 2016	7	Velddrif
13 April 2017	7	Velddrif

TABLE 65: TOWN BASED PUBLIC MEETINGS SCHEDULE 2018/19

DATE	WARD	TOWN
03 September 2018	6	Dwarskerbos
03 September 2018	7	Velddrif
04 September 2018	3	Goedverwacht/Wittewater
04 September 2018	6	Aurora
05 September 2018	5	Eendekuil
05 September 2018	5	Redelinghuys
06 September 2018	3 & 4	Piketberg
10 September 2018	1 & 2	Porterville
08 April 2019	6	Dwarskerbos
08 April 2019	7	Velddrif

DATE	WARD	TOWN
09 April 2019	6	Aurora
09 April 2019	5	Redelinghuys
10 April 2019	5	Eendekuil
10 April 2019	3	Goedverwacht/ Wittewater
11 April 2019	3	Piketberg
11 April 2019	4	Piketberg
15 April 2019	1	Porterville
15 April 2019	2	Porterville

Notice of public meetings are placed on the Municipal Website and on all Municipal Notice Boards. Meetings are also advertised in the press. Supplementary notifications are also being done which may differ from ward to ward such as SMS's, flyers in post boxes, flyers delivered to houses and flyers handed out to people when they pay their municipal account. People who are unable to read and write are encouraged to visit the municipal offices for the necessary assistance.

# IDP REPRESENTATIVE FORUM

The IDP Representative Forum is a meeting of the leaders of the various sectors and is convened by the Mayor and Municipal Manager. On 28 August 2012, the Municipal Council approved the establishment of an IDP Representative Forum in terms of Section 15 of the Local Government: Municipal Planning and Performance Management Regulations of 2001.

IDP Representative Forum meetings are held bi-annually and takes place in Piketberg and Velddrif. The municipal area is divided into 2 geographical areas and sector leaders are requested to attend one of these meetings. Representatives from the District Municipality, Provincial Government Departments, Ward Committees, NGO's and Sector Representatives within the Community normally attend. These meetings are also held in September/October and April of the same financial year. To ensure alignment with the Joint Planning Initiatives of the Western Cape Provincial Government and with the various sector activities, a thematic approach is being used during these meetings.

The following is a table of the scheduled meetings for the IDP Forum in the 2016/17 financial year:

# TABLE 66: IDP FORUM MEETINGS 2016/17

TOWN WHERE MEETING IS HELD	DATE
Piketberg	27 October 2016
Velddrif	28 October 2016
Piketberg	18 April 2017
Velddrif	19 April 2017

# **TABLE 67: IDP FORUM MEETINGS 2018/19**


TOWN WHERE MEETING IS HELD	DATE
Piketberg	04 October 2018
Velddrif	05 October 2018
Piketberg (Combind)	10 May 2019

# TABLE 67: IDP FORUM MEETINGS 2019/20

TOWN WHERE MEETING IS HELD	DATE

Bergrivier Municipality has mainstreamed public participation to the extent that it is part of the performance agreement of the Municipal Manager and included as a Key Performance Indicator in the TL SDBIP. The innovate partnership with the community also enhances good relationships and prevent potential protest actions or other means of expressing dissatisfaction as experienced elsewhere in the country.

# CHAPTER 6: COMMUNITY NEEDS IDENTIFIED THROUGH PUBLIC PARTICIPATION PROCESS



Winterhoek Mountains in winter time

Photographer unknown: Photo provided

#### 6.1 INTRODUCTION

As stated in Chapter 5, a thorough process has been followed over the last financial years to identify the needs as expressed by the communities in Bergrivier. This is predominantly done through regular ward committee meetings, with specific reference to the ward committee meetings in September of each financial year. The public participation process is further enhanced through public meetings in each town on a bi-annual basis following the ward committee meetings as to ensure that members of the public have equal and open access to providing inputs. The bi-annual IDP Forums also provide a platform for inputs. The first section of this chapter outlines the needs identified through public participation processed.

Another important process of consultation is contained in the strategic planning session of Council on an annual basis. The Council of Bergrivier conducts on an annual basis a strategic session as to ensure that political direction and mandate is given to the administration in the implementation of the IDP. The second section of this chapter outlines the strategic session of Council as held in November 2016 and the following financial years.

#### 6.1.1 DEVELOPMENTAL NEEDS IDENTIFIED THROUGH PUBLIC PARTICIPATION

Experience with public participation processes is that needs identified often are repeated on an annual basis as not all needs can be addressed due to budgetary constraints. To overcome a repetitive process, needs identified in the past have been listed from previous IDP's and Annual Reports. These needs have been divided into needs already addressed and needs still to be addressed. During the public participation process, participants are requested not to repeat these needs as the unaddressed needs will again be in the newly formulated IDP. Focus could therefore be predominantly on needs not identified in the past and/or new needs coming to the forefront due to changing circumstances.

Parallel to this process, newly elected ward committees have been requested to identify themes and/or projects for their term of office aligned to the needs of the communities. This led to certain themes/projects being mainstreamed for which funding may either be available or needs to be sourced.

The purpose of this chapter is to give a brief overview of the needs addressed, needs identified but not addressed yet and new needs identified. It needs to be emphasized that these needs will be repeated in more detail in the 7 respective ward plans.

The following table outlines the developmental needs (categorized as per directorate) identified and addressed during the previous generations of IDP's:

TABLE 68: COMMUNITY DEVELOPMENTAL NEEDS IDENTIFIED AND ADDRESSED OVER THE LAST 5 YEARS.

WARD 1	WARD 2	WARD 3	WARD 4	WARD 5	WARD 6	WARD 7		
	FINANCIAL SERVICES							
Households receive indigent grants (Can't be quantified per ward)	Households receive indigent grants (Can't be quantified per ward)	Households receive indigent grants (Can't be quantified per ward)	Households receive indigent grants (Can't be quantified per ward)	Households receive indigent grants (Can't be quantified per ward)	Households receive indigent grants (Can't be quantified per ward)	Households receive indigent grants (Can't be quantified per ward)		
Payment rate for services 100,82 %	Payment rate for services 69,26 %	Payment rate for services 100.4 % & 97.84 %	Payment rate-Scheme 86,12 % - ASLA houses 70,74 % & Riemvasmaak 53,54 %	Eendekuil Payment rate: Klippiesdorp-61.52 %, Industrial area-108.04 %, Mun.area-40.21 %, RDP houses-53.66 %  Redelinghuys Payment rate: Mun.area-100.45 %, RDP area-69.11 %	Payment rate Noordhoek 95,09 %, Aurora 95,64 % and Dwarskersbos 100,84 %	Payment rate: Port Owen - 109.51 %, Laaiplek - 85.96 %, Velddrif (Port)- 100.81 %, Velddrif- 101.89 %		
WARD 1	WARD 2	WARD 3	WARD 4	WARD 5	WARD 6	WARD 7		
	CORPORATE SERVICES							

WARD 1	WARD 2	WARD 3	WARD 4	WARD 5	WARD 6	WARD 7
Sport facilities in Porterville (Rugby, soccer athletics, netball, bowling, golf and swimming)	Electronic system in libraries -"book detection"	Burglar bars & Safety- gates in libraries	Driver's license test site R 1 million	Bergrivier "estuary"	Indigenous sport program in Aurora	Conservation of Bergrivier Estuary
Better signage and marking of roads	Develop Precinct Plan CBD & Monte Bertha	BTO programmes	Sport development and upgrading of cricket fields R 2,3 million	Animal clinic visits 3 years	Animal clinic visits 4 - Velddrif and 3 Aurora	Community safety plan
Develop Precinct plan CBD & Monte Bertha	Law enforcement - Patrolling, road blocks, preschool education, contract DBV	Driver's license test site R 1 000 000	Uniform zoning scheme	Library programmes	Electronic system in libraries, shelves, computers, air conditioning	Bergrivier Winter carnival
Electronic system in libraries - "book detection"	Uniform zoning scheme	Planning of showgrounds	3 x Animal clinic visits per year	Uniform zoning scheme	Library programme	BTO-Program
Animal clinic 3 visits/ annum	Burglar bars libraries	Uniform zoning scheme	BTO programmes	Law enforcement	Develop "Precinct plan"	"Precinct Plan"
POP Centre	Animal clinic 3 visits/ annum	Upgrading of road signs and mark of roads	Burglar bars and safety gates in libraries	BTO-Marketing Piket-bo- berg	Law enforcement - Patrolling, road blocks, preschool education, contract	Uniform zoning scheme

WARD 1	WARD 2	WARD 3	WARD 4	WARD 5	WARD 6	WARD 7		
Burglar bars for libraries	BTO Product development & annual program	Law enforcement - Patrolling, road blocks, preschool education, contract DBV	Library- programmes		Uniform zoning scheme	Animal clinic (Velddrif)		
Modular library - Berghof	Better signage and marking of roads	3 Animal clinic visits per year	Law enforcement - Patrolling, road blocks, preschool education, contract DBV			Law enforcement		
BTO – Development of products- annual program	Programmes in library	Sport development and upgrading of cricket fields: R 2.3m				Cricket pitch: replace carpet		
Law enforcement - Patrolling, road blocks, education, contract DBV  Uniform zoning scheme	Sport facilities - rugby, soccer, athletics, tennis, netball, bowling, golf & swim	Libraries regular programmes				Velddrif library electronic system, new shelves, computers, air conditioners  Programmes in library		
Programmes in library	Programmes in library S.A. Fisheries museum  TECHNICAL SERVICES							
WARD 1	WARD 2	WARD 3	WARD 4	WARD 5	WARD 6	WARD 7		

WARD 1	WARD 2	WARD 3	WARD 4	WARD 5	WARD 6	WARD 7
Park street between West and Porter street	Infrastructure plans	Composting	Conversation with PPC about sustainable energy	Sewerage Redelinghuys R 10.9 m	Storm water- plan for Velddrif	Sewerage R 30 million
Upgrade water infra- structure R 15,10 mil	Paving DJ Pearcelaan	Curbs in Sarel Cilliers Street	Recycling of waste	Sewerage Eendekuil R 4.4 m	"Potholes" in especially Church street	Indigent received
Infrastructure plans	Paving of community hall	Speed calming	Composting	Floodlights Redelinghuys	Weigh bridge in Velddrif	Rehabilitation of "land fill sites"
Infrastructure plans	Replace fence of commonage	Water project in Wittewater	Weigh bridge R 500 000	Construction of streets	"Landfill site" in Velddrif rehabilitated	Weigh bridge
Upgrading of sewerage works R 30 m	Housing - 116 units (R 60,2 mil)	Recycling of waste	Construction of storm- water channels at low cost houses	Bridge in Eendekuil	"Recycling"	Recycling of waste
Replace fencing of commonage	Upgrade entrance of graveyard parking	Storm water master- plans	Construction of roads: RDP houses R 300 000	Upgrading of electricity network	Housing 107 in Noordhoek	Laaiplek harbor maintenance program
Recycling of waste	Stabilize wintervoor	Replace conventional meters with "pre-paid" R 1.75m	Pavements R 200 000	Replace conventional electricity meters with pre-paid	Electricity network renewals	Highway-interaction R 480 000
Electricity network R 650 000	Recycling of waste	Upgrading storm water R 200 000	Construction of streets R 2 million	Construction Katrivier- pipeline R 1.13 m (Eendekuil)	Pavements	Pavements R 200 000
Upgrading of entrance parking cemetery	Safety report of dam	Conversation with PPC about sustainable energy	RDP Houses R 720 000	Storm water plans	Water - boreholes in Aurora (R 320 000)	Construction of streets R 2m

WARD 1	WARD 2	WARD 3	WARD 4	WARD 5	WARD 6	WARD 7
	Upgrading sewage works R 30 million	Graveyard: investigation-R 35 000, Extension-R 300 000, Fencing-R 100 000, Maintenance-R 10m	Reseal roads R 7,6 million	Roads resealed/ paving	Roads reseal and new roads	Roads resealed R 7.6m
Safety report of dam	Bulk electricity for housing project	Pavements R 200 000	Sewerage works R 850 000		Replace conventional meters with "pre-paid"	Housing: Laaiplek-R 7.3m, Laaiplek-34 hostels, Velddrif-107
Replace electricity meters with prepaid R 1,75 M	Electricity network R 650 000	Construction of new roads R2 m	Upgrading of Electricity Network R 350 000		Sewerage Aurora (R 2,9 mil) and Velddrif (R 69 m	Sanitation Velddrif & Dwarskersbos R 69m
Access road to gravel - cemetery	Build of Long street	Weigh bridge R 500 000	Replace conventional meter with "pre-paid" R 1 million			Replace conventional meters with "pre-paid" R 1.75m
Development of recreational facilitiesat the dam	Upgrade water infrastructure R 15,10 mil	Reseal of roads R 7.6m	Storm water master plans			Upgrading of electricity network R 350 000
	Replace conventional meters with - pre-paid meters	Sewage works	Construction of new Reservoir			New reservoir R 8.4m
	Recycling of waste	Sewage works R 20 850 000	Upgrading of storm water R 200 000			Bulk electricity for housing R 5.1m

WARD 1	WARD 2	WARD 3	WARD 4	WARD 5	WARD 6	WARD 7
		Electricity network R 350 000	Water infrastructure upgrade R 6,5 million			
		OFFIC	CE OF THE MUNICIPAL MA	ANAGER		
WARD 1	WARD 2	WARD 3	WARD 4	WARD 5	WARD 6	WARD 7
Climate change plan	Climate change plan	Climate change plan	Training for SMME'S	Light festival Redeling- huys	Golden Games	Climate change plan
		Golden games	Plan for climate change	Thusong program	Climate change plan	Thusong
		FLOW program	Golden Games	Climate change plan	Thusong program	Golden games
			FLOW programme	E-Centre Eendekuil	Premises and funding needed for informal traders	
				Women's day in Piket- bo-berg	E-Centre in Noordhoek	
				Golden games		

# TABLE 69: COMMUNITY DEVELOPMENTAL NEEDS IDENTIFIED, BUT NOT YET ADDRESSED

WARD 1	WARD 2	WARD 3	WARD 4	WARD 5	WARD 6	WARD 7			
	FINANCIAL SERVICES								
			CORPORATE SERVICES						
WARD 1	WARD 2	WARD 3	WARD 4	WARD 5	WARD 6	WARD 7			
Fire equipment	Review planning of show grounds	Museum R 100 000	Museum R 100 000	Incorporate Redeling- huys in sport structure	Energy saving mecha- nisms in Dwarskersbos caravan park	Regulate traffic in night and weekends			
Review planning of show grounds	Speed calming	Disaster management plan	Disaster management plan	Speed calming at entrance of town – Eendekuil	BTO programme	"Signage" to prevent overnight parking			
Upgrading of Libraries	Safety of children at new RDP houses	Increased Law enforcement	Increased Law enforcement	Public toilettes in Rede- linghuys (Identify land)	Improve law enforcement	Improve law enforcement			
Upgrade tennis courts (Porterville)	Develop recreational facilities at dam	Animal pound	Animal pound	Replace stop signage Redelinghuys	Disaster management	Animal pound			
	Control over sport facilities	Upgrading of tourism facilities	Upgrading of tourism facilities		Upgrade ablution in Dwarskersbos resort	Re use of Taxi-rank: Laaiplek			
	Fire equipment	Community centre POP/Thusong	Centrum for Arts and culture theater		Control of traffic in Dwarskersbos	Disaster management plan			

WARD 1	WARD 2	WARD 3	WARD 4	WARD 5	WARD 6	WARD 7			
	Rebuild and tar of Dasklip pass	Control of sports field in Wittewater	Playground for children		"Signage" on beaches				
	Upgrading of libraries	Traffic calming measurements	Community Centrum (Pop/Thusong)		Regulations on fire- works in Dwarskersbos				
	POP- centre		Control of sport field in Wittewater		Speed calming in Falken street				
	Pavements where elderly live (street at swimming pool)		Traffic calming measurements		Public toilets (Identifying of land)				
			Review planning of show grounds		Replace stop signs in Aurora				
	TECHNICAL SERVICES								
WARD 1	WARD 2	WARD 3	WARD 4	WARD 5	WARD 6	WARD 7			
Build of Theron street (Waterkant street)	Storm water in Voortrekker street	Upgrade storm water R 1m	Upgrade Storm water R 1 million		Aurora speed calming	Recycling awareness projects			
Irrigation of parks	Street lights Lang street	Street names	Street names	Cleaning of cemetery and illegal dumping of waste (Redelinghuys)	Irrigation of parks	Maintenance of roads			

WARD 1	WARD 2	WARD 3	WARD 4	WARD 5	WARD 6	WARD 7
Enlarge oxidation dams	Upgrade community hall	Upgrading of secondary roads	Upgrading of secondary roads	Control over "land fill site" Redelinghuys	Storm water in Noordhoek and Aurora	Replace grass at Port Owen entrance with paving.
Pump line - sewerage	Enlarge oxidation dams	Maintenance of parks	Maintenance of parks	Maintenance of roads (Aandblom, Kotze, Keerom) Redelinghuys	Aurora – map at entrance of town	Tar circle in Allana-laan Port Owen
Storm water Voortrekker street	Greener Porterville	Playground for children	Irrigation of parks	Public toilettes in Redelinghuys	Street lights Primrose Street	Sanitation: Laaiplek-East street
Greener Porterville	Pump line - sewerage	Irrigation of parks	Construction of storm water channels	Ground water investigation Eendekuil	Upgrade old cemetery in Noordhoek	Irrigation of parks
	Irrigation of parks	Construction of storm water channels	Quality of drinking water	Upgrade Reservoir- larger store- capacity Eendekuil	Swimming pool in Noordhoek	Storm water master plan
		Quality of drinking water	Improve appearance of the towns	Cover at community hall Eendekuil	Play park in Noordhoek inadequate	
		Improve appearance of towns	"Section 9" towns need funding		Beautification of Aurora	
		" Section 9" towns need funding	Extension and paving of Kappertjie- street		Street lights in Trewal street	

WARD 1	WARD 2	WARD 3	WARD 4	WARD 5	WARD 6	WARD 7
			Upgrading of storm- water- system (ASLA houses)	Pavements Eendekuil	Awareness of recycling of waste	
			GAP housing	Bus route at low costing houses	Reseal roads in Noordhoek	
				Toilet facilities at the cemetery Eendekuil	Public toilets	
					Noordhoek community hall- equipment and new chairs	
					Cleaning of cemetery in Aurora	
					Control over "dumpsite" in Aurora	
					Fees for dumping too high	
WARD 1	WARD 2	WARD 3	WARD 4	WARD 5	WARD 6	WARD 7

OFFICE OF THE MUNICIPAL MANAGER

WARD 1	WARD 2	WARD 3	WARD 4	WARD 5	WARD 6	WARD 7
MOU WCBDC (small businesses)	MOU with WCBDC	Climate change	Climate change	Transport to larger towns	Survey of SMME's	Transport system Dwarskersbos & Veld drif/ Laaiplek
Local Drug Action Committee	"Local Drug Action Committee"	Plan for agriculture	Plan for agriculture	Youth survey	Youth survey	Action plan for climate change
TUK-TUKS	Youth survey	Establishment of Chamber of commerce	Establishment of Chamber of commerce	WCBDC-MOU	Climate change plan	Area for informal trade
Implementation of "Precinct Plan"	Implementation "Precinct Plan"	Centre for Arts & Culture theatre	Technical school	Local Drug Action Committee	MOU with WCBDC	New police station
	Premises for informal traders	Technical school	Mou - WCBDC		Implementation of "precinct plan"	Strengthen walls at entrance at Port Owen
	TUK-TUKS	MOU -WCBDC	Local Drug Action Committee		Land for small farmers	Improve local clinic
		Local Drug Action Committee	Youth survey		"Local Drug Action Committee"	Local Drug Action Committee
		Youth survey	Tuks-Tuks		Tuk- tuks	Youth survey
		Tuk-Tuks				Database of SMME's
						MOU - WCBDC

WARD 1	WARD 2	WARD 3	WARD 4	WARD 5	WARD 6	WARD 7
						Tuk-Tuks
						Implementation of Precinct Plan

## TABLE 70: NEW COMMUNITY DEVELOPMENTAL NEEDS IDENTIFIED

WARD 1	WARD 2	WARD 3	WARD 4	WARD 5	WARD 6	WARD 7				
	FINANCIAL SERVICES									
	Equal (free units) for all elders All pay	Agriculture tax rebate review	Rebate on service fees for educational institutions	Write of debts (Eendekuil)						
	Cheaper municipal services									
CORPORATE SERVICES										
WARD 1	WARD 2	WARD 3	WARD 4	WARD 5	WARD 6	WARD 7				
Website for Porterville Tourism needs upgrading	Burglar bars for community hall	Financial help with transport, esp. Witte- water & Goedverwacht	Sport development program	Netball court needs upgrade, cricket court (Eendekuil)	Noordhoek - Pelican beach resort - expect info	Velddrif – shift pedestrian crossing to OK exit door				
Law enforcement - Visible and vigilant (vehicles not used for correct use)	Elderly facilities	Free Wi-Fi	Upgrading of sport grounds, Loopstreet	Library programmes (Eendekuil)	Noordhoek – land for churches	Velddrif - 4-way stop at Velddrif entrance				
Website (Bergrivier) easier to find documents - progress chart?	Speed calming on R44 close to new houses (60 km sign to be shifted)	Establishment of a Chamber of Commerce	Upgrading of play park and supervisor	Speed calming (Eendekuil	Aurora – stop signs must be replaced	Velddrif – shift pedestrian crossing away from municipal entrance				

WARD 1	WARD 2	WARD 3	WARD 4	WARD 5	WARD 6	WARD 7
Show grounds plans?	Expansion of sport	Advertisements	Day park	Equipment for cricket,		Velddrif – markings on
(Integration committee)	facilities	Piketberger		netball, chess, pool, darts (Redelinghuys		roads to be redone
By-Law on condition of	Free learner's license for	Weekend care facilities	Identification of places	Law enforcement		Velddrif – fix speed
building CBD	matriculants	for parents with young children	without fire hydrants	(Redelinghuys)		measures at Bokkomlaan
Investigate	Indoor sport centre	Local office for Home	Rezoning to business	Upgrading of tennis		Velddrif – ownership of
Franklaan/dam issue		Affairs	sites to be simplified	court, netball court and		Bokkomlaan
(criminal)				"jukskei" court		
				(Redelinghuys)		
Restoration of museum	Land for police station	Skills for households to	Recruitment at	Redelinghuys pavilion at		Implementation of
building		budget	municipality not good as	sport grounds		Bergrivier Management
			local people not being employed			Estuary Forum
Vandalism at cemetery	Land use rights from		Tennis courts in Loop			Safety cameras at 4-way
	residential to business		street to be used for			stop at Carinus bridge
	sites		other sport as well			
Speed calming Basson/	Maintenance of sport		Sport centre			Control over traffic flow
West street	facilities					at Pelican harbour
Speed calming Mark	Municipal control over			)		Re-channel heavy traffic
Street	sport facilities					out of Voortrekker Road
Sport equipment on	Specific turning facility					Upgrading of Pelican
farms	for trucks					resort

WARD 1	WARD 2	WARD 3	WARD 4	WARD 5	WARD 6	WARD 7			
Frank lane - dam-noise (music, load screaming, littering)	Speed calming out DJ Pearce lane corner at Disa street corner where children walk to swimming pool					Public toilets Carinus bridge (Identify land)			
Liquor stores to be closed earlier – too many liquor licenses	Winterhoek street speed calming - motorists drive too fast								
Mobile libraries on farms	Dogs roaming in streets								
Show grounds - neatness of people living there	Recreational facilities (Braai facilities in Boom street)								
Traffic – no control over vehicles without lights	Facilities for toddlers at swimming pool (splash pools)								
Dam – no access to be allowed after payment on Fridays									
	TECHNICAL SERVICES								
WARD 1	WARD 2	WARD 3	WARD 4	WARD 5	WARD 6	WARD 7			

WARD 1	WARD 2	WARD 3	WARD 4	WARD 5	WARD 6	WARD 7
Wood bridge Rose and Basson street	Paving of all unpaved streets -Smit street	Information boards – entrance of town	Big steel refuse containers		Aurora – Lightning in Hoof street to RDP house	Velddrif – speed calming at municipal crossing
Complete edging on road between Basson en Park street	Storm water Disa street versus Voortrekkerstreet	Community Hall: Wittewater & Goedverwacht	Solar "geysers"	Taxi rank facilities and toilet (Eendekuil)	Aurora – monitoring and control at landfill	Velddrif – street lights Kerk lane 7
Lighting Lang street security house, wine cellar, grave yard	Refuse not being removed timeously		Tar roads and storm water at low cost housing	Sewerage system (Eendekuil)	Aurora - housing (Waiting lists?)	Potholes in Velddrif
Speed bumps Park street – traffic control	Service on commonage (landing strip	Water: Goedverwacht	Awareness campaign on water and electricity savings	Toilets in Noord- street: gate "vaalblok" (Eendekuil)	Aurora – Storm water channels unfinished	
Electricity needed at farmworkers houses	Speed bump at stop Long street community hall	Entrance of town	Subsurface drains Gousblom- & Daffodil- street next to grave-yard	Roads not finished yet (Eendekuil)	Aurora – old land fill sites need urgent attention	Port Owen – curbs at Elizabeth East Street & General speed calming
Production of compost (EPWP)	Extension of community hall	Gap Housing N7	Tar of road in Riemvas- maak with tarred pavements	Fencing of storm water channel (Eendekuil)		Upgrading of Port Owen sewerage system
Tar of road in Park street (slot)	Transfer of title deeds	Confirm knowledge of roads when fixing pot holes	Solar systems for all RDP houses	Sewerage system to be fixed (Eendekuil)	Aurora – Cement water channels in Hoof street & change to speed calming	Laaiplek – play park

WARD 1	WARD 2	WARD 3	WARD 4	WARD 5	WARD 6	WARD 7
Water taps for public use	Moving of outside toilet	Thoroughfare of grave yard	Tar of pavements from High school to Petunia street	Church grounds (Eendekuil)	Water security (awareness of savings)	Pavements Laaiplek
Facilities for babies at existing public toilets	Job creation in form of recycling	Upgrading of both municipal swimming pools	Pavement of pede- strians behind Steynville High School	Bus stop (Redelinghuys)	Transfers of homes in Hoog street	Laaiplek – reseal of Benguela street
Dead trees to be replaced ((Basson street)	New cemetery	Ablution facilities around town	Built-in toilets between Calendula- & Petunia- Streets	Corner light Chrismathys lane(Redelinghuys)	Noordhoek – Upgrading of parking area at Noordhoek school	Laaiplek - "solar geysers"
	New R44 bridge fencing behind neighbourhood	Overnight facilities for heavy vehicles with ablution facilities and security	Identify areas for Recycling bins	Refuse bins at homes (Redelinghuys)	Noordhoek – play park in "Oublok"	Public toilets Carinus bridge
	Services sites	Additional water reservoir	Purchase of new machines, tractor etc	Beautification of entrance - Redelinghuys	Cleaning of Noordhoek immediately	Laaiplek – upgrading of public toilets and improved law enforcement at toilets in harbour
	Security needed at cemetery (vandalism)	Agriculture housing	Tarring of roads and other smaller streets	Tarring of roads in Aandblom, Engelbrecht and Smit streets	Noordhoek – flood lights in vlei area	
	Railing for narrow bridge Park street	Secondary roads	Pedestrian road with street lights from show grounds to town	Pavements in Oelofberg street and Aandblom street (Redelinghuys)	Noordhoek – benches and "walkways" at "Die mond"	Laaiplek –upgrading of sanitation Oos-street, Meyer, Protea, Ou veld

WARD 1	WARD 2	WARD 3	WARD 4	WARD 5	WARD 6	WARD 7
	Better/stronger lighting (Jakkalskloof road)	Advice services for utilisation of drinking water and rain water	Storm water	Upgrade drains at HOP houses(Redelinghuys)	Noordhoek - Solar geysers	
	Correction of street names (spelling mistakes)		More bins in street	Disabled access for disabled people (Eendekuil)	Rehabilitation of "rioolkanaal_ Watsonia/ Nerina street	
	Paving of sidewalks (ward 2 not selective)		Bus stop shelter	Community hall needs curtains (Eendekuil)	Noordhoek – street lights in Roos street	
	Need of GAP Housing		Trees on pavements	Kitchen cutlery and crockery (Eendekuil)	Noordhoek - "Vibra- crete" wall in Albatros lane to stop sand	
	Standardise bus shelters (bricks)		Extend Calendula- street	Swimming pool	Noordhoek - GAP housing	
	Sweeping of roads and beautification		Tar of roads in new extension	Rental of community hall too expensive - Redelinghuys	Noordhoek – fixing of "potholes"	
	Upgrading and main- tenance of Anna Swarts play park (toilets)		Lightning of streets. Roos- and Angelier- street	Swimmimg pool and fencing (Redelinghuys)	Noordhoek – widen Watsonia str on 90*turn and Albatros str	
	Paving in Disa street		Pavements	Fencing of sport ground (Redelinghuys)	Noordhoek – entrance road on NW-side	

WARD 1	WARD 2	WARD 3	WARD 4	WARD 5	WARD 6	WARD 7
	N.Otto community hall tar of pavements		Upgrading of Trajekte- camp	Upgrading of playground (Redelinghuys)	Noordhoek – pavements	
	Eike street – when it rains, water runs into yard		Back yard dwellers must be regulated	Speed bumps in Oelofberg- Chrismathys Iaan, Aandblom and Sonskyn str (Redelinghuys)	Noordhoek – 1 seater for events	
	Swart street needs more lightning		Swimming pool times, tariffs and conditions		Beautification on entrances into Noordhoek	
	22 Eike street in need of a drain cover		Calendula street speed calming		Noordhoek – upgrade of road to school	
	Disa street 62 has 4 drains on one property and is a health risk		Recreational facilities for families		"mesh fencing" around Noordhoek graveyard	
	Build of Long street stage 2		Vandalism at graveyards		A Green park in Noordhoek	
	Upgrading of pedestrian bridge over "wintervore"				Dwarskersbos – welcoming signs on both sides	

WARD 1	WARD 2	WARD 3	WARD 4	WARD 5	WARD 6	WARD 7
	Storm water investigate in ward 2				Dwarskersbos – maintenance of "boardwalks"	
	Upgrading of vleiland next to Smit street for play parks and lawns				Dwarskersbos home owners frustrated with long period of approval of building plans	
	Street lightning at Longstreet next to school				Dwarskersbos irrigation of sport grounds – water that runs away	
	Upgrading of tarred roads in ward 2 repair					
	Water around houses when it rains in Hendrik single 28					
	Sewerage problems					
	Cleaning of drains causes odours					
	Removal of refuse bags is slow - municipal workers take own time					

WARD 1	WARD 2	WARD 3	WARD 4	WARD 5	WARD 6	WARD 7
	Greener Porterville					
	Graveyard almost full					
	Parking for Pella park					
	Channel in Boom street stinks					
WARD 1	WARD 2	WARD 3	WARD 4	WARD 5	WARD 6	WARD 7
		OFFICE	OF THE MUNICIPAL MA	NAGER		
WARD 1	WARD 2	WARD 3	WARD 4	WARD 5	WARD 6	WARD 7
Economic Development	Youth Café	Financial assistance for transportation esp. Wittewater & Goedverwacht	Computer centrum	Small farmers (Eendekuil)	Noordhoek – job creation	Velddrif – lack of communication system
Communication improvement	Effective and sustainable youth development programs	Free Wi-Fi	Craft market/centre	Drop-outs, crime (Eendekuil)	Agriculture development of small farmers in Noordhoek	Velddrif – taxpayers association
Parking central for heavy vehicles, passenger	Place for trucks overnight in town	Chamber of commerce	Land for small farmers	Job creation (Eendekuil)	Programme for "school drop outs"	"Truck stop"

WARD 1	WARD 2	WARD 3	WARD 4	WARD 5	WARD 6	WARD 7
transport to farms and access roads to farms						
Computer centre	School drop outs	Advertisement Piketberger	Space for informal traders at community hall	More awareness campaigns for youth		Change street names
Youth centrum	Business space in Monte Bertha for local people	Weekend facilities for parents with young children to play and care (weekend crèche)	Land available to SMME'S (Portland- and Starking- street)	Installation of landlines (Redelinghuys)		
Truck stop – town full of trucks at night with no washing facilities	Unemployment Political affiliation transparent	Local office for Home Affairs	Informal centre in Ward 4	Small businesses (Redelinghuys)		
Businesses – more variety of shops	Create jobs in community	Skills in savings by households	Small businesses centre (Beehive) Heide single	Local development (Redelinghuys)		
Cleaning of empty plots. Uncontrolled growth of trees create security problems	More youth activities needed		Land for small farmers	Day-care centre (Redelinghuys)		
	More expansion in Porterville eg businesses		Chamber of commerce	Community hall too expensive (Eendekuil)		
	Burgernessie needs long term place		Youth centre (Pop centre)			

WARD 1	WARD 2	WARD 3	WARD 4	WARD 5	WARD 6	WARD 7
			Skills- centre			
		DE	PARTMENT OF EDUCATI	ON		
WARD 1	WARD 2	WARD 3	WARD 4	WARD 5	WARD 6	WARD 7
High school (government)	High school and hostel	ECD crèche premises	Aftercare centre	Building of crèche and aftercare centre Eendekuil	Noordhoek —amalga- mation of schools — 1 primary and 1 secondary school	Velddrif – adult and youth skills development
	Special school for disabled	Technical school & aftercare centres	Promotion of maths skills		Programme for "school drop outs"	Technical school for non-academic children
		School for skills	Facilities for youth		Xhosa primary school	One new school (See ward 6)
		Sub-economic Gr.R- Class	Primary school opposite the clinic			Skills centrum and ABET
		Use of current struc- tures for afterschool education	ECD forum must be established			
		Technical schools trans- ferring to tertiary level				
		Technical training for building industry				

WARD 1	WARD 2	WARD 3	WARD 4	WARD 5	WARD 6	WARD 7
		New school: foundation phase				
		Grade R development: Tuinstr. home				
		ı	DEPARTMENT OF HEALTH	1		
WARD 1	WARD 2	WARD 3	WARD 4	WARD 5	WARD 6	WARD 7
Clinic/health care on farms	Own clinic for elders	Extension of clinic: Wittewater & Goed- verwacht	Extension of clinic and hospital		Extension of clinic & wheelchair friendly	Velddrif – secure care unit fencing
		Employment training in hospital for nursing and aftercare for the elderly and help needy	Health inspector needed			Extension of clinic
		Upgrading of hospital & clinic				Extension of clinic and day hospital
	DEPARTMENT SOCIAL SERVICES					
WARD 1	WARD 2	WARD 3	WARD 4	WARD 5	WARD 6	WARD 7
Crèches on farms	Facility for elders	Day clinic for substance abuse rehabilitation - transport from	Centrum for elders, disabled people,	Centre for elders (Eendekuil)	Retirement home	Facilities for mental; disability residents

WARD 1	WARD 2	WARD 3	WARD 4	WARD 5	WARD 6	WARD 7
		Wittewater & Goedverwacht	learners with special needs			
	Centre for drug and alcohol addicts	night shelter	Establishment of a soup kitchen	Present teenage pregnancy programmes (Eendekuil)		Support needed for "Luncheon club"/ service centre for elderly people
			Housing for elders and disabled people	Building for soup kitchen (Redelinghuys)		Low-cost housing for elders
			Rehabilitation centrum for youth			Access for disabled people at SAPS
			Night shelter			
		DEPA	RTMENT HUMAN SETTLE	MENT		
WARD 1	WARD 2	WARD 3	WARD 4	WARD 5	WARD 6	WARD 7
Housing on farms	More housing needs		Housing +- 1628 people	Replace "pit latrines" Eendekuil	Housing	Laaiplek – outside toilets to be build inside houses
				Housing for farm- workers Piket-bo-berg	Outside toilets in Oublok to inside Noordhoek	
				Housing (Eendekuil)		
				Housing (Redelinghuys)		

WARD 1	WARD 2	WARD 3	WARD 4	WARD 5	WARD 6	WARD 7
				outside toilets to be build inside houses		
		DEPARTMENT WATER &	SANITATION OR DEPART	TMENT OF AGRICULTURE		
WARD 1	WARD 2	WARD 3	WARD 4	WARD 5	WARD 6	WARD 7
Sewerage system for farm worker houses					Dwarskersbos – cleaning of beach when carcasses on beach	
		DEPARTME	ENT OF TRANSPORT PUB	LIC WORKS		
WARD 1	WARD 2	WARD 3	WARD 4	WARD 5	WARD 6	WARD 7
Road signs for school children - farms De Draai and Rietvlei			Access road to KFC for pedestrians	Extension of highway Eendekuil	Tarring of road between Aurora and Redelinghuys	Structural integrity of Carinus-bridge
children - farms De Draai					Aurora and	= -

WARD 1	WARD 2	WARD 3	WARD 4	WARD 5	WARD 6	WARD 7
		NEEDS ID	ENTIFIED ON PRIVATE P	ROPERTY		
WARD 1	WARD 2	WARD 3	WARD 4	WARD 5	WARD 6	WARD 7
		Service delivery in: Wittewater & Goedverwacht			Mismanagement of dunes in Kersbosstrand	Velddrif – repair of Rooibaai "launching site"
		Construction of roads: Wittewater & Goed- verwacht				Port Owen – maintenance of marine waterways
		Street lights: Wittewater & Goedverwacht				
			DEPARTMENT OF SAFETY	Υ		
WARD 1	WARD 2	WARD 3	WARD 4	WARD 5	WARD 6	WARD 7
Magistrate effectivity to be investigated						
Local Police to be investigated						

During the 2018/19 review process, the community needs as above have been reviewed and the following needs have been listed and divided as per directorate for ease of reference.:

## Ward 1:

**TABLE 71: REVIEWED NEEDS OF WARD 1** 

OFFICE OF THE MUNICIPAL MANAGER – WARD 1 - PORTERVILLE						
Community developmental needs identified and addressed						
	OFFICE OF MUNICIPAL MANAGER					
Climate change plan						
C	COMMUNITY DEVELOPMENTAL NEEDS IDENTIFIED, BUT NOT YET ADDRESSED					
	OFFICE OF MUNICIPAL MANAGER					
	NEW COMMUNITY DEVELOPMENTAL NEEDS IDENTIFIED in 2017					
	OFFICE OF MUNICIPAL MANAGER					
Economic Development	Considerable input was made into the economic development of Porterville and includes the regeneration of the main road, the replanning of the market square and tourism office and the linking of Monte Bertha to Porterville through a tourism route. This was all done through a process of thorough community consultation and will still be a process for a considerable time.					
Communication improvement	A communication official was appointed and communication to all towns will be improved through social media, external newsletters, media articles, public meetings etc.					
Parking central for heavy vehicles, pas-senger transport to farms and access roads to farms	This matter is regarded as serious due to the tourism development in Porterville. A potential area has been identified and will be pursued until a sustainable solution has been found.					
Computer centre	The POP centre has been developed and opened and a computer centre is envisaged in this centre. Funding still needs to be acquired to fund a computer centre. The computer centre will be for everybody and will not be restricted to Ward 2 inhabitants.					
Youth centre	The POP centre was opened and fulfils an important function as a youth centre.					
Truck stop – town full of trucks at night with no washing facilities	A truck stop is a private investment opportunity and there is currently a potential investor. However, considerable problems are being experienced with the zoning of the said property as Provincial Government first needs to grant permission. Provincial Government, however, requires studies being done before they issue any permission, whilst it is the responsibility of the owner to undertake the various studies required.					
Businesses – more variety of shops	The process to establish Porterville as a tourism destination will promote more investment in businesses, especially in the main road. It still needs to be emphasized that it is for the private					

			ousinesses and no				
Cleaning of empty plots. Uncontrolled growth of trees create security problems	The cleaning of empty plots remains the responsibility of private owners and overgrown plots need to be reported to the municipality. The normal law enforcement process will then be followed. However, once a year inspections are being done and owners are being informed that if they do not clean their property, the municipality will clean it for them at their cost.						
	NEW COMM	UNITY DEVELOPM	IENTAL NEEDS IDE	NTIFIED in 20	18		
		OFFICE OF MUI	NICIPAL MANAGER	₹			
Imbizos	Host imbizo's to stakeholders too	explain to reside	ents what services	s municipality	offers and to	bring other	
		OTHER GOVERNI	MENT DEPARTMEN	ITS			
DEPARTMENT OF EDUCATION	DEPARTMENT OF HEALTH	DEPARTMENT SOCIAL SERVICE	DEPT HUMAN S SETTLEMENT	DEPT WATER OR DEPT OF AGRICULT URE	DEPT OF TRANSPOR T PUBLIC WORKS	DEPT OF SAFETY	
High school (government)	Clinic/health care on farms	Crèches on farm	Housing on farms	Sewerage system for farm worker houses	Road signs for school children - farms De Draai and Rietvlei	Magistrate effectivity to be investigate d	
					Building and tar of Dasklip pass	Local Police to be investigate d	
					Repair of Voor- trekker street		
	CORPC	DRATE SERVICES	– WARD 1 - POR	TERVILLE			
	Community	developmental	needs identified	and address	ed		
		CORPOR	ATE SERVICES				
Develop Precinct pla	an CBD & Monte Be	ertha					
POP Centre							
Uniform zoning sch	eme						
C	COMMUNITY DEVELOPMENTAL NEEDS IDENTIFIED, BUT NOT YET ADDRESSED						

CORPORATE SERVICES					
Review planning of show grounds					
NEW (	COMMUNITY DEVE	LOPMENTAL NEEDS IDENTIFIED in 2017			
	COR	PORATE SERVICES			
Website (Bergrivier) easier to progress chart?	find documents -	The municipality is in the process of appointing a service provider to improve the website.			
Show grounds plans (Integration	n committee)				
By-Law on condition of building	CBD				
Liquor stores to be closed ea liquor licenses	arlier — too many	Draft by-law on liquor trading days and huors have been through public participation and draft will be submitted to Council for consideration.			
Show grounds - neatness of pe	ople living there				
NEW (	COMMUNITY DEVE	LOPMENTAL NEEDS IDENTIFIED in 2018			
	COR	PORATE SERVICES			
	WARD 1 – TECHI	NICAL SERVICES - PORTERVILLE			
Cor	nmunity developm	ental needs identified and addressed			
	TEC	CHNICAL SERVICES			
Park street between West and Porter street					
Upgrade water infrastructure R 15,10 mil					
Infrastructure plans					
Replace fencing of commonage					
Recycling of waste					
Electricity network R 650 000					
Upgrading of entrance parking cemetery	New cemetery will be used soon				
Replace fencing of commonage					
Recycling of waste					

Electricity network R 650 000	
Infrastructure plans	
Upgrading of sewerage works R 30 m	
Safety report of dam	
Replace electricity meters with prepaid R 1,75 M	
Access road to gravel - cemetery	New cemetery will be used soon
Development of recreational facilities-at the dam	
COMMUNIT	Y DEVELOPMENTAL NEEDS IDENTIFIED, BUT NOT YET ADDRESSED
	TECHNICAL SERVICES
Build of Theron street (Waterkant street)	Die bou van Theronstraat is op die volgende jaar se begroting (2019/2020) onderhewig aan goedkeuring. Die straat se status word ook bepaal.
Irrigation of parks	Dit is op die begroting en meeste is afgehandel. Die res sal begroot en gedoen word.
Enlarge oxidation dams	Ons beskik nie oor verdampingsdamme op Porterville nie.
Pump line - sewerage	Die pomplyn vanaf die Rioolsuiweringswerke is op die beplanning van die Gemeenskapsdienste om befondsing te bekom.
Storm water Voortrekker street	Die stormwater in Voortrekkerstraat word beplan saam met die "precinct plan" asook die opgradering van Voortrekkerstraat
NEW	COMMUNITY DEVELOPMENTAL NEEDS IDENTIFIED in 2017
	TECHNICAL SERVICES
Wood bridge Rose and Basson street	Die Houtbrug is onvoldoende en 'n besluit moet deur die Raad gemaak word wat is die toekoms van die straat, bou ons 'n nuwe brug of verwyder ons die bestaande bruggie wat baie gevaarlik is. Die brug sal ook ontwerp moet word deur 'n Professionele Ingenieur. Terugvoer sal gegee word.
Complete edging on road between Basson en Park street	Dit word jaarliks begroot en is nie tans goedgekeur nie, dit is egter weer op die begroting vir 2019/2020 vir oorweging.
Lighting Lang street security house, wine cellar, grave yard	Langstraat is klaar afgehandel. Die res word tans beplan deur Elektries. Geen laagspanning agter Kelder.
Speed bumps Park street – traffic control	Een spoedwal is reeds gegooi, die tweede een sal in September 2018 gegooi word by die Tennisbane waar baie kinders oefen.
Electricity needed at farm- workers houses	N/A

Production of compost (EPWP)	Die projek is nog onder beplanr	ning en navorsing, Piketberg gaan eerste loods.			
Tar of road in Park street (slot)	Besig met die teer van die gedeelte Pad, ons bou soos die fondse beskikbaar word.				
Water taps for public use	Dit is 'n besluit wat die Raad mo	pet neem.			
Dead trees to be replaced ((Basson street)	Reeds afgehandel				
NEW (	COMMUNITY DEVELOPMENTAL	NEEDS IDENTIFIED in 2018			
	TECHNICAL SERV	ICES			
Sidewalks	Build sidewalks around town so get around	that pedestrians don't have to walk in the road to			
	Paved foot walks in town				
	Pedestrian bridge to grave yard	area			
Improved lighting	Improve lighting within the Monte Bertha area s the area is currently dark and can be a danger to the safety of residents.				
By-law	By law on conditions of building	gs			
	COMMUNITY SERVICES – WAR	D 1 - PORTERVILLE			
Cor	nmunity developmental needs i	dentified and addressed			
COMMUNITY SERVICES					
Sport facilities in Porterville (R bowling, golf and swimming)	lugby, soccer athletics, netball,				
Better signage and marking of r	oads				
Electronic system in libraries - "	book detection"				
Animal clinic 3 visits/ annum					
Burglar bars for libraries					
Modular library - Berghof					
BTO – Development of products	s- annual program				
Law enforcement - Patrolling, r DBV	oad blocks, education, contract				
Programmes in library					
COMMUNITY	COMMUNITY DEVELOPMENTAL NEEDS IDENTIFIED, BUT NOT YET ADDRESSED				
	COMMUNITY SER	VICES			

Fire equipment	Fire fighting vehicle as stationed in Porterville.				
Upgrading of Libraries	Maintenance done as needed.				
Upgrade tennis courts (Porterville)	Busy finalising the Sport Facilities Master Plan				
Greener Porterville	Die projek is aaneenlopend en sal voortaan deur Parke bestuur word.				
Facilities for babies at existing public toilets	Is op die beplanning, Gemeenskapdienste				
NEW COMMUNITY DEVELOPMENTAL	NEEDS IDENTIFIED in 2017				
COMMUNITY SER	VICES				
Website for Porterville Tourism needs upgrading	Website address the needs of the tourism industry.				
Law enforcement - Visible and vigilant (vehicles not used for correct use)	Law enforcement done on a regular/daily basis.				
Investigate Franklaan/dam issue (criminal)	Law enforcement done on a regular/daily basis.				
Restoration of museum building	2019/2020				
Vandalism at cemetery	CCTV cameras is needed – will take it to 2019/20 budget process.				
Speed calming Basson/ West street	On waiting list				
Speed calming Mark Street	No need for speed calming due to vehicles moving to silo's				
Sport equipment on farms	Need will be communicated to Porterville sport council.				
Frank lane - dam-noise (music, load screaming, littering)	Law enforcement done on a regular/daily basis.				
Mobile libraries on farms	Will discuss it with Provincial Government				
Show grounds - neatness of people living there	Building control & Town Planning issue.				
Traffic – no control over vehicles without lights	Regular VCP done in all towns.				
Dam – no access to be allowed after payment on Fridays	Dam is the only relaxing/recreational facility in Porterville.				
NEW COMMUNITY DEVELOPMENTAL NEEDS IDENTIFIED in 2018					
COMMUNITY SER	VICES				
Sport	New cricket field				
	Installed barbed wire on the fibrecrete at sport facilities to improve safety				
	Expand parking at rugby field (Pella Park)				

	More emergency exists at Pella Park
GAP Housing	
Ablution facilities	Public ablution facilities in CBD
Speed calming	Speed calming measures
	Speed signs in residential areas
Law enforcement	Active law enforcement, esp in Frank Lane and Park Street

## **TABLE 72: REVIEWED NEEDS OF WARD 2**

OFFICE OF THE MUNICIPAL MANAGER – WARD 2 - PORTERVILLE					
	COMMUNITY DEVELOPMENTAL NEEDS IDENTIFIED AND ADDRESSED				
	OFFICE OF THE MUNICIPAL MANAGER				
Climate change plan					
СО	MMUNITY DEVELOPMENTAL NEEDS IDENTIFIED, BUT NOT YET ADDRESSED				
	OFFICE OF THE MUNICIPAL MANAGER				
MOU with WCBDC	Although no formal MOU has been signed with the WCBDC, a strong relationship has been developed and implemented. SMME's that are on the database of the WCBDC, is also being circulated in the municipality as the preferential procurement targets need to be reached.				
"Local Drug Action Committee"	A LDAC steering committee was established and some initiatives have been launched in Ward 2. However, certain drug awareness campaigns will be launched in 2018/19 financial year and it can only be successful if all inhabitants participate.				
Youth survey	A youth survey was completed and it was clear that there is a serious need for artisan/technical training in the whole of Bergrivier municipal area.				
Implementation "Precinct Plan"	The precinct plan is currently being implemented through the regeneration of the main road and the development of a tourism route in Monte Bertha. Considerable effort was made through a consultative community process and it will still take some time before it is completed.				
Premises for informal traders	A premises for informal traders has been identified, but funding needs to be sourced to develop the area.				
TUK-TUKS	Discussions with a service provider is in the final stages and a financial viability study needs to be completed to determine whether it will be financially sustainable to have such transport modes in Porterville				
	NEW COMMUNITY DEVELOPMENTAL NEEDS IDENTIFIED in 2017				
	OFFICE OF THE MUNICIPAL MANAGER				
Youth Café	A youth café was developed through the POP centre that was opened in 2018.				

Effective and sustainable youth development programs	Youth participation seems to be a huge challenge and a concerted effort will have to be made on youth development programs. The municipality does not have the funding for such programs and funding sources will have to be sourced as to drive programs such as leadership programs, resilience programs for young people, sport and fun activities, etc.		
Place for trucks overnight in town	The development of Porterville as a tourism destination also means that the trucks in town need to be managed. A potential solution has been sourced and will be implemented if permission is granted from Council. This matter also still needs to be discussed with the public through community participation		
School drop outs	School drop outs remain a problem due to the serious social ills related to unemployment and poverty. This needs to be addressed through the youth development program. The municipality does not have funding for such an initiative and will have to find funding through other state departments.		
Business space in Monte Bertha for local people	The development of a tourism route through Monte Bertha will enhance business opportunities and a number of SMME's have been trained in tourism opportunities and resilience.		
Unemployment Political affiliation transparent	No comment as it is not possible for an official to make such appointments.		
Create jobs in community	The development of a tourism route through Monte Bertha as part of the drive to establish Porterville as a tourism destination will create more jobs in the community.		
More youth activities needed	See youth development		
More expansion in Porterville eg businesses	See above on the development of Porterville as tourism destination		
Burgernessie needs long term place	Burgernessie has been given space at the POP Centre.		
NEW COMMUNITY DEVELOPMENTAL NEEDS IDENTIFIED in 2018			
OFFICE OF THE MUNICIPAL MANAGER			
OTHER GOVERNMENT DEPARTMENTS			
DEPART MENT OF EDUCATI ON	DEPARTMENT OF HEALTH	DEPARTMENT SOCIAL SERVICES	DEPT HUMAN SETTLEMENT
High school and Own hostel	clinic for elders	Facility for elders	More housing needs
Special school for disabled		Centre for drug and alcohol addicts	

CORPORATE SERVICES – WARD 2 - PORTERVILLE				
COMMUNITY DEVELOPMENTAL NEEDS IDENTIFIED AND ADDRESSED				
	CORPORATE SERVICES			
Develop Precinct Plan CBD & Monte Bertha				
Uniform zoning scheme				
	COMMUNITY DEVELOPMENTAL NEEDS IDENTIFIED, BUT NOT YET ADDRESSED			
	CORPORATE SERVICES			
Review planning of show grounds				
POP- centre	POP- centre			
	NEW COMMUNITY DEVELOPMENTAL NEEDS IDENTIFIED in 2017			
	CORPORATE SERVICES			
Land for police station	Western Cape Government submitted a rezoning and consolidation application to accommodate the upgrading of Police Facilities that was approved by Bergrivier Municipality Planning Tribunal on 11 April 2018			
Land use rights from residential to business sites	Bergrivier Municipality Council approved Bergrivier Municipality By-law on Municipality Land Use Planning, that prescribe the procedures for land use planning applications. Aforesaid by-law is aligned with the Western Cape Land Use Planning Act, 2014 (Provincial) and the Spatial Planning & Land Use Management Act, 2013 (National).			
Specific turning facility for trucks				
NEW COMMUNITY DEVELOPMENTAL NEEDS IDENTIFIED in 2018				
CORPORATE SERVICES				
WARD 2 – TECHNICAL SERVICES - PORTERVILLE				
COMMUNITY DEVELOPMENTAL NEEDS IDENTIFIED AND ADDRESSED				

TECHNICAL SERVICES			
Infrastructure plans			
Paving DJ Pearcelaan			
Paving of community hall			
Replace fence of commonage			
Housing - 116 units (R 60,2 mil)			
Upgrade entrance of graveyard parking			
Stabilize wintervoor			
Recycling of waste			
Safety report of dam			
Upgrading sewage works R 30 million			
Bulk electricity for housing project			
Electricity network R 650 000			
Build of Long street			
Upgrade water infrastructure R 15,10 mil			
Replace conventional meters with - pre-paid meters			
Recycling of waste			
COMMUNITY	DEVELOPMENTAL NEEDS IDENTIFIED, BUT NOT YET ADDRESSED		
	TECHNICAL SERVICES		
Storm water in Voortrekker street	Word saam beplan met die "precinct plan" asook die opgradering van Voortrekker roete		
Street lights Lang street	Is reeds opgerig		
Enlarge oxidation dams	Porterville het nie verdampingsdamme nie		
Pump line - sewerage	Is in die begroting en beplanning vir die nabye toekoms - WWTW		
Irrigation of parks	Almal is klaar onder besproeiing		
NEW COMMUNITY DEVELOPMENTAL NEEDS IDENTIFIED in 2017			

TECHNICAL SERVICES				
Paving of all unpaved streets - Smit street	Op die begroting vir die volgende jare onderhewig aan befondsing			
Storm water Disa street versus Voortrekker-street	moet gedoen word.			
Refuse not being removed timeously	Dit is aangespreek en word weekliks opgeskerp			
Service on commonage (landing strip	N/A			
Speed bump at stop Long street community hall	Onderhewig aan goedkeuring van die Verkeersdienste – Klink na verkeerbeheer			
Job creation in form of recycling	Word op die begroting geplaas vir die toekoms om Herwinningsaanleg plaaslik te bou.			
New cemetery	Reeds gevorderde stadium. EIA is 90% goedgekeur.			
New R44 bridge fencing behind neighbourhood	Weet nie waar die probleem is nie			
Railing for narrow bridge Park street	Word in hierdie jaar se bedryfsbegroting afgehandel			
Better/stronger lighting (Jakkalskloof road)	Op Begroting – Elektries			
Correction of street names (spelling mistakes)	Reeds besig met vervanging – Reeds reggestel			
Paving of sidewalks (ward 2 not selective)	Word deur Wyk 2 se komitee bepaal voor die werk gedoen word			
Standardise bus shelters (bricks)	Moet beplan en begroot word 2019_2020			
Sweeping of roads and beautification	Word maandeliks gedoen en sal opgeskerp word.			
Paving in Disa street	Moet deur die Wykskommitee bepaal word en is onderhewig aan beskikbare befondsing			
N.Otto community hall tar of pavements	Moet deur die Wykskommitee bepaal word en is onderhewig aan beskikbare befondsing – Reeds palvei buite om			
Eike street – when it rains, water runs into yard	Word tans aangespreek deur Tegniese Siviele Span			
Swart street needs more lightning	Word beplan deur Elektriese Afdeling			
22 Eike street in need of a drain cover	Word tans aangespreek			
Disa street 62 has 4 drains on one property and is a health risk	Word ondersoek			
Build of Long street stage 2				
Upgrading of pedestrian bridge over "wintervore"	Boomstraat se brug is opgradeer			
Storm water investigate in ward 2	Meester Beplanning moet gedoen word en word dit op die begroting geplaas vir 2018/2019			

Street lightning at Longstreet next to school	Beligting is afgehandel		
Upgrading of tarred roads in ward 2 repair	Alle potgate/Slagate en versakkings word tans aangespreek en is 'n volgehoue uitdaging onder bedryf.		
Water around houses when it rains in Hendrik single 28	kort meer besonderherde		
Sewerage problems	Disastraatlyn opgradering is tans in die pyplyn en sal vroeg Januarie 2019 begin word.		
Cleaning of drains causes odours	Daar word tans stappe in plek gesit met aksie planne om kalk en chemikalië te gooi na 'n verstopping		
Removal of refuse bags is slow - municipal workers take own time	Aksies en volgehoue gesprekke word gehou om dit op te skerp		
Greener Porterville	Volgehoue oefening		
Graveyard almost full	Nuwe Begrafplaas amper deur EIA proses		
Channel in Boom street stinks	Aksieplanne in plek om dit dadelik skoon te r	maak.	
NEW CO	DMMUNITY DEVELOPMENTAL NEEDS IDENTIF	TED in 2018	
	TECHNICAL SERVICES		
COMMUNITY SERVICES – WARD 2 - PORTERVILLE			
COMMUNITY DEVELOPMENTAL NEEDS IDENTIFIED AND ADDRESSED			
	COMMUNITY SERVICES		
Electronic system in libraries -"book detection"			
Law enforcement - Patrolling, road blocks, preschool education, contract DBV			
Burglar bars libraries			
Animal clinic 3 visits/ annum			
BTO Product development & annu			
Better signage and marking of roads			
Programmes in library			
Sport facilities - rugby, soccer, athletics, tennis, netball, bowling, golf & swim			
COMMUNITY DEVELOPMENTAL NEEDS IDENTIFIED, BUT NOT YET ADDRESSED			
COMMUNITY SERVICES			
Speed calming		Mobile speed measuring cameras will be installed in Porterville.	

Safety of children at new RDP houses	Not clear what is needed.
Develop recreational facilities at dam	Will take need to 2019/20 budget process.
Control over sport facilities	Busy with sport policy which deals with control over sport facilities.
Fire equipment	Fire fighting Vehicle stationed in Porterville.
Upgrading of libraries	Will take need to 2019/20 budget process.
Upgrade community hall	Sal dit by die 2019/2020 begroting bespreek.
Greener Porterville	Sal die strukture weer op die been bring.
NEW COMMUNITY DEVELOPMENTAL NEEDS IDENTIF	IED IN 2017
COMMUNITY SERVICES	
Burglar bars for community hall	Will take it to 2019/20 budget process.
Elderly facilities	Not clear what is needed.
Speed calming on R44 close to new houses (60 km sign to be shifted)	Notice given to District Road Engineer – District road and not a municipal road.
Expansion of sport facilities	Sport Facilities Master Plan
Free learner's license for matriculants	Projects for 2018/19
Indoor sport centre	Sport Facilities Master Plan
Maintenance of sport facilities	Maintenance done on a regular basis.
Municipal control over sport facilities	Busy with sport policy which deals with control over sport facilities.
Speed calming out DJ Pearce lane corner at Disa street corner where children walk to swimming pool	Will put it on waiting list.
Winterhoek street speed calming - motorists drive too fast	Speed bumps – 2018/19
Dogs roaming in streets	Drastic measures will be taken against dogs roaming in streets. Notices was distributed to inform residents to keep their dogs behind their fences.

Recreational facilities (Braai facilities in Boom street)	Will do feasibility study to see if it is possible.	
Facilities for toddlers at swimming pool (splash pools)	Will be accommodated on the Sport Facilities Master Plan	
Extension of community hall	Sal dit by die 2019/2020 begroting bespreek.	
Transfer of title deeds	Dit verkry deurlopende aandag en sal ook in die komende finansiele jaar verder gevat word	
Moving of outside toilet	Eksterne Befondsing - Aansoek sal gedoen word, aan die hand van 'n behoefte-bepaling	
Serviced sites	Dit sal weer in die opgedateerde pyplyn opgeneem word vir goedkeuring deur provinsie	
Security needed at cemetery (vandalism)	Word deur Gemeenskapsdienste ondersoek en verslag sal spoedig aan die Raad voorgelê word	
Need of GAP Housing	Dit word as 'n priorities-projek op ons pyplyn gesit vir die volgende 3 jaar	
Upgrading and maintenance of Anna Swarts play park (toilets)	Dit sal aandag geniet in die onderhoudss-plan vir parke en sportsvelde	
Upgrading of vleiland next to Smit street for play parks and lawns	Gemeenskapdienste is in beplanning met die voorstel en 'n plan word opgestel	
Parking for Pella park	Gemeenskapdienste is besig met die beplanning	
NEW COMMUNITY DEVELOPMENTAL NEEDS IDENTIFIED IN 2018		
COMMUNITY SERVICES		

**TABLE 73: REVIEWED NEEDS OF WARD 3** 

OFFICE OF THE MUNICIPAL MANAGER – WARD 3 – GOEDVERWACHT AND WITTEWATER		
COMMUNITY DEVELOPMENTAL NEEDS IDENTIFIED AND ADDRESSED		
OFFICE OF MUNICIPAL MANAGER		
Climate change plan		
FLOW program		
COMMUNITY DEVELOPMENTAL NEEDS IDENTIFIED, BUT NOT YET ADDRESSED		

OFFICE OF THE MUNICIPAL MANAGER			
NI	EW COMMUNITY DEVELOPM	IENTAL NEEDS IDENTIFIED in	2017
	OFFICE OF THE M	UNICIPAL MANAGER	
Financial assistance for transportation esp. Wittewater & Goedverwacht Wittewater & Goedverwacht Financial means to establish transport modes for Wittewater and Goedverwacht. This could be a private business opportunity and should be explored by a business investor.			
NI	EW COMMUNITY DEVELOPM	IENTAL NEEDS IDENTIFIED in	2018
	OFFICE OF THE M	UNICIPAL MANAGER	
LDAC	A LDAC committee need awareness campaigns nee	s to be established in Goedver ed to be implemented	wacht and Wittewater and
Financial system	Assist Management Committee to develop an effective financial management and administrative system to facilitate proper accounting system for payment of rates and taxes by inhabitants		
	OTHER GOVERNA	MENT DEPARTMENTS	
DEPARTMENT OF EDUCATION	DEPARTMENT OF HEALTH	DEPARTMENT SOCIAL SERVICES	NEEDS IDENTIFIED ON PRIVATE PROPERTY
	Extension of clinic: Wittewater & Goedverwacht	Day clinic for substance abuse rehabilitation – transport from Wittewater & Goedverwacht	Service delivery in: Wittewater & Goedverwacht
			Construction of roads: Wittewater & Goedverwacht
			Street lights: Wittewater & Goedverwacht
	OFFICE OF THE MUNICIPAL M	IANAGER – WARD 3 - PIKETBERG	5
С	OMMUNITY DEVELOPMENTAL	NEEDS IDENTIFIED AND ADDRES	SED
OFFICE OF MUNICIPAL MANAGER			
Climate change plan			
Golden games			
FLOW program			
COMMUNITY DEVELOPMENTAL NEEDS IDENTIFIED, BUT NOT YET ADDRESSED			
OFFICE OF THE MUNICIPAL MANAGER			

climate change plan was developed and the impact of the drought affected Piketberg mostly. he municipality is therefore more than aware of the impact of climate change. Plans to mitigate ne dependency of Piketberg on infrastructure that is being shared by other towns and nunicipalities as well, will be addressed, but funding will remain the biggest challenge.
gro-processing is currently being investigated and a number of workshops are being planned to ddress agriculture.
Chamber of Commerce is a private sector initiative and the municipality will support the litiative if it is being driven the private sector. The small businesses have been organised into a MME Forum and has a single voice and structure through which communication takes place
he municipality does not have funding for such a centre and the need for such a centre needs be investigated first.
umerous efforts have been made to ensure a technical school in Piketberg, but the municipality as not been successful yet. Another attempt is currently being made as to ensure that technical raining can take place for especially the children that drop out of school early
Ithough no formal MOU has been signed, a strong relationship between the municipality and ne WCBDC has been established. Funds to ensure continuation of this service needs to be purced.
few attempts have been made to establish a LDAC in Piketberg, but no real successes have een made. However, a drug awareness programme will be undertaken in the 2018/19 in the hole of Bergrivier municipal area.
Youth survey has been undertaken and the outcome of the survey clearly emphasized the eeds for a technical training facility
egotiations with Mellowcab is underway to implement the system, although first in Velddrif and orterville. A financial viability study is to be undertaken to determine the sustainability of the rogramme.
NEW COMMUNITY DEVELOPMENTAL NEEDS IDENTIFIED in 2017
OFFICE OF THE MUNICIPAL MANAGER
ree Wifi is currently not possible due to no service provider being available to implement such system. The municipality does not have funding to implement free wifi. Other options will ave to be investigated. To be considered on an urgent basis.
he municipality does not have funding for such a system and the local ECD's need to be asked
o consider such a system given that the parents will be able to finance such a service.
non-gd-nib ho u a a litheoret e e o re

NEW COMMUNITY DEVELOPMENTAL NEEDS IDENTIFIED in 2018			
OFFICE OF THE MUNICIPAL MANAGER			
Proposed new school	The planned new school in Piketberg (show grounds) to provide for ground phase education (Grades $1-3$ ) for ALL Piketberg learners. Existing schools to cater for primary and secondary education		
POP Centre	Piketberg		
Communication	Integrated communication strategy to be devised in order to improve all forms of communication with public		
Flea market and home made products	A flea market to be established		
OTHER GOVERNMENT DEPARTMENTS			

OTHER GOVERNMENT DEPARTMENTS					
DEPARTMENT OF EDUCATION	DEPARTMENT OF HEALTH	DEPARTMENT SOCIAL SERVICES			
ECD crèche premises	Employment training in hospital for nursing and aftercare for the elderly and help needy	Night shelter – the night shelter is currently being investigated by Ward 3 and the outcome will determine whether it is possible to have such a shelter			
Technical school & aftercare centres	Upgrading of hospital & clinic				
School for skills					
Sub-economic Gr.R-Class					
Use of current structures for after-school education					
Technical schools transferring to tertiary level					
Technical training for building industry					
New school: foundation phase					
Grade R development: Tuinstr. home					

CORPORATE SERVICES – WARD 3 – GOEDVERWACHT AND WITTEWATER		
COMMUNITY DEVELOPMENTAL NEEDS IDENTIFIED AND ADDRESSED		
CORPORATE SERVICES		

COMMUNITY DEVELOPMENTAL NEEDS IDENTIFIED, BUT NOT YET ADDRESSED		
CORPORATE SERVICES		
NEW COMMUNITY DEVELOPMENTAL NEEDS IDENTIFIED in 2017		
CORPORATE SERVICES		
NEW COMMUNITY DEVELOPMENTAL NEEDS IDENTIFIED in 2018		
CORPORATE SERVICES		
Land Reform and Town planning	Process to facilitate land reform and town establishment must urgently be initiated in conjunction with Moravian Church, WCDM, and communities of Wittewater and Goedverwacht	
Capacity building	Assistance with financial administration systems	

CORPORATE SERVICES – WARD 3 - PIKETBERG				
COMMUNITY DEVELOPMENTAL NEEDS IDENTIFIED AND ADDRESSED				
	CORPORATE SERVICES			
Planning of show grounds	School for Ground Phase pupils (1 – 3)			
Uniform zoning scheme				
COMMUNITY DEVELOPMENTAL NEEDS IDENTIFIED, BUT NOT YET ADDRESSED				
CORPORATE SERVICES				
Community centre POP/	Centralised library			
NEW COMMUNITY DEVELOPMENTAL NEEDS IDENTIFIED in 2017				
CORPORATE SERVICES				
Free Wi-Fi	There are various programmes of Provincial Government providing free WiFi at government institutions, i.e. clinics, libraries, schools, etc. Provision of cost-effective wi-fi services by private service delivery institutions must be explored.			
NEW COMMUNITY DEVELOPMENTAL NEEDS IDENTIFIED in 2018				
CORPORATE SERVICES				

Client services

Client services not on standard. Telephone/Reception insufficient and IMIS system completely ineffective. Client services official must be more accessible and available for the public and handling of enquiries

WARD 3 – TECHNICAL SERVICES - GOEDVERWACHT				
COMMUNITY DEVELOPMENTAL NEEDS IDENTIFIED AND ADDRESSED				
TECHNICAL SERVICES				
Water project in Wittewater				
COMMUNITY DEVELOPMENTAL NEEDS IDENTIFIED, BUT NOT YET ADDRESSED				
TECHNICAL SERVICES				
" Section 9" towns need funding	Not a municipal function - grants from government			
NEW COMMUNITY DEVELOPMENTAL NEEDS IDENTIFIED in 2017				
TECHNICAL SERVICES				
Community Hall: Wittewater & Goedverwacht	Not a municipal function, since towns are administered by the Moravian Church			
Water: Goedverwacht	Funds were made available by government through drought relief funding and a infrastructure support grant			
NEW COMMUNITY DEVELOPMENTAL NEEDS IDENTIFIED in 2018				
TECHNICAL SERVICES				
	TECHNICAL SERVICES			
Goedverwacht: Water	TECHNICAL SERVICES  Completion of water project			
Goedverwacht: Water				
Goedverwacht: Water	Completion of water project			
Goedverwacht: Water  Goedverwacht: Roads	Completion of water project  Training of management in water infrastructure			
	Completion of water project  Training of management in water infrastructure  Installation of water meters to generate income			
	Completion of water project  Training of management in water infrastructure  Installation of water meters to generate income  Upgrading of main road in town			
	Completion of water project  Training of management in water infrastructure  Installation of water meters to generate income  Upgrading of main road in town  Upgrading and maintenance of Rooi Draai			
	Completion of water project  Training of management in water infrastructure  Installation of water meters to generate income  Upgrading of main road in town  Upgrading and maintenance of Rooi Draai  Tar of 100 m at turnoff to Wolfkloof (gravel road)			
Goedverwacht: Roads	Completion of water project  Training of management in water infrastructure  Installation of water meters to generate income  Upgrading of main road in town  Upgrading and maintenance of Rooi Draai  Tar of 100 m at turnoff to Wolfkloof (gravel road)  Upgrading of status of subdivisional roads			
Goedverwacht: Roads	Completion of water project  Training of management in water infrastructure  Installation of water meters to generate income  Upgrading of main road in town  Upgrading and maintenance of Rooi Draai  Tar of 100 m at turnoff to Wolfkloof (gravel road)  Upgrading of status of subdivisional roads  Speed calming at schoo			

Wittewater: Toilets Upgrading of unhygienic toilets	Wittewater: Toilets
---	---------------------

WARD 3 – TECHNICAL SERVICES - PIKETBERG				
COMMUNITY DEVELOPMENTAL NEEDS IDENTIFIED AND ADDRESSED				
TECHNICAL SERVICES				
Composting	No composting done as was planned			
Curbs in Sarel Cilliers Street				
Speed calming	Needs identified according to policy in conjunction with Traffic services and provided to Technical Services to execute. Plan to be communicated to ward committee			
Recycling of waste	Ongoing awareness programmes			
Storm water master- plans	Executed approved plan. Strategy to be communicated with ward			
Replace conventional meters with "pre-paid" R 1.75m	Regularly report progress			
Upgrading storm water R 200 000				
Conversation with PPC about sustainable energy	Ongoing			
Graveyard: investigation - R 35 000, Extension-R 300 000, Fencing-R 100 000, Maintenance- R 10m	Maintenance, control and land scaping of grave yards of great concern. Maintenance plan required.			
Pavements R 200 000	Priorities identified and communicated to Technical Servcies to be addressed and report submitted to ward committee. Hoof street from Lang street to Voortrekker street priority. Voortrekker street pavements to be done in the southerly direction			
Construction of new roads R2 m	Identify priorities in conjunction with ward representatives			
Weigh bridge R 500 000				
Reseal of roads R 7.6m	See above			
Sewage works				
Sewage works R 20 850 000				
Electricity network R 350 000				
COMMUNITY DEVELOPMENTAL NEEDS IDENTIFIED, BUT NOT YET ADDRESSED				

TECHNICAL SERVICES		
Upgrade storm water R 1m	Manage stormwater system by doing preventative maintenance. Changes made to storwater inlets/catchpits and channels. Stormwater Masterplans in place to divert stormwater runoff around town, but needs to be budgeted.	
Street names	Street name curb stones are maintained regularly. Need ongoing attention	
Upgrading of secondary roads	Not a municipal function	
Construction of storm water channels	R 230 000 budgeted for the construction of stormwater channels at low cost houses in current financial year. Small river from Loop street beneath Buitenkant street needs to be paved or stormwater pipes need to be installed. It is a fire hazard and unhygienic	
Quality of drinking water	Drinking water is tested weekly by an independent service provider, and the results are uploaded to Bergrivier Municipality's website for viewing. Approved water augmentation plan to be communicated and progress reported to communities on a regular basis	
N	EW COMMUNITY DEVELOPMENTAL NEEDS IDENTIFIED in 2017	
	TECHNICAL SERVICES	
Information boards – entrance of town	Specific needs must be identified and boards must be designed in accordance with our beautification strategy	
Confirm knowledge of roads when fixing pot holes	Staff are trained in-house and are capable to attend to the fixing of potholes. The majority of potholes occur during the winter months, and a large number of potholes then need to be repaired. Priority is given to potholes in roads with a high traffic volume, and all roads are inspected regularly. The municipality also have a yearly capital budget for the reseal and construction of streets where streets have deteriorated to such a point that it needs to be resealed.	
Thoroughfare of grave yard	Extension of Calendula Street completed in previous financial year.	
Additional water reservoir	With the current water restrictions in place usage has dropped significantly thus influencing the current water storage capacity in the existing reservoirs dramatically, therefore the program for the construction of the new reservoir has been moved forward and is only planed within the next two to three years.	
Secondary roads	Not a municipal function. Improve communication with WCDM and Province to create awareness of bad condition of secondary roads, especially in rural areas	
Advice services for utilisation of drinking water and rain water	Ongoing communication with public – news publications from Municipal Manager in local newspapers, and posters.	
NEW COMMUNITY DEVELOPMENTAL NEEDS IDENTIFIED in 2018		
	TECHNICAL SERVICES	
Servitude area between SAPD and Church hall	Regular cleaning of walk through, lights and steps to be installed to improve safety for people using this area and prevent loitering.	
	Voortrekker street from Die Trek to Stasie Road	

Stormwater	Lids of stormwater "mangate" to be maintained
Trees	Some trees are growing over/in front of road signs and need to be maintained.
Street names	Consider street names on all curbs for all the streets

COMMUNITY SERVICES – WARD 3 – GOEDVERWACHT AND WITTEWATER			
COMMUNITY DEVELOP	MENTAL NEEDS IDENTIFIED AND ADDRESSED		
С	COMMUNITY SERVICES		
COMMUNITY DEVELOPMENTAL NEEDS IDENTIFIED, BUT NOT YET ADDRESSED			
COMMUNITY SERVICES			
Control of sports field in Wittewater	Wittewater the property of Moravian Church. Council give annual grant via sport councils to all clubs in municipal area.		
NEW COMMUNITY DEVELOPMENTAL NEEDS IDENTIFIED IN 2017			
COMMUNITY SERVICES			
NEW COMMUNITY DEVELOPMENTAL NEEDS IDENTIFIED IN 2018			
COMMUNITY SERVICES			
Technical and provincial support with development of sport fields in Wittewater	Support and advice required by municipality and the relevant provincial departments		

COMMUNITY SERVICES – WARD 3 - PIKETBERG		
COMMUNITY DEVELOPMENTAL NEEDS IDENTIFIED AND ADDRESSED		
COMMUNITY SERVICES		
Burglar bars & Safety- gates in libraries		
BTO programmes		
Driver's license test site R 1 000 000		
Upgrading of road signs and mark of roads		
Law enforcement - Patrolling, road blocks, preschool education, contract DBV		

3 Animal clinic visits per year		
Sport development and upgrading of cricket fields: R 2.3m		
Libraries regular programmes		
COMMUNITY DEVELOPMEN	ITAL NEEDS IDENTIFIED, BUT NOT YET ADDRESSED	
	COMMUNITY SERVICES	
Museum R 100 000	Will take need to 2019/20 budget process.	
Disaster management plan	Finalised.	
Increased Law enforcement	More law enforcement officers appointed on contract basis.	
Animal pound	Will take need to 2019/20 budget process. Agreement with Swartland SPCA in Darling.	
Upgrading of tourism facilities	Will communicate it with Piketberg Tourism Bureau and BTO.	
Control of sports field in Wittewater	Wittewater the property of Moravian Church. Council give annual grant via sport councils to all clubs in municipal area.	
Traffic calming measurements	Policy will go to Council during September 2018 for approval.	
NEW COMMUNITY DI	EVELOPMENTAL NEEDS IDENTIFIED IN 2017	
COMMUNITY SERVICES		
NEW COMMUNITY DEVELOPMENTAL NEEDS IDENTIFIED IN 2018		
COMMUNITY SERVICES		

## TABLE 74: REVIEWED NEEDS OF WARD 4

OFFICE OF THE MUNICIPAL MANAGER – WARD 4 - PIKETBERG	
COMMUNITY DEVELOPMENTAL NEEDS IDENTIFIED AND ADDRESSED	
OFFICE OF THE MUNICIPAL MANAGER	
Training for SMME'S	
Plan for climate change	
Golden Games	
FLOW programme	

COMMUNITY DEVELOPMENTAL NEEDS IDENTIFIED, BUT NOT YET ADDRESSED		
OFFICE OF THE MUNICIPAL MANAGER		
Climate change	A climate change plan was developed and the impact of the drought affected Piketberg mostly. The municipality is therefore more than aware of the impact of climate change. Plans to mitigate the dependency of Piketberg on infrastructure that is being shared by other towns and municipalities as well, will be addressed, but funding will remain the biggest challenge.	
Plan for agriculture	Agro-processing is currently being investigated and a number of workshops are being planned to address agriculture.	
Establishment of Chamber of commerce	A Chamber of Commerce is a private sector initiative and the municipality will support the initiative if it is being driven the private sector. The small businesses have been organised into a SMME Forum and has a single voice and structure through which communication takes place	
Technical school	Numerous efforts have been made to ensure a technical school in Piketberg, but the municipality has not been successful yet. Another attempt is currently being made as to ensure that technical training can take place for especially the children that drop out of school early	
Mou - WCBDC	Although no formal MOU has been signed, a strong relationship between the municipality and the WCBDC has been established.	
Local Drug Action Committee	A few attempts have been made to establish a LDAC in Piketberg, but no real successes have been made. However, a drug awareness programme will be undertaken in the 2018/19 in the whole of Bergrivier municipal area.	
Youth survey	A Youth survey has been undertaken and the outcome of the survey clearly emphasized the needs for a technical training facility	
Tuks-Tuks	Negotiations with Mellowcab is underway to implement the system, although first in Velddrif and Porterville. A financial viability study is to be undertaken to determine the sustainability of the programme.	
	NEW COMMUNITY DEVELOPMENTAL NEEDS IDENTIFIED in 2017	
	OFFICE OF THE MUNICIPAL MANAGER	
Computer centre	The municipality does not have funding for a computer centre and funding will have to be sourced, especially from the e-centres.	
Craft market/centre	The viability of a craft market need to be investigated by the SMME's as potential land can be allocated for such a market	
Land for small farmers	Piketberg has limited commonage and the need for industrial land is fairly big. A workshop with small farmers is planned in future to determine their real need for agricultural activities.	
Space for inform traders at communities hall	I Space for informal traders have been identified, but funding is required to build stalls where I	
Land available to SMME'S (Portland- ar Starking- street)	The SMME's need to determine their need for land and approach the municipality officially.	

Informal centre in War 4		Space for informal traders have been identified, but funding is required to build stalls where traders can be on a daily basis. Funding for such a space need to be sourced		
Small businesses centi (Beehive) Heide single		A small business centre is needed in Ward 4, but the ward needs to decide on the exact location of such a centre.		
Chamber of commerce	initiative if it is b	A Chamber of Commerce is a private sector initiative and the municipality will support the initiative if it is being driven the private sector. The small businesses have been organised into a SMME Forum and has a single voice and structure through which communication takes place		
Youth centre (Po	A POP Centre wil	A POP Centre will be established in 2019		
Skills- centre	municipality has	Numerous efforts have been made to ensure a technical school in Piketberg, but the municipality has not been successful yet. Another attempt is currently being made as to ensure that technical training can take place for especially the children that drop out of school early		
	NEW COMMUNIT	Y DEVELOPMENTAL NEEDS IDENTI	FIED in 2018	
	OFFI	CE OF THE MUNICIPAL MANAGER		
Old age home	Space for old age pe	eople needs to be established		
POP centre	POP centre for Piket	tberg		
Disabled facilities	Disabled facilities at	banks, government departments, r	nunicipality, etc.	
	OTHE	R GOVERNMENT DEPARTMENTS	S	
DEPARTMENT OF EDUCATION	DEPARTMENT OF HEALTH	DEPARTMENT SOCIAL SERVICES	DEPARTMEN T HUMAN SETTLEMENT	DEPT OF TRANSPORT PUBLIC WORKS
Aftercare centre	Extension of clinic and hospital	Centre for elders, disabled people, learners with special needs	Housing +- 1628 people	Access road to KFC for pedes-trians –
Promotion of maths skills	Health inspector needed	Establishment of a soup kitchen		
Facilities for youth		Housing for elders and disabled people – housing needs for the elders are currently being investigated		
Primary school opposite the clinic		Rehabilitation centrum for youth		
ECD forum must be established – a forum is in the process of being established		Night shelter – a night shelter is being investigated by Ward 3 and if feasible, will be established in Ward 4		
CORPORATE SERVICES – WARD 4 - PIKETBERG				

COMMUNITY DEVELOPMENTAL NEEDS IDENTIFIED AND ADDRESSED		
CORPORATE SERVICES		
Uniform zoning scheme		
сомми	INITY DEVELOPMENTAL NEEDS IDENTIFIED, BUT NOT YET ADDRESSED	
	CORPORATE SERVICES	
Community Centre (Pop/Thusong)		
Review planning of show grounds	The municipality made a land exchange with Landbou & Ind Tentoonstellings Genootskap-Piquetberg. Department of Education identified a need for land for a proposed additional primary school in Piketberg and identified the showgrounds (next to Rhino Park) as the most suitable. The showgrounds has been rezoning and subdivided by the municipality to accommodate aforesaid in accordance with approved decisions by council. The property has been transferred to Department of Transport & Public Works in accordance with approved decisions by Council for educational purposes.	
	Building plans has been submitted by Landbou & Ind Tentoonstellings Genootskap - Piquetberg to erect buildings on their new site Portion 40 of Farm Grootefontein No. 241, Piketberg located South of Piketberg Industrial Area and West from the R44.	
N	EW COMMUNITY DEVELOPMENTAL NEEDS IDENTIFIED in 2017	
	CORPORATE SERVICES	
Rezoning to business sites to be simplified	Bergrivier Municipality Council approved Bergrivier Municipality By-law on Municipality Land Use Planning, that prescribe the procedures for land use planning applications. Aforesaid by-law is aligned with the Western Cape Land Use Planning Act, 2014 (Provincial) and the Spatial Planning & Land Use Management Act, 2013 (National).	
Recruitment at municipality not good as local people not being employed	Bergrivier Municipality approved a Recruitment and Selection policy on 30 May 2017. All recruitment and selection is done accordingly.	
N	EW COMMUNITY DEVELOPMENTAL NEEDS IDENTIFIED in 2018	
	CORPORATE SERVICES	
Taxi ranks	More taxi ranks distributed through town with predetermined routes	
WARD 4 – TECHNICAL SERVICES - PIKETBERG		
COMMUNITY DEVELOPMENTAL NEEDS IDENTIFIED AND ADDRESSED		
TECHNICAL SERVICES		
Conversation with PP about sustainable energy		
Recycling of waste		

Composting		
Weigh bridge R 500 000		
Construction of storm- water channels at low cost houses		
Construction of roads: RDP houses R 300 000		
Pavements R 200 000		
Construction of streets R 2 million		
RDP Houses R 720 000		
Reseal roads R 7,6 million		
Sewerage works R 850 000		
Upgrading of Electricity Network R 350 000		
Replace conventional meter with "pre-paid" R 1 million		
Storm water master plans		
Construction of new Reservoir		
Upgrading of storm water R 200 000		
Water infrastructure upgrade R 6,5 million		
COMMUN	ITY DEVELOPMENTAL NEEDS IDENTIFIED, BUT NOT YET ADDRESSED	
	TECHNICAL SERVICES	
Upgrade Storm water R 1 million	Manage stormwater system by doing preventative maintenance. Changes made to storwater inlets/catchpits and channels. Stormwater Masterplans in place to divert stormwater runoff around town, but needs to be budgeted.	
Street names	Street name curb stones are maintained regularly	
Upgrading of secondary roads	Not a municipal function	
Construction of storm water channels	R 230 000 budgeted for the construction of stormwater channels at low cost houses in the current financial year	

Quality of drinking water	Drinking water is tested weekly by an independent service provider, and the results are uploaded to Bergrivier Municipality's website for viewing.
Extension and paving of Kappertjie- street	Completed in previous financial year
Upgrading of storm- water- system (ASLA houses)	Manage stormwater system by doing preventative maintenance. Changes made to storwater inlets/catchpits and channels. Stormwater Masterplans in place to divert stormwater runoff around town, but needs to be budgeted.
NEV	W COMMUNITY DEVELOPMENTAL NEEDS IDENTIFIED in 2017
	TECHNICAL SERVICES
Big steel refuse containers	Containers were bought in previous financial years and placed at strategic places
Solar "geysers"	
Tar roads and storm water at low cost housing	Ongoing – R 350 000 budgeted for the construction of roads at the low cost housing, and R 230 000 budgeted for the construction of stormwater channels at low cost houses in the current financial year
Awareness campaign on water and electricity savings	Ongoing communication with public – news publications from Municipal Manager in local newspapers, and posters.
Subsurface drains Gousblom- & Daffodil- street next to grave-yard	A trench was dug in the grave yard to divert surface water away from houses
Tar of road in Riemvasmaak with tarred pavements	Ongoing – R 350 000 budgeted for the construction of roads at the low cost housing
Solar systems for all RDP houses	
Tar of pavements from High school to Petunia street	Pavements are inspected regularly and maintenance is prioritized within the available operating budget
Pavement of pedestrians behind SteyNville High School	Prioritize and place on budget. Must form part of budget prosess
Built-in toilets between Calendula- & Petunia- Streets	More information is required
Identify areas for Recycling bins	R 30 000 budgeted for refuse bins and stands in the current financial year
Purchase of new machines, tractor etc	The municipality budgets yearly for the replacement of vehicles in its capital budget
Tarring of roads and other smaller streets	R 175 000 budgeted for construction/design of roads

Pedestrian road with street lights from show grounds to town	Extension of Calendula Street completed in previous financial year.	
Storm water	Manage stormwater system by doing preventative maintenance. Changes made to storwater inlets/catchpits and channels. Stormwater Masterplans in place to divert stormwater runoff around town, but needs to be budgeted.	
More bins in street	Containers were bought in previous financial years and placed at strategic places	
Bus stop shelter	Budget	
Trees on pavements	Will be considered as part of our beautification-strategy and with reference to water-restrictions	
Extend Calendula- street	Extension of Calendula Street completed in previous financial year.	
Tar of roads in new extension	Ongoing – R 350 000 budgeted for the construction of roads at the low cost housing	
Lightning of streets. Roos- and Angelier- street		
Pavements	??????	
Upgrading of Trajekte- camp	Will be considered in the housing-pipeline	
Back yard dwellers must be regulated	Will receive attention in the revision of the Housing Strategy and Policy	
Swimming pool times, tariffs and conditions	More information is required, although standard tariffs and condition are published annually	
Calendula street speed calming	Policy to Council in September	
Recreational facilities for families	More information is required	
Vandalism at graveyards	Will be dealt with in discussions with ward committees	
Upgrading of gravel road	Gravel road from Babble en Krabbel to LB Wernich to be paved or tarred	
NEW COMMUNITY DEVELOPMENTAL NEEDS IDENTIFIED in 2018		
TECHNICAL SERVICES		
Pavements	Construction of pavements from Loop street, Aandblom street	
Subsoil drains	Subsoil drains in Gousblom and Asblom streets	
Refuse bins	Refuse bins for all households	
Street names	Quality of street kerbs to be investigated for street names	
Stormwater	Stormwater from Eskom in Fox street causes problems in Gousblom street	

Wall	Wall to be broken down in new area of Calendula street to improve sight
Signs for heavy trucks	Signs to be erected in Calendula street that prohibit heavy trucks in street
Circle	Circle to be constructed at Sarel Cilliers and Kloof intersection

COMMUNITY SERVICES – WARD 4 – PIKETBERG			
COMMUNITY DEVELOPMENTAL NEEDS IDENTIFIED AND ADDRESSED			
COMMUNITY SERVICES			
Driver's license test site R 1 million			
Sport development and upgrading of cricket fields R 2,3 million			
3 x Animal clinic visits per year			
BTO programmes			
Burglar bars and safety gates in libraries			
Library- programmes			
Law enforcement - Patrolling, road blocks, preschool education, contract DBV			
COMMUNITY DEVELOPMENT	AL NEEDS IDENTIFIED, BUT NOT YET ADDRESSED		
СС	DMMUNITY SERVICES		
Museum R 100 000	Will take need to 2019/20 budget process.		
Disaster management plan	Finalised.		
Increased Law enforcement	More law enforcement officers appointed on contract basis.		
Animal pound	Will take need to 2019/20 budget process. Agreement with Swartland SPCA in Darling.		
Upgrading of tourism facilities	Will communicate it with Piketberg Tourism Bureau and BTO.		
Playground for children	Playgrounds		
Traffic calming measurements	Policy will go to Council during September 2018 for approval.		
Review planning of show grounds	Done – Town Planning		
Maintenance of parks	Maintenance is being done as part of our annual operational budget		
Irrigation of parks	Irrigation will be considered in accordance with our maintenance strategy and the water-availability		

This is being implemented as part of our overall strategy, and within the parameters of water-restrictions			
Will be incorporated into the housing pipe-line and submitted to province for approval			
NEW COMMUNITY DEVELOPMENTAL NEEDS IDENTIFIED IN 2017			
COMMUNITY SERVICES			
Done – 2017/18			
Sport Facilities Master Plan			
Will take it to 2019/20 budget process.			
Will investigate it and will take it to 2019/20 budget process.			
Will do investigation			
Sport Facilities Master Plan			
Sport Facilities Master Plan			
ELOPMENTAL NEEDS IDENTIFIED IN 2018			
VELOPMENTAL NEEDS IDENTIFIED IN 2018  DIMMUNITY SERVICES			
Complaints about vandalism and lack of space to store equipment.			
Complaints about vandalism and lack of space to store equipment.  Vandalism especially on Watsonia field			
Complaints about vandalism and lack of space to store equipment. Vandalism especially on Watsonia field  Speed calming necessary for Calendula street  Stop signs being ignored on intersection of Piet Retief and Lang			
Complaints about vandalism and lack of space to store equipment. Vandalism especially on Watsonia field  Speed calming necessary for Calendula street  Stop signs being ignored on intersection of Piet Retief and Lang street			
Complaints about vandalism and lack of space to store equipment. Vandalism especially on Watsonia field  Speed calming necessary for Calendula street  Stop signs being ignored on intersection of Piet Retief and Lang street  Speeding of taxis in Lang street			
Complaints about vandalism and lack of space to store equipment. Vandalism especially on Watsonia field  Speed calming necessary for Calendula street  Stop signs being ignored on intersection of Piet Retief and Lang street  Speeding of taxis in Lang street  Speeding of refuse trucks needs to be investigated			
Complaints about vandalism and lack of space to store equipment. Vandalism especially on Watsonia field  Speed calming necessary for Calendula street  Stop signs being ignored on intersection of Piet Retief and Lang street  Speeding of taxis in Lang street  Speeding of refuse trucks needs to be investigated  Wall in Loop street to be painted			
Complaints about vandalism and lack of space to store equipment. Vandalism especially on Watsonia field  Speed calming necessary for Calendula street  Stop signs being ignored on intersection of Piet Retief and Lang street  Speeding of taxis in Lang street  Speeding of refuse trucks needs to be investigated  Wall in Loop street to be painted  Outdoor gym needs to be fenced			
Complaints about vandalism and lack of space to store equipment. Vandalism especially on Watsonia field  Speed calming necessary for Calendula street  Stop signs being ignored on intersection of Piet Retief and Lang street  Speeding of taxis in Lang street  Speeding of refuse trucks needs to be investigated  Wall in Loop street to be painted  Outdoor gym needs to be fenced  Water runs into neighbouring plots and needs to be managed			

### **TABLE 75: REVIEWED NEEDS OF WARD 5**

## OFFICE OF THE MUNICIPAL MANAGER – WARD 5 - EENDEKUIL

COMMUNITY DEVELOPMENTAL NEEDS IDENTIFIED AND ADDRESSED			
OFFICE OF THE MUNICIPAL MANAGER			
Thusong program			
Climate change plan			
E-Centre Eendekuil			
Golden games	Rural areas to be included to participate in the games		
сомм	UNITY DEVELOPMENTAL NEEDS IDENTIFIED, BUT NOT YET ADDRESSED		
	OFFICE OF THE MUNICIPAL MANAGER		
Transport to larger towns	No service provider could yet be found to ensure affordable transport to the larger towns. Only transport within the bigger towns have been identified and negotiations are currently taking place with them. The impact is that the taxi industry need to fulfil in this capacity		
Youth survey	A youth survey was completed and it was clear that there is a dire need in Bergrivier municipal area for the establishment of technical training institutes. Negotiations with CWP on the property in Eendekuil for technical training is currently taking place.		
WCBDC-MOU	Although no formal MOU was signed between the WCBDC and the municipality, very strong relationships were developed and a range of training programmes for the SMME's and compliance advice for small businesses is being given on a daily basis.		
Local Drug Action Committee	A LDAC committee was established in Eendekuil and the committee needs to run programmes on drug awareness. Programme also to be run on farms		
	NEW COMMUNITY DEVELOPMENTAL NEEDS IDENTIFIED in 2017		
	OFFICE OF THE MUNICIPAL MANAGER		
Small farmers (Eendekuil)	A meeting with small farmers in the Bergrivier municipal area is envisaged and the real needs and potential opportunities will then be identified.		
Drop-outs, crime (Eendekuil)	The dropout rate for all schools in Bergrivier municipal area is a major concern and serious attempts by all stakeholders will have to be made to keep the learners in school		
Job creation (Eendekuil)	It is acknowledged that job creation is a serious concern and that there is currently little new initiatives to stimulate the economy of Eendekuil. The answer on how to stimulate the Eendekuil economy is still not formulated, especially given the scarcity of land in the area.		
More awareness campaigns for youth	The municipality acknowledges that youth campaigns should address the social ills that the youth is being faced with, but it will have to be a concerted effort by a range of stakeholders as the municipality does not have sufficient capacity for youth programmes in all 9 towns.		
Community hall too expensive (Eendekuil)	All tariffs in Bergrivier municipal area are the same		
	NEW COMMUNITY DEVELOPMENTAL NEEDS IDENTIFIED in 2018		
	OFFICE OF THE MUNICIPAL MANAGER		

Forum for NGO's CBO's	and	Bergrivier Municipality needs to establish a relationship/forum with NGO's and CBO's to assist them with social development initiatives in the communities. These organisations also need assistance with funding to carry out their work in the various communities		
Community Fund		Bergrivier Municipality needs to provide funding ito a community fund for each town in the area, to develop their own community. This can also be linked to youth development programmes		
Rural Yo Programme	uth	Roll out programme to address the challenges of rural youth		
Annual Farmwork day	kers	A day to participate in sport activities, socialise, family outing and networking		vorking
OTHER GOVERNMENT DEPARTMENTS				
DEPARTMENT OF EDUCATION	D	EPARTMENT SOCIAL SERVICES	DEPARTMENT HUMAN SETTLEMENT	DEPARTMENT OF TRANSPORT PUBLIC WORKS

DEPARTMENT OF EDUCATION	DEPARTMENT SOCIAL SERVICES	DEPARTMENT HUMAN SETTLEMENT	DEPARTMENT OF TRANSPORT PUBLIC WORKS
Building of crèche and aftercare centre Eendekuil	Centre for elders (Eendekuil)	Replace "pit latrines" Eendekuil  – a programme to replace "pit latrines and/or outside toilets are being undertaken by the municipality currently	Extension of highway Eendekuil
	Present teenage pregnancy programmes (Eendekuil)	Housing for farm-workers Piket- bo-berg	Bridge & road (Eendekuil)
	Other government departments (such as Education, Social Development) need to attend municipal public meetings to give feedback to the community re projects/ needs which the municipality is not responsible for	Housing (Eendekuil)	
		Outside toilets to be build inside houses – see "pit latrines"	
DEPARTMENT OF HEALTH			
Cover at clinic and additional seats			
OFFICE OF THE MUNICIPAL MANAGER – WARD 5 - REDELINGHUYS			

## COMMUNITY DEVELOPMENTAL NEEDS IDENTIFIED AND ADDRESSED

# CFFICE OF THE MUNICIPAL MANAGER Light festival Redelinghuys Public expressed their gratitude and wishes to have it on an annual basis Thusong program Residents did not understand what it was, but when it was explained, they were grateful, especially as the next Thusong will be in Redelinghuys on 15 September 2018

Climate change plan			
Golden games			
COMMUNITY DEVELOPMENTAL NEEDS IDENTIFIED, BUT NOT YET ADDRESSED			
	OFFICE OF THE MUNICIPAL MANAGER		
Transport to larger towns	No service provider could yet be found to ensure affordable transport to the larger towns. Only transport within the bigger towns have been identified and negotiations are currently taking place with them. The impact is that the taxi industry needs to fulfil in this capacity		
Youth survey	A youth survey was completed and it was clear that there is a dire need in Bergrivier municipal area for the establishment of technical training institutes. Negotiations with CWP on the property in Eendekuil for technical training is currently taking place. REdelinghuys expressed their input that this is a high priority.		
WCBDC-MOU	Although no formal MOU was signed between the WCBDC and the municipality, very strong relationships were developed and a range of training programmes for the SMME's and compliance advice for small businesses is being given on a daily basis. An open day for SMME's in Redelinghuys is requested. A whatsapp group on LED is to be established to share opportunities and information.		
Local Drug Action Committee	Alcohol and drug abuse is a big problem in Redelinghuys, esp amongst the youth. A LDAC committee needs to be established together with roleplayers such as Andolene Somers from Dept of Education and SAPS.		
	NEW COMMUNITY DEVELOPMENTAL NEEDS IDENTIFIED in 2017		
	OFFICE OF THE MUNICIPAL MANAGER		
More awareness campaigns for youth	The municipality acknowledges that youth campaigns should address the social ills that the youth is being faced with, but it will have to be a concerted effort by a range of stakeholders as the municipality does not have sufficient capacity for youth programmes in all 9 towns.		
Installation of landlines (Redelinghuys)	Community indicated that it is not a priority any more due to the financial impact thereof and that cellphones replaced land lines.		
Small businesses (Redelinghuys)	Discussions with potential investors on a project in cultural tourism is currently being conducted and the intention is to develop small businesses in the tourism industry. The registration of SMME's need to be done		
Local development (Redelinghuys)	See above. The community request that the municipality reconsider the houseshop policy as foreigners open shops. Community wants to know why foreigners obtain licenses, but not the local residents of REdelinghuys		
Day-care centre (Redelinghuys)	The request for a day care centre will be forwarded to the ECD forum and the Department of Social Services. It was indicated there is discussions with Anal Green Trust Solar Farm on their contribution to Redelinghuys and include a crèche in Redelinghuys and an outdoor gym. The company is in need of land for a crèche and they have been requested to submit a formal request to the municipality.		
NEW COMMUNITY DEVELOPMENTAL NEEDS IDENTIFIED in 2018			
OFFICE OF THE MUNICIPAL MANAGER			

Foreigners taking over business opportunities	It is a major problem in Redelinghuys and a request to Council has been made to change the policy on house shops to state that only SA citizens can qualify. They have also requested that TAWAKEL needs to be investigated due to alleged illegal activities taking place		
Indigent	Only 39 families in Redelinghuys have registered as indigent. There was consensus that more should qualify. A request was made that more detailed information should be given at the next ward committee meeting and that the ward committee be given the list of registered families as to determine on who have not registered yet.		
School hostel debt to Municipality	It has been brought to the municipality's attention that the school hostel is allegedly in arrears and the school hostel has been encouraged to make an arrangement with the municipality. It will be investigated and it will be taken up with the Department of Education.		
Client service officials to attend IDP meetings	The community requests that the client service and key officials in each town should attend the public meetings.		
Use of the community hall	Complaints have been received on the use of the community hall. The public experiences that municipal officials in Redelinghuys block the use and that the applications for the free use of the hall is not being allowed. The public also complained that there are no supervisors at the community hall and that it cannot be used after hours as there is nobody to lock the hall.		
Aftercare	Need for an aftercare faci	ity for learners in Redelinghuys	
Soup kitchen	A soup kitchen in the com	munity hall	
	OTHER	GOVERNMENT DEPARTMENTS	
DEPARTMENT OF EDUCATION	DEPARTMENT SOCIAL SERVICES	L DEPARTMENT HUMAN SETTLEMENT	DEPARTMENT OF TRANSPORT PUBLIC WORKS
		Outside toilets to be build	
	Building for soup kitch (Redelinghuys)	en inside houses – the municipality commenced with a programme to replace the outside toilets	
		municipality commenced with a programme to replace the outside toilets	
DEPARTMENT OF HEALTH	(Redelinghuys)  Not readily available services accessible	municipality commenced with a programme to replace the outside toilets	
	(Redelinghuys)  Not readily available services accessible	municipality commenced with a programme to replace the outside toilets	
HEALTH  Visit Redelinghuys only twice per week. Dr is not	(Redelinghuys)  Not readily available services accessible	municipality commenced with a programme to replace the outside toilets	IL
HEALTH  Visit Redelinghuys only twice per week. Dr is not	(Redelinghuys)  Not readily available services accessible  CORPORAT	municipality commenced with a programme to replace the outside toilets  or	
HEALTH  Visit Redelinghuys only twice per week. Dr is not	(Redelinghuys)  Not readily available services accessible  CORPORAT	municipality commenced with a programme to replace the outside toilets  or  E SERVICES – WARD 5 - EENDEKU	

Uniform zoning scheme			
COMMUNITY DEVELOPMENTAL NEEDS IDENTIFIED, BUT NOT YET ADDRESSED			
CORPORATE SERVICES			
	NEW COMMUNITY DEVELOPMENTAL NEEDS IDENTIFIED in 2017		
CORPORATE SERVICES			
	NEW COMMUNITY DEVELOPMENTAL NEEDS IDENTIFIED in 2018		
	CORPORATE SERVICES		
Advertising of positions	Municipality should not only post advertisements for posts at the municipality, but also at more strategic places such as community hall, shops, etc.		
	CORPORATE SERVICES – WARD 5 - REDELINGHUYS		
COM	IMUNITY DEVELOPMENTAL NEEDS IDENTIFIED AND ADDRESSED		
	CORPORATE SERVICES		
Bergrivier "estuary"			
Uniform zoning scheme	Uniform zoning scheme		
COMMU	NITY DEVELOPMENTAL NEEDS IDENTIFIED, BUT NOT YET ADDRESSED		
	CORPORATE SERVICES		
	NEW COMMUNITY DEVELOPMENTAL NEEDS IDENTIFIED in 2017		
	CORPORATE SERVICES		
	NEW COMMUNITY DEVELOPMENTAL NEEDS IDENTIFIED in 2018		
	CORPORATE SERVICES		
COMMUN	COMMUNITY NEEDS – WARD 5 – SECOND REVIEW OF FOURTH GENERATION IDP		
COMMUNITY DEVELOPMENTAL NEEDS IDENTIFIED AND ADDRESSED			

FINANCIAL SERVICES			
Households receive indigent grants (Can't be quantified per ward)			
Eendekuil Payment rate: Klippiesdorp- 61.52 %, Industrial area-108.04 %, Mun.area-40.21 %, RDP houses-53.66 %			
Redelinghuys Payment rate: Mun.area- 100.45 %, RDP area-69.11 %			
COMMUNITY DEVELO	COMMUNITY DEVELOPMENTAL NEEDS IDENTIFIED, BUT NOT YET ADDRESSED		
	FINANCIAL SERVICES		
NEW COMM	UNITY DEVELOPMENTAL NEEDS IDENTIFIED in 2017		
	FINANCIAL SERVICES		
Write of debts (Eendekuil)			
NEW COMM	UNITY DEVELOPMENTAL NEEDS IDENTIFIED in 2018		
	FINANCIAL SERVICES		
Indigents	Municipality must visit homes with bed ridden people who will qualify for indigence. The community will help to identify the applicable households		
FINAN	CIAL SERVICES – WARD 5 - REDELINGHUYS		
COMMUNITY DE	VELOPMENTAL NEEDS IDENTIFIED AND ADDRESSED		
	FINANCIAL SERVICES		
COMMUNITY DEVELO	PMENTAL NEEDS IDENTIFIED, BUT NOT YET ADDRESSED		
	FINANCIAL SERVICES		
NEW COMMUNITY DEVELOPMENTAL NEEDS IDENTIFIED in 2017			
FINANCIAL SERVICES			
NEW COMM	UNITY DEVELOPMENTAL NEEDS IDENTIFIED in 2018		

		FINANCIAL SERVICES	
Indigent subsidy	Some families cannot qualify for indigent as there are too many people on one property.		
Transfer of title deeds	Too many poor families do not have testaments and houses cannot be transferred after the death of the parents		
Tariff of community hall	The question was posed what the tariff of the community hall is being used for as the hall is not being maintained.		
Home visits	The question was posed of whether the information obtained from home visits are being treated as confidential		
	TECHNICAL SERVICES - EENDEKUIL		
CON	MUNITY D	EVELOPMENTAL NEEDS IDENTIFIED AND ADDRESSED	
		TECHNICAL SERVICES	
Sewerage Eendekuil R 4.4	m		
Construction of streets			
Bridge in Eendekuil			
Upgrading of electricity network			
Replace conventional electricity meters with pre-paid			
Construction Katrivier-pipeline R 1.13 m (Eendekuil)			
Storm water plans			
Roads resealed/ paving			
COMMUNITY DEVELOPMENTAL NEEDS IDENTIFIED, BUT NOT YET ADDRESSED			
TECHNICAL SERVICES			
Ground water investigatio	n Eendekuil	Onderhewig aan die MIG toekenning.	
	NEW COMIN	MUNITY DEVELOPMENTAL NEEDS IDENTIFIED in 2017	
TECHNICAL SERVICES			
Taxi rank facilities a (Eendekuil)	and toilet	Onderhewig aan die Begroting vir die 2019/2020 jaar onderhewig aan goedkeuring.	
Sewerage system (Eendekuil)  Word begroot jaarliks, onderhewig aan MIG toekenning en of interne be en beskikbaarhied van fondse		Word begroot jaarliks, onderhewig aan MIG toekenning en of interne begroting en beskikbaarhied van fondse	
Toilets in Noord- street: gate "vaalblok" (Eendekuil)		Behuising moet aansoek doen vir befondsing vir die herstel van die Toilette	

Roads not finished yet (Eendekuil)	Onderhewig aan die beskikbaarheid van fondse en goedkeuring van die jaarlikse begroting	
Fencing of storm water channel (Eendekuil)	Sal uit die bedryfsbegroting gedoen jaarliks	
Sewerage system to be fixed (Eendekuil)	Onderhewig aan die begrotings	
Disabled access for disabled people (Eendekuil)	Word beplan in die bedryfsbegroting	
NEW COM	MUNITY DEVELOPMENTAL NEEDS IDENTIFIED in 2018	
	TECHNICAL SERVICES	
Pavements	Pavements along Main Road	
Kerbs	Cheddar street to get kerbs	
Reseal of streets	Reseal of Cheddar street	
New streets	New streets in Eendekuil	
Speed calming	Speed calming in Dahlia, Gousblom and Rossouw streets	
Stormwater	Upgrading of areas where stormwater is collected	
Pedestrian crossing	Pedestrian crossing in main road on turn	
Street lights	Street lights among main road	
WAR	D 5 – REDELINGHUYS – TECHNICAL SERVICES	
COMMUNITY	DEVELOPMENTAL NEEDS IDENTIFIED AND ADDRESSED	
	TECHNICAL SERVICES	
Sewerage Redelinghuys R 10.9 m		
Floodlights Redelinghuys		
Construction of streets		
Upgrading of electricity network		
Replace conventional electricity meters with pre-paid		
Storm water plans		
Roads resealed/ paving		
COMMUNITY DEVELOPMENTAL NEEDS IDENTIFIED, BUT NOT YET ADDRESSED		
TECHNICAL SERVICES		

Control over "land fill site" Redelinghuys	Are in the process of obtaining quotations to clear the area and cover the material on site. Are not able to man the facility due to personnel constraints		
Maintenance of roads (Aandblom, Kotze, Keerom) Redelinghuys	Roads are maintained as required		
NEW COM	MMUNITY DEVELOPMENTAL NEEDS IDENTIFIED in 2017		
	TECHNICAL SERVICES		
Bus stop (Redelinghuys)	Budget		
Corner light Chrismathys lane(Redelinghuys)			
Refuse bins at homes (Redelinghuys)	Bergrivier Municipality do not have refuse trucks are able to empty bins, and supply households with black, clear and green bags for the collection of waste		
Tarring of roads in Aandblom, Engelbrecht and Smit streets	Budget		
Pavements in Oelofberg street and Aandblom street (Redelinghuys)	Budget		
Upgrade drains at HOP houses(Redelinghuys)	Budget		
NEW COM	MMUNITY DEVELOPMENTAL NEEDS IDENTIFIED in 2018		
	TECHNICAL SERVICES		
Street lights	Chrismathys street, Sonskyn street, Rus street, Engelbrecht street		
Landfill site	Gates at land fill sites as illegal dumping is taking place		
Roads	Construction and maintenance of roads in Engelbrecht -, Aandblom -, Kotze -, Keerom -, Minnaar -, and Smit Streets		
Municipal store	Water is in terrain and needs to be drained		
Refuse	Refuse bins for households		
	Additional refuse bins in Olofberg street		
Stormwater	Stormwater system in Aandblom street, Sonskyn street and Chrismathys street		
(	COMMUNITY SERVICES – WARD 5 – EENDEKUIL		
COMMUNITY DEVELOPMENTAL NEEDS IDENTIFIED AND ADDRESSED			
COMMUNITY SERVICES			
Animal clinic visits 3 years			

Law enforcement		
COMMUNITY DEVELOPMENTAL NEEDS IDENTIFIED, BUT NOT YET ADDRESSED		
	COMMUNITY SERVICES	
Speed calming at entrance of town – Eendekuil Will be investigated		
NEW COMI	MUNITY DEVELOPMENTAL NEEDS IDENTIFIED in 2017	
	COMMUNITY SERVICES	
Netball court needs upgrade, cricket court (Eendekuil)	Will be accommodated on the Sport Facilities Master Plan	
Library programmes (Eendekuil)	Monthly programmes as well as during school holidays.	
Speed calming (Eendekuil)	Policy will go to Council during September 2018 for approval.	
Disabled access for disabled people (Eendekuil)	All public facilities	
Community hall needs curtains (Eendekuil)	Will receive attention as part of our operational expenditure and if funds are available	
NEW COMI	MUNITY DEVELOPMENTAL NEEDS IDENTIFIED in 2018	
	COMMUNITY SERVICES	
Housing	Housing for backyard dwellers	
	Services for back yard dwellers	
	Solar panels for residential properties	
	Housing for the elderly	
	Housing/Agrivillage for farm communities	
Community hall	Fans or air conditioning at community hall	
	Less than a 100 chairs at community hall – needs to be replaced	
	Curtains needed for hall	
	Stove does not work and not enough crockery	
	Toilets are blocked and windows broken at the toilets at the community hall	
	Toilets are blocked and windows broken at the toilets at the community hall  Wait up to 3 months for deposit to be returned. Process needs to be quicker	
Sport	Wait up to 3 months for deposit to be returned. Process needs to be quicker	

		rpose sport field: MOU between Bergrivier Municipality and farm owner nylei Primary School	
Play parks	Play park areas (pitch) is very hard and needs to be replaced		
Traffic	Heavy ve	chicles in residential areas causing concern for safety and general flow	
	Speed ca	lming in Main road from Hopland	
Graveyard	Long teri	m plans for graveyard needs to be developed	
	Toilets a	nd a water point (tap) at graveyard	
Fire services	Fire serv	ices need to be improved	
Library	Children	department in library only 2 tables	
Bus route, taxi rank and shelter		ablished and completed. It must be safe for pedestrians and passengers cles to turn	
Public toilet facilities	Needs to	be constructed	
СОМ	IMUNITY S	ERVICES – WARD 5 – REDELINGHUYS	
COMMUNITY	DEVELOP	MENTAL NEEDS IDENTIFIED AND ADDRESSED	
	(	COMMUNITY SERVICES	
Animal clinic visits 3 years			
Library programmes			
Law enforcement			
BTO-Marketing Piket-bo-berg			
COMMUNITY DEV	/ELOPMEN	TAL NEEDS IDENTIFIED, BUT NOT YET ADDRESSED	
	COMMUNITY SERVICES		
Incorporate Redelinghuys in sport structure		Bergrivier Sport Council busy with sport structure in all towns.	
Public toilettes in Redelinghuys (Identify land)		Will be investigated	
Replace stop signage Redelinghuys		Done	
Cleaning of cemetery and illegal dumping of waste (Redelinghuys)		Community Services: Illegal dumping to be managed by law enforcement and technical services	
Public toilettes in Redelinghuys		Investigation whether the scope of the need justifies such a facility, and available land and possible funding required	
NEW COMMUNITY DEVELOPMENTAL NEEDS IDENTIFIED in 2017			
COMMUNITY SERVICES			

Equipment for cricket, netball, chess, pool, darts (Redelinghuys  Will give needs to Bergrivier Sport Council		
Law enforcement (Redelinghuys)	Regular law enforcement in all towns.	
Upgrading of tennis court, netball court and "jukskei" court (Redelinghuys)	Will be accommodated on the Sport Facilities Master Plan	
Redelinghuys pavilion at sport grounds	Will be accommodated on the Sport Facilities Master Plan	
Beautification of entrance - Redelinghuys	Being considered as part of our overall strategy	
Rental of community hall too expensive - Redelinghuys	Council annually determines the fees. Specific requests need to be tabled by ward committees during the budget process	
Swimming pool and fencing (Redelinghuys)	Sport Facilities Master Plan	
Fencing of sport ground (Redelinghuys)	Sport Facilities Master Plan	
Swimming pool	Funding unlikely to be available in the current MTEF, and a challenging issue due to water-restrictions	
Upgrading of playground (Redelinghuys)	Will be considered alongside our funding strategy for parks	
Speed bumps in Oelofberg- Chrismathys laan, Aandblom and Sonskyn str (Redelinghuys)	Policy to council in September	
NEW COMMUNITY DEVELOPMENTAL NEEDS IDENTIFIED to 2019		

# NEW COMMUNITY DEVELOPMENTAL NEEDS IDENTIFIED in 2018

COMMUNITY SERVICES		
Graveyard Need temporary toilets during funerals		
	Walls to be restored and painted	
	Graveyard to be fenced	
	Trees were planted, but died due to drought. New trees required	
	General neatness of graveyard to be improved	
	Sliding gate at graveyard	
Housing	Need to understand what the current process is	
Job creation	Children of Redelinghuys do not get any jobs, with specific reference to law enforcement officials	
Sport	Pavillion needs to be protected against rain	
	Cloakrooms: close between kitchen and cloakrooms	
	Use the property as dual purpose as a hall and for rugby	
	Club house has no blinds	
	Rugby needs a score board	

	Pave the entrance into sport grounds	
	Beautify the wall around the sport field	
	Tennis court and jukskei court incomplete	
Law enforcement	Farmers use unlicensed drivers	
	Reckless drivers in Olof Bergh Street, esp on a Friday afternoon	
Traffic	Stop in Smith Street required	
Recreation	No recreational facilities	
	Upgrading of the park (perhaps synthetic grass)	
Community hall	Cutlery was included, but is not available anymore	
	No supervision at community hall	
	Gutters need to be fixed	

## TABLE 76: REVIEWED NEEDS OF WARD 6

OFFICE OF THE MUNICIPAL MANAGER – WARD 6 - AURORA			
COMMUNITY DEVELOPMENTAL NEEDS IDENTIFIED AND ADDRESSED			
	OFFICE OF THE MUNICIPAL MANAGER		
Golden Games			
Climate change plan			
СОММ	JNITY DEVELOPMENTAL NEEDS IDENTIFIED, BUT NOT YET ADDRESSED		
	OFFICE OF THE MUNICIPAL MANAGER		
Survey of SMME's	A survey of SMME's is currently being conducted and a Forum will be established once the SMME's have registered with the municipality. The data will be given to the WCBDC as well		
A youth survey was completed and it was clear that there is a dire need in Bergrivier municipe area for the establishment of technical training institutes. Negotiations with CWP on the property in Eendekuil for technical training is currently taking place.			
Climate change plan	A climate change plan has been approved, but the drought clearly outlined the impact of the climate change. Considerable work was done to the ensure that Velddrif is becoming less dependant on the water infrastructure it has to share with other municipalities		
MOU with WCBDC	Although no formal MOU was signed between the WCBDC and the municipality, very strong relationships were developed and a range of training programmes for the SMME's and compliance advice for small businesses is being given on a daily basis.		
"Local Drug Action Committee"	A LDAC committee was established in Noordhoek and a range of awareness programmes is to be implemented during the year		

NEW COMMUNITY DEVELOPMENTAL NEEDS IDENTIFIED IN 2017				
	OFFICE OF THE MUNICIPAL MANAGER			
Programme for "school drop outs"				
N	IEW COMMUNITY DEVELOPMEN	TAL NEEDS IDENTIFIED IN	2018	
	OFFICE OF THE MUN	ICIPAL MANAGER		
SMME's working from home get complaints from neighbours due to noise of machinery used eg woodworking machinery, machinery used to work on vehicles, etc. Facilities in the form of units are required where people can conduct their enterprises without disturbing residential property owners			es, etc. Facilities in the form	
Drug abuse	Drug and Alcohol abuse in commur	nity a very big concern		
	OTHER GOVERNMEN	IT DEPARTMENTS		
DEPARTMENT OF EDUCATION	DEPARTMENT OF HEALTH	DEPARTMENT SOCIAL SERVICES	DEPARTMENT HUMAN SETTLEMENT	
Programme for "school drop outs"	More clinic days. Currently only on Wednesdays			
The use of the old schools needs to be discussed. Perhaps an old age home?				
Participation of Head of school needs attention				
ABET classes				
Misuse of drugs at hostel by scholars				
SAPS				
Visible policing by SAPS				
OF	OFFICE OF THE MUNICIPAL MANAGER – WARD 6 - DWARSKERSBOS			
СО	COMMUNITY DEVELOPMENTAL NEEDS IDENTIFIED AND ADDRESSED			
OFFICE OF THE MUNICIPAL MANAGER				
Golden Games				
Climate change plan				
COMMUNITY DEVELOPMENTAL NEEDS IDENTIFIED, BUT NOT YET ADDRESSED				

	OFFICE OF THE MUNICIPAL MANAGER		
Survey of SMME's	of A survey of SMME's is currently being conducted and a Forum will be established once the SMME's have registered with the municipality. The data will be given to the WCBDC as well		
Youth survey	A youth survey was completed and it was clear that there is a the establishment of technical training institutes. Negotiation for technical training is currently taking place.	=	-
Climate change plan	A climate change plan has been approved, but the drought change. Considerable work was done to the ensure that Ve water infrastructure it has to share with other municipalities		
MOU with WCBDC	Although no formal MOU was signed between the WC relationships were developed and a range of training prog advice for small businesses is being given on a daily basis.		
"Local Drug Action Committee"	A LDAC committee was established in Noordhoek and a rimplemented during the year. No programme in Dwars Dwarskersbos needs their own committee or be included into	kersbos and it needs to be	
	NEW COMMUNITY DEVELOPMENTAL NEEDS ID	ENTIFIED IN 2017	
	OFFICE OF THE MUNICIPAL MANA	GER	
Programme for "school drop outs"	for "school all stakeholders will have to be made to keep the learners in school		
	NEW COMMUNITY DEVELOPMENTAL NEEDS ID	ENTIFIED IN 2018	
	OFFICE OF THE MUNICIPAL MANA	GER	
Year Programme	7 1 1 1 1 1 1 1 1 1		
	OTHER GOVERNMENT DEPARTME	NTS	
DEPARTME NT OF EDUCATIO N	DEPT OF TRANSPORT	DEPARTMENT SOCIAL SERVICES	DEPARTM ENT HUMAN SETTLEME NT
Programme for "school drop outs"	Need to know when main road will be upgraded. Wants to know if R 27 Road is on provincial strategy		
	OFFICE OF THE MUNICIPAL MANAGER – WARD 6 - NOORDHOEK		
	COMMUNITY DEVELOPMENTAL NEEDS IDENTIFIE	D AND ADDRESSED	
	OFFICE OF THE MUNICIPAL MANA	GER	
Golden Games			

Climate change plan	
Thusong program	
Premises and funding needed for informal traders	
E-Centre in Noordhoek	
COMMUNITY DEVELOPME	NTAL NEEDS IDENTIFIED, BUT NOT YET ADDRESSED
OFFICE	OF THE MUNICIPAL MANAGER
Survey of SMME's	A survey of SMME's is currently being conducted and a Forum will be established once the SMME's have registered with the municipality. The data will be given to the WCBDC as well
Youth survey	A youth survey was completed and it was clear that there is a dire need in Bergrivier municipal area for the establishment of technical training institutes. Negotiations with CWP on the property in Eendekuil for technical training is currently taking place.
Climate change plan	A climate change plan has been approved, but the drought clearly outlined the impact of the climate change. Considerable work was done to the ensure that Velddrif is becoming less dependant on the water infrastructure it has to share with other municipalities
MOU with WCBDC	Although no formal MOU was signed between the WCBDC and the municipality, very strong relationships were developed and a range of training programmes for the SMME's and compliance advice for small businesses is being given on a daily basis.
Implementation of "precinct plan"	The precinct plan can only be implemented once funding has been secured. Some aspects of the precinct plan is however enjoying attention such as Pelican Park and Bokkomlaan.
Land for small farmers	A meeting with small farmers in the Bergrivier municipal area is envisaged and the real needs and potential opportunities will then be identified.
"Local Drug Action Committee"	A LDAC committee was established in Noordhoek and a range of awareness programmes is to be implemented during the year
Tuk- tuks	Negotiations with a service provider is currently being undertaken to implement in Velddrif and Porterville. A financial viability study first needs to be conducted to ensure the sustainability of such a service
NEW COMMUNITY DEVELOPMENTAL NEEDS IDENTIFIED in 2017	
OFFICE	OF THE MUNICIPAL MANAGER
Noordhoek – job creation	The registration of SMME's will be a first attempt on creating an environment where people can support themselves. It is acknowledge that not all want to have businesses and prefer to work somewhere. The extent of job creation in and for Noordhoek is not known yet and needs to be investigated.

Agriculture develop-ment of small farmers Noordhoek	A meeting with small farmers in the Bergrivier municipal area is envisaged and the real needs and potential opportunities will then be identified.		
Programme for "school drop outs"	The dropout rate for all schools in Bergrivier municipal area is a major concern and serious attempts by all stakeholders will have to be mad to keep the learners in school		•
NEW COMMUNI	TY DEVELOPMENTAL N	EEDS IDENTIFIED in 2018	
OFF	ICE OF THE MUNICIPAL	MANAGER	
Informal trading area	When will be it be co	mpleted	
ОТН	IER GOVERNMENT DEP	ARTMENTS	
DEPARTMENT OF EDUCATION	DEPARTMENT OF HEALTH	DEPARTMENT SOCIAL SERVICES	DEPARTMENT HUMAN SETTLEMENT
Noordhoek –amalgamation of schools – primary and 1 secondary school	1 Extension of clinic & wheelchair friendly	Retirement home	Housing
Programme for "school drop outs"	Need for shelter at Noordhoek hall for people waiting for ambulance		Outside toilets in Oublok to inside Noordhoek
Xhosa primary school			
С	ORPORATE SERVICES - A	AURORA	
COMMUNITY DEVE	LOPMENTAL NEEDS IDI	ENTIFIED AND ADDRESSED	)
	CORPORATE SERVI	CES	
Develop "Precinct plan"			
Uniform zoning scheme			
COMMUNITY DEVELOP	MENTAL NEEDS IDENTII	FIED, BUT NOT YET ADDRE	SSED
	CORPORATE SERVI	CES	
NEW COMMUNITY DEVELOPMENTAL NEEDS IDENTIFIED in 2017			
	CORPORATE SERVICES		
NEW COMMUNITY DEVELOPMENTAL NEEDS IDENTIFIED in 2018			
CORPORATE SERVICES			

Law enforcement on house shop	Action against illegal house-shops does not take place and/or take too long. By-law must be strictly applied		
Land	Land must be available for light/service industries		
Tourism	Street map indicating tourist information must be displayed after municipal office hours. Currently the only map of Aurora is inside the municipal offices		
Lack of productivity	A general comment was made on municipal officials and service providers delivering work of a poor performance. It often leads to situations where the work has to be repeated. Some works are even left unfinished.		
Staff	It is requested that the organogram with names and telephone numbers of responsible staff of each directorate be put up at Aurora. This can assist in ensuring that complaints are addressed and/or escalated if not addressed.		
Selection and recruitment	There is a general impression that the selection and recruitment process of the municipality is not trusted. Nepotism, favouring etc have been mentioned. i		
	CORPORATE BUSINESS - DWARSKERSBOS		
сомми	NITY DEVELOPMENTAL NEEDS IDENTIFIED AND ADDRESSED		
	CORPORATE SERVICES		
Develop "Precinct plan"			
Uniform zoning scheme			
COMMUNITY DEVELOPMENTAL NEEDS IDENTIFIED, BUT NOT YET ADDRESSED			
CORPORATE SERVICES			
NEW Co	NEW COMMUNITY DEVELOPMENTAL NEEDS IDENTIFIED in 2017		
	CORPORATE SERVICES		
NEW Co	DMMUNITY DEVELOPMENTAL NEEDS IDENTIFIED in 2018		
CORPORATE SERVICES			
CORPORATE SERVICES - NOORDHOEK			
COMMUNITY DEVELOPMENTAL NEEDS IDENTIFIED AND ADDRESSED			
CORPORATE SERVICES			
Develop "Precinct plan"			
Uniform zoning scheme			

COMMUNITY DEVELOPMENTAL NEEDS IDENTIFIED, BUT NOT YET ADDRESSED				
CORPORATE SERVICES				
		NEW COMMUNITY DEVELOPMENTAL NEEDS IDENTIFIED in 2017		
	CORPORATE SERVICES			
Noordhoek Pelican resort - expe	beach ect info	Municipal resorts are managed by the Directorate Community Services. Proposals for redevelopment of Pelican beach resort were drafted in consultation with the community and the most favoured option was approved by Council.		
Noordhoek for churches		The Municipality does not own land zoned for churches in Noordhoek at present. Land owners may apply to the Municipality for rezoning of privately owned properties to allow the use thereof for church purposes.		
NEW COMMUNITY DEVELOPMENTAL NEEDS IDENTIFIED in 2018				
		CORPORATE SERVICES		
		FINANCIAL SERVICES - AURORA		
		COMMUNITY DEVELOPMENTAL NEEDS IDENTIFIED AND ADDRESSED		
		FINANCIAL SERVICES		
	CON	IMUNITY DEVELOPMENTAL NEEDS IDENTIFIED, BUT NOT YET ADDRESSED		
		FINANCIAL SERVICES		
		NEW COMMUNITY DEVELOPMENTAL NEEDS IDENTIFIED in 2017		
		FINANCIAL SERVICES		
	NEW COMMUNITY DEVELOPMENTAL NEEDS IDENTIFIED in 2018			
		FINANCIAL SERVICES		
Handling of cash		e is no safe with cashier at municipal office, the cash is being taken home creating risk. F4s did not the cash for a period which increased the risk.		
Indigent applicatio ns		ouncillors are aware of people qualifying for indigent assistance, but is also aware that the potential nts cannot get to the municipal offices. It is requested that the municipality must visit these people		

WARD 6 – NOORDHOEK – TECHNICAL SERVICES				
COMMUNITY DEVELOPMENTAL NEEDS IDENTIFIED AND ADDRESSED				
TECHNICAL SERVICES				
Storm water- plan for Velddrif				
"Potholes" in especially Church street				
Weigh bridge in Velddrif				
"Landfill site" in Velddrif rehabilitated				
"Recycling"				
Housing 107 in Noordhoek				
Electricity network renewals				
Pavements				
Roads reseal and new roads				
Replace conventional meters with "pre-paid"				
Sewerage Aurora (R 2,9 mil) and Velddrif (R 69 m)				
COMMUN	ITY DEVELOPMENTAL NEEDS IDENTIFIED, BUT NOT YET ADDRESSED			
	TECHNICAL SERVICES			
Storm water in Noordhoo and Aurora	Storm water channels are services regularly in both Noordhoek and Aurora. Services include cleaning of vegetation and any obstructions. The stormwater system is managed by doing preventative maintenance in both Noordhoek and Aurora. Services include cleaning of vegetation and any obstructions. R 60 000 has been budgeted in the current financial year for cement ditches in Aurora			
Street lights Primrose Stree	Repairs to street lights is the responsibility of the electricians, thus complaints should be directed to them.			
Upgrade old cemetery Noordhoek	n Will investigate.			
Swimming pool Noordhoek	n Project is not feasible.			
Play park in Noordhoo inadequate	Will investigate			

	TOOKTIT GENERATION INTEGRATED DEVELOPMENT FLAN : 2017 - 2022			
Street lights in Trewal street	Repairs to street lights is the responsibility of the electricians, thus complaints should be directed to them.			
Awareness of recycling of waste	Multiple awareness projects have already occurred such as distribution of pamphlets and public notices explaining "the three bag system". Distribution thereof was done through VVSG workers. VVSG workers attended a waste management course giving then the required knowledge to engage with the public and inform them on recycling processes and methods.			
Reseal roads in Noordhoek	Roads are resealed as assessed based on their condition. Thus if needed there will be budgeted accruing to available funds. The municipality has a yearly capital budget for the reseal and construction of streets where streets have deteriorated to such a point that it needs to be resealed. All streets are inspected and after the visual inspection all the streets to be resealed are prioritized according to the condition of the street to determine which streets are to be resealed within the available capital budget			
Public toilets	Maintenance of public toilets is not easy as we do not get co-operation from the end users. That being said we service the toilets as we try to keep it up to standard.			
Noordhoek community hall- equipment and new chairs	2019/2020 budget.			
NEW	COMMUNITY DEVELOPMENTAL NEEDS IDENTIFIED in 2017			
TECHNICAL SERVICES				
Water security (awareness of savings)	Public notices and strict law-enforcement is in place to manage the crisis. Ongoing communication with public – news publications from Municipal Manager in local newspapers, and posters.			
Transfers of homes in Hoog street	Will investigate			
Noordhoek – Upgrading of parking area at Noordhoek school	Suggestion for upgrading is needed and can be looked at for the book year 2019 / 2020. Prioritize and place on budget. Must form part of budget process			
Noordhoek – play park in "Oublok"	"Oublok" has no playground but does have open spaces covered by grass. The area is well maintained.			
Cleaning of Noordhoek immediately	VVSG workers and EPWP workers are deployed and clean Noordhoek daily. Operational – provision is made with the appointment of temporary staff and EPWP workers to address the problem and clean the area daily			

Repairs to street lights is the responsibility of the electricians, thus complaints should be

For the municipality to provide solar geysers it needs to be funded by the government

Rehabilitation	of	"riool-
kanaal_Watsonia/Nerina str		

Noordhoek - flood lights in

Noordhoek - benches and

"walkways" at "Die mond"

Noordhoek - Solar geysers

More details needed.

directed to them.

Benches will be provided in book year 2018/2019.

as we do not have the funds to cover a project like that.

vlei area

Noordhoek – street lights Roos street	n Repairs to street lights is the responsibility of the electricians, thus complaints should be directed to them.		
Noordhoek - "Vibracrete wall in Albatros lane to sto sand	The vibracrete was removed in certain areas to accommodate the new housing		
Noordhoek - GAP housing	Housing pipeline will be finalised soon.		
Noordhoek – fixing o	Roads are maintained as needed. All roads are serviced weekly. The majority of potholes occur during the winter months, and a large number of potholes then need to be repaired. Priority is given to potholes in roads with a high traffic volume, and all roads are inspected regularly. The municipality also have a yearly capital budget for the reseal and construction of streets where streets have deteriorated to such a point that it needs to be resealed.		
Noordhoek – wide Watsonia str on 90*turn an Albatros str	More details are needed. A netition is also needed if any roads need to be		
Noordhoek – entrance roa on NW-side	d More details needed.		
Noordhoek – pavements	Paving is done as budgeted. Thus is done few sidewalks at a time per book year as funding is limited. R 200 000 has been budgeted in the current financial year pave sidewalks in Velddrif		
Noordhoek – 1 seater for events	More details needed.		
Beautification on entrance into Noordhoek	Construction of a notice board was done. Trees were planted and area is maintained daily.		
Noordhoek – upgrade o	Road is maintained as needed but taring process is needed thus funding will be available in future book years Prioritize and place on budget. Must form part of budget process		
"mesh fencing" aroun Noordhoek graveyard	d Will investigate		
A Green park in Noordhoek	Due to water shortages it will be impossible to construct a green playground		
NE	W COMMUNITY DEVELOPMENTAL NEEDS IDENTIFIED in 2018		
TECHNICAL SERVICES			
Privatising of cleaning services in Noordhoek	Appoint small contractors to clean Noordhoek and divide area. If area is not clean, then contractor should not get payment		
Lighting	Various areas in Noordhoek are dark and needs lighting, especially in Neptune street. The need for high mast lights should be investigated		
Cleaning of streets	More workers are needed to clean the streets in Noordhoek		
WARD 6 – TECHNICAL SERVICES - AURORA			
COMMUNITY DEVELOPMENTAL NEEDS IDENTIFIED AND ADDRESSED			

TECHNICAL SERVICES				
"Recycling"				
Pavements				
Water - boreholes in Aurora (R 320 000)				
Roads reseal and new roads				
Replace conventional meters with "pre-paid"				
Sewerage Aurora (R 2,9 mil) and Velddrif (R 69 m)				
COMMUNITY DEVELOPMENTAL NEEDS IDENTIFIED, BUT NOT YET ADDRESSED				
TECHNICAL SERVICES				
Aurora speed calming	Policy to Council in September			
Irrigation of parks	Water restrictions.			
Storm water in Noordhoek and Aurora	Storm water channels are services regularly in both Noordhoek and Aurora. Services include cleaning of vegetation and any obstructions. The stormwater system is managed by doing preventative maintenance in both Noordhoek and Aurora. Services include cleaning of vegetation and any obstructions. R 60 000 has been budgeted in the current financial year for cement ditches in Aurora			
Aurora – map at entrance of town	Will investigate			
Street lights Primrose Street	Repairs to street lights is the responsibility of the electricians, thus complaints should be directed to them.			
Beautification of Aurora	Park beautifications is maintained well, furthermore any other detailed suggestion are welcome.			
Street lights in Trewal street	Repairs to street lights is the responsibility of the electricians, thus complaints should be directed to them.			
Awareness of recycling of waste	Multiple awareness projects have already occurred such as distribution of pamphlets and public notices explaining "the three bag system". Distribution thereof was done through VVSG workers. VVSG workers attended a waste management course giving then the required knowledge to engage with the public and inform them on recycling processes and methods.			
Cleaning of cemetery in Aurora	Will investigate.			
Control over "dumpsite" in Aurora	The dumpsite is maintained daily but cooperation from the public is not present as the dump their waste mixed. It would be of much help if waste is dumped as specified by the waste gate controllers.			

Face foundaments and the last	Compared to our neighbouring municipalities our prices are more than reasonable.				
Fees for dumping too high	Financial Services				
NEW COMMUNITY DEVELOPMENTAL NEEDS IDENTIFIED in 2017					
TECHNICAL SERVICES					
Aurora – Lightning in Hoof street to RDP house	Repairs to street lights is the responsibility of the electricians, thus complaints should be directed to them.				
Aurora – monitoring and control at landfill	A permanent position will be filled in October of 2018. Thus management of the transfer station will improve.				
Aurora - housing (Waiting lists?)	We need more information about the matter. The housing waiting list is available and open for scrutiny				
Aurora – Storm water channels unfinished	All projects were completed June 2018 as per end of book year 2017/2018. R 60 000 has been budgeted in the current financial year for cement ditches in Aurora				
Aurora – old land fill sites need urgent attention	Transfer station is in good overall condition. Garden waste area is a problem as the community dumps mixed waste. Thus we need your co operation				
Aurora — Cement water channels in Hoof street & change to speed calming	Storm water channels have been completed. Speed bump suggestions / complaints are to be directed to the head of traffic and construction of the approved speed bumps will be placed of future budget.				
Water security (awareness of savings)	Public notices and strict law-enforcement is in place to manage the crisis. Ongoing communication with public – news publications from Municipal Manager in local newspapers, and posters.				
Transfers of homes in Hoog street	Will investigate				
NEW	COMMUNITY DEVELOPMENTAL NEEDS IDENTIFIED in 2018				
TECHNICAL SERVICES					
Heritage buildings	Not everyone making changes to buildings older than 60 years are required to obtain heritage approval. People with buildings older than 60 years must be treated the same way				
Pavement upgrading	Nothing has been done and the upgrading of pavements need attention				
Overhanging trees in streets	Some trees in streets need to be trimmed				
Stormwater	Storm water channels not up to standard				
	Stormwater channel in RDP housing area blocked (Hoog street)				
	Water should be used for irrigation				
	Stormwater channels are not being cleaned before the winter season that affects the proper management of rain water				
Asbestos pipes	Pipes burst on a regular basis and needs to be addressed. It is especially the asbestos pipes bursting and the municipal workers do not fix it in a safe manner. Upgrading of water infrastructure is requested				

REcycling	The 3-bag system does not work in Aurora as the 3 bags are being dumped into 1 truck				
Roads	Streets are not being maintained properly				
	Roads are not being maintained before the winter. It affects learners as well as they have to walk in roads filled with muds as there are no pavements				
Streetlights	Aurora has street poles, but no street lights				
Services in general	Aurora only receive the leftovers and do not get the basic services it deserves				
Municipal buildings	Municipal buildings are not being maintained and the lack of maintenance can be observed. It leaves a bad impression given that the municipality is one of the stakeholders in the community setting the direction of the communities				
	WARD 6 – DWARSKERSBOS – TECHNICAL SERVICES				
COMMUNITY DEVELOPMENTAL NEEDS IDENTIFIED AND ADDRESSED					
TECHNICAL SERVICES					
"Recycling"					
COMMUNITY	DEVELOPMENTAL NEEDS IDENTIFIED, BUT NOT YET ADDRESSED				
	TECHNICAL SERVICES				
Irrigation of parks	Irrigation are not possible due to water restrictions.				
Awareness of recycling of wast	Multiple awareness projects have already occurred such as distribution of pamphlets and public notices explaining "the three bag system". Distribution thereof was done through VVSG workers. VVSG workers attended a waste management course giving then the required knowledge to engage with the public and inform them on recycling processes and methods.				
NEW C	OMMUNITY DEVELOPMENTAL NEEDS IDENTIFIED in 2017				
	TECHNICAL SERVICES				
Water security (awareness of savings)	Public notices and strict law-enforcement is in place to manage the crisis. Ongoing communication with public – news publications from Municipal Manager in local newspapers, and posters.				
Dwarskersbos – welcomir signs on both sides	Welcoming signs has been repaired as per complaints				
Dwarskersbos – maintenance ( "boardwalks"	Maintenance of boardwalks is done as needed but only to municipal boardwalks.				
Dwarskersbos home owne frustrated with long period of approval of building plans					
Dwarskersbos irrigation of spo grounds – water that runs awa	I More details needed				

NEW COMMUNITY DEVELOPMENTAL NEEDS IDENTIFIED in 2018			
	TECHNICAL SERVICES		
Stormwater for	Storm water gathers on corner of Highway and Anjovis street. Area should be shaped for water to flow away from the area as there is no stormwater system in place in Dwarskersbos		
C	OMMUNITY SERVICES – WARD 6 – AURORA		
COMMUNITY	DEVELOPMENTAL NEEDS IDENTIFIED AND ADDRESSED		
	COMMUNITY SERVICES		
Indigenous sport program in Aurora			
Animal clinic visits 4 - Velddrif and 3 Aurora			
Electronic system in libraries, shelves, computers, air conditioning			
Library programme			
Law enforcement – Patrolling, road blocks, preschool education, contract			
Uniform zoning scheme			
COMMUNITY DEVELOPMENTAL NEEDS IDENTIFIED, BUT NOT YET ADDRESSED			
	COMMUNITY SERVICES		
Improve law enforcement	Regular law enforcement in all towns.		
Disaster management	DM Plan is place.		
Public toilets (Identifying of land)	Will investigate.		
Replace stop signs in Aurora	Will investigate.		
NEW COM	MUNITY DEVELOPMENTAL NEEDS IDENTIFIED IN 2017		
	COMMUNITY SERVICES		
Aurora – Cement water channels in Hoof street & change to speed calming			
NEW COMMUNITY DEVELOPMENTAL NEEDS IDENTIFIED IN 2018			
COMMUNITY SERVICES			
Library services  The public library does not have a telephone. They use the one at the muloffices. If the municipal offices are closed, people cannot reach them. Practices a cordless phone that can be left at the public library when municipal are closed			

Tourism	Street map indicating tourist information must be displayed after municipal office hours. Currently the only map of Aurora is inside the municipal offices		
Law enforcement	By-laws are not being implemented and the level of service is not up to standard.		
	Law enforcement not visible, especially over weekends		
Speed calming measures	Speed bumps need attention and new speed calming measures need to be installed. No ditches for speed calming.		
Community hall	Upgrading of community hall and kitchenware required		
	Community hall is dirty and public is unhappy about it		
Sport	Upgrading and maintenance of sport complex needs attention		
Graveyard	Toilets at grave yard needed		
	Maintenance of grave yard a concern		
Housing	Shortage of housing		
Fire fighting	Fire fighting equipment/vehicles insufficient		
	Appoint fire service reservists from the community		
Cleaning of properties	Open erven needs to be clean at all times, esp due to danger of snakes		
Funding	If the municipality do not have funding for development, is it not possible to source new funding options, such a Lotto?		
COMMUJNITY SERVICES – WARD 6 – NOORDHOEK			
COMMUNITY	DEVELOPMENTAL NEEDS IDENTIFIED AND ADDRESSED		
	COMMUNITY SERVICES		
Animal clinic visits 4 - Velddrif and 3 Aurora			
Electronic system in libraries, shelves, computers, air conditioning			
Library programme			
Law enforcement – Patrolling, road blocks, preschool education, contract			
Uniform zoning scheme			
COMMUNITY DEVELOPMENTAL NEEDS IDENTIFIED, BUT NOT YET ADDRESSED			
	COMMUNITY SERVICES		
BTO programme	Will discuss it with BTO.		

Improve law enforcement	Regular law enforcement in all towns.		
Disaster management	DM Plan is place.		
Speed calming in Falken street	Policy will go to Council during September 2018 for approval.		
Public toilets (Identifying of land)	Will investigate.		
Irrigation of parks	Community parks and beautification has moved away from technical services, that being said irrigation is not possible due to water restrictions.		
NEW COMML	UNITY DEVELOPMENTAL NEEDS IDENTIFIED IN 2017		
	COMMUNITY SERVICES		
NEW COMML	JNITY DEVELOPMENTAL NEEDS IDENTIFIED IN 2018		
	COMMUNITY SERVICES		
сомми	JINITY SERVICES – WARD 6 – DWARSKERSBOS		
COMMUNITY D	EVELOPMENTAL NEEDS IDENTIFIED AND ADDRESSED		
	COMMUNITY SERVICES		
Animal clinic visits 4 - Velddrif and 3 Auro	ora		
Electronic system in libraries, sho	elves,		
Library programme			
Law enforcement – Patrolling, road b preschool education, contract	locks,		
Uniform zoning scheme			
COMMUNITY DEVEL	OPMENTAL NEEDS IDENTIFIED, BUT NOT YET ADDRESSED		
COMMUNITY SERVICES			
Energy saving mechanisms in Dwarske caravan park	Will investigate it.		
BTO programme	Will discuss it with BTO.		
Improve law enforcement	Regular law enforcement in all towns.		
Disaster management	DM Plan is place.		
Upgrade ablution in Dwarskersbos resor	t 3 of the 4 ablution facilities upgraded in DKB.		
	•		

Control of traffic in Dwarskersbos	Will erect mobile speed enforcement cameras. Discussions with District Road Engineer.		
"Signage" on beaches	Will investigate.		
Regulations on fire-works in Dwarskersbos	Section for fireworks has been identified.		
NEW COMMUNITY I	DEVELOPMENTAL NEEDS IDENTIFIED IN 2017		
	COMMUNITY SERVICES		
NEW COMMUNITY DEVELOPMENTAL NEEDS IDENTIFIED IN 2018			
	COMMUNITY SERVICES		
Roof at library	Roof at library leaks. If work is small, it will be done under operating budget. If not, it needs to be budgeted for		
Speed calming	As the town is expanding, speed calming signs need to be moved in a northerly direction		
Community hall	Floor is lifting and is creating a danger for consumers		
Ablution blocks	Close the ablution blocks during off season and switch geysers off to save water and electricity.		

# **TABLE 77: REVIEWED NEEDS OF WARD 7**

OFFICE OF THE MUNICIPAL MANAGER – WARD 7 - VELDDRIF				
	COMMUNITY DEVELOPMENTAL NEEDS IDENTIFIED AND ADDRESSED			
		OFFICE OF THE MUNICIPAL MANAGER		
Climate change plan				
Thusong	Ongo	Ongoing		
Golden games	Ongo	Ongoing		
COM	COMMUNITY DEVELOPMENTAL NEEDS IDENTIFIED, BUT NOT YET ADDRESSED			
	OFFICE OF THE MUNICIPAL MANAGER			
Transport sv Dwarskersbos & Vel Laaiplek	ystem ddrif/	No service provider could yet be identified to deliver an affordable transport service. It is currently still the role of the taxi industry to fulfil in this need		
Action plan for climate change		A climate change plan has been approved, but the drought clearly outlined the impact of the climate change. Considerable work was done to the ensure that Velddrif is becoming less dependant on the water infrastructure it has to share with other municipalities		
Area for informal trac	de	An area for informal traders has been identified in SDF and funding needs to be sourced to build structures for such trading		

Strengthen walls entrance at Port Owen	To be rer	moved as it has been comp	bleted		
Local Drug Actic Committee		ommittee was established in Noordhoek and a range of awareness programmes aplemented during the year		ess programmes	
Youth survey	municipa	survey was completed ar il area for the establishmo the property in Eendekuil t	ent of technical tra	ining institutes. No	egotiations with
Database of SMME's		of SMME's is currently being conducted and a Forum will be established once the have registered with the municipality. The data will be given to the WCBDC as			
MOU - WCBDC	strong re	lationships were develope	no formal MOU was signed between the WCBDC and the municipality, very ationships were developed and a range of training programmes for the SMME's liance advice for small businesses is being given on a daily basis.		
Tuk-Tuks		ions have commenced wit study to determine the sus			rtake a financial
Implementation Precinct Plan	of The precinct plan can only be implemented once further of the precinct plan is however enjoying attention			= -	
N	EW COMML	JNITY DEVELOPMENTA	L NEEDS IDENTIFI	ED in 2017	
	(	OFFICE OF THE MUNICI	PAL MANAGER		
Velddrif – lack communication system	, ,				
Velddrif – taxpaye association	A taxpayer's association is the initiative of inhabitants of the area and/or the private sector			ne private sector	
"Truck stop"	A truck sto	top is a private initiative, a p.	although the munic	ipality acknowledge	s the need for a
Change street names					
N	NEW COMMUNITY DEVELOPMENTAL NEEDS IDENTIFIED in 2018				
	(	OFFICE OF THE MUNICI	PAL MANAGER		
Informal trading areas	Informal	trading areas required, specifically for net fishing purposes			
Skills for youth	Programi	mes to upskill the youth a	nd give bursaries		
Economic summit	Economic summit All partne		ners to discuss and inform public about what they can do for communities		
SMME's	MME's Velddrif SMME's to be given SCM/Quotation op			nities	
	(	OTHER GOVERNMENT [	DEPARTMENTS		
	PARTMENT OF HEALTH	DEPARTMENT SOCIAL SERVICES	DEPARTMENT HUMAN SETTLEMENT	DEPT TRANSPORT PUBLIC WORKS	NEEDS IDENTIFIED

						ON PRIVATE PROPERTY
Velddrif – adult and youth skills development	Velddrif – secure care unit fencing		Facilities for mental; disability residents	Laaiplek – outside toilets to be build inside houses	Structural integrity of Carinus-bridge	Repair of Rooibaai launching site
Technical school for non-academic children	Improve local clinic		Support needed for "Luncheon club"/ service centre for elderly people		Rehabilitation of Bergrivier em-bankments at Carinus bridge	Port Owen – maintenance of marine waterways
One new school (See ward 6)	Extension clinic a hospita	nd day	Low-cost housing for elders		New police station	
Skills centrum and ABET			Access for disabled people at SAPS		4-Way stop at Carinus Bridge entrance	
			CORPORATE SERVICES	S - VELDDRIF		
	сомми	JNITY D	EVELOPMENTAL NEEDS	IDENTIFIED AND	ADDRESSED	
			CORPORATE SEI	RVICES		
Conservation of Bergi	Conservation of Bergrivier Estuary					
"Precinct Plan"						
Uniform zoning scheme						
COMMUNITY DEVELOPMENTAL NEEDS IDENTIFIED, BUT NOT YET ADDRESSED						
CORPORATE SERVICES						
The taxi rank is functional and no alternative use of the existing taxi rank has bee proposed. Construction of new Taxi rank in Noordhoek already started and it is alread functional. Re-purpose of Laaiplek Taxi rank to be included in SDF discussions					and it is already	
	NEW COMMUNITY DEVELOPMENTAL NEEDS IDENTIFIED IN 2017					
CORPORATE SERVICES						
Velddrif — shift pede-strian crossing to OK exit door  To be dealt with by the Traffic department and the Technical Services department.			epartment.			
Velddrif - 4-way s Velddrif entrance				er the control of		
Velddrif – shift pec crossing away municipal entrance	lestrian from	To be dealt with by the Traffic department and the Technical Services department.				

Velddrif – ownership of Bokkomlaan	A legal opinion is being sourced to clarify ownership of the structures in Bokkomlaan. The property (Erf 486, Velddrif) is owned by Bergrivier Municipality and the lease contracts of the "vishuise" will come to an end on 30 November 2018.		
Implementation of Bergrivier Management Estuary Forum	The Bergrivier Management Estuary Forum (BEMF) was established and is functioning.		
Upgrading of Pelican resort	Municipal resorts are managed by the Directorate Community Services. Proposals for redevelopment of Pelican beach resort were drafted in consultation with the community and the most favoured option was approved by Council.		
Public toilets Carinus bridge (Identify land)	All the land in the vicinity of the Carinus Bridge is privately owned. The Municipality may not incur expenses for the provision of infrastructure and facilities on privately owned land.		
NEW	COMMUNITY DEVELOPMENTAL NEEDS IDENTIFIED IN 2018		
	CORPORATE SERVICES		
Control access of vehicles to fishing spot opposite Riviera Hotel	At Berg Estuary Management Forum it was proposed that signage and some form of restrictive barrier be placed from the road to the water's edge on the Riviera Hotel side of the entrance gate to restrict vehicles to the Cerebos side where there is ample parking space and only allow for access on foot down to the Carinus Bridge.		
	FINANCIAL SERVICES – WARD 7 - VELDDRIF		
СОММ	JNITY DEVELOPMENTAL NEEDS IDENTIFIED AND ADDRESSED		
	FINANCIAL SERVICES		
Households receive indige (Can't be quanti-fied per ward			
Payment rate: Port Owen - 109.51 %, Laaiplek -85.96 %, Velddrif (Port)-100.81 %, Velddrif-101.89 %			
COMMUNIT	Y DEVELOPMENTAL NEEDS IDENTIFIED, BUT NOT YET ADDRESSED		
	FINANCIAL SERVICES		
NEW	NEW COMMUNITY DEVELOPMENTAL NEEDS IDENTIFIED in 2017		
FINANCIAL SERVICES			
NEW COMMUNITY DEVELOPMENTAL NEEDS IDENTIFIED in 2018			
	FINANCIAL SERVICES		
	Community requested that the municipality must unpack the finances of Velddrif: What income does the municipality receive from Velddrif and does the expenditure levels match the income? The community feels that the		

	expenditure in Velddrif is far less that the income the municipality receives, including capital projects. CFO explained that the municipality does not maintain a costing system and that the budget is combined and addressed the priority needs in Bergrivier municipality. The meeting resolved that such a report be prepared for the last 3 years.
	When will municipality explore third party agents for payment of municipal accounts, like EasyPay?
	Can the municipality change the prepaid vending system from Conlog as Conlog is offline at times. A follow-up request was if the municipality can assign an official with a laptop to unblock prepaid electricity after hours.
Billing	Municipal accounts are late, banking details have changed and interest gets billed. All these problems occur, but municipality wants to improve their collection rate?
W	ARD 7 – VELDDRIF – TECHNICAL SERVICES
COMMUNITY	DEVELOPMENTAL NEEDS IDENTIFIED AND ADDRESSED
	TECHNICAL SERVICES
Sewerage R 30 million	
Indigent received	
Rehabilitation of "land fill sites"	
Weigh bridge	
Recycling of waste	
Laaiplek harbor maintenance program	
Highway-intersection R 480 000	
Pavements R 200 000	
Construction of streets R 2m	
Roads resealed R 7.6m	
Housing: Laaiplek-R 7.3m, Laaiplek- 34 hostels, Velddrif-107	
Sanitation Velddrif & Dwarskersbos R 69m	
Replace conventional meters with "pre-paid" R 1.75m	
Upgrading of electricity network R 350 000	
New reservoir R 8.4m	

New reservoir R 8.4m					
Bulk electricity for housing R 5.1m					
COMMUNIT	COMMUNITY DEVELOPMENTAL NEEDS IDENTIFIED, BUT NOT YET ADDRESSED				
		TECHNICAL SERVICES			
Recycling awareness projects	Multiple awareness projects have already occurred such as distribution of pamphlets and public notices explaining "the three bag system". Distribution thereof was done through VVSG workers. VVSG workers attended a waste management course giving then the required knowledge to engage with the public and inform them on recycling processes and methods.				
Maintenance of roads	Maintenance of public roads is done according to the yearly budget. Thus as the roads are assessed by the town engineer and / or complaints are filed; it will be add to the list of roads to be repaired, keeping in mind the budget is limited per book year. Staff are trained in-house and are capable to attend to the fixing of potholes. The majority of potholes occur during the winter months, and a large number of potholes then need to be repaired. Priority is given to potholes in roads with a high traffic volume, and all roads are inspected regularly. The municipality also have a yearly capital budget for the reseal and construction of streets where streets have deteriorated to such a point that it needs to be resealed.				
Replace grass at Port Owen entrance with paving.	Paving of sidewalks is done as per budget. Thus can be done in the near future R 200 000 has been budgeted in the current financial year pave sidewalks in Velddrif				
Tar circle in Alana-laan Port Owen	Tar of circle will be done as per book year 2019 / 2020				
Sanitation: Laaiplek-East street	Funds available cannot accommodate the need for sanitation systems. Thus septic tanks are still the answer. Prioritize and place on budget. Must form part of budget process				
Irrigation of parks	More details needed. Due to water crisis irrigation projects are put on hold.				
Storm water master plan	Storm water channels are services regularly. Services include cleaning of vegetation and any obstructions. Stormwater Masterplans are in place. There has to be budgeted for the implementation of the plan				
NEW COMMUNITY DEVELOPMENTAL NEEDS IDENTIFIED in 2017					
TECHNICAL SERVICES					
Velddrif – speed calming at municipal crossing		The main road belongs to Provincial government thus the complaint will be diverted to them as we cannot construct objects on their roads			
Velddrif – street lights Kerk lane 7		Faulty street lights should be reported to the electricians and they will do the repairs as needed.			
Potholes in Velddrif		Potholes are repaired as needed, and as reported. Heavy rain caused many of these holes but were repaired as complaints came in. Staff are trained in-house and are capable to attend to the fixing of potholes. The majority of potholes occur during the winter months, and a large number of potholes then need to be repaired. Priority is given to potholes in roads with a high traffic volume, and all roads are inspected regularly. The municipality also have a yearly capital budget for the reseal and construction of streets where streets have deteriorated to such a point that it needs to be resealed.			

Port Owen – curbs at Elizabeth East Street & General speed calming	All complaints regarding speed bumps should be presented on a formal letter as well as a petition signed by surrounding residents explaining their concern. This should be sent to the head of traffic and all approved speed bumps will be constructed by technical services as per yearly budget
Upgrading of Port Owen sewerage system	Port Owen has a fully operational sewerage system.
Laaiplek – play park	There is no play park situated in Laaiplek: Play park to be constructed with donations from CPF
Pavements Laaiplek	Sidewalks are paved yearly as per budget. Thus it can be said that in the near future paving will occur. R 200 000 has been budgeted in the current financial year pave sidewalks in Velddrif
Laaiplek – reseal of Benguela street	Will be done as per book year 2019 / 2020: The municipality has a yearly capital budget for the reseal and construction of streets where streets have deteriorated to such a point that it needs to be resealed. All streets are inspected and after the visual inspection all the streets to be resealed are prioritized according to the condition of the street to determine which streets are to be resealed within the available capital budget
Laaiplek - "solar geysers"	Solar geysers can be done at the residents own cost.
Public toilets Carinus bridge	Will investigate
Laaiplek – upgrading of public toilets and improved law enforcement at toilets in harbour	Harbour toilets are owned by public works. Thus they are held responsible for cleaning repairs as well as security if needed
Laaiplek –upgrading of sanitation Oos-street, Meyer, Protea, Ou veld	Funds available cannot accommodate the need for sanitation systems. Thus septic tanks are still the answer. Prioritize and place on budget. Must form part of budget process
NEW COMI	MUNITY DEVELOPMENTAL NEEDS IDENTIFIED in 2018
	TECHNICAL SERVICES
Completion of Sanitation Sump in Laaiplek (Open space between St Christopher/Benguela/ Goeie Hoop Streets)	The cement rings for the proposed sump should be installed or removed, as they pose a security threat (easy hiding space) and children could get injured.
Install curb stones on outside of corners on Elizabeth East.	The Roll over curb stones do not contain the sand washing onto the road surface opposite Karen Circle. It is a high traffic area. Vehicles can lose traction and overturn
More Street Lights on Church Street from Hibiskus Street up to the	This road carries most of the traffic as well as pedestrians early morning and in the evening. The lighting is extremely poor, which leads to very dangerous

conditions for pedestrians.

is becoming a problem and may lead to accidents.

Voortrekker Road is sinking and crumbling on the inside corner and the guard rails

are in a bad condition. The intersection is carrying a large amount of traffic, which

Noordhoek Civic Centre

Upgrade Road Intersection at

Voortrekker Road & Port Owen

Upgrade/pave previously tarred walkway around Voortrekker Road

Drive (entrance to Port Owen)

from Kersbosstraat in Velddrif to Veldpark in Laaiplek.			
Upgrade previously tarred sidewalk of Voortrekker Road from OK Basaars to Dahlia Street (Velddrif)			
Upgrade previously tarred sidewalk of Kerk Street			
Pave sidewalk of St Helenastreet (Laaiplek)			
CO	MMUNITY SERVICES - WARD 7 – VELDDRIF		
COMMUNITY E	DEVELOPMENTAL NEEDS IDENTIFIED AND ADDRESSED		
	COMMUNITY SERVICES		
Community safety plan			
Bergrivier Winter carnival			
BTO-Program			
Animal clinic (Velddrif)			
Law enforcement			
Cricket pitch: replace carpet			
Velddrif library electronic system, new shelves, computers, air conditioners			
Programmes in library			
S.A. Fisheries museum			
COMMUNITY DEVE	LOPMENTAL NEEDS IDENTIFIED, BUT NOT YET ADDRESSED		
COMMUNITY SERVICES			
Regulate traffic in night and weekends	Regular law enforcement done.		
"Signage" to prevent overnight parkin	g Done.		
Improve law enforcement	Regular law enforcement done		
Animal pound	Will investigate it. Busy with internal discussions.		
Disaster management plan			
NEW COMMUNITY DEVELOPMENTAL NEEDS IDENTIFIED in 2017			
	COMMUNITY SERVICES		

Velddrif – shift pedestrian crossing to OK exit door	District Road Engineer responsibility.
Velddrif - 4-way stop at Velddrif entrance	District Road Engineer responsibility
Velddrif – shift pedestrian crossing away from municipal entrance	Will investigate it.
Velddrif – markings on roads to be redone	Road marking done annually and better quality paint will be purchased.
Velddrif – fix speed measures at Bokkomlaan	Done.
Safety cameras at 4-way stop at Carinus bridge	Will investigate it.
Control over traffic flow at Pelican harbour	Will investigate it.
Re-channel heavy traffic out of Voortrekker Road	Not possible. Any vehicle can make use of any road.
Public toilets Carinus bridge (Identify land)	Will investigate it.
Port Owen – curbs at Elizabeth East Street & General speed calming	All complaints regarding speed bumps should be presented on a formal letter as well as a petition signed by surrounding residents explaining their concern. This should be sent to the head of traffic and all approved speed bumps will be constructed by technical services as per yearly budget
Finalisation & Implementation of Estuary Management By-laws	

# **NEW COMMUNITY DEVELOPMENTAL NEEDS IDENTIFIED in 2018**

COMMUNITY SERVICES		
Illegal dumping	Law enforcement needs to act against illegal dumping	
Non-roadworthy boats on trailers	Non-roadworthy trailers and boats on pavements need to be removed in the urban areas	
Laaiplek Tourism	Laaiplek area must be visibly developed for tourism and marketing of the area	
Winter carnival	The ground where the winter carnival is held must be upgraded as the ground is not level	
Pelican Beach	Pelican Beach must be secured before more funds are being invested as all capital investment gets broken down or stolen	

# 6.1.2 PROJECTS IDENTIFIED BY THE WARD COMMITTEES

As stated earlier, the ward committees studied the list of needs and identified some projects the committees would like to manage in their term of office in collaboration with the municipality. This is to ensure that the

priority needs are addressed and that the ward committees can also have an impact on community matters ranging from infrastructure development, addressing social ills, education and environmental projects.

The following is a list of the projects as identified by the ward committees. It needs to be stated that working sessions with the ward committees will be held on a regular basis to ensure the successful implementation of the projects. The complete planning of all the projects will be included in the final IDP.

**TABLE 78: LIST OF PROJECTS IDENTIFIED BY WARD COMMITTEES** 

WARD	PROJECT 1	PROJECT 2	PROJECT 3
1	By-law on dilapidated buildings and upkeep of property	Cleaning of public park	
2	Planting of trees and greening of play parks	Beautification of whole area, including planting of trees and upgrading of pavements	Training programme for waste recycling, especially making of compost.
3	Recycling project	Night shelter	Greening of ward and town entrances, incl a signage and town map project
4	Anti-Drug campaign	Upgrading of Mandela park	Christmas carols and performance
5	Teenage pregnancies	Drug abuse campaign	Play parks for children
6	Grade 12-project linked to Youth Cafe	Reducing alien vegetation in Dwarskersbos	Identification of workers/ contractors in Dwarskersbos
7	Youth Cafe	Programme for the Elderly	

WARD	PROJECT 1	PROJECT 2	PROJECT 3
1			
2			
3	"Vervraaiing van dorps ingang"  Loop Street and Buitekant Street - River	Pedestrian Wendy house	Goedverwacht clinic - steps
4			
5	Flat Screen TV — Eendekuil Library	Flat Screen TV – Redelinghuys Library	See-through Glass Cover at reception  – Eendekuil Office

6	Playparks in Asla Park	
7		

## 6.1.3 SUMMARY OF STRATEGIC SESSION OF COUNCIL HELD ON 23 NOVEMBER 2016

This section of the chapter provides a framework of the outcomes of the strategic session held by Council and senior management on 23 November 2016. The purpose of the session was to set the strategic direction of the Municipality during the term of office of the newly elected council. In this process, the vision of the municipality was substantially changed to clearly state the strategic intent of the newly elected council. Chapter 2 outlines the vision, mission and strategic goals and - objectives of the council in more detail.

The main theme of the newly elected council is "to be unashamedly pro-poor" and as this will be the high level strategy of the Fourth Generation IDP, all strategic goals, strategic objectives and functional development priorities need to be linked to the stated strategy. Chapter 11 contains the Key Performance Indicators that will enable Council and the Administration to measure to what extent the municipality has delivered on its development priorities and in so doing, achieved its strategic objectives.

The strategic session used the provincial strategic objectives and game changers as well as the profile of Bergrivier as a baseline to identify the development priorities for the next 5 years. These development priorities derived from the strategic session are: (Note: The table below is a summary of the discussions and the former strategic objectives of Bergrivier Municipality have been used. These strategic goals and objectives have in the meantime been amended to be aligned with the vision and development priorities.)

# **DRAFT VISION**

BERGRIVIER: 'N MENSWAARDIGE EN VOORUITSTREWENDE GEMEENSKAP WAAR ALMAL WIL LEEF, WERK,
LEER EN SPEEL

# BERGRIVIER: A DIGNIFIED AND PROSPEROUS COMMUNITY WHERE ALL WANT TO LIVE, WORK, LEARN AND PLAY

STRA	FEGIC OBJECTIVE		Project
Provincial Strategic Objective	Former Bergrivier Strategic Objective	Provincial Game changer	Action
Create opportunities for Growth and Jobs	Quality sustainable living environment conducive to skills- and economic development and investment with specific focus on poverty alleviation	Project Khulisa: Grow the economy and create jobs in priority sectors: Tourism, agro- processing, oil and	Undertake projects departmental with local labour Recycling Collecting and sorting at transfer stations Local labour: electrical bulk infrastructure

		gas services and energy security	Micro structure of municipality must be reviewed to ensure employment for fire services, law enforcement, streets, and maintenance Investigate Community Works Programme to be co-ordinated by municipality Investigate conditions for indigents when registered on temporary workers database Investigate option to allocate portion of EPWP wage to municipal debt. Investigate incentives for indigent household with high accounts Investigate responsibilities to free basic services, such as amendment of policy for an indigent family to provide proof that the child is at school
STRA	TEGIC OBJECTIVE		Project
Provincial Strategic Objective	Former Bergrivier Strategic Objective	Provincial Game changer	Action

Create opportunities for Growth and Jobs	Quality sustainable living environment conducive to skills- and economic development and investment with specific focus on poverty alleviation	Project Khulisa: Grow the economy and create jobs in priority sectors: Tourism, agro- processing, oil and gas services and energy security	committee for Economic and Social Development to streamline and fast track projects RE-instate cluster meetings on a biannual basis with Education, DOS, Community Safety, Health, Sport & Culture, Agriculture & Rural Development Working Committees of BEDF to be "think tanks" to make recommendations to EMC and Council Ward committees role to undertake thematic projects, such as poverty alleviation, economic and social development, etc. and to develop database on organisations already involved SMME development - pilot project for cleaner public open spaces SMME development - manufacturing of pavers and hardening of pavements BBBEE kills local businesses due to lack of BEE certificates or level of compliance Entrepreneurial development through EPWP programme, e.g. compost, earth worms, etc. Communicate projects and progress of Economic Development Forum. Promote successes Investigate ways to fast track process for new business development and/or investment opportunities Simplify forms/registration for SMME's on Supply Chain database & use FLOW or EPWP to establish a database Train SMME's in Supply Chain Policy and methodology Develop SMME & Worker database for businesses Develop a Preferential Procurement
		Burning's Comm	Fioject
Provincial Strategic Objective	Former Bergrivier Strategic Objective	Provincial Game changer	Action
Increase wellness, safety and tackle social ills	Safe and healthy environment	Alcohol harms reduction Better living model	Identify hot spots of drug trafficking Strengthen the functioning of the CPF's and develop strong links with ward committees Strong anti-drug campaigns through schools, churches and neighbourhood watches
STRATEGIC OBJECTIVE			Project
Provincial Strategic Objective	Bergrivier Strategic Objective	Provincial Game changer	Action

Quality sustainable living environment conducive to skills- and economic development and investment E-learning and After-school programmes for our youth Skills transfer for entrepreneur development Investigate ways to change behaviour ito job creation and training amongst youth

Other development priorities discussed, include:

- The implementation of the maintenance plan for current infrastructure;
- A plan for the upgrading of gravel roads[
- A plan for the upgrading of pavements, especially in Eendekuil, Redelinghuys and Aurora;
- Addressing the problematique with regard to service delivery to back yard dwellers;
- Illegal dumping by the abattoir in Porterville to be investigated;
- The cost of housing and services.

In the 2018/19 financial year, Alderman Ray van Rooy became mayor after Alderman Ewert Manuel resigned. Mayor van Rooy outlined his vision in his inauguration speech for Bergrivier Municipality within the context of the above strategic goals and objectives and highlighted the following:

- > To promote a safe, healthy, educated and integrated community;
- To ensure sustainable service delivery;
- To focus on economic development in Bergrivier municipal area with a focus on black economic empowerment and small business development;
- > To ensure Good governance Bergrivier Municipality received clean audits that last 2 years and will build upon this. Bergrivier municipalities also need to participate in competitions of provincial and national government;
- To build strong partnerships between municipality, business community and commercial agriculture, for example the establishment of housing projects with private sector such as PPC;
- To integration communities through funding from Provincial Government, such as RSEP, education and GAP housing;
- To appoint skilled staff in the execution of the vision of Bergrivier Municipality;
- > To ensure an active community participation through especially inputs and suggestions form the community. Communication will be improved through a newsletter from the Office of the Mayor and quarterly feedback from ward councillors and ward committees;
- To strive for a strong relationship with the municipal manager, directors and bigger administration. Service delivery must be No 1 on everybody's list;
- Finally, Mayor van Rooy wants to be a mayor for:
  - a. White, brown and black;

- b. Rich and poor;
- c. Old and young;
- d. People that live in houses of in a shed or even on verandahs;
- e. People with careers, the unemployed, farm workers and domestics;
- f. People who pay their municipal accounts and those who are in arrears;
- g. All sport clubs in Bergrivier municipality; and
- h. All residents in Bergrivier municipality.

## 6.1.4 IDP FORUM ENGAGEMENT

The municipality engages with sector leaders on a bi-annual basis through the IDP Forum. For every IDP Forum meeting, a specific theme is identified and inputs from the sector leaders are then facilitated during these meetings. The theme for April 2017 was the Social IIIs being experienced and need to be addressed through integrated approaches. The Department of Social Services gave an overvierw of the major social ills currently in Bergrivier (which can be viewed in Chapter 4).

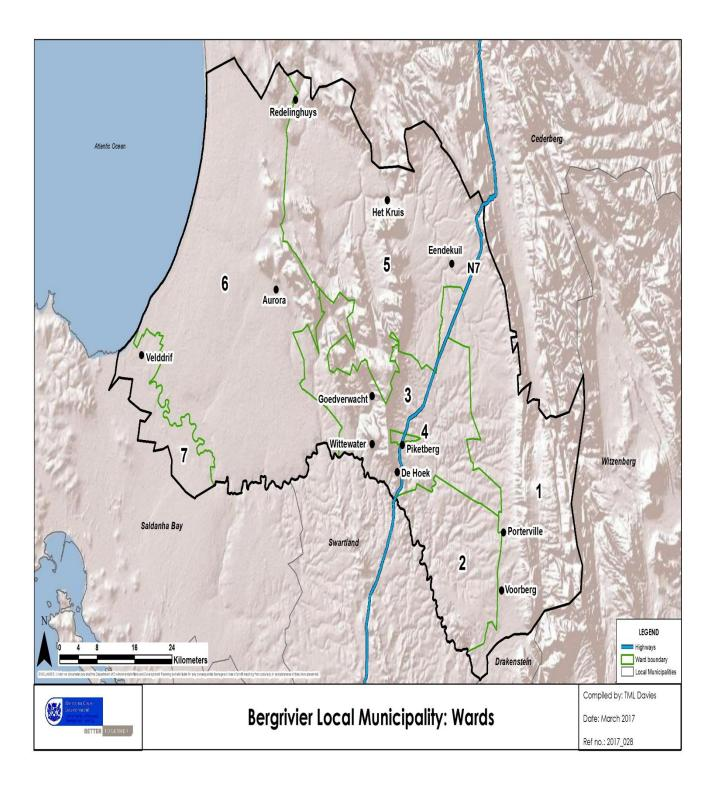
The following is a summary of the inputs by the community and sector leaders in response to 4 basic questions posed to them during the IDP Forum meetings;

Question 1	Porterville IDP Forum meeting	Velddrif IDP Forum meeting
What social "evils" (problems) should be highlighted to which we need to get involved in?	Alcohol and drugs	Alcohol and drug abuse leading i.a. to teenage pregnancies
	Unemployment	Peer and other group pressure
	Broken relationships between parents and children	Limited supervision by parents as they have to work
	Peer pressure	Neighbours do not work together
	Lack of education	Crime
	Moral values	
	Lack of parenting skills	
	Poverty	
	Lack of skills	
	Children not going to school	
	Bullying	
For which organisations do we already work with to achieve success	SAPS	Social workers
	Government departments (DSD, municipality	SAPS and GPS
	Churches	Church organisations

Question 1	Porterville IDP Forum meeting	Velddrif IDP Forum meeting
	Sport organisations	Schools
	Correction services	Department of Social Services
		NGO's
		Community based organisations
Which action plans are required?	Drug awareness programes	Parent education – how to handle children
	LDAC programme	Youth programmes
	Programmes against child abuse	Skills development for entrepreneurs
	"Sport against crime"	Awareness programmes
	Door-to-door-campaigns	Data base of organisations and active programmes
	Youth motivational speakers	
	Street committees	
What must I/we do?	Public mass meetings to create awareness	Facilities after hours for community development
	More visual policing and law enforcement	Not enough support for ECD
		Co-ordinated sport for children
		Support programme for schools with children with behavorial problems
		MOU with various roleplayers
		Youth development
		Preparation of labour market
		Youth camps and use of social media
		Youth expo

The IDP Forum for the 2018/19 financial year dealt with empowerment through networking/partnerships (September 2018) and the skills required for the Fourth Industrial Revolution (May 2019).

# PART III: CHAPTER 7 - WARD 1 - WARD PLAN





# 7.1.1 PURPOSE OF WARD PLANS

The Fourth Generation IDP (Chapter 4) has significant updated information on the demographic profile of the Bergrivier municipal area. This information forms the baseline to make informed decisions on the future of Bergrivier and therefore defining the vision. One of the most serious constraints currently in the drafting of an IDP is the lack of detailed information on a ward level. Most of the new information obtained, is only available on a municipal level. The problem is further exacerbated by the fact that ward boundaries are political boundaries and could potentially (and did, in preparation for the 2016 elections) change every 5 years.

For these reasons, the baseline information of ward plans will be the baseline information of the relevant local communities and rural areas. This information may at the time of approving the Fourth Generation IDP not be complete and will be updated continuously during the term of the IDP. A survey is currently in the final phase of completion and will enable the municipality to determine the estimated number of people and households in each ward. This will contribute to the development of a more reliable demographic profile for each ward.

However, to ensure a comparative analysis, the 2011-statistics (StatsSA) will form the base of an exercise to determine an estimated, projected demographic profile. The study undertaken by the Department of Agriculture in 2016 on households in the rural areas, will also be incorporated into a complete profile. It is therefore important to note that the ward plan is a collective of information of settlements/towns in the ward and the rural areas. The purpose of the ward plan is not to provide additional information to the situational analysis as contained in Chapter 4 of the IDP, but rather to:

- empower ward councillors and their ward committees with a tool to understand the ward;
- strategically plan the future of the wards, and
- monitor progress being made.

For the aforementioned purposes, the ward plans contain:

- A profile of the ward committee members with contact details;
- A brief demographic profile of the ward;
- A brief profile on the status quo of infrastructure of the ward;
- The needs identified by the community during the Third Generation IDP (that has not been completed due to budgetary constraints) and the needs identified in preparation of the Fourth Generation IDP;
- The provision in the capital budget for the ward for the 2017/18, 2018/19 and 2019/20 medium term budgetary framework; and
- Emergency and other important information for the residents in the ward.

Any changes to the ward plans during the year will therefore only affect the refinement of the demographic profile of towns/settlements and not any of the core elements of the IDP, including the vision, strategic goals and objectives, needs identified by the community and the budget provision for the ward.

# 7.1.2 WARD COMMITTEE MEMBERS



## 7.1.3 PROFILE OF WARD 1

# 7.1.3.1 Geographical Description of Ward 1

Porterville is an unusual find in a magnificent setting at the foot of the Olifants River mountains, 27 km south-east of Piketberg. It is characterized by wide, tree-lined streets, neat homes and gardens, and some graciously restored Victorian houses. The town was established in 1863 and is classified as a central place. Sound infrastructure has contributed towards the establishment of Regional Kaap-Agri offices, as well as the Voorberg prison. Originally the region was inhibited by the San before the arrival of the Dutch Settlers centuries ago. Climatic conditions vary from dry, sizzling summers with powerful thermals followed by the dramatic scenic snow topped mountains during the winter.

The town made history when the yellow Disa Uniflora was discovered. The rare Disa flower grows wild here and blooms red and yellow in summer. Porterville serves as an ideal place for camping, hiking and breathing deeply as two rivers run through the beautiful landscape, home to Redfins and Yellowfins (both fish species). Bird life is plentiful and visitors can frolic in rock pools and

#### Area of Ward 1:

# Porterville Town, Voorberg and the rural area to the North of Porterville

"Porterville is a picturesque town on the slopes of the beautiful Olifants River Mountains at the foot of Voorberg. Originally the region was inhabited by San (Bushmen) tribes, centuries before the arrival of the Dutch Settlers and the mountains in the region contain numerous relics of the past, the most enigmatic being a rock art painting of a sailing ship in the Groot Winterhoek Mountains east of Porterville.

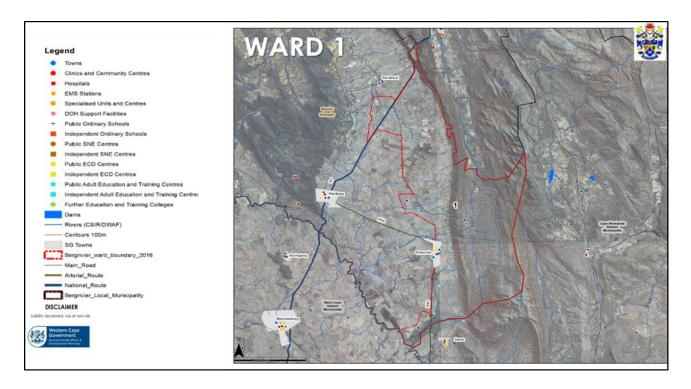
This unspoilt country town is a land of extremes, offering diversity, hospitality and authenticity. The region is famous for the rarest of flowers, the *Disa Uniflora*. It is the only place in South Africa where one can see fields of these flowers in nature, the rarest being the sulphur-yellow *Disa*, which has been found only in one small colony in Porterville. "

Source: http://www.portervilletourism.co.za/

waterfalls. The town of approximately 7 000 residents is already well-known abroad among the gliding fraternity as it annually plays host to a number of international and national competitions. The thermals of the mountains contribute to perfect paragliding conditions. Visitors can smell, taste and buy local produce, available in town and on surrounding farms, pick figs during season, see how pomegranate and the citrus products are processed or sample local olives, honey and almonds. Porterville also offers barrel fermented wines produced by garagists or wine at the Porterville depot of the Tulbagh Wine Cellar. The smell of fynbos can be enjoyed as you drive up the mountain and visit an export cut flowers farm - home to the endemic Protea magnifica (Queen Protea). Porterville offers all the necessary shops and amenities for easy living.

The town has been divided into two historical areas due to the apartheid dispensation. The historic white area is centred behind the main road and has easy access to the central business district which is predominantly in the main road. This area is geographically part of Ward 1. An historical coloured area, known as Monte Bertha, is further removed from the central business district as a remnant of the apartheid era and forms part of Ward 2.

The following is a demarcation map of Ward 1



Aerial view of Porterville town showing main business area and Monte Bertha



# 7.1.3.2 Demographic Profile

The following is the demographic profile of Ward 1 based on a variety of sources, including the Community Survey of 2016, MERO 2015 and the survey conducted by the municipality in collaboration with the West Coast District Municipality, StatsSA and Provincial Treasury as at March 2017. Note that not all information is available per ward, and in the case of population statistics, it should be noted that the 2011 StatsSA statistics are based on the previous ward boundaries.

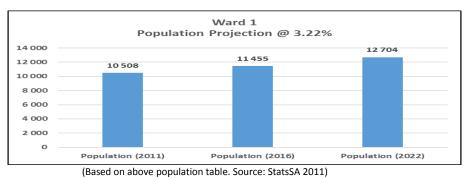
# Population & Household

Population & Household projections 2011-2022

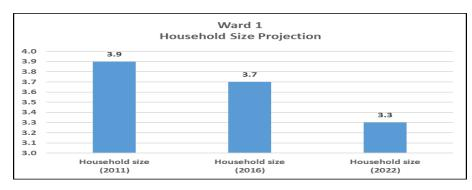
		20	011 Actual			ΠГ	201	6 A	ctual / Esti	ima	to	٦1		20	22 Estima	-		٦Г	Actual	/ Fe	timate	٦
			711 Actual				201		ctual / Est	IIIa		ונ		20	EZ LSUIIIa			JL	Actual	, -	cimate	┙
	Population (2011)		Households (2011)		Househol size (2011)	d	Population (2016)		Households (2016)		Household size (2016)		Population (2022)		Households (2022)		Household size (2022)		pop. growti 2011-2016 per year		hh. growth 2011-2016 per year	
Western Cape (WC)	5 822 734		1 634 000		3.6		6 279 730		1 933 876		3.2		6 875 714		2 367 230		2.9		1.52%		3.43%	
West Coast DM	391 766		106 780		3.7		436 403		129 862		3.4		496 731		164 238		3.0		2.18%		3.99%	
Bergrivier	61 897	a.	16 275	a.	3.8	a.	67 474	a.	19 072	a.	3.5	a.	74 834	a.	23 070	a.	3.2	a.	1.74%	a.	3.22%	
ward 1	10 508	a.	2 676		3.9	a.		€.	3 136	e.	3.7	e.	12 704		3 793		3.3	€.	1.74%	e.	3.22%	
ward 2	5 210		1 238		4.2	a.		€.	1 451		3.9	e.	6 299		1 755		3.6	€.	1.74%	e.	3.22%	
ward 3	8 727	G.	2 480		3.5	a.	9 513	€.	2 906	e.	3.3	e.	10 551		3 5 1 5		3.0	€.	1.74%	e.	3.22%	
ward 4	9 460	a.	1 975		4.8	a.	10 312		2 314		4.5	e.	11 437		2 800		4.1	€.	1.74%	€.	3.22%	
ward 5	13 015	G.	2 988	a.	4.4	a.		€.	3 502	e.	4.1	e.	15 735		4 2 3 6	€.	3.7	€.	1.74%	e.	3.22%	
ward 6	3 646	G.	1 212		3.0	a.		€.	1 420	e.	2.8	e.	4 408		1718	€.	2.6	€.	1.74%	e.	3.22%	
ward 7	11 332		3 705		3.1	a	12 353		4 342		2.8	<u>e</u> .	13 700		5 252		2.6	_e	1.74%		3.22%	_
	61 898	G.	16 274	a.	3.8	<u>a.</u>	67 475		19 071	a	3.5	a.	74 835	<u>a.</u>	23 069	<u>a.</u>	3.2		1.74%	a.	3.22%	

Source: StatsSA2011

Population & Household Projections 2011-2022



(based oil above population table. Source. StatsSA 2011)



**Indigent Households** 

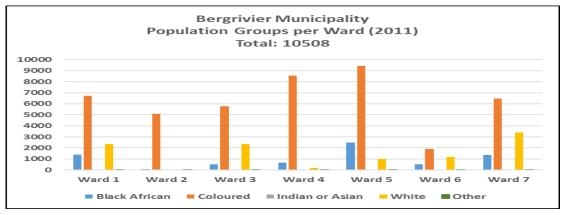
The municipality currently do not have statistics available of indigent households per ward. However, approximately 25% of all households in Bergrivier Municipal Area are indigent.

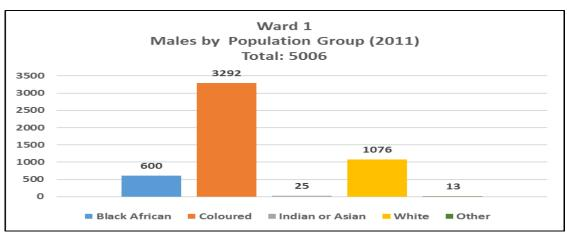
## **Population Groups**

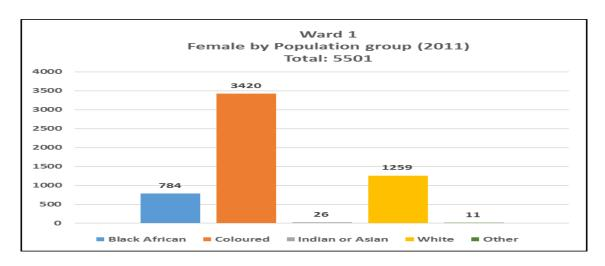
Population Groups 2011

Source: StatsSA 2011

Statistics South Africa Descriptive\_Electoral\_Wards Gender by Geography by Population group for Person weighted Black African Coloured Indian or Asian White Other Total Western Cape DC1: West Coast WC011: Matzikama WC012: Cederberg WC013: Bergrivier Ward 1 Ward 2 Ward 3 Ward 4 Ward 5 Ward 6 Ward 7 Created on 17 May 2017 Statistics South Africa: Web page: www.statssa.gov.za Support: info@statssa.gov.za Copyright © 2010 Statistics South Africa. All rights reserved.





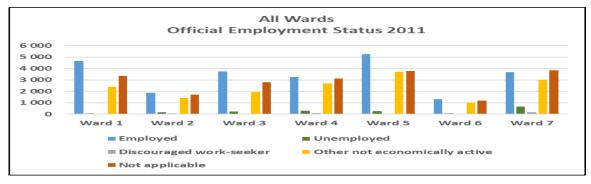


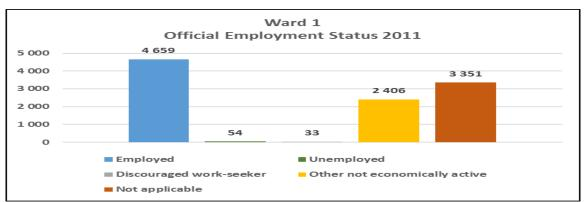
# **Employment**

# **Employment Status**

Source: StatsSA2011

Geography by Official for Person weighted	employment sta	itus									
	Employed	Unemployed	Discouraged work-seeker	Other not economically active	Not applicable	TOTAL	employed %	unemployed broad %	unemployed narrow %	Other not economically active	Not applicable
Western Cape	2 010 699	552 732	122 754	1 330 518	1 806 033	5 822 736	34.5%	11.6%	9.5%	22.9%	31.0%
DC1: West Coast	141 117	24 204	5 526	97 632	123 288	391 767	36.0%	7.6%	6.2%	24.9%	31.5%
WC011: Matzikama	23 808	3 888	1 302	15 951	22 200	67 149	35.5%	7.7%	5.8%	23.8%	33.1%
WC012: Cederberg	18 540	2 187	657	12 477	15 909	49 770	37.3%	5.7%	4.4%	25.1%	32.0%
WC013: Bergrivier	23 760	1 731	462	16 185	19 758	61 896	38.4%	3.5%	2.8%	26.1%	31.9%
Ward 1	4 659	54	33	2 406	3 351	10 503	44.4%	0.8%	0.5%	22.9%	31.9%
Ward 2	1 863	153	54	1 419	1 719	5 208	35.8%	4.0%	2.9%	27.2%	33.0%
Ward 3	3 747	228	21	1 938	2 796	8 730	42.9%	2.9%	2.6%	22.2%	32.0%
Ward 4	3 234	309	111	2 688	3 117	9 459	34.2%	4.4%	3.3%	28.4%	33.0%
Ward 5	5 265	258	30	3 699	3 762	13 014	40.5%	2.2%	2.0%	28.4%	28.9%
Ward 6	1 326	75	42	1 017	1 182	3 642	36.4%	3.2%	2.1%	27.9%	32.5%
Ward 7	3 666	654	165	3 012	3 834	11 331	32.4%	7.2%	5.8%	26.6%	33.8%
All cells in this table h	ave been randor	mly rounded t	o base 3								





# 7.1.3.3 Social Profile

There is currently limited information available on the indicators to determine the social-economic profile of a ward. Chapter 4 contains significant information on the social profile of Bergrivier municipal area. Information that could be obtained, include recent statistics from school and from the clinics:

# **Education and Skills**

Porterville High School

Indicator	2014	2015	2016	2017	2018
Number of learners	498	484	485	506	
Average learner/teacher ratio	33%	32%	32%	34%	
Average "dropout" rate	0%	0.4%	0%	0.1%	
Drop % in FET phase	n/a	n/a	n/a	n/a	
Number of primary schools	1	1	1	1	
Number of secondary schools	n/a	n/a	n/a	n/a	
Number of "no fee" schools	0	0	0	0	
Pass rate for Senior Certificate	100%	100%	100%	100%	

# Health

Town/Area		Year		Total clients	Total tested for HIV	Total tested positive
Porterville clinic	2014	2015	2016			
Headcount 5 years and older	15 108	13 710	15 541	53 790		
Headcount under 5 years	3 438	2 857	3 136			
Total clients accepted HCT (incl antenatal)	2 381	2 199	2 268		6 848	
Total clients tested HIV pos (incl antenatal)	34	47	25			106
Diabetes patients put on treatment 18 years and older - new	6	12	5			
Diabetes patients put on treatment under 18 years - new	1	3	1			
Hypertension case put on treatment under	0	1	5			
18 years - new  Hypertension case put on treatment 18 years and older - new	62	35	40			
	2211	2215	2212	Total	Total tested	Total tested
Porterville Mobile clinic	2014	2015	2016	clients	for HIV	positive
Headcount 5 years and older	2 266	1 953	1 709		8 569	
Headcount under 5 years	1 018	869	754			
Total clients accepted HCT (incl antenatal)	286	325	354		965	
Total clients tested HIV pos (incl antenatal)	2	4	2			8
Diabetes patients put on treatment 18 years and older - new	0	0	0			
Diabetes patients put on treatment under 18 years - new	0	0	0			
Hypertension case put on treatment under 18 years - new	0	0	0			
Hypertension case put on treatment 18 years and older - new	0	0	0			

# 7.1.3.4 Access to Municipal Services

It is important to acknowledge the distinction between bulk and reticulation infrastructure as to understand the priorities engineers at the municipality place on development. The needs of the community reflect predominantly on infrastructure such as streets, pavements, street lighting, water and sanitation on a household and street level. Whereas it is the priority of the municipality to deliver and maintain these services, the focus is also to ensure sustainable bulk infrastructure. This requires specialist knowledge and a study was done in 2016/17 by the municipality on the status of infrastructure. The following is a snapshot of the status of infrastructure in Bergrivier municipal area and Porterville's status can clearly be seen:

The legend of the snapshot is as follows:

- Red Upgrading needed before 2020
- Yellow Upgrading needed between 2020 and 2025
- Green Upgrading needed between 2025 and 2035

Town	Water Source	WTW	wwtw	Electricity	Storage
Piketberg	00				00
Porterville	:)	:)	0		
Velddrif					00
<u>Eendekuil</u>					
Redelinghuys	<b>:</b> )	<b>:</b> )	Septic Tanks		
Aurora			Septic Tanks		
Dwarskersbos					

The following is a brief discussion on the status of various infrastructure being delivered and service levels in Porterville: (Note: the figure for the rural areas will be incorporated once the information has been obtained and verified)

## Access to Piped Water

Piped (tap) water inside dwelling /institution	Piped (tap) water inside yard	Piped (tap) water on community stand: distance less than 200m from dwelling/ institution	Piped (tap) water on community stand: distance between 200m and 500m from dwelling/ institution	Piped (tap) water on community stand: distance between 500m and 1000m (1km) from dwelling /institution	Piped (tap) water on community stand: distance greater than 1000m (1km) from dwelling /institution	No access to piped (tap) water
1715	225	1	-	-	-	8

Source: StatsSA2011

# Energy or fuel for cooking

Electricity	Gas	Paraffin	Wood	Coal	Animal dung	Solar	Other	None	Unspecified	Not applicable
1824	74	1	36	1	-	-	-	12	-	-

Source: StatsSA2011

# Energy or fuel for lighting

Electricity	Gas	Paraffin	Candles (not a valid option)	Solar	None	Unspecified
1884	6	1	49	1	7	-

Source: StatsSA2011

#### Refuse removal

Removed by local authority/private company at least once a week	Removed by local authority/private company less often	Communal refuse dump	Own refuse dump	No rubbish disposal	Other
1937	1	2	8	-	1

Source: StatsSA2011

#### Source of Water

Regional/local water schem (operated by municipality water services provider)		Spring	Rain water tank	Dam/pool/ stagnant water	River /stream	Water vendor	Water tanker	Other
1934	2	2	1	2	-	-	1	7

Source: StatsSA2011

## Toilet facilities

None	Flush toilet (connected to sewerage system)	Flush toilet (with septic tank)	Chemical toilet	Pit toilet with ventilation (VIP)	Pit toilet without ventilation	Bucket toilet	Other
10	1876	6	-	-	-	46	11

Source: StatsSA2011

# 7.1.4 INFRASTRUCTURE DEVELOPED and/or MUNICIPAL SERVICES DELIVERED IN WARD 1 & WARD 2 COMBINED

# 7.1.4.1 Access to Basic Services

The following services are being delivered to indigent households on a sustainable level

	Water		Sanitation				
Urban	RDP	Informal	Septic tanks	Flush toilets			
1 B	Basic + 6kl Water		1	1 Rating			
	Electricity		Refuse Removal				
Limited	to 20 Amp=50 U	Inits	1 x /week				
	>20 Amp=0						

# 7.1.4.2 Capital spend on bulk infrastructure

Bulk infrastructure	Project	2014/15	2015/16	2016/17	2017/18
Water	Upgrade water infrastructure				
	Water infrastructure		3 000 000		
	Upgrade water infrastructure	5 900 000			
Electricity	Replace conventional electricity meters with prepaid	Х	х		
	Electricity Network Renewals	х	300 000		
Sanitation	Sanitation		14 200 000		
Housing					
Roads	Reseal				
	Construction of roads				
	Pave sidewalks				
Cemeteries					
Number of burials		81			

# 7.1.4.3 Housing applicants

Although the municipality is only an implementation agent for housing, it is important to highlight the backlog in housing in Ward 1:

Town Applicants Applicants Applicants Applicants Applicants Applicants Applicants	Town	Applicants						
---	------	------------	------------	------------	------------	------------	------------	------------

	2011/12	2012/13	2013/14	2014/15	2015/16	2016/17	2017/18
Porterville	1000	953	980	1012	956		

## 7.1.4.4 Libraries

The municipality delivers library services to the community on an agency basis and has a library in the town of Porterville and a mobile library in Berghof. The following information outlines these services:

## Library books issued per annum

LIBRARY	2013/14	2014/15	2015/16	2016/17	2017/18
Porterville	18 523	17 749	39 023		
Berghof	19 093	12 031	3 862		

## **Upgrades**

The following upgrades have been done in the Porterville library:

- Automated electronic library system and SLIMS;
- Fence for Porterville library; and
- Burglar bars for Porterville

# **Activities in the Library**

The library services in Bergrivier have a range of activities to offer to the community and mainly focuses on the children, youth and elderly groups in the community. The following activities are being offered by Porterville libraries:

- Regular story time for pre-school children.
- The libraries support and organize different reading circle
- Holiday Programmes include needlework, making Christmas cards and gift bags, listen to stories, decorating and eating cake, coloring in, playing games, be creative with recycled material, treasure hunt, Christmas tree decorations and gifts from scrap material, face painting and more;
- Library week this includes visits to schools to invite children to libraries, promote libraries to community at local Spar and OK, tea served to library users, invite local school to visit library.
- Exhibitions Exhibitions depends on the theme of the month. All libraries in Bergrivier are exposed to these exhibitions, except for smaller libraries. These exhibitions includes the following: Cancer, Book week, Heritage Day, Aids, Battered woman and children, Valentine's day, Easter, Christmas, Authors, Books and Movies, Drugs, Africa Day, Marriage, Children's books such as Dr. Seuss, Asterix, Art, Music, Mandela day.

## 7.1.4.5 Museums

The Jan Danckaert Society was established in 1973 and the museum in 1979. The museum was named after the leader of the first expedition that travelled through this area in 1660. The building was built in 1879 and was initially used as the court and prison. The following number of visitors since 2012 have visited the museum:

Number of visits	2013/14	2014/15	2015/16	2016/17	2017/18
	2 518	2 072	2 134		

# 7.1.4.6 Sport Development

The following sport facilities exist in Ward 1:

Rugby, Soccer, Athletics, Tennis, Netball, Bowls, Golf Swimming

## 7.1.4.7 Law enforcement

The municipality is responsible for law enforcement and the following is a summary of law enforcement in Ward 1:

- Patrols in all towns have been increased and regular road blocks and joint operations are being held with the SAPS;
- The enforcement of speed in all the areas;
- The education and mentoring of Pre School children to prepare themselves to be responsible road users in the future;
- The successful addressing and illumination of illegal squatters on Municipal open spaces;
- The signing of a contract between the SPCA and the Municipality to enhance better service delivery to address the animal needs and welfare. Regular Animal clinics being held;
- The renewing of a contract between the SPCA and the Municipality to enhance better service delivery to address the animal needs and welfare;
- The education and mentoring of Primary and Pre-school kids to prepare themselves to be responsible road users in the future. The "Daantjie Kat" training program was presented at various schools; and
- The sustained upgrading and refreshing of the road signage and markings in all the different areas of Bergrivier Municipality.

# 7.1.5 TOWN PLANNING

The management of planning and development within the Municipality takes place in accordance with National and Provincial legislation, combined with the Municipality's applicable by-laws and policies. The Municipality's

by-laws and policies are aligned with National and Provincial directives and aim to facilitate sustainable urban and rural development within the jurisdiction area of the Municipality. Planning also includes all aspects pertaining to the management of municipal immovable property (land).

## 7.1.5.1 Spatial Planning

The Spatial Development Framework (SDF) indicates which type of development should be allowed in the Municipality, where it should take place, and how such development should be undertaken to ensure the best possible outcomes for the Community. It is a spatial manifestation of the IDP and in terms of the legislative requirements the SDF must form an integral part of the IDP (MSA, 2000). There must therefore be alignment between the IDP and the SDF. The Municipal Council approved a new SDF on 26 February 2013 and the underlying principles throughout the SDF include the principles of spatial justice, spatial sustainability and efficiency and spatial resilience. The Bergrivier SDF strives to contribute to meet the following municipal objectives in all the Wards:

- Elimination of service and housing backlogs;
- Decrease in poverty;
- Elimination of social exclusion;
- Integration of human settlements;
- Stimulation of economic growth; and
- Development of skills levels.

The SDF is to be reviewed in 2018/2019.

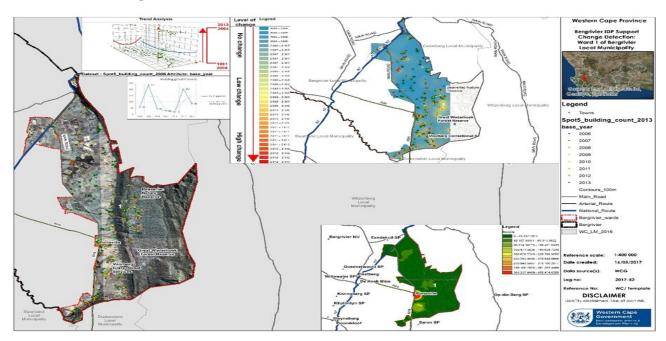
# 7.1.5.2 Land Use Management

The following indicates the various planning applications which were finalised since 2012/13 – 2015/16 for ward 1 and 2 collectively:

TYPE OF APPLICATION	TOWN	SUBDIVISIONS	REZONINGS	CONSENT USES	DEPARTURES	REMOVAL OF RESTRICTIONS
Planning applications received	Porterville	4	10	2	10	-
Applications finalised/resolved	Porterville	3	4	5	13	0
Applications outstanding	Porterville	4	1	1	4	0

It is important (and legislatively required) to keep record of the various planning decisions made by the competent authority. By spatially depicting these decisions, a visual representation can over time be constructed, which could assist to identify trends, needs and gaps and to direct future decisions on development planning issues.

# 7.1.5.3 Change Detection



During 2016, the Department of Environmental Affairs and Development Planning embarked on a project to investigate change detection for building growth trends and hot spot analysis for Western Cape municipalities: "Detecting Building Hotspots". With rapid changes in developments occurring over huge areas within the Western Cape Province, whereby many developments taking place unnoticed and unplanned shows an alarming signal that government planned infrastructure will soon be outrun, and this threatens government service delivery. Change detection is the assessment of the same area or object over specific different periods of time by means of quantitative analysis based on geo-metric registrations, radiometric normalisation, calibration, classification of change detection schemes, change detection methods and ground truth data (Mas, 1999).

Change detection was conducted through the use of the following methodologies: Data applied in these methodologies was the Eskom Spot 5 satellite building count data, and various geo-statistical analysis techniques were used as a spatial modelling tool to interpolate surface areas using SBC, and in terms of modelling building density point pattern spatial analysis was also carried out using the same data. Trend analysis was included in this project, because it's also a very important technique to show the rate at which building growth patterns are increasing or diminishing, and in which area this is happening. The technical report for the project, dated March 2016, is available for more detailed investigation.

In Ward 1, the above map and illustrative graphs show that the more dense development in the ward can be found around Porterville town, with a slightly less dense area south of Porterville, in the location of Voorberg. This trend ito density is to be expected, as it can be assumed by observation. Interestingly though, the building "hot spots" (the level of change) seem to be located more towards the mountainous area in the east of the ward, with a few red spots (more recent change) in the north. The study cannot predict the reason for these

hot spots, but merely shows trends that decision makers should be aware of, ito significance for service delivery. In the review of the Spatial Development Framework, closer investigation of these trends can direct the recommendations for the longer term.

#### 7.1.5.4 Development priorities

- Re-develop of Show Grounds and surrounding municipal land to optimise community integrated potential;
- Develop and implement a by-law on "problem buildings";
- Sourcing funds for the Precinct plans; and
- Local Economic Development.

#### 7.1.6 LOCAL ECONOMIC DEVELOPMENT

Although the Bergrivier Local Economic Development Strategy is for the municipal area as a whole, some projects will impact on Ward 1. Some of these projects include:

- Porterville CBD and Monte Bertha Precinct Plan;
- Enhancing local mobility;
- Informal trading The municipality provides retail trading spaces at R 100 per month amount. Lease agreements run for a period of 12 months. The purpose of these facilities is to provide traders in the informal economic sector with the opportunity to trade in the central business zones;
- LED Training through the West Coast Business Development Centre, a SMME Forum is envisaged for Ward
   1 and 2. The WCBDC is also responsible for a continuous programme of small business training.

According to a Business Climate Survey (2014) of the West Coast District, more than 60% of businesses were within the retail, wholesale trade, catering and accommodation sectors (MERO 2016 p38). The Small Enterprise Development Agency (SEDA) has also been offering assistance within the West Coast through providing business development support for SMMEs. (MERO 2016, p38). Agri-parks are currently being developed within the West Coast District which will result in opportunities for vegetable and crayfish farmers (MERO 2016, p38).

There are also tourism opportunities within the West Coast in terms of small business offering cycling tours, opening up backpackers as well as transporting tourists to local communities to experience local life. (MERO 2016, p38). Government can assist in the development of SMMEs in the District through creating incentives for foreign store owners to form partnerships with local store owners. This will assist in decreasing the tension between locals and foreigners as well as prevent local store owners from having to shut down their businesses. (MERO 2016, p38).

Improved transportation connectivity between West Coast areas and the Saldanha Bay IDZ would provide opportunity for SMME growth in the District. The SMMEs, which are predominantly locally owned, fall into the

following business types, namely engineering, construction, earth moving plant and tippers, transport and logistics, accommodation, catering, security, manufacturing and information technology. Challenges identified for the West Coast District were the lack of funding, lack of capacity as well as the lack of training. Despite these challenges, the West Coast Development Business Centre (WCBDC) identified that the number of developments in the West Coast District can bring about numerous opportunities for the SMMEs. Bergrivier Municipality has an agreement with the WCBD to assist in the development of SMMEs as they are there to develop and enhance SMMEs through the delivery of quality and cost competitive service (West Coast Development Business Centre, 2016).

#### 7.1.7 BERGRIVIER TOURISM

Bergrivier Tourism Organisation (BTO) - The Bergrivier Tourism Organisation (BTO) manages the tourism function on behalf of the municipality. BTO has offices in Piketberg, Velddrif, Porterville and Goedverwacht. The Municipality provides the BTO with a grant to cover for some of their operational costs during the financial years. The following activities and projects take place in ward 1 and still do on a yearly base:

- In Porterville a *Proudly Porterville Produce Route* is being explored;
- Porterville Tourism convinced the Tulbagh Wine Cellar to brand their Porter Mill Station export wine range, with a \_visit Porterville www.portervilletourism.co.za' wine bottle tag. This idea originated from the need expressed by product owners that visitors are looking for gifts and/or memorabilia of Porterville;
- Tourism Blue Print was contracted to design a website for Bergrivier Tourism and the URL www.travelbergrivier.co.za was registered as the official website address of the new site;
- BTO attend consumer shows such as the Outdoor Show, CTT Joint Marketing, Cape Town Getaway and
  the Namibian Tourism Expo. Most of these shows involve direct engagement with the public. With the
  exception of the Namibian Tourism Expo, BTO can attend these consumer shows at very low costs as
  most of the expenses are carried by the RTO; and
- Annual Paraglyding

#### 7.1.8 CLIMATE CHANGE AND BIODIVERSITY

The Municipality has a **Climate Change Adaption Plan** which is based on each ward in the Bergrivier area. The Municipality also highlights issues such as continued conservation of coastal, estuary and biodiversity, sustainable water management, developing the alternative energy plan, establish a PPC biomass-to-energy initiative in Piketberg and provide resilient and low carbon low income housing. The Municipality considers the management and promotion of protected areas and critical biodiversity as a socio-economic development priority. Plans and actions which has been taken includes:

- (a) Participation in the Local Action for Biodiversity Programme;
- (b) Use of CBAs in spatial development planning;
- (c) Conservation of the Berg Rivier Estuary;
- (d) Adopt a street tree campaign;
- (e) Coastal cleaning;
- (f) Cleaning of the Porterville stream;
- (g) Clearing of alien vegetation;
- (h) The development and implementation of an Estuary and Integrated Coastal Management Plan;
- (i) Biodiversity and training for Councillors, official and ward committee members and the municipal residents; and
- (j) Plans of incorporating green energy, solar geysers and energy efficiency measures in low cost housing

  Other biodiversity programmes include:
  - Recycling in all towns and introduction composting;
  - Ongoing efforts of addressing the rehabilitation of waste disposal sites;
  - Plans of awareness campaigns among farmers and in public schools to increase awareness of the importance of waste minimization and recycling.

#### 7.1.9 NEEDS IDENTIFIED BY WARD 1 FOR THE FOURTH GENERATION IDP

	Community	developmental need	s identified an	d addressed	
FINANCIAL SERVICES	CORPORATE SERVICES	TECHNICAL SERVICES	OFFICE OF MUNICIPAL MANAGER		
House-holds receive indi- gent grants (Can't be quantified per ward)	Sport facilities in Porterville (Rugby, soccer athletics, netball, bowling, golf and swimming)	Park street between West and Porter street	Climate change plan		
Payment rate for services 100,82 %	Better signage and marking of roads	Upgrade water infrastructure R 15,10 mil			
	Develop Precinct plan CBD & Monte Bertha	Infrastructure plans			
	Electronic system in libraries - "book detection"	Replace fencing of commonage			
	Animal clinic 3 visits/ annum	Recycling of waste			
	POP Centre	Electricity network R 650 000			
	Burglar bars for libraries	Upgrading of entrance parking cemetery			

	Modular library -	Replace fencing of				
	Berghof	commonage				
	BTO – Develop-					
	ment of products- annual program	Recycling of waste				
	Law enforcement - Patrolling, road blocks, education, contract DBV	Electricity network R 650 000				
	Uniform zoning scheme	Infrastructure plans				
	Programmes in library	Upgrading of sewerage works R 30 m				
		Safety report of dam				
		Replace electricity meters with prepaid R 1,75 M				
		Access road to gravel - cemetery				
		Development of recreational facilitiesat the dam				
	COMMUNITY DEVI	ELOPMENTAL NEEDS IDE	NTIFIED, BUT N	OT YET ADDR	ESSED	
			OFFICE OF			
FINANCIAL SERVICES	CORPORATE SERVICES	TECHNICAL SERVICES	MUNICIPAL MANAGER			
	Fire equipment	Build of Theron street (Waterkant street)				
	Review planning of show grounds	Irrigation of parks				
	Upgrading of Libraries	Build of Theron street (Waterkant street)				
	Upgrade tennis courts (Porterville)	Enlarge oxidation dams				
		Pump line - sewerage				
		Storm water Voor- trekker street				
		Greener Porterville				
		MOU WCBDC (small				
		businesses) Local Drug Action				
		Committee				
		TUK-TUKS				
		Implementation of "Precinct Plan"				
	NEW CC	MMUNITY DEVELOPME	NTAL NEEDS ID	ENTIFIED		
FINANCIAL SERVICES	CORPORATE SERVICES	TECHNICAL SERVICES	OFFICE OF MUNICIPAL MANAGER			
	Website for Porterville Tourism	Wood bridge Rose and Basson street	Economic Develop-			

Visible a	orcement - nd vigilant not used ct use)	Complete edging on road between Basson en Park street	Communica- tion improve- ment		
easier documer progress	chart?	Lighting Lang street security house, wine cellar, grave yard	Parking central for heavy vehicles, passenger transport to farms and access roads to farms		
Show gro (Integrati committe		Speed bumps Park street – traffic control	Computer centre		
By-Law condition building (		Electricity needed at farm-workers houses	Youth centrum		
Investiga Franklaai issue (cri	n/dam	Production of compost (EPWP)	Truck stop – town full of trucks at night with no washing facilities		
Restorati museum		Tar of road in Park street (slot)	Businesses – more variety of shops		
Vandalisi cemetery		Water taps for public use	Cleaning of empty plots. Uncontrolled growth of trees create security problems		
Speed Basson/	calming West street	Facilities for babies at existing public toilets			
Speed Mark Stro	calming	Dead trees to be replaced ((Basson street)			
farms	uipment on				
noise (m screamin	ne - dam- nusic, load g, littering)				
closed ea many licenses	ores to be arlier – too liquor				
farms	ibraries on grounds -				
neatness living the	of people ere				
	no control nicles with-				

	Dam – no access to be allowed after payment on Fridays					
		OTHER GOVERNMENT	DEPARTMENTS			
DEPARTMENT OF EDUCATION	DEPARTMENT OF HEALTH	DEPARTMENT SOCIAL SERVICES	DEPRT HUMAN SETTLE- MENT	DEPT WATER OR DEPT OF AGRI- CULTURE	DEPT OF TRANS- PORT PUBLIC WORKS	DEPT OF SAFETY
High school (government)	Clinic/health care on farms	Crèches on farms	Housing on farms	Sewerage system for farm worker houses	Road signs for school children - farms De Draai and Rietvlei	Magistra- te effecti- vity to be investiga- ted
					Building and tar of Dasklip pass	Local Police to be investi- gated
					Repair of Voortrek- ker street	

#### 7.1.10 BUDGET & CAPITAL PROGRAMME: 2017/18 – 2019/2020

This section outlines the budgetary provision for Ward 1. It should be noted that a single amount is being budgeted for the development of streets, pavements and street lights. Once the budget has been approved in May 2017, the Directorate Technical Services will develop the annual programme for pavements, streets and street lights in each ward. This draft programme will be communicated with the ward committees as to ensure that the needs as expressed by the community on where these infrastructure needs to be developed, are aligned. This programme will then be worked into the ward plan.

The following is the capital programme for Ward 1

Capital Items	Description		2017/18	2018/19	2019/20
Bulk Infrastructure					
Water	None				
Waste Water	Refurbishment and upgrade of WWTW (Ward 1 + 2 collectively)		12 073,000	12 575 000	13 306 000
Electricity	Bulk meter replacement (Ward 1 + 2 collectively)		R 60 000	60 000	60 000
	Install mini - sub for increased demand in industrial area			410 000	

Roads	Programmes to be finalised after approval of budget			
Pavements	Programmes to be finalised after approval of budget			
Housing	None			
Storm water	Programmes to be finalised after approval of budget			
Community facilities (Halls)	None			
Public parks/ re- creational facilities	Precinct Plan - subject to funding.			
Maintenance of infi	rastructure			
Water	None			
Roads	Low water bridge (Park street)	10 000		
Roads	Stabilise Wintervoor (Flood prevention)	35 000	35 000	
Electricity	High tension circuit breakers (Ward 1+2 collectively)	30 000		
Pavements	Programmes to be finalised after approval of budget			
Street Lights	Programmes to be finalised after approval of budget			
	Fence new cemetery (Ward 1+2 collectively)	200 000	200 000	150 000
Cemeteries	Fence cemetery (Ward 1+2 collectively)	50 000	50 000	50 000
Concernes	Gravel access road - cemetery		80 000	
	Upgrade entrance and parking		70 000	70 000
Community facilities	Paving community hall		30 000	35 000
Job creation: EPWP	and CWP			

EPWP: Waste Management	Collecting and sorting of solid waste		125 000		
EPWP: Electric works	Replace overhead lines with cables (Park Street)		36 000		
EPWP: Electric works	Replace overhead lines with cables and reroute HT cables (Mark/Park Street)		36 000		
EPWP: Waste Management	Sweeping and cleaning of refuse on sidewalks and furrows		80 000		
EPWP: Environ- ment and Culture projects	Fire preventing; cleaning vegetation and dry trees around the main water pipeline.		45 000		
EPWP: Infrastructure	Development and maintenance of buildings		15 300		
EPWP: Environ- ment and Culture projects	Maintenance and cleaning of parks and gardens		40 000		
EPWP: Environ- ment and Culture projects	Cleaning and picking up litter in town		85 000		
EPWP: Community Safety	Traffic and Law Enforcement - Total for BRM		180 000		
EPWP: Community Safety	Fire Services and Disaster Management - Total for BRM		159 000		
Libraries and Muse	ums				
Libraries	Book detection system		120 000	250 000	
Libraries	Upgrading of Porterville & Bettie Julius libraries			350 000	
Museums	Grant		228 540		
Sport facilities		Ī			
Law Enforcement					
Vehicle	New vehicle for new traffic officer			220 000	

Speed bumps	Speed calming measures.			50 000	
Social and Youth De	evelopment				
POP Centre	To be developed by Goedgedacht Trust. To be completed by Dec. 2017.				
Ward projects					
Cleaning	Cleaning of public park				
By-laws	By-law on dilapidated buildings and upkeep of property	43 000			
Department of Trai	nsport				
Piketberg/Porter- ville Road	To be completed in first semester of 2018				
Department of Edu	cation	•			
None					
Department of Hea	lth				
None					
Department of Soci	al Services				
None					

#### 7.1.11 EMERGENCY NUMBERS AND OTHER CONTACT DETAILS

Warc Councillor Cell 084 941 3133, Email danielsj@bergmun.org.za

Office 022 931 3047

SAPS Porterville 022 931 8700/ 10111

Ambulance Porterville 022 931 2601/10177

Fire brigade 083 272 3714/10177

Municipality Porterville	022 931 2100

For counselling contact ACVV office 022 931 2789 or SAPS

Badisa 022 931 2516

Combined Primary/High School Porterville 022 931 2174

Clinic 022 931 2711

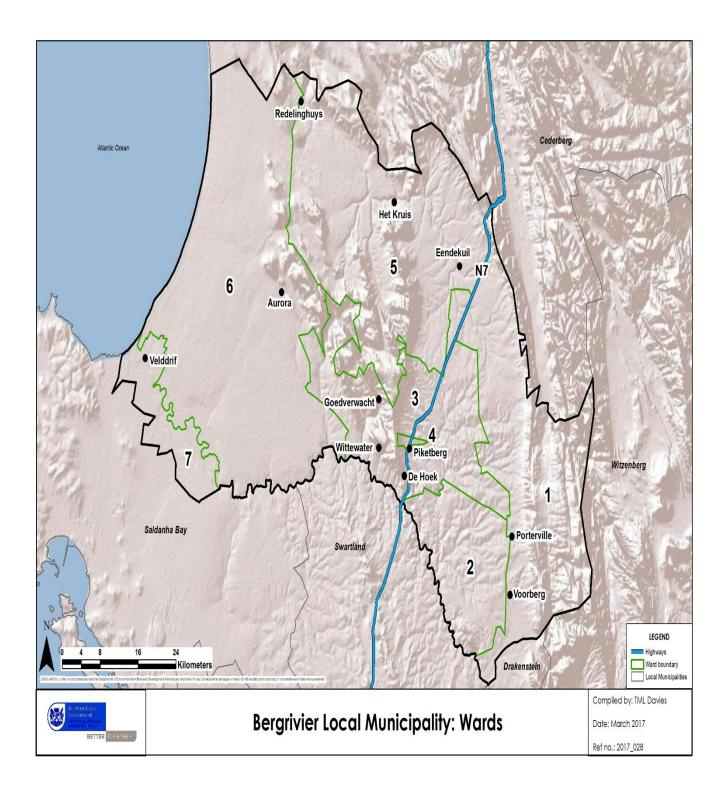
Porterville Hospital 022 931 2140

Cape Nature 022 931 2900

#### **EMERGENCY NUMBER**

10177

#### PART III: CHAPTER 7 - WARD PLANS - WARD 2





#### 7.2.1 PURPOSE OF WARD PLANS

The Fourth Generation IDP (Chapter 4) has significant updated information on the demographic profile of the Bergrivier municipal area. This information forms the baseline to make informed decisions on the future of Bergrivier and therefore defining the vision. One of the most serious constraints currently in the drafting of an IDP is the lack of detailed information on a ward level. Most of the new information obtained, is only available on a municipal level. The problem is further exacerbated by the fact that ward boundaries are political boundaries and could potentially (and did, in preparation for the 2016 elections) change every 5 years.

For these reasons, the baseline information of ward plans will be the baseline information of the relevant local communities and rural areas. This information may at the time of approving the Fourth Generation IDP not be complete and will be updated continuously during the term of the IDP. A survey is currently in the final phase of completion and will enable the municipality to determine the estimated number of people and households in each ward. This will contribute to the development of a more reliable demographic profile for each ward.

However, to ensure a comparative analysis, the 2011-statistics (StatsSA) will form the base of an exercise to determine an estimated, projected demographic profile. The study undertaken by the Department of Agriculture in 2016 on households in the rural areas, will also be incorporated into a complete profile. It is therefore important to note that the ward plan is a collective of information of settlements/towns in the ward and the rural areas. The purpose of the ward plan is not to provide additional information to the situational analysis as contained in Chapter 4 of the IDP, but rather to:

- empower ward councillors and their ward committees with a tool to understand the ward;
- strategically plan the future of the wards, and
- monitor progress being made.

For the aforementioned purposes, the ward plans contain:

- A profile of the ward committee members with contact details;
- A brief demographic profile of the ward;
- A brief profile on the status quo of infrastructure of the ward;
- The needs identified by the community during the Third Generation IDP (that has not been completed due to budgetary constraints) and the needs identified in preparation of the Fourth Generation IDP;
- The provision in the capital budget for the ward for the 2017/18, 2018/19 and 2019/20 medium term budgetary framework; and
- Emergency and other important information for the residents in the ward.

Any changes to the ward plans during the year will therefore only affect the refinement of the demographic profile of towns/settlements and not any of the core elements of the IDP, including the vision, strategic goals and objectives, needs identified by the community and the budget provision for the ward.

#### 7.2.2 WARD COMMITTEE MEMBERS

			T .	
Cllr Adam du Plooy	Janine van Wyk	Jane Marthinus	Sylvester	Vacant
			Wagenstroom	Sport & Culture
	Youth and child	Women	Safety	
Ward Councillor (Ward 2)	development	Contact details:	Contact details:	
Contact Details:	Contact details:	079 047 6089	082 962 8771	
071 018 6269	060 348 7544	E-mail	0020020772	
E-mail duplooya@bergmun.org.za		janemarthinus70@gmail.com		
Vacant	Vacant	Vacant	Jo-Anne Adriaanse	Vacant
Vacant	• acame	Vacant	30 Anne Adridanse	Vacant
			Health and Disables	Agriculture
Business	Education and Training	Aged and Charity	Contact Details 073 910 9816	
Highmen Swarts			0/3 910 9816	
Religion  Contact Details:  071 435 6855E-mail highmenswarts@yahoo.com				

#### 7.2.3 PROFILE OF WARD 2

#### 7.2.3.1 Geographical Description of Ward 2

Porterville is an unusual find in a magnificent setting at the foot of the Olifants River mountains, 27 km South-east of Piketberg. It is tiny, with wide, tree-lined streets, neat homes and gardens, and some graciously restored Victorian houses. The town was established in 1863 and is classified as a central place. Sound infrastructure has contributed towards the establishment of a Regional Kaap Agri as well as the Voorberg prison. Originally the region was inhibited by the San, also known as "Bushmen" before the arrival of the Dutch Settlers centuries ago. Climatic conditions vary from dry, sizzling summers with powerful thermals followed by the dramatic scenic snow topped mountains during the winter.

#### Area of Ward 2:

## Monte Bertha and the rural area to the South of Porterville

"Hiking trails, to places called Die Hel and De Tronk, reveal dramatic rock formations and an abundance of flora and fauna. Die Hel has one of the largest rock pools in South Africa. The Waterfall Trail leads where waterfalls plummet down towards undulating wheat fields. Also to enjoy is the Tulbagh Cellars with their own unique organically produced wines."

http://www.portervilletourism.co.za/

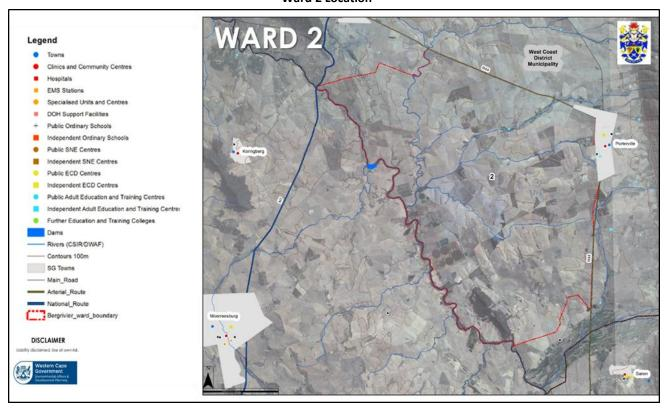
The town made history when the yellow *Disa uniflora* was discovered. The rare Disa flower grows wild here and blooms red and yellow in summer. Porterville serves as an ideal place for camping, hiking and breathing deeply as two rivers run through the beautiful landscape, home to Redfins and Yellowfins (both fish species). Bird life is plentiful and visitors can frolic in rock pools and waterfalls.

The town of 10 000 residents is already well-known abroad among the gliding fraternity as it annually plays host to a number of international and national competitions. The thermals of the mountains contribute to perfect paragliding conditions. Then there are the tourists looking for somewhere a little different. So, when it comes to wine, Porterville offers two choices which is the barrel fermented wines produced by garagists or do a wine tasting at the Porterville depot of the Tulbagh Wine Cellar. Visitors can smell, taste and buy local produce, available in town and on surrounding farms: pick figs during season; see how pomegranate and the citrus products are processed or sample local olives, honey and almonds. The smell of fynbos can be enjoyed as you drive up the mountain and visit an export cut flowers farm-home to the endemic *Protea magnifica* (Queen Protea). There is a lot to do and see in and around town even if you don't fly.

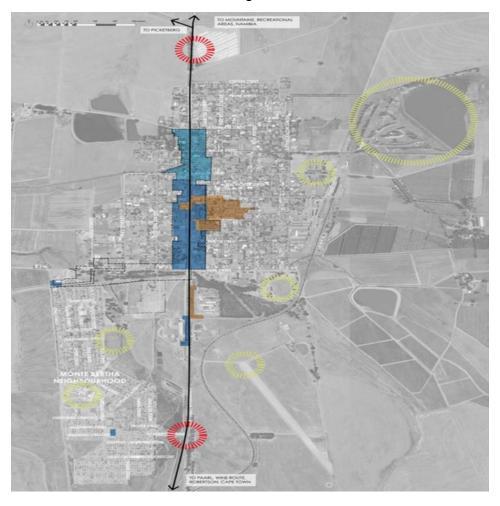
Monte Bertha is a predominantly coloured community. Among the people there is great diversity of talent for such a small community, which also has all the necessary shops and amenities for easy living. You'll even find Rastafarian herbalists to consult if you choose.

The following is a demarcation map of Ward 2:

#### **Ward 2 Location**



#### Aerial view of Porterville town showing main business area and Monte Bertha



#### 7.2.3.2 Demographic Profile

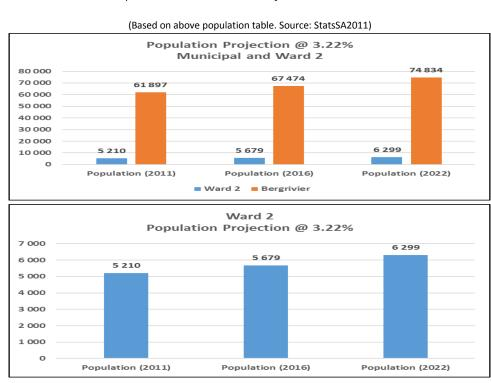
The following is the demographic profile of Ward 2 based on a variety of sources, including the Community Survey of 2016, MERO 2015 and the survey conducted by the municipality in collaboration with the West Coast District Municipality, StatsSA and Provincial Treasury as at March 2017. Note that not all information is available per Ward, and in the case of population statistics, it should be noted that the 2011 StatsSA statistics are based on the previous Ward boundaries, in place at the time.

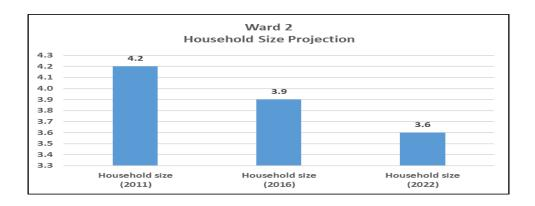
#### Population & Household

#### Population& Household projections 2011-2022

		20	11 Actual			J٤	201	6 A	ctual / Esti	ma	te	Ш		20	22 Estimat	e		JL	Actual	/Es	timate	╛
	Population (2011)		Households (2011)		Household size (2011)		Population (2016)		Households (2016)		Household size (2016)		Population (2022)		Households (2022)		Household size (2022)		pop. growth 2011-2016 per year		hh. growtt 2011-2016 per year	5
Western Cape (WC)	5 822 734		1 634 000		3.6		6 279 730		1 933 876		3.2		6 875 714		2 367 230		2.9		1.52%		3.43%	
West Coast DM	391 766		106 780		3.7		436 403		129 862		3.4		496 731		164 238		3.0		2.18%		3.99%	
Bergrivier	61 897	a.	16 275	σ.	3.8	a.	67 474	a.	19 072	σ.	3.5	a.	74 834	α.	23 070	a.	3.2	a.	1.74%	a.	3.22%	
ward 1	10 508	a.	2 676	a.	3.9	a.	11 455	€.	3 136	e.	3.7	e.	12 704	€.	3 793	e.	3.3	e.	1.74%	€.	3.22%	
ward 2	5 210	a.	1 238	a.	4.2	a.	5 679	€.	1 451	æ.	3.9	e.	6 299		1 755		3.6	€.	1.74%	€.	3.22%	
ward 3	8 727	a.	2 480	σ.	3.5	a.	9 513	€.	2 906	e.	3.3	e.	10 551	e.	3 5 1 5	æ.	3.0	e.	1.74%	€.	3.22%	
ward 4	9 460	a.	1 975	a.	4.8	a.	10 312	€.	2 314	e.	4.5	e.	11 437	€.	2 800	€.	4.1	€.	1.74%	€.	3.22%	
ward 5	13 015	a.	2 988	a.	4.4	a.	14 188	€.	3 502	e.	4.1	e.	15 735	e.		€.	3.7	€.	1.74%	€.	3.22%	
ward 6	3 646	a.	1 212	σ.	3.0	a.	3 975	€.	1 420	æ.	2.8	e.	4 408	e.	1718	æ.	2.6	e.	1.74%	e.	3.22%	
ward 7	11 332	a	3 705	<b>a</b> .	3.1	<u>a.</u>	12 353	e	4 342	e.	2.8	e.	13 700	<b>e</b> .	5 252	€.	2.6	e.	1.74%	€	3.22%	_
	61 898	a.	16 274	a.	3.8	a.	67 475	a.	19 071	a.	3.5	a.	74 835	a.	23 069	a.	3.2	a.	1.74%	a.	3.22%	_
otes:																						Т
Actual data from Co	nus 2011 or Co	omm	unity Survey	2016	i.														source:	Stat	ts SA (201:	1)

Population & Household Projections 2011-2022





#### Indigent Households

The municipality currently do not have statistics available on indigent households per Ward. However, approximately 25% of all households in Bergrivier Municipal Area are indigent.

#### **Population Groups**

Population Groups 2011

Source: StatsSA2011

Statistics South Africa
Descriptive\_Electoral\_Wards
Gender by Geography by Population group
for Person weighted

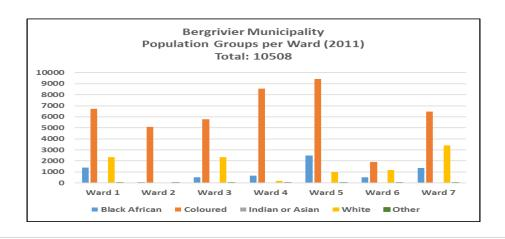
	Black African	Coloured	Indian or Asian	White	Other	Total
Western Cape	1912547	2840404	60761	915053	93969	5822734
DC1: West Coast	64110	260850	2181	61527	3098	391766
WC011: Matzikama	5705	50185	397	9968	892	67147
WC012: Cederberg	6308	37651	171	5462	175	49768
WC013: Bergrivier	7001	43915	256	10456	269	61897
Ward 1	1385	6712	51	2336	24	10507
Ward 2	67	5097	13	5	28	5209
Ward 3	511	5771	41	2345	59	8726
Ward 4	663	8540	41	175	41	9461
Ward 5	2509	9419	32	1011	44	13015
Ward 6	510	1922	24	1181	9	3646
Ward 7	1357	6455	53	3403	64	11333

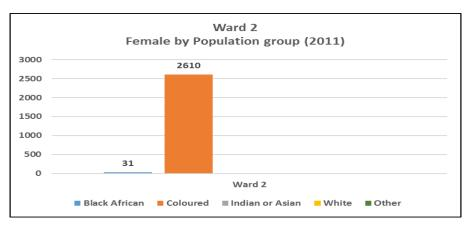
Created on 17 May 2017

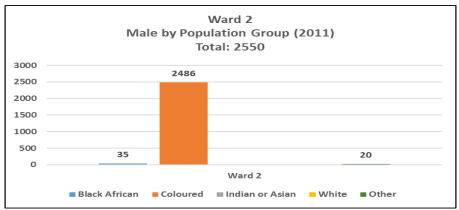
Statistics South Africa: Web page: www.statssa.gov.za

Support: info@statssa.gov.za

Copyright © 2010 Statistics South Africa. All rights reserved.







#### **Employment**

#### **Employment Status**

Source: StatsSA2011

Statistics South Africa
Education\_Electoral\_Wards
Table 1
Geography by Official employment status

for Person weighted

	Employed	Unemployed	Discouraged work-seeker	Other not economically active	Not applicable	TOTAL	employed %	unemployed broad %	unemployed narrow %	Other not economically active	Not applicable
Western Cape	2 010 699	552 732	122 754	1 330 518	1 806 033	5 822 736	34.5%	11.6%	9.5%	22.9%	31.0%
DC1: West Coast	141 117	24 204	5 526	97 632	123 288	391 767	36.0%	7.6%	6.2%	24.9%	31.5%
WC011: Matzikama	23 808	3 888	1 302	15 951	22 200	67 149	35.5%	7.7%	5.8%	23.8%	33.1%
WC012: Cederberg	18 540	2 187	657	12 477	15 909	49 770	37.3%	5.7%	4.4%	25.1%	32.0%
WC013: Bergrivier	23 760	1 731	462	16 185	19 758	61 896	38.4%	3.5%	2.8%	26.1%	31.9%
Ward 1	4 659	54	33	2 406	3 351	10 503	44.4%	0.8%	0.5%	22.9%	31.9%
Ward 2	1 863	153	54	1 419	1 719	5 208	35.8%	4.0%	2.9%	27.2%	33.0%
Ward 3	3 747	228	21	1 938	2 796	8 730	42.9%	2.9%	2.6%	22.2%	32.0%
Ward 4	3 234	309	111	2 688	3 117	9 459	34.2%	4.4%	3.3%	28.4%	33.0%
Ward 5	5 265	258	30	3 699	3 762	13 014	40.5%	2.2%	2.0%	28.4%	28.9%
Ward 6	1 326	75	42	1 017	1 182	3 642	36.4%	3.2%	2.1%	27.9%	32.5%
Ward 7	3 666	654	165	3 012	3 834	11 331	32.4%	7.2%	5.8%	26.6%	33.8%

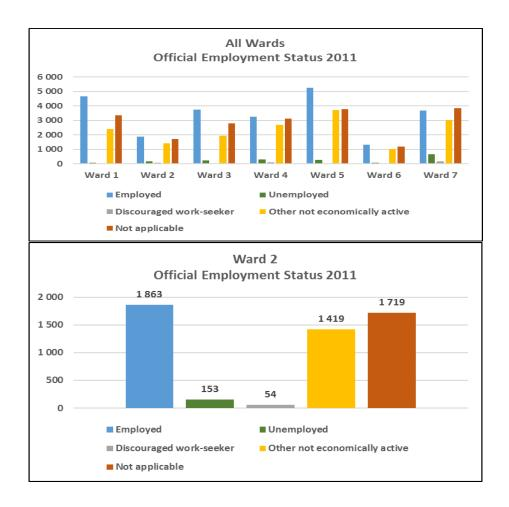
All cells in this table have been randomly rounded to base 3

Created on 18 May 2017

Statistics South Africa: Web page: www.statssa.gov.za

Support: info@statssa.gov.za

Copyright  $\ensuremath{@}$  2010 Statistics South Africa. All rights reserved.



#### 7.2.3.3 Social Profile

There is currently limited information available on the indicators to determine the social-economic profile of a Ward. Chapter 4 contains significant information on the social profile of Bergrivier municipal area. Information that could be obtained, include recent statistics from school and from the clinics:

#### **Education and Skills**

Willemsvallei Primary School (now Porterville Primary School)

Indicator	2014	2015	2016	2017
Number of learners	1 150	1 100	1 035	1 043
Average learner/teacher ratio	1/27	1/28	1/28	1/29
Average "dropout" rate	1%	1%	1%	1%
Drop % in FET fase	0	0	0	0
Number of primary schools	1	1	1	1
Number of secondary schools	0	0	0	0
Number of "no fee" schools	0	0	0	0
Pass rate for Senior Certificate	n/a	n/a	n/a	n/a

#### Health

Town/Area		Year		Total clients	Total tested for HIV	Total tested positive
Porterville clinic	2014	2015	2016			
Headcount 5 years and older	15 108	13 710	15 541	53 790		
Headcount under 5 years	3 438	2 857	3 136			
Total clients accepted HCT (incl antenatal)	2 381	2 199	2 268		6 848	
Total clients tested HIV pos (incl antenatal)	34	47	25			106
Diabetes patients put on treatment 18 years and older - new	6	12	5			
Diabetes patients put on treatment under 18 years - new	1	3	1			
Hypertension case put on treatment under 18 years - new	0	1	5			
Hypertension case put on treatment 18 years and older - new	62	35	40			
Porterville Mobile clinic	2014	2015	2016			
Headcount 5 years and older	2 266	1 953	1 709		8 569	
Headcount under 5 years	1 018	869	754			
Total clients accepted HCT (incl antenatal)	286	325	354		965	
Total clients tested HIV pos (incl antenatal)	2	4	2			8
Diabetes patients put on treatment 18 years and older - new	0	0	0			
Diabetes patients put on treatment under	0	0	U			
18 years - new	0	0	0			
Hypertension case put on treatment under						
18 years - new	0	0	0			
Hypertension case put on treatment 18 years and older - new	0	0	0			

#### 7.2.3.4 Access to Municipal Services

It is important to acknowledge the distinction between bulk and reticulation infrastructure as to understand the priorities engineers at the municipality place on development. The needs of the community reflect predominantly on infrastructure such as streets, pavements, street lighting, water and sanitation on a household and street level. Whereas it is the priority of the municipality to deliver and maintain these services, the focus is also to ensure sustainable bulk infrastructure. This requires specialist knowledge and a study was done in 2016/17 by the municipality on the status of infrastructure. The following is a snapshot of the status of infrastructure in Bergrivier municipal area and Porterville's status can clearly be seen:

The legend of the snapshot is as follows:

- Red Upgrading needed before 2020
- Yellow Upgrading needed between 2020 and 2025
- Green Upgrading needed between 2025 and 2035

Town	Water Source	WTW	wwrw	Electricity	Storage
Piketberg	00				
Porterville			00		
Velddrif			00	00	
Eendekuil					
Redelinghuys		<b>:</b> )	Septic Tanks		
Aurora			Septic Tanks		
Dwarskersbos					

The following is a brief discussion on the status of various infrastructure being delivered and service levels in Porterville: (Note: the figure for the rural areas will be incorporated once the information has been obtained and verified)

Access to Piped Water

Piped (tap) water inside dwelling /institution	Piped (tap) water inside yard	Piped (tap) water on community stand: distance less than 200m from dwelling/ institution	Piped (tap) water on community stand: distance between 200m and 500m from dwelling/ institution	Piped (tap) water on community stand: distance between 500m and 1000m (1km) from dwelling /institution	Piped (tap) water on community stand: distance greater than 1000m (1km) from dwelling /institution	No access to piped (tap) water
1715	225	1	-	-	-	8

Source: StatsSA2011

#### Energy or fuel for cooking

Electricity	Gas	Paraffin	Wood	Coal	Animal dung	Solar	Other	None	Unspecified	Not applicable
1824	74	1	36	1	-	-	-	12	-	-

Source: StatsSA2011

#### Energy or fuel for lighting

Electricity	Gas	Paraffin	Candles (not a valid option)	Solar	None	Unspecified
1884	6	1	49	1	7	-

Source: StatsSA2011

#### Refuse removal

Removed by local authority/private company at least once a week	Removed by local authority/private company less often	Communal refuse dump	Own refuse dump	No rubbish disposal	Other
1937 1		2	8	-	1

Source: StatsSA2011

#### Source of Water

Regional/local water scheme (operated by municipality or water services provider)	Borehole	Spring	Rain water tank	Dam/pool/ stagnant water	River /stream	Water vendor	Water tanker	Other
1934	2	2	1	2	1	1	1	7

Source: StatsSA2011

#### Toilet facilities

None	Flush toilet (connected to sewerage system)	Flush toilet (with septic tank)	Chemical toilet	Pit toilet with ventilation (VIP)	Pit toilet without ventilation	Bucket toilet	Other
10	1876	6	-	-	-	46	11

Source: StatsSA2011

# 7.2.4 INFRASTRUCTURE DEVELOPED and/or MUNICIPAL SERVICES DELIVERED IN WARD 2

#### 7.2.4.1 Access to Basic Services

The following services are being delivered to indigent households on a sustainable level:

	Water		Sanitation				
Urban	Urban RDP Informal		Septic tanks	Flush toilets			
1 B	asic + 6kl Water		1	1 Rate			
	Electricity		Refuse Removal				
Limited to 20 Amp=50 Units			1 x /week				
	>20 Amp=0						

#### 7.2.4.2 Capital spend on bulk infrastructure

Bulk infrastructure	Project	2013/14	2014/15	2015/16
---------------------	---------	---------	---------	---------

Water	Upgrade water infrastructure	3,2 mil		
	Water infrastructure			3 mil
	Upgrade water infrastructure		5.9 mil	
Electricity	Replace conventional electricity meters with prepaid		Х	х
	Electricity Network Renewals		х	0.3 mil
Sanitation				14 200 000
Housing				
Roads	Reseal			
	Construction of roads			
	Pave sidewalks			
Cemeteries				
Number of burials		87	81	

#### 7.2.4.3 Housing applicants

Although the municipality is only an implementation agent for housing, it is important to highlight the backlog in housing in Porterville (predominantly Ward 2):

Town	Applicants	Applicants	Applicants	Applicants	Applicants
	2011/12	2012/13	2013/14	2014/15	2015/16
Porterville	1000	953	980	1012	956

#### 7.2.4.4 Libraries

The municipality delivers library services to the community on an agency basis and has a library in the town of Porterville and a mobile library in Berghof. The following information outlines these services:

#### Library books issued per annum

LIBRARY	2011/12	2012/13	2013/14	2014/15	2015/16
Bettie Julies	7 636	6 657	6 495	6 229	11 944

#### **Upgrades**

The following upgrades have been done in the Porterville library:

- Automated electronic library system and SLIMS;
- · Fence for Porterville library; and
- Burglar bars for Porterville

#### **Activities in the Library**

The library services in Bergrivier have a range of activities to offer to the community and mainly focuses on the children, youth and elderly groups in the community. The following activities are to offer by Porterville libraries:

- Regular story time for pre-school children.
- The libraries support and organize different reading circle
- Holiday Programmes Needlework, making Christmas cards and gift bags, listen to stories, decorating and eating cake, colouring in, playing games, be creative with recycled material, treasure hunt, Christmas tree decorations and gifts from scrap material, face painting and more
- Library week Visit schools to invite children to libraries, promote libraries to community at local Spar and OK, tea served to library users, invite local school to visit library.
- Exhibitions Exhibitions depends on the theme of the month. All libraries in Bergrivier are exposed to these
  exhibitions except for smaller libraries. These exhibitions includes the following: Cancer, Book week,
  Heritage Day, Aids, Battered woman and children, Valentine's day, Easter, Christmas, Authors, Books and
  Movies, Drugs, Africa Day, Marriage, Children's books such as Dr. Seuss, Asterix, Art, Music, Mandela day.

#### 7.2.4.5 Sport Development

The following sport facilities exist in Ward 2:

Rugby, Soccer, Athletics, Tennis, Netball, Bowls, Golf Swimming

#### 7.2.4.6 Law enforcement

The municipality is responsible for law enforcement and the following is a summary of law enforcement in Ward 2:

- Patrols in all towns have been increased and regular road blocks and joint operations are being held with the SAPS;
- The enforcement of speed in all the areas;
- The education and mentoring of Pre School children to prepare themselves to be responsible road users in the future;
- The successful addressing and illumination of illegal squatters on Municipal open spaces;
- The signing of a contract between the SPCA and the Municipality to enhance better service delivery to address the animal needs and welfare. Regular Animal clinics are being held;

- The renewing of a contract between the SPCA and the Municipality to enhance better service delivery to address the animal needs and welfare:
- The education and mentoring of Primary and Pre-school kids to prepare themselves to be responsible road users in the future. The "Daantjie Kat" training program was presented at various schools; and
- The sustained upgrading and refreshing of the road signage and markings in all the different areas of Bergrivier Municipality.

#### 7.2.5 TOWN PLANNING

The management of planning and development within the Municipality takes place in accordance with National and Provincial legislation, combined with the Municipality's applicable by-laws and policies. The Municipality's by-laws and policies are aligned with National and Provincial directives and aim to facilitate sustainable urban and rural development within the jurisdiction area of the Municipality. Planning also includes all aspects pertaining to the management of municipal immovable property (land).

#### 7.2.5.1 Spatial Planning

The Spatial Development Framework (SDF) indicates which type of development should be allowed in the Municipality, where it should take place, and how such development should be undertaken to ensure the best possible outcomes for the Community. It is a spatial manifestation of the IDP and in terms of the legislative requirements the SDF must form an integral part of the IDP (MSA, 2000). There must therefore be alignment between the IDP and the SDF. The Municipal Council approved a new SDF on 26 February 2013 and the underlying principles throughout the SDF include the principles of spatial justice, spatial sustainability and efficiency and spatial resilience. The Bergrivier SDF strives to contribute to meet the following municipal objectives in all the Wards:

- Elimination of service and housing backlogs;
- Decrease in poverty;
- Elimination of social exclusion;
- Integration of human settlements;
- Stimulation of economic growth; and
- Development of skills levels.

The SDF is to be reviewed in 2018/2019.

#### 7.2.5.2 Land Use Management

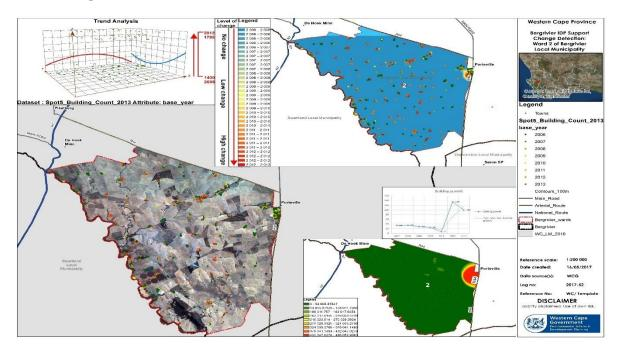
The following indicates the various planning applications which were finalised since 2012/13 - 2015/16 for Wards 1 and 2 collectively:

TYPE OF APPLICATION	TOWN	SUBDIVISIONS	REZONINGS	CONSENT USES	DEPARTURES	REMOVAL OF RESTRICTIONS
---------------------	------	--------------	-----------	--------------	------------	-------------------------

Planning applications received	Porterville	4	10	2	10	-
Applications finalised/resolved	Porterville	3	4	5	13	0
Applications outstanding	Porterville	4	1	1	4	0

It is important (and legislatively required) to keep record of the various planning decisions made by the competent authority. By spatially depicting these decisions, a visual representation can over time be constructed, which could assist to identify trends, needs and gaps and to direct future decisions on development planning issues.

#### 7.2.5.3 Change Detection



During 2016, the Department of Environmental Affairs and Development Planning embarked on a project to investigate change detection for building growth trends and hot spot analysis for Western Cape municipalities: "Detecting Building Hotspots". Rapid changes in developments occur over huge areas within the Western Cape Province, whereby many developments take place unnoticed and unplanned. This sends an alarming signal that government planned infrastructure will soon be outrun, which threatens government service delivery. Change detection is the assessment of the same area or object over specific different periods of time by means of quantitative analysis based on geo-metric registrations, radiometric normalisation, calibration, classification of change detection schemes, change detection methods and ground truth data (Mas, 1999).

Change detection was conducted through the use of the following methodologies: Data applied in these methodologies was the Eskom Spot 5 satellite building count data, and various geo-statistical analysis techniques were used as a spatial modelling tool to interpolate surface areas using SBC, and in terms of

modelling building density point pattern spatial analysis was also carried out using the same data. Trend analysis was included in this project, because it's also a very important technique to show the rate at which building growth patterns are increasing or diminishing, and in which area this is happening. The technical report for the project, dated March 2016, is available from the source Department, for more detailed investigation.

In Ward 2, the above map and illustrative graphs show that the denser development in the Ward can be found around the part of Porterville town which is included into this Ward. This trend ito density is to be expected, as it can be assumed by observation. In terms of the overall observation of the Ward, there are smaller hot spots of development distributed evenly throughout the Ward, with a few focus points in the vicinity of the Berg River and other side-feeders to the Berg River, as well as in areas of smaller settlements, probably tourism, agriculture or small place related. The study cannot predict the specific reason for these hot spots, but merely shows trends of development that decision makers should be aware of, ito significance for service delivery. In the review of the Spatial Development Framework, closer investigation of these trends can direct the recommendations for development over the longer term.

#### 7.2.5.4 Development priorities

- Re-develop of Show Grounds and surrounding municipal land to optimise community integrated potential.
- Sourcing funds for the Precinct plans.

#### 7.2.6 LOCAL ECONOMIC DEVELOPMENT

This Ward's urban settlement area includes only southern half of Porterville (the northern part being in Ward 2. The Ward is ±321 km2 in extent and consists of predominantly agricultural lands. It furthermore borders onto the Berg River which is significant ito tourism, agricultural and small place activity.

Although the Bergrivier Local Economic Development Strategy is for the municipal area as a whole, some projects will impact on Ward 1. Some of these projects include:

- Porterville CBD and Monte Bertha Precinct Plan;
- Enhancing local mobility;
- Informal trading The municipality provides retail trading spaces at R 100 per month amount. Lease agreements run for a period of 12 months. The purpose of these facilities is to provide traders in the informal economic sector with the opportunity to trade in the central business zones;
- LED Training through the West Coast Business Development Centre, a SMME Forum is envisaged for Ward 1 and 2. The WCBDC is also responsible for a continuous programme of small business training.

According to a Business Climate Survey (2014) of the West Coast District, more than 60% of businesses were within the retail, wholesale trade, catering and accommodation sectors (MERO 2016, p38). The Small Enterprise

Development Agency (SEDA) has also been offering assistance within the West Coast through providing business development support for SMMEs. (MERO 2016, p38). Agri-parks are currently being developed within the West Coast District which will result in opportunities for vegetable and crayfish farmers (MERO 2016, p38).

There are also tourism opportunities within the West Coast in terms of small business offering cycling tours, opening up backpackers as well as transporting tourists to local communities to experience local life. (MERO 2016, p38). Government can assist in the development of SMMEs in the District through creating incentives for foreign store owners to form partnerships with local store owners. This will assist in decreasing the tension between locals and foreigners as well as prevent local store owners from having to shut down their businesses. (MERO 2016, p38).

Improved transportation connectivity between West Coast areas and the Saldanha Bay IDZ would provide opportunity for SMME growth in the District. The SMMEs, which are predominantly locally owned, fall into the following business types, namely engineering, construction, earth moving plant and tippers, transport and logistics, accommodation, catering, security, manufacturing and information technology. Challenges identified for the West Coast District were the lack of funding, lack of capacity as well as the lack of training. Despite these challenges, the West Coast Development Business Centre (WCBDC) identified that the number of developments in the West Coast District can bring about numerous opportunities for the SMMEs. Bergrivier Municipality has an agreement with the WCBD to assist in the development of SMMEs as they are there to develop and enhance SMMEs through the delivery of quality and cost competitive service (West Coast Development Business Centre, 2016).

#### 7.2.7 BERGRIVIER TOURISM

Bergrivier Tourism Organisation (BTO) - The Bergrivier Tourism Organisation (BTO) manages the tourism function on behalf of the municipality. BTO has offices in Piketberg, Velddrif, Porterville and Goedverwacht. The Municipality provides the BTO with a grant to cover for some of their operational costs during the financial years. The following activities and projects take place in ward 1 and 2 and still do on a yearly base:

- In Porterville a *Proudly Porterville Produce Route* is being explored;
- Porterville Tourism convinced the Tulbagh Wine Cellar to brand their Porter Mill Station export wine range, with a \_visit Porterville www.portervilletourism.co.za' wine bottle tag. This idea originated from the need expressed by product owners that visitors are looking for gifts and/or memorabilia of Porterville:
- Tourism Blue Print was contracted to design a website for Bergrivier Tourism and the URL www.travelbergrivier.co.za was registered as the official website address of the new site;
- BTO attend consumer shows such as the Outdoor Show, CTT Joint Marketing, Cape Town Getaway and the Namibian Tourism Expo. Most of these shows involve direct engagement with the public. With the

exception of the Namibian Tourism Expo, BTO can attend these consumer shows at very low costs as most of the expenses are carried by the RTO; and

Annual Paraglyding

#### 7.2.8 CLIMATE CHANGE AND BIODIVERSITY

The Municipality has a **Climate Change Adaption Plan** which is based on each Ward in the Bergrivier area. The Municipality also highlights issues such as continued conservation of coastal, estuary and biodiversity, sustainable water management, developing the alternative energy plan, establish a PPC biomass-to-energy initiative in Piketberg and provide resilient and low carbon low income housing. The Municipality considers the management and promotion of protected areas and critical biodiversity as a socio-economic development priority. Plans and actions which has been taken includes:

- (k) Participation in the Local Action for Biodiversity Programme;
- (I) Use of CBAs in spatial development planning;
- (m) Conservation of the Berg River Estuary;
- (n) Adopt a street tree campaign;
- (o) Coastal cleaning;
- (p) Cleaning of the Porterville stream;
- (q) Clearing of alien vegetation;
- (r) The development and implementation of an Estuary and Integrated Coastal Management Plan;
- (s) Biodiversity and training for Councillors, official and Ward committee members and the municipal residents; and
- (t) Plans of incorporating green energy, solar geysers and energy efficiency measures in low cost housing.Other biodiversity programmes include:
  - Recycling in all towns and introduction composting;
  - Ongoing efforts of addressing the rehabilitation of waste disposal sites;
  - Plans of awareness campaigns among farmers and in public schools to increase awareness of the importance of waste minimization and recycling.

#### 7.2.9 NEEDS IDENTIFIED BY WARD 2 FOR THE FOURTH GENERATION IDP

COMMUNITY DEVELOPMENTAL NEEDS IDENTIFIED AND ADDRESSED						
FINANCIAL SERVICES	OFFICE OF THE MUNICIPAL MANAGER					
Households receive indigent grants (Can't be quantified per ward)	Electronic system in libraries -"book detection"	Infrastructure plans	Climate change plan			
Payment rate for services 69,26 %	Develop Precinct Plan CBD & Monte Bertha	Paving DJ Pearcelaan				

	Law enforcement - Patrolling, road blocks, preschool education, contract DBV	Paving of community hall	
	Uniform zoning scheme	Replace fence of commonage	
	Burglar bars libraries	Housing - 116 units (R 60,2 mil)	
	Animal clinic 3 visits/ annum	Upgrade entrance of graveyard parking	
	BTO Product development & annual program	Stabilize wintervoor	
	Better signage and marking of roads	Recycling of waste	
	Programmes in library	Safety report of dam	
	Sport facilities - rugby, soccer, athletics, tennis, netball, bowling, golf & swim	Upgrading sewage works R 30 million	
		Bulk electricity for housing project  Electricity network R	
		650 000	
		Build of Long street	
		Upgrade water infrastructure R 15,10 mil	
		Replace conventional meters with - pre-paid meters	
		Recycling of waste	
COMMUNITY D	EVELOPMENTAL NEEDS IDENTIFIE	D, BUT NOT YET ADDRESSE	D
FINANCIAL SERVICES	CORPORATE SERVICES	TECHNICAL SERVICES	OFFICE OF THE MUNICIPAL MANAGER
	Review planning of show grounds	Storm water in Voortrekker street	MOU with WCBDC
	Speed calming	Street lights Lang street	"Local Drug Action Committee"
	Safety of children at new RDP houses	Upgrade community hall	Youth survey
	Develop recreational facilities at dam	Enlarge oxidation dams	Implementation "Precinct Plan"
	Control over sport facilities	Greener Porterville	Premises for informal traders
	Fire equipment	Pump line - sewerage	TUK-TUKS
	Rebuild and tar of Dasklip pass	Irrigation of parks	
	Upgrading of libraries		
	POP- centre		
	Pavements where elderly live (street at swimming pool)		
NEW	COMMUNITY DEVELOPMENTAL N	NEEDS IDENTIFIED	
FINANCIAL SERVICES	CORPORATE SERVICES	TECHNICAL SERVICES	OFFICE OF THE MUNICIPAL MANAGER

Equal (free units) for all elders All pay	Burglar bars for community hall	Paving of all unpaved streets -Smit street	Youth Café
Cheaper municipal services	Elderly facilities	Storm water Disa street versus Voortrekker-street	Effective and sustai- nable youth develop- ment programs
	Speed calming on R44 close to new houses (60 km sign to be shifted)	Refuse not being removed timeously	Place for trucks overnight in town
	Expansion of sport facilities	Service on commonage (landing strip	School drop outs
	Free learner's license for matriculants	Speed bump at stop Long street community hall	Business space in Monte Bertha for local people
	Indoor sport centre	Extension of community hall	Unemployment Political affiliation transparent
	Land for police station	Transfer of title deeds	Create jobs in community
	Land use rights from residential to business sites	Moving of outside toilet	More youth activities needed
	Maintenance of sport facilities	Job creation in form of recycling	More expansion in Porterville eg businesses
	Municipal control over sport facilities	New cemetery	Burgernessie needs long term place
	Specific turning facility for trucks	New R44 bridge fencing behind neighbourhood	
	Speed calming out DJ Pearce lane corner at Disa street corner where children walk to swimming pool	Services sites	
	Winterhoek street speed calming - motorists drive too fast	Security needed at cemetery (vandalism)	
	Dogs roaming in streets	Railing for narrow bridge Park street	
	Recreational facilities (Braai facilities in Boom street)	Better/stronger lighting (Jakkalskloof road)	
	Facilities for toddlers at swimming pool (splash pools)	Correction of street names (spelling mistakes)	
		Paving of sidewalks (ward 2 not selective)	
		Need of GAP Housing	
		Standardise bus shelters (bricks)	
		Sweeping of roads and beautification	
		Upgrading and maintenance of Anna Swarts play park (toilets)	
		Paving in Disa street  N.Otto community hall tar of pavements	

		Eike street – when it rains,	
		water runs into yard	
		Swart street needs more	
		lightning	
		22 Eike street in need of a	
		drain cover	
		Disa street 62 has 4 drains	
		on one property and is a health risk	
		Build of Long street stage 2	
		Upgrading of pedestrian	
		bridge over "wintervore"	
		Storm water investigate in ward 2	
		Upgrading of vleiland next	
		to Smit street for play parks	
		and lawns	
		Street lightning at Longstreet next to school	
		Upgrading of tarred roads	
		in ward 2 repair	
		Water around houses when	
		it rains in Hendrik single 28	
		Sewerage problems	
		Cleaning of drains causes	
		odours  Removal of refuse bags is	
		slow - municipal workers	
		take own time	
		Greener Porterville	
		Graveyard almost full	
		Parking for Pella park	
		Channel in Boom street	
		stinks	
	OTHER GOVERNMENT DEPAR		
DEPARTMENT OF EDUCATION	DEPARTMENT OF HEALTH	DEPARTMENT SOCIAL SERVICES	DEPT HUMAN SETTLEMENT
High school and hostel	Own clinic for elders	Facility for elders	More housing needs
Special school for disabled		Centre for drug and alcohol	
		addicts	

### 7.2.10 BUDGET & CAPITAL PROGRAMME: 2017/18 – 2019/2020

This section outlines the budgetary provision for Ward 2. It should be noted that a single amount is being budgeted for the development of streets, pavements and street lights. Once the budget has been approved in May 2017, the Directorate Technical Services will develop an annual programme for pavements, streets and street lights in each ward. This draft programme will be communicated with the ward committees as to ensure

that the needs as expressed by the community on where these infrastructure needs to be developed, are aligned. This programme will then be worked into the ward plan.

The following is the capital programme for Ward 2:

Capital Items	Description		2017/18	2018/19	2019/20	
Bulk Infrastructure						
Water						
Waste Water	Refurbishment and upgrade of WWTW (Ward 1+2 collectively)		12 073 000	12 575 000	13 306 000	
Electricity	Bulk meter replacement (Ward 1+2 collectively)		60 000	60 000	60 000	
Roads	Programme to be finalised after approval of budget.					
Pavements	Programme to be finalised after approval of budget.					
Housing	None					
Stormwater	Programme to be finalised after approval of budget.					
Community facilities						
Public parks and recreational facilities	Precinct Plan-subject to funding.					
Maintenance of infrastructure						
Water	Stabilise wintervoor (Flood prevention)		35 000	35 000	35 000	
Roads	Gravel access roads cemetery			80 000		
Pavements	Paving Community Hall			R30 000	R35 000	
Electricity	High tension circuit breakers		30 000	30 000	40 000	

Street Lights	Programme to be finalised after approval of budget.				
Refuse removal	Programme to be finalised after approval of budget.				
Cemeteries	Fence new cemetery (Ward 1+2 collectively)	200 000	200 000	150 000	
Cemeteries	Fence cemetery (Ward 1+2 collectively)	150 000			
Community facilities					
Job creation: EPWP ar	nd CWP				
EPWP: Infrastructure	Flood prevention storm water channels (Boom Street)	45 000			
EPWP: Waste Management	Collecting and sorting of solid waste	125 000			
EPWP: Waste Management	Sweeping and cleaning of refuse on sidewalks and furrows	80 000			
EPWP: Environment and Culture projects	Fire preventing, cleaning vegetation and dry trees around the main water pipeline.	45 000			
EPWP: Infrastructure	Development and maintenance of buildings	15 300			
EPWP: Environment and Culture projects	Maintenance and cleaning of parks and gardens	40 000			
EPWP: Environment and Culture projects	Cleaning and picking up litter in town	85 000			
EPWP: Infrastructure	Greener Porterville project, planting of plans in the vlei area	40 000			
EPWP: Community Safety	Traffic and Law Enforcement	180 000			
EPWP: Community Safety	Fire Services and Disaster Management - Full amount for Bergrivier Municipality	159 000			
Libraries and Museums					
Libraries	Upgrading of Porterville & Bettie Julius libraries		350 000		
Museums	Museum in ward 1				

Sport facilities							
Law Enforcement							
Equipment	Equipment for learners licence classes			20 000	20 000		
Speed bumps	Speed calming measures - Location to be determined			50 000			
Social and Youth Deve	elopment	ı					
POP Centre	To be developed by Goedgedacht Trust. To be completed by December 2017.		х				
Ward projects							
Training programme	Training programme for waste recycling, especially making of compost						
Beautification	Beautification of whole area, including planting of trees and upgrading of pavements		43 000				
Planting of trees	Planting of trees and greening of play parks						
Department of Transp	ort						
Piketberg/Porterville road	To be completed in first semester of 2018						
Department of Educat	ion	ı					
Willemsvallei Primary							
Department of Health	Department of Health						
None							
Department of Social S	Services						
None							

# 7.2.11 EMERGENCY NUMBERS AND OTHER CONTACT DETAILS

Ward Councillor Cell 071 018 6269, Email <a href="mailto:duplooya@bergmun.org.za">duplooya@bergmun.org.za</a>

Office 022 931 3017

SAPS Porterville 022 931 8700

Ambulance Porterville 022 931 2601

Fire brigade 083 272 3714

Municipality Porterville 022 931 2100

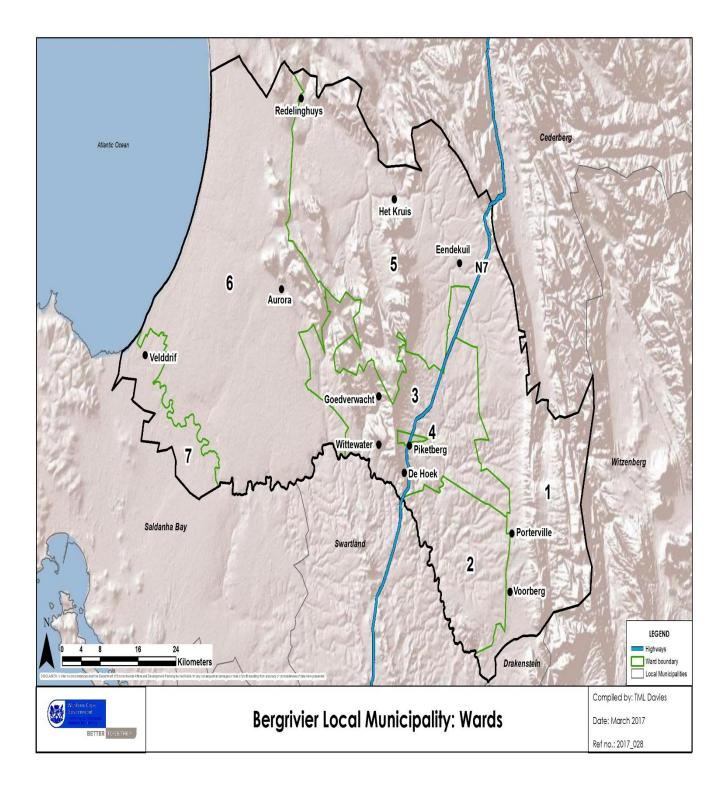
For counselling contact ACVV office 022 931 2789 or SAPS

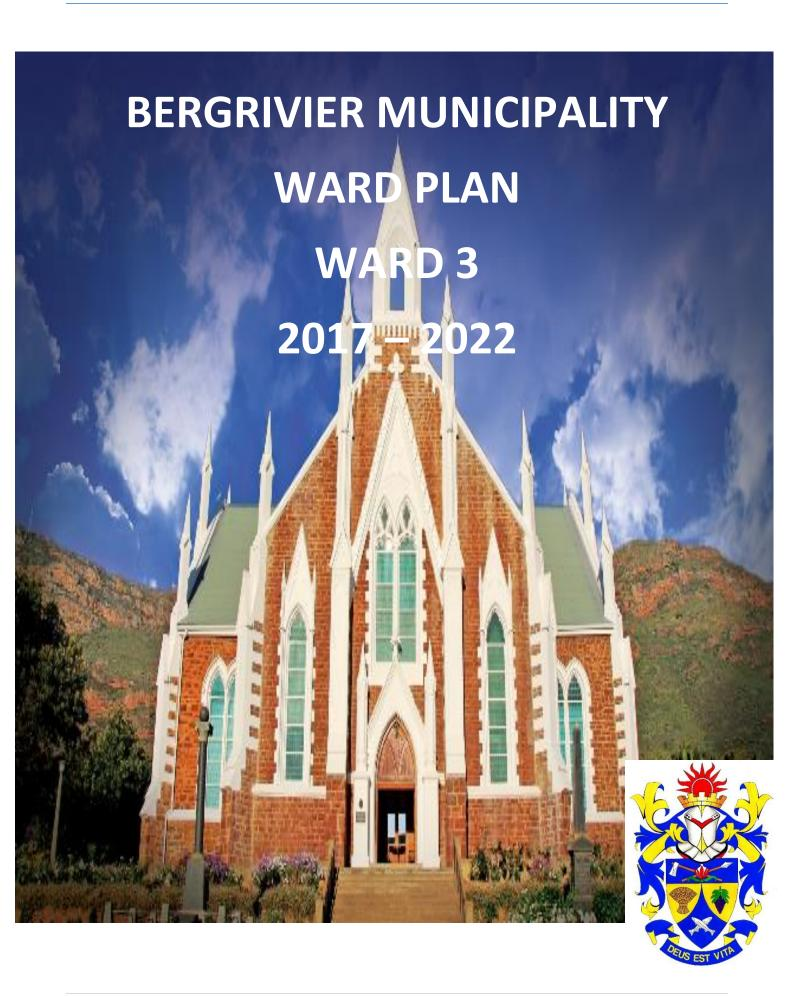
Porterville Primary School 022 931 2505

Clinic 022 931 2711

FIRE EMERGENCY 10177

# PART III: CHAPTER 7 - WARD PLANS - WARD 3





### 7.3.1 PURPOSE OF WARD PLANS

The Fourth Generation IDP (Chapter 4) has significant updated information on the demographic profile of the Bergrivier municipal area. This information forms the baseline to make informed decisions on the future of Bergrivier and therefore defining the vision. One of the most serious constraints currently in the drafting of an IDP is the lack of detailed information on a ward level. Most of the new information obtained, is only available on a municipal level. The problem is further exacerbated by the fact that ward boundaries are political boundaries and could potentially (and did, in preparation for the 2016 elections) change every 5 years.

For these reasons, the baseline information of ward plans will be the baseline information of the relevant local communities and rural areas. This information may at the time of approving the Fourth Generation IDP not be complete and will be updated continuously during the term of the IDP. A survey is currently in the final phase of completion and will enable the municipality to determine the estimated number of people and households in each ward. This will contribute to the development of a more reliable demographic profile for each ward.

However, to ensure a comparative analysis, the 2011-statistics (StatsSA) will form the base of an exercise to determine an estimated, projected demographic profile. The study undertaken by the Department of Agriculture in 2016 on households in the rural areas, will also be incorporated into a complete profile. It is therefore important to note that the ward plan is a collective of information of settlements/towns in the ward and the rural areas. The purpose of the ward plan is not to provide additional information to the situational analysis as contained in Chapter 4 of the IDP, but rather to:

- empower ward councillors and their ward committees with a tool to understand the ward;
- strategically plan the future of the wards, and
- monitor progress being made.

For the aforementioned purposes, the ward plans contain:

- A profile of the ward committee members with contact details;
- A brief demographic profile of the ward;
- A brief profile on the status quo of infrastructure of the ward;
- The needs identified by the community during the Third Generation IDP (that has not been completed due to budgetary constraints) and the needs identified in preparation of the Fourth Generation IDP;
- The provision in the capital budget for the ward for the 2017/18, 2018/19 and 2019/20 medium term budgetary framework; and
- Emergency and other important information for the residents in the ward.

Any changes to the ward plans during the year will therefore only affect the refinement of the demographic profile of towns/settlements and not any of the core elements of the IDP, including the vision, strategic goals and objectives, needs identified by the community and the budget provision for the ward.

# 7.3.2 WARD COMMITTEE MEMBERS



#### 7.3.3 PROFILE OF WARD 3

# 7.3.3.1 Geographical Description of Ward 3

Ward 3 comprises the Western and Southern portion of Piketberg Town, De Hoek, Wittewater and Goedverwacht.

Snuggled against the Piket Mountain lies Piketberg, an unexpected surprise to the adventurous tourist. An area of vast contrast and unexpected beauty, it traverses rugged mountains and shelters bountiful valleys. The beauty is magnified by the unexpectedness of it all. Piketberg is nestled between rolling wheat fields, vineyards, fruit growing farms and rich fynbos and in the centre of it all - the striking stone Dutch Reformed Church where it all started in 1880. Piketberg is less than two hour's drive from Cape Town. This town offers its visitors many possibilities – spaces to release

Area of Ward 3: Western and Southern portion of Piketberg Town, De Hoek, Wittewater & Goedverwacht

"Goedverwacht is situated off the R399 near Piketberg. The village was established as a cattle farm in 1810 by a farmer, Hendrik Schalk Burger. He bequeathed the farm to his slave Maniesa and her descendants. In 1889 the Moravian Missionaries bought the farm and since then the locals have been involved in the property.

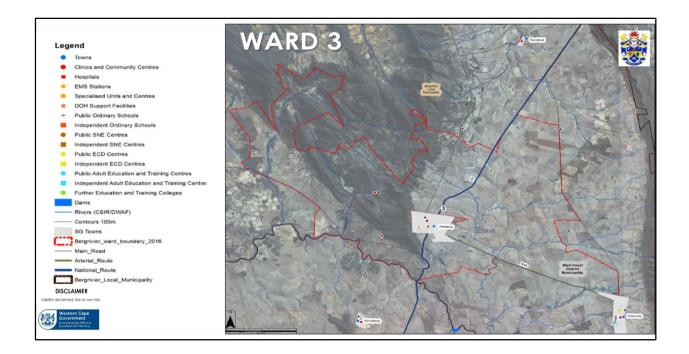
The Church building, modern styled houses and the beautiful gardens are examples of the fine local craftsmanship. The tranquillity of the village is complimented by big evergreen trees along the main road."

http://www.portervilletourism.co.za/

one's energy or try your skills at fishing, hiking, and mountain biking, or simply relaxing and freeing one's spirit in the breath-taking scenery of the country-side as your connectedness with the earth can be sensed in every contact. The majestic beauty of nature comes as a surprise to many visitors-from wide open spaces in tapestry of colours, depending on the season, to high rising peaks of Table Mountain sandstone. The abundance of pristine fynbos and bird life give nature lovers all the entertainment they can ask for. Birding opportunities abound for the ornithologist or for someone who is just out to enjoy the cheerful twitter.

For the cultural traveller the area offers the mission stations Goedverwacht and Wittewater. Goedverwacht was established in 1881 as a Moravian station and is situated in a fertile valley and boasts beautiful historical buildings, including a Mission store and water mill, an Arts and craft centre and overnight accommodation. Wittewater, also a Mission station was established in the 19<sup>th</sup> century. The village nestles on the slopes of the Piketberg Mountain and was run as a single unit with the Goedverwacht mission station. Today, both Goedverwacht and Wittewater are private towns and the municipality does not deliver services to these areas. De Hoek is a private mining town belonging to PPC (cement mine and factory) where most of its employees work, reside and relax.

The following map is a demarcation map of Ward 3



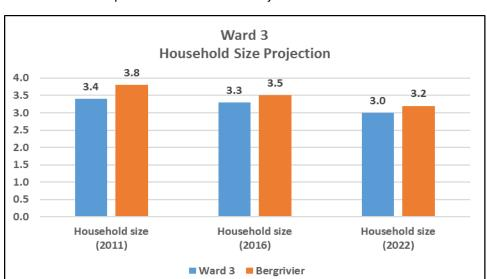
# 7.3.3.2 Demographic Profile

The following is the demographic profile of Ward 3 based on a variety of sources, including the Community Survey of 2016, MERO 2015 and the survey conducted by the municipality in collaboration with the West Coast District Municipality, StatsSA and Provincial Treasury as at March 2017. Note that not all information is available per ward, and in the case of population statistics, it should be noted that the 2011 StatsSA statistics are based on the previous ward boundaries.

# Population and Household

Source: StatsSA 2011

		20	011 Actual			∐	201	.6 A	Actual / Esti	mat	te	$\prod$		20	22 Estimat	e		IJ	Actual	/ E	stimate	
	Population (2011)		Households (2011)		Household size (2011)	ı	Population (2016)		Households (2016)		Household size (2016)		Population (2022)		Households (2022)		Household size (2022)		pop. growti 2011-2016 per year	1	hh. growt 2011-201 per year	5
Western Cape (WC)	5 822 734		1 634 000		3.6		6 279 730		1 933 876		3.2		6 875 714		2 367 230		2.9		1.52%		3.43%	
West Coast DM	391 766		106 780		3.7		436 403		129 862		3.4		496 731		164 238		3.0		2.18%		3.99%	
Bergrivier	61 897	a.	16 275	а.	3.8	a.	67 474	a.	19 072	a.	3.5	a.	74 834	а.	23 070	a.	3.2	a.	1.74%	a.	3.22%	
ward 1	10 508	a.	2 676	a.	3.9	a.	11 455	€.	3 136	æ.	3.7	æ.	12 704	e.	3 793	æ.	3.3	e.	1.74%	e.	3.22%	
ward 2	5 210		1 238		4.2	a.	5 679				3.9	æ.	6 299		1755		3.6	€.	1.74%	€.	3.22%	
ward 3	8 727	a.	2 480	a.	3.5	a.	9 513	₽.	2 906	æ.	3.3	æ.	10 551	e.	3 5 1 5	æ.	3.0	e.	1.74%	e.	3.22%	
ward 4	9 460	a.	1 975		4.8	a.	10 312				4.5	æ.	11 437		2 800		4.1	€.	1.74%	e.	3.22%	
ward 5	13 015	_	2 988	_	4.4	a.	14 188			e.	4.1	æ.	15 735	_	4236	_	3.7	e.	1.74%	e.	3.22%	
ward 6	3 646	_	1 212		3.0	a.	3 975			æ.	2.8	æ.	4 408	_	1718		2.6	€.	1.74%	€.	3.22%	
ward 7	11 332				3.1	<u>a.</u>	12 353	_			2.8	e.	13 700		5 252		2.6	e	1.74%		3.22%	_
	61 898	a.	16 274	a.	3.8	a.	67 475	a.	19 071	a.	3.5	a.	74 835	a.	23 069	a.	3.2	a.	1.74%	0.	3.22%	_
ites:																						
Actual data from C	enus 2011 or C	omm	unity Survey	2016	ă.														source	Sta	ts SA (201	1



#### Population & Household Projections 2011 – 2022

(Based on above population table. Source: StatsSA2011

# Indigent Households

The municipality currently do not have statistics available of indigent households per ward. However, approximately 25% of all households in Bergrivier Municipal Area are indigent.

# **Population Groups**

Statistics South Africa

Created on 17 May 2017

Support: info@statssa.gov.za

Statistics South Africa: Web page: www.statssa.gov.za

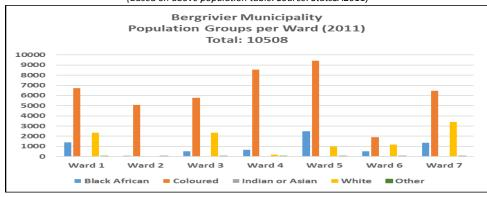
Copyright © 2010 Statistics South Africa. All rights reserved.

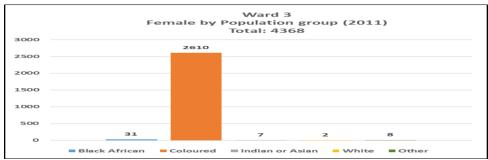
Population Groups 2011

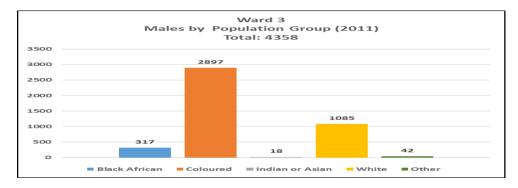
Descriptive\_Electoral\_Wards Gender by Geography by Population group for Person weighted Black African Coloured Indian or Asian White Other Total Western Cape DC1: West Coast WC011: Matzikama WC012: Cederberg WC013: Bergrivier Ward 1 Ward 2 Ward 3 Ward 4 Ward 5 Ward 6 Ward 7 

Source: StatsSA2011

#### (Based on above population table. Source: StatsSA2011)







# **Employment**

Table 1

#### **Employment Status**

Statistics South Africa Education\_Electoral\_Wards Source: StatsSA201

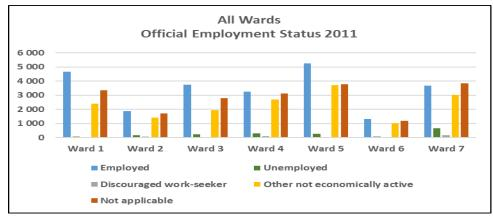
Geography by Official employment status for Person weighted Not Not TOTAL Western Cape 2 010 699 552 732 122 754 1 330 518 1 806 033 5 822 736 34.59 22.9% 31.0% DC1: West Coast 141 117 24 204 36.0% 7.6% 6.2% 24.9% 31.5% 5 526 97 632 123 288 391 767 WC011: Matzikama 23 808 67 149 35.5% 7.7% 23.8% 33.1% 5.8% WC012: Cederberg 18 540 2 187 657 12 477 15 909 49 770 37.3% 5.7% 4 4% 25.1% 32.0% WC013: Bergrivier 3.5% 2.8% 23 760 1 731 462 16 185 19 758 61 896 38.4% 26.1% 31.9% Ward 1 4 659 54 33 54 2 406 1 419 3 351 1 719 10 503 44.4% 0.8% 0.5% 22.9% 27.2% 31.9% Ward 2 35.8% 1 863 153 5 208 4.0% 2.9% 33.0% Ward 3 3 747 228 8 730 42.9% 2.9% 2.6% 32.0% Ward 4 3 234 309 111 2 688 3 117 9 459 34.2% 4.4% 3.3% 28.4% 33.0% 5 265 3 699 3 762 13 014 40.5% 2.2% 2.0% 28.4% 28.9% 258 Ward 6 1 326 75 42 1017 1 182 3 642 36.4% 3.2% 2.1% 27.9% 32 5% 11 331 Ward 7 3 666 654 165 3 012 3 834 32.4% 5.8% 26.6% 33.8%

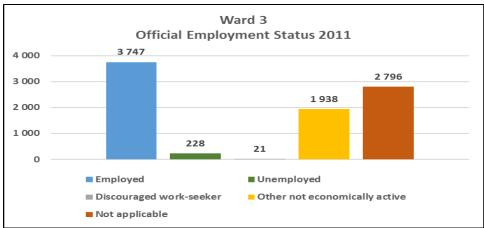
All cells in this table have been randomly rounded to base 3

Created on 18 May 2017

Statistics South Africa: Web page: www.statssa.gov.za Support: info@statssa.gov.za

Copyright © 2010 Statistics South Africa. All rights reserved.





#### 7.3.3.3 Social Profile

There is currently limited information available on the indicators to determine the social-economic profile of a ward. Chapter 4 contains significant information on the social profile of Bergrivier municipal area. Information that could be obtained, include recent statistics from the local school and from the clinics:

#### **Education and Skills**

## Piketberg High School

Indicator	2014	2015	2016	2017
Number of learners	634	630	645	663
Average learner/teacher ratio	35.2	35	35.8	39
Average "dropout" rate	1	1	0	0
Drop % in FET phase	0,01%	0,01%	0	0
Number of primary schools	-	-	-	-
Number of secondary schools	-	-	-	-
Number of "no fee" schools	-	-	ı	-
Pass rate for Senior Certificate	100%	100%	100%	

#### Health

Piketberg clinic	2014	2015	2016	Total clients	Total tested for HIV	Tested positive
Headcount 5 years and older	38 143	35 280	37 278	133 706		

Headcount under 5 years	8 731	7 376	6 898			
Total clients accepted HCT (incl antenatal)	2 836	3 612	3 760		10 208	
Total clients tested HIV pos (incl antenatal)	182	224	170			576
Diabetes patients put on treatment 18						
years and older - new	15	34	17			
Diabetes patients put on treatment under						
18 years - new	0	1	0			
Hypertension case put on treatment under 18 years - new	4	2	3			
Hypertension case put on treatment 18	4		3			
years and older - new	61	97	58			
Piketberg Mobile Clinic	2014	2015	2016	Total clients	Total tested for HIV	Tested positive
Headcount 5 years and older	9 564	9 085	8 607			
Headcount under 5 years	3 200	2 972	2 793	36 221		
Total clients accepted HCT (incl antenatal)	1 724	1 271	1014		4 009	
·					4 003	51
Total clients tested HIV pos (incl antenatal)  Diabetes patients put on treatment 18	27	10	14			31
years and older - new	0	0	0			
Diabetes patients put on treatment under						
18 years - new	0	0	0			
Hypertension case put on treatment under						
18 years - new	0	0	0			
Hypertension case put on treatment 18	0	0	0			
years and older - new	0	0	0	Total	Total tested	Tested
				lulai	Total testeu	esiteu
Goedverwacht clinic	2014	2015	2016	clients	for HIV	positive
	3 060	3 512	3 192	clients		
Headcount 5 years and older	3 060	3 512				
Headcount 5 years and older Headcount under 5 years	3 060 516	3 512 583	3 192 522	clients	for HIV	
Headcount 5 years and older Headcount under 5 years Total clients accepted HCT (incl antenatal)	3 060 516 178	3 512 583 359	3 192 522 440	clients	for HIV	
Headcount 5 years and older Headcount under 5 years Total clients accepted HCT (incl antenatal) Total clients tested HIV pos (incl antenatal)	3 060 516	3 512 583	3 192 522	clients	for HIV	positive
Headcount 5 years and older Headcount under 5 years Total clients accepted HCT (incl antenatal)	3 060 516 178	3 512 583 359	3 192 522 440	clients	for HIV	positive
Headcount 5 years and older Headcount under 5 years Total clients accepted HCT (incl antenatal) Total clients tested HIV pos (incl antenatal) Diabetes patients put on treatment 18	3 060 516 178 2	3 512 583 359 2	3 192 522 440 0	clients	for HIV	positive
Headcount 5 years and older Headcount under 5 years Total clients accepted HCT (incl antenatal) Total clients tested HIV pos (incl antenatal) Diabetes patients put on treatment 18 years and older - new	3 060 516 178 2	3 512 583 359 2	3 192 522 440 0	clients	for HIV	positive
Headcount 5 years and older  Headcount under 5 years  Total clients accepted HCT (incl antenatal)  Total clients tested HIV pos (incl antenatal)  Diabetes patients put on treatment 18 years and older - new  Diabetes patients put on treatment under 18 years - new  Hypertension case put on treatment under	3 060 516 178 2 5	3 512 583 359 2 14	3 192 522 440 0 2	clients	for HIV	positive
Headcount 5 years and older  Headcount under 5 years  Total clients accepted HCT (incl antenatal)  Total clients tested HIV pos (incl antenatal)  Diabetes patients put on treatment 18 years and older - new  Diabetes patients put on treatment under 18 years - new  Hypertension case put on treatment under 18 years - new	3 060 516 178 2	3 512 583 359 2	3 192 522 440 0	clients	for HIV	positive
Headcount 5 years and older  Headcount under 5 years  Total clients accepted HCT (incl antenatal)  Total clients tested HIV pos (incl antenatal)  Diabetes patients put on treatment 18 years and older - new  Diabetes patients put on treatment under 18 years - new  Hypertension case put on treatment under 18 years - new  Hypertension case put on treatment 18	3 060 516 178 2 5 0	3 512 583 359 2 14 0	3 192 522 440 0 2 0	clients	for HIV	positive
Headcount 5 years and older  Headcount under 5 years  Total clients accepted HCT (incl antenatal)  Total clients tested HIV pos (incl antenatal)  Diabetes patients put on treatment 18 years and older - new  Diabetes patients put on treatment under 18 years - new  Hypertension case put on treatment under 18 years - new	3 060 516 178 2 5	3 512 583 359 2 14	3 192 522 440 0 2	clients 11 385	977 4	positive 4
Headcount 5 years and older  Headcount under 5 years  Total clients accepted HCT (incl antenatal)  Total clients tested HIV pos (incl antenatal)  Diabetes patients put on treatment 18 years and older - new  Diabetes patients put on treatment under 18 years - new  Hypertension case put on treatment under 18 years - new  Hypertension case put on treatment 18	3 060 516 178 2 5 0	3 512 583 359 2 14 0	3 192 522 440 0 2 0	clients	for HIV	positive
Headcount 5 years and older  Headcount under 5 years  Total clients accepted HCT (incl antenatal)  Total clients tested HIV pos (incl antenatal)  Diabetes patients put on treatment 18 years and older - new  Diabetes patients put on treatment under 18 years - new  Hypertension case put on treatment under 18 years - new  Hypertension case put on treatment 18 years and older - new  Wittewater clinic	3 060 516 178 2 5 0 0	3 512 583 359 2 14 0 1 23	3 192 522 440 0 2 0 11	Total clients	977 4 Total tested	positive 4
Headcount 5 years and older  Headcount under 5 years  Total clients accepted HCT (incl antenatal)  Total clients tested HIV pos (incl antenatal)  Diabetes patients put on treatment 18 years and older - new  Diabetes patients put on treatment under 18 years - new  Hypertension case put on treatment under 18 years - new  Hypertension case put on treatment 18 years and older - new  Wittewater clinic  Headcount 5 years and older	3 060 516 178 2 5 0 0 17 2014 2 235	3 512 583 359 2 14 0 1 23 2015 2 676	3 192 522 440 0 2 0 0 11 2016 2 268	clients 11 385	977 4 Total tested	positive 4
Headcount 5 years and older  Headcount under 5 years  Total clients accepted HCT (incl antenatal)  Total clients tested HIV pos (incl antenatal)  Diabetes patients put on treatment 18 years and older - new  Diabetes patients put on treatment under 18 years - new  Hypertension case put on treatment under 18 years - new  Hypertension case put on treatment 18 years and older - new  Wittewater clinic  Headcount 5 years and older  Headcount under 5 years	3 060 516 178 2 5 0 0 17 2014 2 235 380	3 512 583 359 2 14 0 1 23 2015 2 676 464	3 192 522 440 0 2 0 0 11 2016 2 268 502	Total clients	977 4  Total tested for HIV	positive 4
Headcount 5 years and older  Headcount under 5 years  Total clients accepted HCT (incl antenatal)  Total clients tested HIV pos (incl antenatal)  Diabetes patients put on treatment 18 years and older - new  Diabetes patients put on treatment under 18 years - new  Hypertension case put on treatment under 18 years - new  Hypertension case put on treatment 18 years and older - new  Wittewater clinic  Headcount 5 years and older  Headcount under 5 years  Total clients accepted HCT (incl antenatal)	3 060 516 178 2 5 0 0 17 2014 2 235 380 224	3 512 583 359 2 14 0 1 23 2015 2 676 464 287	3 192 522 440 0 2 0 11 2016 2 268 502 291	Total clients	977 4  Total tested for HIV	positive 4
Headcount 5 years and older  Headcount under 5 years  Total clients accepted HCT (incl antenatal)  Total clients tested HIV pos (incl antenatal)  Diabetes patients put on treatment 18 years and older - new  Diabetes patients put on treatment under 18 years - new  Hypertension case put on treatment under 18 years - new  Hypertension case put on treatment 18 years and older - new  Wittewater clinic  Headcount 5 years and older  Headcount under 5 years  Total clients accepted HCT (incl antenatal)  Total clients tested HIV pos (incl antenatal)	3 060 516 178 2 5 0 0 17 2014 2 235 380	3 512 583 359 2 14 0 1 23 2015 2 676 464	3 192 522 440 0 2 0 0 11 2016 2 268 502	Total clients	977 4  Total tested for HIV	positive  4  Ttested positive
Headcount 5 years and older  Headcount under 5 years  Total clients accepted HCT (incl antenatal)  Total clients tested HIV pos (incl antenatal)  Diabetes patients put on treatment 18 years and older - new  Diabetes patients put on treatment under 18 years - new  Hypertension case put on treatment under 18 years - new  Hypertension case put on treatment 18 years and older - new  Wittewater clinic  Headcount 5 years and older  Headcount under 5 years  Total clients accepted HCT (incl antenatal)  Total clients tested HIV pos (incl antenatal)  Diabetes patients put on treatment 18	3 060 516 178 2 5 0 0 17 2014 2 235 380 224	3 512 583 359 2 14 0 1 23 2015 2 676 464 287	3 192 522 440 0 2 0 11 2016 2 268 502 291	Total clients	977 4  Total tested for HIV	positive  4  Ttested positive
Headcount 5 years and older  Headcount under 5 years  Total clients accepted HCT (incl antenatal)  Total clients tested HIV pos (incl antenatal)  Diabetes patients put on treatment 18 years and older - new  Diabetes patients put on treatment under 18 years - new  Hypertension case put on treatment under 18 years - new  Hypertension case put on treatment 18 years and older - new  Wittewater clinic  Headcount 5 years and older  Headcount under 5 years  Total clients accepted HCT (incl antenatal)  Total clients tested HIV pos (incl antenatal)	3 060 516 178 2 5 0 0 17 2014 2 235 380 224 1	3 512 583 359 2 14 0 1 23 2015 2 676 464 287 1	3 192 522 440 0 2 0 0 11 2016 2 268 502 291 4	Total clients	977 4  Total tested for HIV	positive  4  Ttested positive
Headcount 5 years and older  Headcount under 5 years  Total clients accepted HCT (incl antenatal)  Total clients tested HIV pos (incl antenatal)  Diabetes patients put on treatment 18 years and older - new  Diabetes patients put on treatment under 18 years - new  Hypertension case put on treatment under 18 years - new  Hypertension case put on treatment 18 years and older - new  Wittewater clinic  Headcount 5 years and older  Headcount under 5 years  Total clients accepted HCT (incl antenatal)  Total clients tested HIV pos (incl antenatal)  Diabetes patients put on treatment 18 years and older - new	3 060 516 178 2 5 0 0 17 2014 2 235 380 224 1	3 512 583 359 2 14 0 1 23 2015 2 676 464 287 1	3 192 522 440 0 2 0 0 11 2016 2 268 502 291 4	Total clients	977 4  Total tested for HIV	positive  4  Ttested positive
Headcount 5 years and older  Headcount under 5 years  Total clients accepted HCT (incl antenatal)  Total clients tested HIV pos (incl antenatal)  Diabetes patients put on treatment 18 years and older - new  Diabetes patients put on treatment under 18 years - new  Hypertension case put on treatment under 18 years - new  Hypertension case put on treatment 18 years and older - new  Wittewater clinic  Headcount 5 years and older  Headcount under 5 years  Total clients accepted HCT (incl antenatal)  Total clients tested HIV pos (incl antenatal)  Diabetes patients put on treatment 18 years and older - new  Diabetes patients put on treatment under 18 years - new  Hypertension case put on treatment under	3 060 516 178 2 5 0 0 17 2014 2 235 380 224 1	3 512 583 359 2 14 0 1 23 2015 2 676 464 287 1 3	3 192 522 440 0 2 0 0 11 2016 2 268 502 291 4 1	Total clients	977 4  Total tested for HIV	positive  4  Ttested positive
Headcount 5 years and older  Headcount under 5 years  Total clients accepted HCT (incl antenatal)  Total clients tested HIV pos (incl antenatal)  Diabetes patients put on treatment 18 years and older - new  Diabetes patients put on treatment under 18 years - new  Hypertension case put on treatment under 18 years - new  Hypertension case put on treatment 18 years and older - new  Wittewater clinic  Headcount 5 years and older  Headcount under 5 years  Total clients accepted HCT (incl antenatal)  Total clients tested HIV pos (incl antenatal)  Diabetes patients put on treatment 18 years and older - new  Diabetes patients put on treatment under 18 years - new  Hypertension case put on treatment under 18 years - new	3 060 516 178 2 5 0 0 17 2014 2 235 380 224 1	3 512 583 359 2 14 0 1 23 2015 2 676 464 287 1	3 192 522 440 0 2 0 0 11 2016 2 268 502 291 4	Total clients	977 4  Total tested for HIV	positive  4  Ttested positive
Headcount 5 years and older  Headcount under 5 years  Total clients accepted HCT (incl antenatal)  Total clients tested HIV pos (incl antenatal)  Diabetes patients put on treatment 18 years and older - new  Diabetes patients put on treatment under 18 years - new  Hypertension case put on treatment under 18 years - new  Hypertension case put on treatment 18 years and older - new  Wittewater clinic  Headcount 5 years and older  Headcount under 5 years  Total clients accepted HCT (incl antenatal)  Total clients tested HIV pos (incl antenatal)  Diabetes patients put on treatment 18 years and older - new  Diabetes patients put on treatment under 18 years - new  Hypertension case put on treatment under	3 060 516 178 2 5 0 0 17 2014 2 235 380 224 1 2	3 512 583 359 2 14 0 1 23 2015 2 676 464 287 1 3	3 192 522 440 0 2 0 0 11 2016 2 268 502 291 4 1	Total clients	977 4  Total tested for HIV	positive  4  Ttested positive

## 7.3.3.4 Access to Municipal Services

It is important to acknowledge the distinction between bulk and reticulation infrastructure as to understand the priorities engineers at the municipality place on development. The needs of the community reflect predominantly on infrastructure such as streets, pavements, street lighting, water and sanitation on a household and street level. Whereas it is the priority of the municipality to deliver and maintain these services, the focus is also to ensure sustainable bulk infrastructure. This requires specialist knowledge and a study was done in 2016/17 by the municipality on the status of infrastructure. The following is a snapshot of the status of infrastructure in Bergrivier municipal area and Piketberg's status can clearly be seen:

The legend of the snapshot is as follows:

- Red Upgrading needed before 2020
- Yellow Upgrading needed between 2020 and 2025
- Green Upgrading needed between 2025 and 2035

Town	Water Source	WTW	wwrw	Electricity	Storage
Piketberg	00				00
Porterville			0		
Velddrif				00	00
Eendekuil					
Redelinghuys			Septic Tanks		
Aurora			Septic Tanks		
Dwarskersbos					

The following is a brief discussion on the status of various infrastructure being delivered and service levels in Piketberg, Goedverwacht, De Hoek and Wittewater collectively: (Note: the figure for the rural areas will be incorporated once the information has been obtained and verified)

# Access to Piped Water

Piped (tap) water inside dwelling /institution	Piped (tap) water inside yard	Piped (tap) water on community stand: distance less than 200m from dwelling/ institution	Piped (tap) water on community stand: distance between 200m and 500m from dwelling/ institution	Piped (tap) water on community stand: distance between 500m and 1000m (1km) from dwelling /institution	Piped (tap) water on community stand: distance greater than 1000m (1km) from dwelling /institution	No access to piped (tap) water
3111	552	48	2	14	25	7

Source: StatsSA2011

# • Energy or fuel for cooking

Electricity	Gas	Paraffin	Wood	Coal	Animal dung	Solar	Other	None	Unspecified	Not applicable
3382	201	68	70	11	1	3	2	21	-	-

Source: StatsSA2011

# Energy or fuel for lighting

Electricity	Gas	Paraffin	Candles (not a valid option)	Solar	None	Unspecified
3475	13	93	156	8	16	-

Source: StatsSA2011

#### Refuse removal

Removed by local authority/private company at least once a week	Removed by local authority/private company less often	Communal refuse dump	Own refuse dump	No rubbish disposal	Other
3554	22	16	152	9	1

Source: StatsSA2011

#### Source of Water

Regional/local water scheme (operated by municipality or water services provider)	Borehole	Spring	Rain water tank	Dam/pool/ stagnant water	River /stream	Water vendor	Water tanker	Other
3567	52	6	7	59	15	1	26	25

Source: StatsSA2011

## Toilet facilities

None	Flush toilet (connected to sewerage system)	Flush toilet (with septic tank)	Chemical toilet	Pit toilet with ventilation (VIP)	Pit toilet without ventilation	Bucket toilet	Other
56	3061	421	14	55	7	92	22

Source: StatsSA2011

# 7.3.4 INFRASTRUCTURE DEVELOPED and/or MUNICIPAL SERVICES DELIVERED IN WARD 3

## 7.3.4.1 Access to Basic Services

The following services are being delivered to indigent households on a sustainable level in Ward 3:

	Water		Sanita	ation			
Urban	RDP	Informal	Septic tanks	Flush toilets			
1 E	Basic + 6kl Water		1 1 Rate				
	Electricity		Refuse Removal				
Limited	to 20 Amp=50 L >20 Amp=0	Inits	1	x /week			

# 7.3.4.2 Capital spend on bulk infrastructure

Bulk infrastructure	Project	2013/14	2014/15	2015/16
Water	Upgrade water infrastructure		6 500 000	
	Water infrastructure			1 100 000
	Upgrade water infrastructure			200 000
Electricity	Replace conventional electricity meters with prepaid		1 000 000	
	Electricity Network Renewals		350 000	
Sanitation			20 850 000	
Housing		1 637	1 919	
Roads	Reseal		1 750 000	
	Construction of roads			2 000 000
	Pave sidewalks			200 000
Cemeteries		6 000	4 000	200 000
Number of burials			115	128

# 7.3.4.3 Housing applicants

Although the municipality is only an implementation agent for housing, it is important to highlight the backlog in housing in Ward 3 and Ward 4 combined:

Town	Applicants 2011/12	Applicants 2012/13	Applicants 2013/14	Applicants 2014/15	Applicants 2015/16
Piketberg	1672	1786	1616	1898	1900
Wittewater	11	12	10	10	7

Goedverwacht	30	15	11	11	11

#### 7.3.4.4 Libraries

The municipality delivers library services to the community on an agency basis and has a library in the town of Piketberg. The following information outlines these services:

#### Library books issued per annum

LIBRARY	2011/12	2012/13	2013/14	2014/15	2015/16
Piketberg	67 181	60 078	56 224	41 770	47 674
Goedverwacht	29 987	30 624	29 606	28 322	27 144
Wittewater	5 079	8 800	6 400	13 242	19 353

#### **Upgrades**

The following upgrades have been made over the last 3 years: Computers, photocopier, air conditioners and a colourful Bergrivier library brochures.

**Activities in the Library include** - The library services in Bergrivier have a range of activities to offer to the community and mainly focuses on the children, youth and elderly groups in the community. The following activities are being offered by Piketberg libraries:

- Regular story time for pre-school children.
- The libraries support and organize different reading circle.

HOLIDAY PROGRAMMES include needlework, making Christmas cards and gift bags, listen to stories, decorating and eating cake, coloring in, playing games, be creative with recycled material, treasure hunt, Christmas tree decorations and gifts from scrap material, face painting and more.

LIBRARY WEEK: - Visit schools to invite children to libraries, promote libraries to community at local Spar and OK, tea served to library users, invite local school to visit library.

EXHIBITIONS depends on the theme of the month. All libraries in Bergrivier are exposed to these exhibitions except for smaller libraries. These exhibitions includes the following: Cancer, Book week, Heritage Day, Aids, Battered woman and children, Valentine's day, Easter, Christmas, Authors, Books and Movies, Drugs, Africa Day, Marriage, Children's books such as Dr. Seuss, Asterix, Art, Music, Mandela day.

#### 7.3.4.5 Museums

The Piketberg Museum has a unique atmosphere of both history and charm and was established two years after the passing of Piketberg resident, Mr AJ Liebenberg, who bequeathed his home and some of its content to the Piketberg Municipality. The Piketberg Cultural Historical Museum opened in 1983 at the former home of Mr Liebenberg and remained at this address for 15 years before moving adjacent to the 319 | Page

old Synagogue in Church Street. The building that currently houses the Museum was influenced by Edwardian architecture and the house replicates a homestead from the early 1900's. Most of the furniture dates from the 1920's. The Museum archives contain the fascinating story of the Piketberg Jewish community as well as a priceless collection of original old school yearbooks and photographs of past Piketberg residents. The Piketberg Museum had the following number of visitors since 2012:

Number of visits	2012/13	2013/14	2014/15	2015/16
	814	859	1038	972

## 7.3.4.6 Sport Development

The following sport facilities exist in Ward 3:

Tennis, Rugby, Athletics, Soccer, Netball, Bowls, Golf, Pistol Shooting, Swimming and Cricket.

#### 7.3.4.7 Law enforcement

The municipality is responsible for law enforcement and the following is a summary of law enforcement in Ward 3:

- \* Patrols in all towns have been increased and regular road blocks and joint operations are being held with the SAPS;
- \* The enforcement of speed in all the areas;
- \* The education and mentoring of Pre School children to prepare themselves to be responsible road users in the future;
- The successful addressing and illumination of illegal squatters on Municipal open spaces;
- The signing of a contract between the SPCA and the Municipality to enhance better service delivery to address the animal needs and welfare. Regular Animal clinics are being held;
- The renewing of a contract between the SPCA and the Municipality to enhance better service delivery to address the animal needs and welfare:
- The education and mentoring of Primary and Pre-school kids to prepare themselves to be responsible road users in the future. The "Daantjie Kat" training program was presented at various schools; and
- The sustained upgrading and refreshing of the road signage and markings in all the different areas of Bergrivier Municipality.

# 7.3.5 Town Planning

The management of planning and development within the Municipality takes place in accordance with National and Provincial legislation, combined with the Municipality's applicable by-laws and policies. The Municipality's

by-laws and policies are aligned with National and Provincial directives and aim to facilitate sustainable urban and rural development within the jurisdiction area of the Municipality. Planning also includes all aspects pertaining to the management of municipal immovable property (land).

## 7.3.5.1 Spatial Planning

The Spatial Development Framework (SDF) indicates which type of development should be allowed in the Municipality, where it should take place, and how such development should be undertaken to ensure the best possible outcomes for the Community. It is a spatial manifestation of the IDP and in terms of the legislative requirements the SDF must form an integral part of the IDP (MSA, 2000). There must therefore be alignment between the IDP and the SDF. The Municipal Council approved a new SDF on 26 February 2013 and the underlying principles throughout the SDF include the principles of spatial justice, spatial sustainability and efficiency and spatial resilience. The Bergrivier SDF strives to contribute to meet the following municipal objectives in all the Wards:

- Elimination of service and housing backlogs;
- Decrease in poverty;
- Elimination of social exclusion;
- Integration of human settlements;
- Stimulation of economic growth; and
- Development of skills levels.

The SDF is to be reviewed in 2018/2019.

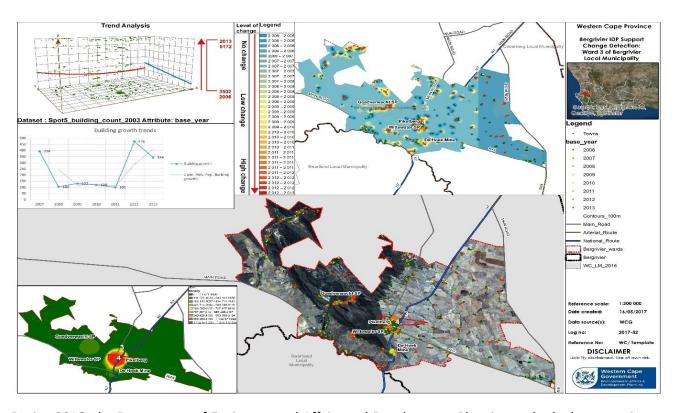
## 7.3.5.2 Land Use Management

The following indicates the various planning applications which were finalised since 2012/13 - 2015/16 for ward 3 and 4 collectively:

TYPE OF APPLICATION	TOWN	SUBDIVISIONS	REZONINGS	CONSENT USES	DEPARTURES	REMOVAL OF RESTRICTIONS
Planning applications received	Piketberg	13	24	7	47	15
Applications finalised/resolved	Piketberg	12	15	9	36	5
Applications outstanding	Piketberg	7	4	0	13	2

It is important (and legislatively required) to keep record of the various planning decisions made by the competent authority. By spatially depicting these decisions, a visual representation can over time be constructed, which could assist to identify trends, needs and gaps and to direct future decisions on development planning issues.

# 7.3.5.3 Change Detection



During 2016, the Department of Environmental Affairs and Development Planning embarked on a project to investigate change detection for building growth trends and hot spot analysis for Western Cape municipalities: "Detecting Building Hotspots". With rapid changes in developments occurring over huge areas within the Western Cape Province, whereby many developments taking place unnoticed and unplanned shows an alarming signal that government planned infrastructure will soon be outrun, and this threatens government service delivery. Change detection is the assessment of the same area or object over specific different periods of time by means of quantitative analysis based on geo-metric registrations, radiometric normalisation, calibration, classification of change detection schemes, change detection methods and ground truth data (Mas, 1999).

Change detection was conducted through the use of the following methodologies: Data applied in these methodologies was the Eskom Spot 5 satellite building count data, and various geo-statistical analysis techniques were used as a spatial modelling tool to interpolate surface areas using SBC, and in terms of modelling building density point pattern spatial analysis was also carried out using the same data. Trend analysis was included in this project, because it's also a very important technique to show the rate at which building growth patterns are increasing or diminishing, and in which area this is happening. The technical report for the project, dated March 2016, is available for more detailed investigation.

In Ward 3, the above map and illustrative graphs show that the denser development in the Ward can be found in Piketberg town (which is partly included into Ward 3). There is also a slight indication of denser development in the Goedverwacht and De Hoek areas, as well as in Kapteinskloof area (most probably agricultural activity),

leading into the Banghoek Nature Reserve. This trend ito density is to be expected, as it can be assumed by observation. A closer investigation of for instance Piketberg town itself, will reveal that building activity over the more recent years (yellow to red areas), followed an outward direction away from the central business area and away from the older built-up areas. The study cannot predict the reason for these hot spots, but merely shows trends that decision makers should be aware of, ito significance for service delivery. The significance of this outward development trend in terms of decision making, where spatial justice and sustainable development are but two of the principles to be taken into account, can be more closely investigated during the review of the SDF.

### 7.3.5.4 Development Priorities

Development priorities include:

The development of the RSEP programme for Piketberg

# 7.3.6 LOCAL ECONOMIC DEVELOPMENT

Although the Local Economic Development Strategy is for Bergrivier as a whole, some projects will impact on Ward 3. Some of these projects include:

- Enhancing local mobility
- \* Informal trading The municipality provides retail trading spaces at R 100 per month amount. Lease agreements run for a period of 12 months. The purpose of these facilities is to provide traders in the informal economic sector with the opportunity to trade in the central business zones.
- \* LED Training Through the West Coast Business Development Centre, a SMME Forum was established in Piketberg and the WCBDC is also responsible for a continuous programme of small business training.

According to a Business Climate Survey (2014) of the West Coast District, more than 60% of businesses were within the retail, wholesale trade, catering and accommodation sectors (MERO 2016 p38). The Small Enterprise Development Agency (SEDA) has also been offering assistance within the West Coast through providing business development support for SMMEs. (MERO 2016, p38). Agri-parks are currently being developed within the West Coast District which will result in opportunities for vegetable and crayfish farmers (MERO 2016, p38).

There are also tourism opportunities within the West Coast in terms of small business offering cycling tours, opening up backpackers as well as transporting tourists to local communities to experience local life. (MERO 2016, p38). Government can assist in the development of SMMEs in the District through creating incentives for foreign store owners to form partnerships with local store owners. This will assist in decreasing the tension between locals and foreigners as well as prevent local store owners from having to shut down their businesses. (MERO 2016, p38).

Improved transportation connectivity between West Coast areas and the Saldanha Bay IDZ would provide opportunity for SMME growth in the District. The SMMEs, which are predominantly locally owned, fall into the following business types, namely engineering, construction, earth moving plant and tippers, transport and logistics, accommodation, catering, security, manufacturing and information technology. Challenges identified for the West Coast District were the lack of funding, lack of capacity, as well as the lack of training. Despite these challenges, the West Coast Development Business Centre (WCBDC) identified that the number of developments in the West Coast District can bring about numerous opportunities for the SMMEs. Bergrivier Municipality has an agreement with the WCBD to assist in the development of SMMEs as they are there to develop and enhance SMMEs through the delivery of quality and cost competitive service (West Coast Development Business Centre, 2016).

#### 7.3.7 BERGRIVIER TOURISM

Bergrivier Tourism Organisation (BTO) - The Bergrivier Tourism Organisation (BTO) manages the tourism function on behalf of the municipality. BTO has offices in Piketberg, Velddrif, Porterville and Goedverwacht. The Municipality provides the BTO with a grant to cover for some of their operational costs during the financial years. The following activities and projects take place in ward 1 and still do on a yearly base:

- Tourism Blue Print was contracted to design a website for Bergrivier Tourism and the URL www.travelbergrivier.co.za was registered as the official website address of the new site;
- BTO attend consumer shows such as the Outdoor Show, CTT Joint Marketing, Cape Town Getaway and
  the Namibian Tourism Expo. Most of these shows involve direct engagement with the public. With the
  exception of the Namibian Tourism Expo, BTO can attend these consumer shows at very low costs as
  most of the expenses are carried by the RTO.

#### 7.3.8 CLIMATE CHANGE AND BIODIVERSITY

The Municipality has a **Climate Change Adaption Plan** which is based on each ward in the Bergrivier area. The Municipality also highlights issues such as continued conservation of coastal, estuary and biodiversity, sustainable water management, developing the alternative energy plan, establish a PPC biomass-to-energy initiative in Piketberg and provide resilient and low carbon low income housing. The Municipality considers the management and promotion of protected areas and critical biodiversity as a socio-economic development priority. Plans and actions which has been taken includes:

- a) Participation in the Local Action for Biodiversity Programme
- b) Use of CBAs in spatial development planning
- c) Conservation of the Berg River Estuary
- d) Adopt a street tree campaign

- e) Coastal cleaning
- f) Cleaning of the Porterville stream
- g) Clearing of alien vegetation
- h) The development and implementation of an Estuary and Integrated Coastal Management Plan
- i) Biodiversity and training for Councillors, official and ward committee members and the municipal residents
- j) Plans of incorporating green energy, solar geysers and energy efficiency measures in low cost housing.
  Other biodiversity programmes include:
  - Recycling in all towns and introduction composting
  - Ongoing efforts of addressing the rehabilitation of waste disposal sites
  - Plans of awareness campaigns among farmers and in public schools to increase awareness of the importance of waste minimization and recycling

## 7.3.9 NEEDS IDENTIFIED BY WARD 3 FOR THE FOURTH GENERATION IDP

COM	IMUNITY DEVELOPMENTAL NEI	EDS IDENTIFIED AND ADDRESSE	D
FINANCIAL SERVICES	CORPORATE SERVICES	TECHNICAL SERVICES	OFFICE OF MUNICIPAL MANAGER
Households receive indigent grants (Can't be quantified per ward)	Burglar bars & Safety- gates in libraries	Composting	Climate change plan
Payment rate for services 100.4 % & 97.84 %	BTO programmes	Curbs in Sarel Cilliers Street	Golden games
	Driver's license test site R 1 000 000	Speed calming	FLOW program
	Planning of show grounds	Water project in Wittewater	
	Uniform zoning scheme	Recycling of waste	
	Upgrading of road signs and mark of roads	Storm water master- plans	
	Law enforcement - Patrolling, road blocks, preschool education, contract DBV	Replace conventional meters with "pre-paid" R 1.75m	
	3 Animal clinic visits per year	Upgrading storm water R 200 000	
	Sport development and upgrading of cricket fields: R 2.3m	Conversation with PPC about sustainable energy	
	Libraries regular programmes	Graveyard: investigation -R 35 000, Extension-R 300 000, Fencing-R 100 000, Maintenance- R 10m	
		Pavements R 200 000	
		Construction of new roads R2 m	
		Weigh bridge R 500 000	
		Reseal of roads R 7.6m	

		Sewage works	
		Sewage works R 20 850 000	
		Electricity network R 350 000	
COMMUI	NITY DEVELOPMENTAL NEEDS I	DENTIFIED, BUT NOT YET ADDR	ESSED
FINANCIAL SERVICES	CORPORATE SERVICES	TECHNICAL SERVICES	OFFICE OF THE MUNICIPAL MANAGER
Agriculture tax rebate review	Museum R 100 000	Upgrade storm water R 1m	Climate change
	Disaster management plan	Street names	Plan for agriculture
	Increased Law enforcement	Upgrading of secondary roads	Establishment of Chamber of commerce
	Animal pound	Maintenance of parks	Centre for Arts & Culture theatre
	Upgrading of tourism facilities	Playground for children	Technical school
	Community centre POP/Thusong	Irrigation of parks	MOU -WCBDC
	Control of sports field in Wittewater	Construction of storm water channels	Local Drug Action Committee
	Traffic calming measurements	Quality of drinking water	Youth survey
		Improve appearance of towns	Tuk-Tuks
		" Section 9" towns need funding	
	NEW COMMUNITY DEVELOP	MENTAL NEEDS IDENTIFIED	
FINANCIAL SERVICES	CORPORATE SERVICES	TECHNICAL SERVICES	OFFICE OF THE MUNICIPAL MANAGER
	Free Wi-Fi	Information boards – entrance of town	Financial assistance for transportation esp. Wittewater & Goedverwacht
	Establishment of a Chamber of Commerce	Community Hall: Wittewater & Goedverwacht	Free Wi-Fi
	Advertisements Piketberger	Water: Goedverwacht	Chamber of commerce
	Weekend care facilities for parents with young children	Entrance of town	Advertisement Piketberger
	Local office for Home Affairs	Gap Housing N7	Weekend facilities for parents with young children to play and care (weekend crèche)
	Skills for households to budget	Confirm knowledge of roads when fixing pot holes	Local office for Home Affairs
		Thoroughfare of grave yard	Skills in savings by households
		Upgrading of both municipal swimming pools	
		Ablution facilities around town	
		Overnight facilities for heavy vehicles with ablution facilities and security	
		and security	

		Agriculture housing	
		Secondary roads	
		Advice services for utilisation of drinking water and rain water	
	OTHER GOVERNMEN	NT DEPARTMENTS	
DEPARTMENT OF EDUCATION	DEPARTMENT OF HEALTH	DEPARTMENT SOCIAL SERVICES	NEEDS IDENTIFIED ON PRIVATE PROPERTY
ECD crèche premises	Extension of clinic: Witte-water & Goedverwacht	Day clinic for substance abuse rehabilitation – trans-port from Wittewater & Goedverwacht	Service delivery in: Wittewater & Goedverwacht
Technical school & aftercare centres	Employment training in hospital for nursing and aftercare for the elderly and help needy	Night shelter	Construction of roads: Wittewater & Goedverwacht
School for skills	Upgrading of hospital & clinic		Street lights: Wittewater & Goedverwacht
Sub-economic Gr.R-Class			
Use of current structures for after-school education			
Technical schools transferring to tertiary level			
Technical training for building industry			
New school: foundation phase			
Grade R development: Tuinstr. home			

# 7.3.10 BUDGET & CAPITAL PROGRAMME: 2017/18 – 2019/2020

This section outlines the budgetary provision for Ward 3. It should be noted that a single amount is being budgeted for the development of streets, pavements and street lights. Once the budget has been approved in May 2017, the Directorate Technical Services will develop an annual programme for pavements, streets and street lights in each ward. This draft programme will be communicated with the ward committees as to ensure that the needs as expressed by the community on where these infrastructure needs to be developed, are aligned. This programme will then be worked into the ward plan.

The following is the capital programme for Ward 3:

Capital Items	Description	2017/18	2018/19	2019/20
Bulk infrastructure				
Water	Replace redundant meters (Ward 3+4 collectively)	120 000	150 000	200 000

Roads	Programme to be finalised after approval of budget				
Pavements	Programme to be finalised after approval of budget				
Buildings	Municipal buildings	750 000			
Buildings	Toilets and store	120 000			
Street Lights	Programme to be finalised after approval of budget				
Refuse removal					
Cemeteries	Expansion of cemetery	200 000			
Community facilities	Programme to be finalised after approval of budget				
Job creation: EPWP ar	nd CWP				
EPWP: Electrical works	Replace overhead lines with cables (Hoop Street)	36 000			
EPWP: Electrical works	Replace overhead lines with cables (Dr Malan Street)	36 000			
EPWP: Waste Management	Cleaning of streets	85 000			
EPWP: Road and Storm water system develop-ment & mainte-nance	Clean storm water system	60 500			
EPWP: Infrastructure	Repair water leaks	40 000			
EPWP: Community Safety	Traffic and Law Enforcement (Budget for BRM)	180 000			
EPWP: Community Safety	Fire Services and Disaster Mana-gement (Full amount for BRM)	159 000			
Libraries and Museums					
Libraries	Normal operating cost				

Museums	Grant	228 540		
Sport facilities				
Swimming pool	Swimming pool repairs (Acacia)		35 000	40 000
Sport equipment		37 000	30 000	50 000
Traffic				
Traffic	Driver's licence test yard for Piketberg (Ward 3+4 collectively)	1 500 000	350 000	
Law Enforcement			1	
Town Planning/Spatia	al Development		,	
RSEP Development	Precinct Plan for Piketberg (Ward 3 + 4 collectively)	1 000 000	3 000 000	
Social and Youth Dev	elopment	1		
FLOW	Waste Management programme (Ward 3 + 4 collectively)	230 000		
Ward projects				
Recycling project	Recycling project			
Night shelter	Night shelter	43 000		
Greening of ward	Greening of ward & town entran-ces, (signage/town map project)			
Department of Trans	port	1		
Piketberg/Porter-ville Road	Road to be completed in 2018			
Piketberg/Velddrif Road	Road to be completed in 2017			

De Hoek/Aurora/ Versveld Road	Road to be completed in 2017		
Department of Educa	tion		
None			
Department of Health	ı		
Piketberg-Radie Kotze Hospital	Hospital layout Improvement		
Piketberg-Radie Kotze hospital	Psychiatric examining room		
Piketberg clinic	Upgrade and additions		

# 7.3.11 EMERGENCY NUMBERS AND OTHER CONTACT DETAILS

WARD 3 Speaker Riaan de Vries

Cell 082 615 6515/ Email devriesr@bergmun.org.za

Office 913 6053

SAPS Piketberg 022 913 8800

 Ambulance Piketberg
 022 913 1865/10177

 Fire department
 083 272 3714/10177

Piketberg Hospital 022 913 1175 Municipality Piketberg office 022 913 6000

Counselling office (Badisa) 022 913 2545 or SAPS


Clinic 022 913 1660

Schools

Piketberg High school 022 913 1134
Goedverwacht 022 912 4213
Carl Schreve 022 912 2411

EMERGENCY 10177

# PART III: CHAPTER 7 - WARD PLANS - WARD 4





### 7.4.1 PURPOSE OF WARD PLANS

The Fourth Generation IDP (Chapter 4) has significant updated information on the demographic profile of the Bergrivier municipal area. This information forms the baseline to make informed decisions on the future of Bergrivier and therefore defining the vision. One of the most serious constraints currently in the drafting of an IDP is the lack of detailed information on a ward level. Most of the new information obtained, is only available on a municipal level. The problem is further exacerbated by the fact that ward boundaries are political boundaries and could potentially (and did, in preparation for the 2016 elections) change every 5 years.

For these reasons, the baseline information of ward plans will be the baseline information of the relevant local communities and rural areas. This information may at the time of approving the Fourth Generation IDP not be complete and will be updated continuously during the term of the IDP. A survey is currently in the final phase of completion and will enable the municipality to determine the estimated number of people and households in each ward. This will contribute to the development of a more reliable demographic profile for each ward.

However, to ensure a comparative analysis, the 2011-statistics (StatsSA) will form the base of an exercise to determine an estimated, projected demographic profile. The study undertaken by the Department of Agriculture in 2016 on households in the rural areas, will also be incorporated into a complete profile. It is therefore important to note that the ward plan is a collective of information of settlements/towns in the ward and the rural areas. The purpose of the ward plan is not to provide additional information to the situational analysis as contained in Chapter 4 of the IDP, but rather to:

- empower ward councillors and their ward committees with a tool to understand the ward;
- strategically plan the future of the wards, and
- monitor progress being made.

For the aforementioned purposes, the ward plans contain:

- A profile of the ward committee members with contact details;
- A brief demographic profile of the ward;
- A brief profile on the status quo of infrastructure of the ward;
- The needs identified by the community during the Third Generation IDP (that has not been completed due to budgetary constraints) and the needs identified in preparation of the Fourth Generation IDP;
- The provision in the capital budget for the ward for the 2017/18, 2018/19 and 2019/20 medium term budgetary framework; and
- Emergency and other important information for the residents in the ward.

Any changes to the ward plans during the year will therefore only affect the refinement of the demographic profile of towns/settlements and not any of the core elements of the IDP, including the vision, strategic goals and objectives, needs identified by the community and the budget provision for the ward.

# 7.4.2 WARD COMMITTEE MEMBERS



vanrooyr@bergmun. org.za



**Moswin Moore** 

development **Contact details:** 061 340 4384

**Thomas Booys** 



**Amalia Fortuin** 

Women **Contact details:** 084 722 2164

**Louis Nthane** 



**Michael Erasmus** 

Safety **Contact details:** 079 859 6265



**Clive Farao** 

**Sport & Culture Contact details:** 061 340 4384 E-mail

clive.farao@gmail.com

Vacant

**Business** 



**Education and Training Contact Details:** 072 515 4222



Aged and Charity **Contact Details:** 083 680 7119

Vacant

**Health and Disables** 

**Hans Abrahams** 



**Agriculture Contact Details:** 083 779 9699

**Arend Marcus** 



Religion **Contact Details:** 

083 634 8958



### 7.4.3 PROFILE OF WARD 4

# 7.4.3.1 Geographical Description of Ward 4

Ward 4 is predominantly urban and comprises the North Eastern portion of Piketberg Town.

Snuggled against the Piket Mountain lies Piketberg, an unexpected surprise to the adventurous tourist. An area of vast contrast and unexpected beauty, it traverses rugged mountains and shelters bountiful valleys. The beauty is magnified by the unexpectedness of it all. Piketberg is nestled between rolling wheat fields, vineyards, fruit growing farms and rich fynbos and in the centre of it all - the striking stone

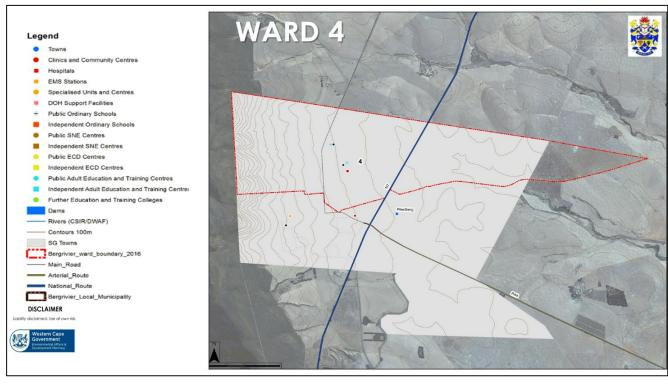
#### Area of Ward 4:

### **North Eastern portion of Piketberg Town**

"The small, farming town of Piketberg lies at the foot of the Piketberg Mountain range, surrounded by fields of wheat that change colour with the seasons - from reddish brown to golden yellow in summer, and green in winter; vineyards, fruit farms and beautiful examples of indigenous fynbos."

http://www.sa-venues.com/attractionswc/piketberg.php

Dutch Reformed Church where it all started in 1880. Piketberg is less than two hour's drive from Cape Town. This town offers its visitors many possibilities – spaces to release one's energy or try your skills at fishing, hiking, and mountain biking, or simply relaxing and freeing ones spirit in the breath-taking scenery of the country-side as your connectedness with the earth can be sensed in every contact. The majestic beauty of nature comes as a surprise to many visitors-from wide open spaces in tapestry of colours, depending on the season, to high rising peaks of Table Mountain sandstone. The abundance of pristine fynbos and bird life give nature lovers all the entertainment they can ask for. Birding opportunities abound for the ornithologist or for someone who is just out to enjoy the cheerful twitter. The north-eastern portion of Piketberg is the historical Coloured during the apartheid dispensation and is characterised by an array of low cost to medium cost housing, home shops and areas where limited infrastructure development took place. The following is a demarcation map of Ward 4:



The following map is an aerial maps of Piketberg with Ward 4 in the Northern part of the town:



# 7.4.3.2 Demographic Profile

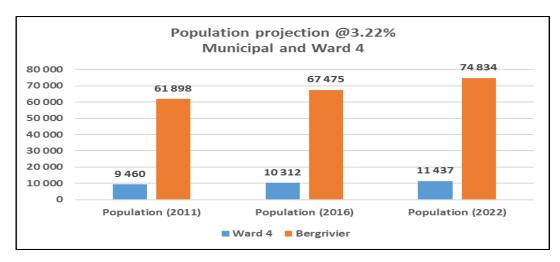
The following is the demographic profile of Ward 4 based on a variety of sources, including the Community Survey of 2016, MERO 2015 and the survey conducted by the municipality in collaboration with the West Coast District Municipality, StatsSA and Provincial Treasury as at March 2017. Note that not all information is available per ward, and in the case of population statistics, it should be noted that the 2011 StatsSA statistics are based on the previous ward boundaries.

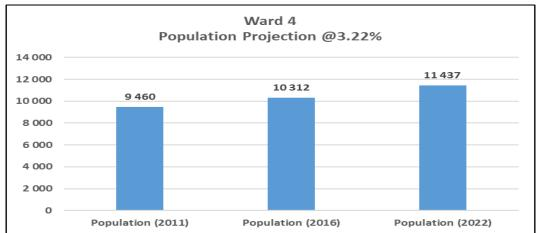
Population & Household

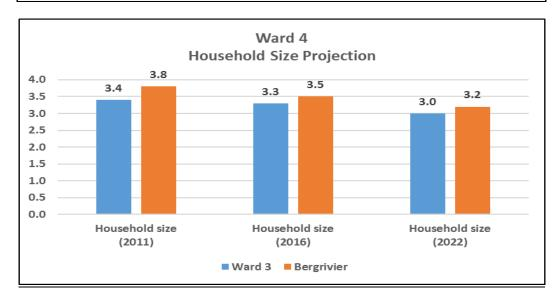
		20	11 Actual			JL	201	6 A	ctual / Esti	ima	te	IJ		20	22 Estima	te		JL	Actual	/ Es	timate	╛
	Population (2011)		Households (2011)		Household size (2011)		Population (2016)		Households (2016)		Household size (2016)		Population (2022)		Households (2022)		Household size (2022)		pop. growth 2011-2016 per year	•	hh. growth 2011-2016 per year	
Western Cape (WC)	5 822 734		1 634 000		3.6		6 279 730		1 933 876		3.2		6 875 714		2 367 230		2.9		1.52%		3.43%	
West Coast DM	391 766		106 780		3.7		436 403		129 862		3.4		496 731		164 238		3.0		2.18%		3.99%	
Bergrivier	61 897	a.	16 275	a.	3.8	a.	67 474	a.	19 072	a.	3.5	a.	74 834	a.	23 070	a.	3.2	a.	1.74%	a.	3.22%	
ward 1	10 508	a.	2 676	a.	3.9	a.	11 455	€.	3 136	æ.	3.7	e.	12 704	e.	3 793	e.	3.3	e.	1.74%	e.	3.22%	
ward 2	5 210	a.	1 238	a.	4.2	a.	5 679	€.	1 451	e.	3.9	e.			1755		3.6	€.	1.74%	e.	3.22%	
ward 3	8 727	a.		a.	3.5	σ.	9 513	€.	2 906	e.	3.3	e.	10 551	€.	3 5 1 5	€.	3.0	€.	1.74%	€.	3.22%	
ward 4	9 460	a.	1 975	a.	4.8	a.	10 312	e.	2 314	e.	4.5	e.	11 437	€.	2 800	€.	4.1	€.	1.74%	€.	3.22%	
ward 5	13 015	a.	2 988	σ.	4.4	a.	14 188	€.	3 502	e.	4.1	e.	15 735	€.	4 2 3 6	€.	3.7	e.	1.74%	e.	3.22%	
ward 6	3 646	a.	1 212	a.	3.0	a.	3 975	e.	1 420	e.	2.8	e.	4 408	e.	1718	€.	2.6	e.	1.74%	e.	3.22%	
ward 7	11 332	a.	3 705	a.	3.1	a.	12 353	e.	4 342	e.	2.8	e.	13 700	e.	5 252	€.	2.6	e.	1.74%	e.	3.22%	
Notes:	61 898	a.	16 274	a.	3.8	a.	67 475	a.	19 071	a.	3.5	a.	74 835	a.	23 069	a.	3.2	a.	1.74%	a.	3.22%	_
	nus 2011 os Co	mm	unity Suprey	2016															cource	Stat	- SA (2011	n
						r to a	known minic	inal	total in 2016	+han	n continui		ochaneed Ch	ark.	against GIS o	in			JOG! CC.		3 34 (2023	9
a. Actual data from Ce e. Estimate. Based on						s to a	known minic	inal	total in 2016	the	n continui	ne ui	nchanged. Ch	eck	against GIS o	nics.			source	Stat	s SA (201	1

## Population & Household Projections

(Based on above population table. Source: StatsSA2011)







## Indigent Households

The municipality currently do not have statistics available of indigent households per ward. However, approximately 25% of all households in Bergrivier Municipal Area are indigent.

## **Population Groups**

## **Population Groups**

Statistics South Africa
Descriptive\_Electoral\_Wards
Gender by Geography by Population group
for Person weighted

	Black African	Coloured	Indian or Asian	White	Other	Total
Western Cape	1912547	2840404	60761	915053	93969	5822734
DC1: West Coast	64110	260850	2181	61527	3098	391766
WC011: Matzikama	5705	50185	397	9968	892	67147
WC012: Cederberg	6308	37651	171	5462	175	49768
WC013: Bergrivier	7001	43915	256	10456	269	61897
Ward 1	1385	6712	51	2336	24	10507
Ward 2	67	5097	13	5	28	5209
Ward 3	511	5771	41	2345	59	8726
Ward 4	663	8540	41	175	41	9461
Ward 5	2509	9419	32	1011	44	13015
Ward 6	510	1922	24	1181	9	3646
Ward 7	1357	6455	53	3403	64	11333

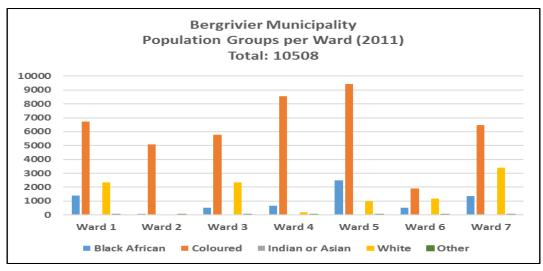
Created on 17 May 2017

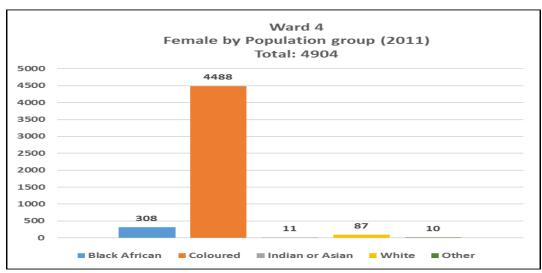
Statistics South Africa: Web page: www.statssa.gov.za

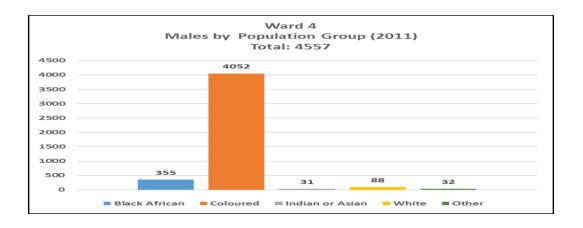
Support: info@statssa.gov.za

Copyright © 2010 Statistics South Africa. All rights reserved.

Source: StatsSA2011






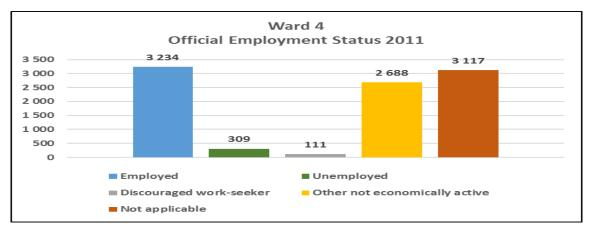


# **Employment**

for Description of the d		itus									
for Person weighted											
	Employed	Unemployed	Discouraged work-seeker	Other not economically active	Not applicable	TOTAL	employed %	unemployed broad %	unemployed narrow %	Other not economically active	Not applicable
Western Cape	2 010 699	552 732	122 754	1 330 518	1 806 033	5 822 736	34.5%	11.6%	9.5%	22.9%	31.0%
DC1: West Coast	141 117	24 204	5 526	97 632	123 288	391 767	36.0%	7.6%	6.2%	24.9%	31.5%
WC011: Matzikama	23 808	3 888	1 302	15 951	22 200	67 149	35.5%	7.7%	5.8%	23.8%	33.1%
WC012: Cederberg	18 540	2 187	657	12 477	15 909	49 770	37.3%	5.7%	4.4%	25.1%	32.0%
WC013: Bergrivier	23 760	1 731	462	16 185	19 758	61 896	38.4%	3.5%	2.8%	26.1%	31.9%
Ward 1	4 659	54	33	2 406	3 351	10 503	44.4%	0.8%	0.5%	22.9%	31.9%
Ward 2	1 863	153	54	1 419	1 719	5 208	35.8%	4.0%	2.9%	27.2%	33.0%
Ward 3	3 747	228	21	1 938	2 796	8 730	42.9%	2.9%	2.6%	22.2%	32.0%
Ward 4	3 234	309	111	2 688	3 117	9 459	34.2%	4.4%	3.3%	28.4%	33.0%
Ward 5	5 265	258	30	3 699	3 762	13 014	40.5%	2.2%	2.0%	28.4%	28.9%
Ward 6	1 326	75	42	1 017	1 182	3 642	36.4%	3.2%	2.1%	27.9%	32.5%
Ward 7	3 666	654	165	3 012	3 834	11 331	32.4%	7.2%	5.8%	26.6%	33.8%
ard 7 I cells in this table				3 012	3 834	11 331	32.4%	7.2%	5.8%	26.6%	33.8%

Source: StatsSA2011
Employment Status (Based on above employment status table. Source: StatsSA2011)





Source: StatsSA2011

## 7.4.3.3 Social Profile

There is currently limited information available on the indicators to determine the social-economic profile of a ward. Chapter 4 contains significant information on the social profile of Bergrivier municipal area. Information that could be obtained, include recent statistics from school and from the clinics:

## **Education and Skills**

## Steynville Primary School

Indicator	2014	2015	2016	2017
Number of learners	1380			
Average learner/teacher ratio	1-40	1-40	1-40	1-40
Average "dropout" rate	0,30%	0,30%	0,30%	0,30%
Drop % in FET fase	0,30%	0,30%	0,30%	0,30%
Number of primary schools	1	1	1	1
Number of secondary schools	2	2	2	2
Number of "no fee" schools	0	0	0	0
Pass rate for Senior Certificate	n/a	n/a	n/a	n/a

# Steynville High School

Indicator	2014	2015	2016	2017
Number of learners				
Average learner/teacher ratio				
Average "dropout" rate				
Drop % in FET fase				
Number of primary schools				
Number of secondary schools				
Number of "no fee" schools				
Pass rate for Senior Certificate				

#### Health

Piketberg clinic	2014	2015	2016	Total clients	Total tested for HIV	Total tested positive
Headcount 5 years and older	38 143	35 280	37 278	133 706		
Headcount under 5 years	8 731	7 376	6 898	133 700		
Total clients accepted HCT (incl antenatal)	2 836	3 612	3 760		10 208	
Total clients tested HIV pos (incl antenatal)	182	224	170			576
Diabetes patients put on treatment 18 years and older - new	15	34	17			
Diabetes patients put on treatment under 18 years - new	0	1	0			
Hypertension case put on treatment under 18 years - new	4	2	3			
Hypertension case put on treatment 18 years and older - new	61	97	58			
Piketberg Mobile Clinic	2014	2015	2016			
Headcount 5 years and older	9 564	9 085	8 607	36 221		
Headcount under 5 years	3 200	2 972	2 793	30 221		
Total clients accepted HCT (incl antenatal)	1 724	1 271	1014		4 009	
Total clients tested HIV pos (incl antenatal)	27	10	14			51
Diabetes patients put on treatment 18 years and older - new	0	0	0			
Diabetes patients put on treatment under 18 years - new	0	0	0			
Hypertension case put on treatment under 18 years - new	0	0	0			
Hypertension case put on treatment 18 years and older - new	0	0	0			

# 7.4.3.4 Access to Municipal Services

It is important to acknowledge the distinction between bulk and reticulation infrastructure as to understand the priorities engineers at the municipality place on development. The needs of the community reflect predominantly on infrastructure such as streets, pavements, street lighting, water and sanitation on a household and street level. Whereas it is the priority of the municipality to deliver and maintain these services, the focus is also to ensure sustainable bulk infrastructure. This requires specialist knowledge and a study was done in 2016/17 by the municipality on the status of infrastructure. The following is a snapshot of the status of infrastructure in Bergrivier municipal area and Piketberg's status can clearly be seen:

The legend of the snapshot is as follows:

- Red Upgrading needed before 2020
- Yellow Upgrading needed between 2020 and 2025
- Green Upgrading needed between 2025 and 2035

Town	Water Source	WTW	wwrw	Electricity	Storage
Piketberg					
Porterville			(0)		
Velddrif			0	00	0
Eendekuil					
Redelinghuys			Septic Tanks		
Aurora			Septic Tanks		
Dwarskersbos					

The following is a brief discussion on the status of various infrastructure being delivered and service levels in Piketberg:

# **Access to Piped Water**

Piped (tap) water inside dwelling /institution	Piped (tap) water inside yard	Piped (tap) water on community stand: distance less than 200m from dwelling/ institution	Piped (tap) water on community stand: distance between 200m and 500m from dwelling/ institution	Piped (tap) water on community stand: distance between 500m and 1000m (1km) from dwelling /institution	Piped (tap) water on community stand: distance greater than 1000m (1km) from dwelling /institution	No access to piped (tap) water
2410	419	43	2	14	25	5

Source: StatsSA2011

# • Energy or fuel for cooking

Electricity	Gas	Paraffin	Wood	Coal	Animal dung	Solar	Other	None	Unspecified	Not applicable
2745	75	66	8	1	1	3	2	17	-	-

Source: StatsSA2011

# • Energy or fuel for lighting

Electricity	Gas	Paraffin	Candles (not a valid option)	Solar	None	Unspecified
2795	12	69	27	5	13	-

Source: StatsSA2011

#### Refuse removal

Removed by local authority/private company at least once a week	Removed by local authority/private company less often	Communal refuse dump	Own refuse dump	No rubbish disposal	Other
2830	8	1	72	5	4

Source: StatsSA2011

#### Source of Water

Regional/local water scheme (operated by municipality or water services provider)	Borehole	Spring	Rain water tank	Dam/pool/ stagnant water	River /stream	Water vendor	Water tanker	Other
2847	13	1	1	19	1	1	14	23

Source: StatsSA2011

#### Toilet facilities

None	Flush toilet (connected to sewerage system)	Flush toilet (with septic tank)	Chemical toilet	Pit toilet with ventilation (VIP)	Pit toilet without ventilation	Bucket toilet	Other
46	2642	156	2	5	1	46	21

Source: StatsSA2011

# 7.4.4 INFRASTRUCTURE DEVELOPED and/or MUNICIPAL SERVICES DELIVERED IN WARD 4

### 7.4.4.1 Access to Basic Services

The following services are being delivered to indigent households on a sustainable level in Ward 4

Water			Sanitation		
Urban	RDP	Informal	Septic tanks	Flush toilets	
1 B	asic + 6kl Water		1 1 Heffing		
	Electricity		Refuse Removal		
Limited to 20 Amp=50 Units >20 Amp=0			1 x/week		

# 7.4.4.2 Capital spend on bulk infrastructure

Bulk infrastructure	Project	2013/14	2014/15	2015/16
Water	Upgrade water infrastructure		6,5 mil	

	Water infrastructure			1,1 mil
	Upgrade water infrastructure			0,2 mil
Electricity	Replace conventional electricity meters with prepaid		1 mil	
	Electricity Network Renewals		0.35 mil	
Sanitation			20 850 000	
Housing		1 616	1 898	
Roads	Reseal		1,75 mil	
	Construction of roads			2 mil
	Pave sidewalks			
Cemeteries	Repairs, Maintenance and Expansion	6 000	4 000	200 000
Number of burials			115	128

# 7.4.4.3 Housing applicants

Although the municipality is only an implementation agent for housing, it is important to highlight the backlog in housing in Ward 4:

Town	Applicants	Applicants	Applicants	Applicants	Applicants
	2011/12	2012/13	2013/14	2014/15	2015/16
Piketberg	1672	1786	1616	1898	1900

# 7.4.4.4 Libraries

The municipality delivers library services to the community on an agency basis and has a library in the town of Piketberg. The following information outlines these services:

#### Library books issued per annum

LIBRARY	2011/12	2012/13	2013/14	2014/15	2015/16
	25 578	26 666	25 004	23 257	22 170

*Upgrades* include computers, photocopier, air conditioners and a colourful Bergrivier library brochures.

**Activities in the Library:** The library services in Bergrivier have a range of activities to offer to the community and mainly focuses on the children, youth and elderly groups in the community. The following activities are being offered by Piketberg libraries:

- Regular story time for pre-school children.
- The libraries support and organize different reading circle.

**HOLIDAY PROGRAMMES** in the library include needlework, making Christmas cards and gift bags, listen to stories, decorating and eating cake, coloring in, playing games, be creative with recycled material, treasure hunt, Christmas tree decorations and gifts from scrap material, face painting and more.

**LIBRARY WEEK** entails visits to schools to invite children to libraries, promote libraries to community at local Spar and OK, tea served to library users, invite local school to visit library.

**EXHIBITIONS** depends on the theme of the month. All libraries in Bergrivier are exposed to these exhibitions except for smaller libraries. These exhibitions includes the following: Cancer, Book week, Heritage Day, Aids, Battered woman and children, Valentine's day, Easter, Christmas, Authors, Books and Movies, Drugs, Africa Day, Marriage, Children's books such as Dr. Seuss, Asterix, Art, Music, Mandela day.

#### 7.4.4.5 Sport Development

The following sport facilities exist in Ward 4:

Tennis, Rugby, Athletics, Soccer, Netball, Bowls, Golf, Pistol Shooting, Swimming and Cricket.

#### 7.4.4.6 Law enforcement

The municipality is responsible for law enforcement and the following is a summary of law enforcement in Ward 4:

- \* Patrols in all towns have been increased and regular road blocks and joint operations are being held with the SAPS;
- The enforcement of speed in all the areas;
- \* The education and mentoring of Pre School children to prepare themselves to be responsible road users in the future;
- The successful addressing and illumination of illegal squatters on Municipal open spaces;
- The signing of a contract between the SPCA and the Municipality to enhance better service delivery to address the animal needs and welfare. Regular Animal clinics are being held;
- The renewing of a contract between the SPCA and the Municipality to enhance better service delivery to address the animal needs and welfare;
- The education and mentoring of Primary and Pre-school kids to prepare themselves to be responsible road users in the future. The "Daantjie Kat" training program was presented at various schools; and
- The sustained upgrading and refreshing of the road signage and markings in all the different areas of Bergrivier Municipality.

#### 7.4.5 TOWN PLANNING

The management of planning and development within the Municipality takes place in accordance with National and Provincial legislation, combined with the Municipality's applicable by-laws and policies. The Municipality's by-laws and policies are aligned with National and Provincial directives and aim to facilitate sustainable urban and rural development within the jurisdiction area of the Municipality. Planning also includes all aspects pertaining to the management of municipal immovable property (land).

# 7.4.5.1 Spatial Planning

The Spatial Development Framework (SDF) indicates which type of development should be allowed in the Municipality, where it should take place, and how such development should be undertaken to ensure the best possible outcomes for the Community. It is a spatial manifestation of the IDP and in terms of the legislative requirements the SDF must form an integral part of the IDP (MSA, 2000). There must therefore be alignment between the IDP and the SDF. The Municipal Council approved a new SDF on 26 February 2013 and the underlying principles throughout the SDF include the principles of spatial justice, spatial sustainability and efficiency and spatial resilience. The Bergrivier SDF strives to contribute to meet the following municipal objectives in all the Wards:

- Elimination of service and housing backlogs;
- Decrease in poverty;
- Elimination of social exclusion;
- Integration of human settlements;
- Stimulation of economic growth; and
- Development of skills levels.

The SDF is to be reviewed in 2018/2019.

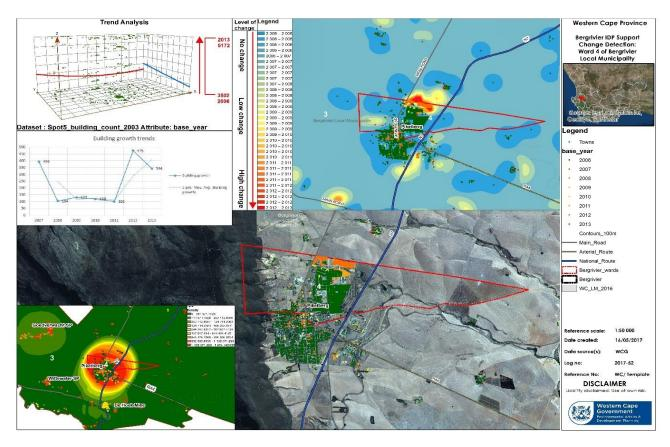
#### 7.4.5.2 Land Use Management

The following indicates the various planning applications which were finalised in 2012/13 – 2015/16 for ward 3 & 4 collectively:

TYPE OF APPLICATION	TOWN	SUBDIVISIONS	REZONINGS	CONSENT USES	DEPARTURES	REMOVAL OF RESTRICTIONS
Planning applications received	Piketberg	13	24	7	47	15
Applications finalised/resolved	Piketberg	14	1	9	38	6
Applications outstanding	Piketberg	5	3	0	11	1

It is important (and legislatively required) to keep record of the various planning decisions made by the competent authority. By spatially depicting these decisions, a visual representation can over time be constructed, which could assist to identify trends, needs and gaps and to direct future decisions on development planning issues.

# 7.4.5.3 Change Detection



During 2016, the Department of Environmental Affairs and Development Planning embarked on a project to investigate change detection for building growth trends and hot spot analysis for Western Cape municipalities: "Detecting Building Hotspots". With rapid changes in developments occurring over huge areas within the Western Cape Province, whereby many developments taking place unnoticed and unplanned shows an alarming signal that government planned infrastructure will soon be outrun, and this threatens government service delivery. Change detection is the assessment of the same area or object over specific different periods of time by means of quantitative analysis based on geo-metric registrations, radiometric normalisation, calibration, classification of change detection schemes, change detection methods and ground truth data (Mas, 1999).

Change detection was conducted through the use of the following methodologies: Data applied in these methodologies was the Eskom Spot 5 satellite building count data, and various geo-statistical analysis techniques were used as a spatial modelling tool to interpolate surface areas using SBC, and in terms of modelling building density point pattern spatial analysis was also carried out using the same data. Trend

analysis was included in this project, because it's also a very important technique to show the rate at which building growth patterns are increasing or diminishing, and in which area this is happening. The technical report for the project, dated March 2016, is available for more detailed investigation.

In Ward 4, the above map and illustrative graphs show that the denser development in the Ward can be found in Piketberg town (which is partly also included into Ward 3). There is also a slight indication of denser development in the Goedverwacht, De Hoek and Wittewater areas. This trend ito density is to be expected, as it can be assumed by observation. A closer investigation of for instance Piketberg town itself, will reveal that building activity over the more recent years (yellow to red areas), followed an outward and direction away from the central business area and away from the older built-up areas, beyond Suikerkant Street to the north. The study cannot predict the reason for these hot spots, but merely shows trends that decision makers should be aware of, ito significance for service delivery. The significance of this outward development trend in terms of decision making, where spatial justice and sustainable development, are but two of the principles to be taken into account, can be more closely investigated during the review of the SDF.

#### 7.4.5.4 Development Priorities

Development priorities include:

The development of the RSEP programme for Piketberg

#### 7.6 LOCAL ECONOMIC DEVELOPMENT

Although the Local Economic Development Strategy is for Bergrivier as a whole, some projects will impact on Ward 4. Some of these projects include:

- Enhancing local mobility
- \* Informal trading The municipality provides retail trading spaces at R 100 per month amount. Lease agreements run for a period of 12 months. The purpose of these facilities is to provide traders in the informal economic sector with the opportunity to trade in the central business zones.
- \* LED Training Through the West Coast Business Development Centre, a SMME Forum was established in Piketberg and the WCBDC is also responsible for a continuous programme of small business training.

According to a Business Climate Survey (2014) of the West Coast District, more than 60% of businesses were within the retail, wholesale trade, catering and accommodation sectors (MERO 2016 p38). The Small Enterprise Development Agency (SEDA) has also been offering assistance within the West Coast through providing business development support for SMMEs. (MERO 2016, p38). Agri-parks are currently being developed within the West Coast District which will result in opportunities for vegetable and crayfish farmers (MERO 2016, p38).

There are also tourism opportunities within the West Coast in terms of small business offering cycling tours, opening up backpackers as well as transporting tourists to local communities to experience local life. (MERO

2016, p38). Government can assist in the development of SMMEs in the District through creating incentives for foreign store owners to form partnerships with local store owners. This will assist in decreasing the tension between locals and foreigners as well as prevent local store owners from having to shut down their businesses. (MERO 2016, p38).

Improved transportation connectivity between West Coast areas and the Saldanha Bay IDZ would provide opportunity for SMME growth in the District. The SMMEs, which are predominantly locally owned, fall into the following business types, namely engineering, construction, earth moving plant and tippers, transport and logistics, accommodation, catering, security, manufacturing and information technology. Challenges identified for the West Coast District were the lack of funding, lack of capacity as well as the lack of training. Despite these challenges, the West Coast Development Business Centre (WCBDC) identified that the number of developments in the West Coast District can bring about numerous opportunities for the SMMEs. Bergrivier Municipality has an agreement with the WCBD to assist in the development of SMMEs as they are there to develop and enhance SMMEs through the delivery of quality and cost competitive service (West Coast Development Business Centre, 2016).

#### 7.7 BERGRIVIER TOURISM

Bergrivier Tourism Organisation (BTO) - The Bergrivier Tourism Organisation (BTO) manages the tourism function on behalf of the municipality. BTO has offices in Piketberg, Velddrif, Porterville and Goedverwacht. The Municipality provides the BTO with a grant to cover for some of their operational costs during the financial years. The following activities and projects take place in ward 1 and still do on a yearly base:

- Tourism Blue Print was contracted to design a website for Bergrivier Tourism and the URL www.travelbergrivier.co.za was registered as the official website address of the new site;
- BTO attend consumer shows such as the Outdoor Show, CTT Joint Marketing, Cape Town Getaway and
  the Namibian Tourism Expo. Most of these shows involve direct engagement with the public. With the
  exception of the Namibian Tourism Expo, BTO can attend these consumer shows at very low costs as
  most of the expenses are carried by the RTO; and
- Annual Paraglyding

#### 7.8 CLIMATE CHANGE AND BIODIVERSITY

The Municipality has a **Climate Change Adaption Plan** which is based on each ward in the Bergrivier area. The Municipality also highlights issues such as continued conservation of coastal, estuary and biodiversity, sustainable water management, developing the alternative energy plan, establish a PPC biomass-to-energy initiative in Piketberg and provide resilient and low carbon low income housing. The Municipality considers the

management and promotion of protected areas and critical biodiversity as a socio-economic development priority. Plans and actions which has been taken includes:

- k) Participation in the Local Action for Biodiversity Programme
- I) Use of CBAs in spatial development planning
- m) Conservation of the Berg River Estuary
- n) Adopt a street tree campaign
- o) Coastal cleaning
- p) Cleaning of the Porterville stream
- q) Clearing of alien vegetation
- r) The development and implementation of an Estuary and Integrated Coastal Management Plan
- s) Biodiversity and training for Councillors, official and ward committee members and the municipal residents
- t) Plans of incorporating green energy, solar geysers and energy efficiency measures in low cost housing

  Other biodiversity programmes include:
  - Recycling in all towns and introduction composting
  - Ongoing efforts of addressing the rehabilitation of waste disposal sites
  - Plans of awareness campaigns among farmers and in public schools to increase awareness of the importance of waste minimization and recycling

# 7.9 NEEDS IDENTIFIED BY WARD 4 for the FOURTH GENERATION IDP

	COMMUNITY DEVELOPMENTAL NEEDS IDENTIFIED AND ADDRESSE									
FINANCIAL SERVICES	CORPORATE SERVICES	TECHNICAL SERVICES	OFFICE OF THE MUNICIPAL MANAGER							
Households receive indigent grants (Can't be quantified per ward)	Driver's license test site R 1 million	Conversation with PPC about sustainable energy	Training for SMME'S							
Payment rate- Scheme 86,12 % - ASLA houses 70,74 % & Riemvasmaak 53,54 %	Sport development and upgrading of cricket fields R 2,3 million	Recycling of waste	Plan for climate change							
	Uniform zoning scheme	Composting	Golden Games							
	3 x Animal clinic visits per year	Weigh bridge R 500 000	FLOW programme							
	BTO programmes	Construction of storm- water channels at low cost houses								

	Burglar bars and safety gates in libraries	Construction of roads: RDP houses R 300 000		
	Library- programmes	Pavements R 200 000		
	Law enforcement - Patrolling, road blocks, preschool education, contract DBV	Construction of streets R 2 million		
		RDP Houses R 720 000		
		Reseal roads R 7,6 million		
		Sewerage works R 850 000		
		Upgrading of Electricity Network R 350 000		
		Replace conventional meter with "pre-paid" R 1 million		
		Storm water master plans		
		Construction of new Reservoir		
		Upgrading of storm water R 200 000		
		Water infrastructure upgrade R 6,5 million		
CC	DMMUNITY DEVELOPM	IENTAL NEEDS IDENTIFIE	D, BUT NOT YET ADDR	ESSED
FINANCIAL SERVICES	CORPORATE SERVICES	TECHNICAL SERVICES	D, BUT NOT YET ADDR OFFICE OF THE MUNICIPAL MANAGER	ESSED
FINANCIAL	CORPORATE		OFFICE OF THE MUNICIPAL	ESSED
FINANCIAL	CORPORATE SERVICES	TECHNICAL SERVICES  Upgrade Storm water R 1	OFFICE OF THE MUNICIPAL MANAGER  Climate change  Plan for agriculture	ESSED
FINANCIAL	CORPORATE SERVICES  Museum R 100 000  Disaster management	TECHNICAL SERVICES  Upgrade Storm water R 1 million	OFFICE OF THE MUNICIPAL MANAGER Climate change	ESSED
FINANCIAL	CORPORATE SERVICES  Museum R 100 000  Disaster management plan  Increased Law enforcement  Animal pound	TECHNICAL SERVICES  Upgrade Storm water R 1 million  Street names  Upgrading of secondary	OFFICE OF THE MUNICIPAL MANAGER  Climate change  Plan for agriculture  Establishment of Chamber of	ESSED
FINANCIAL	CORPORATE SERVICES  Museum R 100 000  Disaster management plan  Increased Law enforcement  Animal pound  Upgrading of tourism facilities	Upgrade Storm water R 1 million Street names Upgrading of secondary roads Maintenance of parks Irrigation of parks	OFFICE OF THE MUNICIPAL MANAGER  Climate change  Plan for agriculture  Establishment of Chamber of commerce  Technical school  Mou - WCBDC	ESSED
FINANCIAL	CORPORATE SERVICES  Museum R 100 000  Disaster management plan  Increased Law enforcement  Animal pound  Upgrading of tourism facilities  Centrum for Arts and culture theater	TECHNICAL SERVICES  Upgrade Storm water R 1 million  Street names  Upgrading of secondary roads  Maintenance of parks	OFFICE OF THE MUNICIPAL MANAGER  Climate change  Plan for agriculture  Establishment of Chamber of commerce  Technical school	ESSED
FINANCIAL	CORPORATE SERVICES  Museum R 100 000  Disaster management plan  Increased Law enforcement  Animal pound  Upgrading of tourism facilities  Centrum for Arts and culture theater  Playground for children	TECHNICAL SERVICES  Upgrade Storm water R 1 million  Street names  Upgrading of secondary roads  Maintenance of parks  Irrigation of parks  Construction of storm water channels  Quality of drinking water	OFFICE OF THE MUNICIPAL MANAGER  Climate change  Plan for agriculture  Establishment of Chamber of commerce  Technical school  Mou - WCBDC  Local Drug Action	ESSED
FINANCIAL	CORPORATE SERVICES  Museum R 100 000  Disaster management plan  Increased Law enforcement  Animal pound  Upgrading of tourism facilities  Centrum for Arts and culture theater  Playground for children  Community Centrum (Pop/Thusong)	Upgrade Storm water R 1 million Street names Upgrading of secondary roads Maintenance of parks Irrigation of parks Construction of storm water channels Quality of drinking water Improve appearance of the towns	OFFICE OF THE MUNICIPAL MANAGER  Climate change  Plan for agriculture  Establishment of Chamber of commerce  Technical school  Mou - WCBDC  Local Drug Action Committee	ESSED
FINANCIAL	CORPORATE SERVICES  Museum R 100 000  Disaster management plan  Increased Law enforcement  Animal pound  Upgrading of tourism facilities  Centrum for Arts and culture theater  Playground for children  Community Centrum (Pop/Thusong)  Control of sport field in Wittewater	Upgrade Storm water R 1 million Street names Upgrading of secondary roads Maintenance of parks Irrigation of parks Construction of storm water channels Quality of drinking water Improve appearance of the towns "Section 9" towns need funding	OFFICE OF THE MUNICIPAL MANAGER  Climate change  Plan for agriculture  Establishment of Chamber of commerce  Technical school  Mou - WCBDC  Local Drug Action Committee  Youth survey	ESSED
FINANCIAL	CORPORATE SERVICES  Museum R 100 000  Disaster management plan  Increased Law enforcement  Animal pound  Upgrading of tourism facilities  Centrum for Arts and culture theater  Playground for children  Community Centrum (Pop/Thusong)  Control of sport field	Upgrade Storm water R 1 million Street names Upgrading of secondary roads Maintenance of parks Irrigation of parks Construction of storm water channels Quality of drinking water Improve appearance of the towns "Section 9" towns need funding Extension and paving of Kappertjie- street	OFFICE OF THE MUNICIPAL MANAGER  Climate change  Plan for agriculture  Establishment of Chamber of commerce  Technical school  Mou - WCBDC  Local Drug Action Committee  Youth survey	ESSED
FINANCIAL	CORPORATE SERVICES  Museum R 100 000  Disaster management plan  Increased Law enforcement  Animal pound  Upgrading of tourism facilities  Centrum for Arts and culture theater  Playground for children  Community Centrum (Pop/Thusong)  Control of sport field in Wittewater  Traffic calming	Upgrade Storm water R 1 million Street names Upgrading of secondary roads Maintenance of parks Irrigation of parks Construction of storm water channels Quality of drinking water Improve appearance of the towns "Section 9" towns need funding Extension and paving of	OFFICE OF THE MUNICIPAL MANAGER  Climate change  Plan for agriculture  Establishment of Chamber of commerce  Technical school  Mou - WCBDC  Local Drug Action Committee  Youth survey	ESSED

	NEW COMMU	INITY DEVELOPMENTAL I	NEEDS IDENTIFIED	
FINANCIAL SERVICES	CORPORATE SERVICES	TECHNICAL SERVICES	OFFICE OF THE MUNICIPAL MANAGER	
Rebate on service fees for educational institutions	Sport development program	Big steel refuse containers	Computer centre	
	Upgrading of sport grounds, Loopstreet	Solar "geysers"	Craft market/centre	
	Upgrading of play park and supervisor	Tar roads and storm water at low cost housing	Land for small farmers	
	Day park	Awareness campaign on water and electricity savings	Space for informal traders at community hall	
	Identification of places without fire hydrants	Subsurface drains Gousblom- & Daffodil- street next to grave-yard	Land available to SMME'S (Portland- and Starking- street)	
	Rezoning to business sites to be simplified	Tar of road in Riemvas- maak with tarred pavements	Informal centre in Ward 4	
	Recruitment at municipality not good as local people not being employed	Solar systems for all RDP houses	Small businesses centre (Beehive) Heide single	
	Tennis courts in Loop street to be used for other sport as well	Tar of pavements from High school to Petunia street	Land for small farmers	
	Sport centre	Pavement of pedes- trians behind Steyn-ville High School	Chamber of commerce	
		Built-in toilets between Calendula- & Petunia- Streets	Youth centre (Pop centre)	
		Identify areas for Recycling bins	Skills- centre	
		Purchase of new machines, tractor etc  Tarring of roads and		
		other smaller streets  Pedestrian road with street lights from show grounds to town		
		Storm water		
		More bins in street Bus stop shelter		
		Trees on pavements		
		Extend Calendula- street		
		Tar of roads in new extension Lightning of streets. Roos- and Angelier-		
		street Pavements		

		Upgrading of Trajekte- camp  Back yard dwellers must be regulated  Swimming pool times,									
		tariffs and conditions Calendula street speed calming									
		Recreational facilities for families									
		Vandalism at graveyards									
OTHER GOVERNMENT DEPARTMENTS											
DEPARTMENT	DEPARTMENT OF	DEPARTMENT SOCIAL	DEPARTMENT	DEPT OF							
OF EDUCATION	HEALTH	SERVICES	HUMAN SETTLEMENT	TRANSPORT PUBLIC WORKS							
EDUCATION	HEALTH  Extension of clinic and	SERVICES  Centrum for elders, disabled people, lear-	SETTLEMENT Housing +- 1628	PUBLIC WORKS  Access road to KFC							
Aftercare centre  Promotion of	HEALTH  Extension of clinic and hospital  Health inspector	SERVICES  Centrum for elders, disabled people, learners with special needs Establishment of a soup	SETTLEMENT Housing +- 1628	PUBLIC WORKS  Access road to KFC							
EDUCATION  Aftercare centre  Promotion of maths skills  Facilities for	HEALTH  Extension of clinic and hospital  Health inspector	SERVICES  Centrum for elders, disabled people, learners with special needs Establishment of a soup kitchen Housing for elders and	SETTLEMENT Housing +- 1628	PUBLIC WORKS  Access road to KFC							

# 7.10 BUDGET & CAPITAL PROGRAMME: 2017/18 – 2019/2020

This section outlines the budgetary provision for Ward 4. It should be noted that a single amount is being budgeted for the development of streets, pavements and street lights. Once the budget has been approved in May 2017, the Directorate Technical Services will develop an annual programme for pavements, streets and street lights in each ward. This draft programme will be communicated with the ward committees as to ensure that the needs as expressed by the community on where these infrastructure needs to be developed, are aligned. This programme will then be worked into the ward plan.

The following is the capital programme for Ward 4:

Capital Items	Description	2017/18	2018/19	2019/20
Bulk Infrastructure				
Water	Reduce redundant meters	120 000	150 000	200 000
Waste Water				

Refuse removal	Recycling plant (Ward 3 & 4 combined)	1 500 000		
Electricity	Programme to be finalised after approval of budget			
Roads	Extent Calendula Street			300 000
Pavements	Programme to be finalised after approval of budget			
Housing	None			
Transport	Replace CBY 1509 (Ward 3 +4 collectively)	530 000		
Stormwater	Construction of storm water	275 000	290 000	
Community facilities (Halls)	Programme to be finalised after approval of budget			
Maintenance of infrastructu	re	1		
Water	Replace redundant meters (Ward 3 + 4 collectively)	120 000		
Roads	Programme to be finalised after approval of budget			
Pavements	Programme to be finalised after approval of budget			
Street Lights	Programme to be finalised after approval of budget			
Refuse removal	Programme to be finalised after approval of budget			
Cemetries	Expansion of cemetery	200 000		
Community facilities	Swimming pool repairs (Acacia)	75 000		
Job creation: EPWP and CW	P	,		

EPWP: Infrastructure	Construction of roads low cost housing	33 000	
EPWP: Infrastructure	Repair pavements	22 000	
EPWP: Infrastructure	Pave sidewalks	35 200	
EPWP: Waste Management	Cleaning of streets	85 000	
EPWP: Road and Storm water system development and maintenance	Clean storm water system	60 500	
EPWP: Infrastructure	Repair water leaks	40 000	
EPWP: Community Safety	Traffic and Law Enforcement	180 000	
EPWP: Community Safety	Fire Services and Disaster Management	159 000	
Libraries and Museums			
Libraries	Upgrading LB Wernich Library		100 000
Museums	Museum in Ward 3	228 540	
Sport facilities			,
Swimming pool	Swimming pool repairs (Acacia)	75 000	
Traffic			,
Traffic	Driver's licence test yard for Piketberg (Ward 3 4 collectively)	1 500 000	
Law Enforcement			
Social and Youth Developme	ent		
FLOW	Waste Management programme (Ward 3+4 collectively)	230 000	

Ward projects			
Anti-Drug campaign	Anti-Drug campaign		
Upgrading of Mandela park	Upgrading of Mandela park	43 000	
Christmas carols and performance	Christmas carols and performance		
Department of Transport			
Piketberg/Porterville Road			
Piketberg/Velddrif Road			
De Hoek/Aurora/ Vers- veld Road			
Department of Education			
None			
Department of Health			
Piketberg-Radie Kotze Hospital-	Hospital layout Improvement		
Piketberg-Radie Kotze hospital	Psychiatric examining room		
Piketberg clinic	Upgrade and additions		
Department of Social Service	es		
None			

# 7.11 EMERGENCY NUMBERS AND OTHER CONTACT DETAILS

WARD 4 Cell 083 657 9615 Email vanrooyr@bergmun.org.za

Office 022 913 6000

SAPS Piketberg 022 913 8800

Ambulance Piketberg 022 913 1865/10177

Fire department 083 272 3714/10177

Piketberg Hospital 022 913 1175

Municipality Piketberg office 022 913 6000

Counselling office (Badisa) 022 913 2545 or SAPS

Clinic 022 913 1660

Schools


Piketberg High school 022 913 1134

Stenynville Primary School 022 913 1413

Steynville Secondary School 022 913 1770

EMERGENCY 10177

### PART III: CHAPTER 7 – WARD PLANS – WARD 5





#### 7.5.1 PURPOSE

The Fourth Generation IDP (Chapter 4) has significant updated information on the demographic profile of the Bergrivier municipal area. This information forms the baseline to make informed decisions on the future of Bergrivier and therefore defining the vision. One of the most serious constraints currently in the drafting of an IDP is the lack of detailed information on a ward level. Most of the new information obtained, is only available on a municipal level. The problem is further exacerbated by the fact that ward boundaries are political boundaries and could potentially (and did, in preparation for the 2016 elections) change every 5 years.

For these reasons, the baseline information of ward plans will be the baseline information of the relevant local communities and rural areas. This information may at the time of approving the Fourth Generation IDP not be complete and will be updated continuously during the term of the IDP. A survey is currently in the final phase of completion and will enable the municipality to determine the estimated number of people and households in each ward. This will contribute to the development of a more reliable demographic profile for each ward.

However, to ensure a comparative analysis, the 2011-statistics (StatsSA) will form the base of an exercise to determine an estimated, projected demographic profile. The study undertaken by the Department of Agriculture in 2016 on households in the rural areas, will also be incorporated into a complete profile. It is therefore important to note that the ward plan is a collective of information of settlements/towns in the ward and the rural areas. The purpose of the ward plan is not to provide additional information to the situational analysis as contained in Chapter 4 of the IDP, but rather to:

- empower ward councillors and their ward committees with a tool to understand the ward;
- strategically plan the future of the wards, and
- monitor progress being made.

For the aforementioned purposes, the ward plans contain:

- A profile of the ward committee members with contact details;
- A brief demographic profile of the ward;
- A brief profile on the status quo of infrastructure of the ward;
- The needs identified by the community during the Third Generation IDP (that has not been completed due to budgetary constraints) and the needs identified in preparation of the Fourth Generation IDP;
- The provision in the capital budget for the ward for the 2017/18, 2018/19 and 2019/20 medium term budgetary framework; and
- Emergency and other important information for the residents in the ward.

Any changes to the ward plans during the year will therefore only affect the refinement of the demographic profile of towns/settlements and not any of the core elements of the IDP, including the vision, strategic goals and objectives, needs identified by the community and the budget provision for the ward.

# 7.5.2 WARD COMMITTEE MEMBERS



073 624 5748

#### 7.5.3 PROFILE OF WARD 5

#### 7.5.3.1Geographical Description of Ward 5

Ward 5 comprises the Western and Southern portion of Eendekuil, Redelinghuys and Genadenberg which belongs to the Moravian Church of South Africa. Eendekuil is situated 30 km north of Piketberg. This village was the terminus of the Cape Town railway until the end of the Anglo-Boer War, and it remains the railhead for the Citrusdal region, which lies on the other side of the Olifants River.

Redelinghuys is a village located about 160 km north of Cape Town on the Verlorenvlei River. The village is situated on the R366 regional route between Piketberg and Elands Bay. The famous Verlorenvlei (RAMSAR protected) stretches from the upper reaches at Redelinghuys, 30km north and flows into the Atlantic Ocean at Elands Bay. It makes an excellent base for day trips to the seaside or to

#### Area of Ward 5:

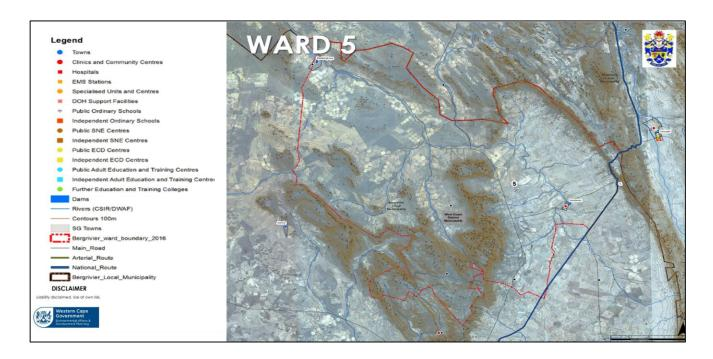
# Western and Southern portion of Eendekuil, Redelinghuys and Genadenberg

"The peaceful village of Redelinghuys lies hidden between patches of blue gum trees and is surrounded by a rocky hillside. The famous Verlorenvlei (RAMSAR site) stretches from the upper reaches at Redelinghuys 30km north and flows into the Atlantic Ocean at Elands Bay. It is an excellent base for day trips to the seaside or to explore the scenic countryside. Verlorenvlei is renowned for its prolific birdlife, indigenous fynbos, flora & fauna, potato farms and unspoiled nature."

http://www.savenues.com/attractionswc/piketberg.php

explore the scenic country side. Verlorenvlei is renowned for its prolific birdlife (+180 species), indigenous fynbos, flora & fauna, potato farms and unspoilt nature. During the annual flower season (July-September) a multitude of flowers carpet the vicinity with glorious colours and scents. Daisies, chincherinchees, belladonna lilies, arum and also Pink Afrikaner (red lily), also called the Sandveld Lily are to be seen. Redelinghuys is served by a police station, a public library, a satellite health clinic, and two primary schools. Redelinghuys is known as the Potato Capital of the Sandveld, and is also the area where the rooibos grows in its natural state and where Rooibos tea is freely available. Piket-bo-Berg is an area situated on the Piketberg Mountain, producing some of the best fruit and flowers in the Western Cape and is private property. The municipality does not deliver a service to Piket-bo-Berg.

The following map is a demarcation map of Ward 5:



### 7.5.3.2Demographic Profile

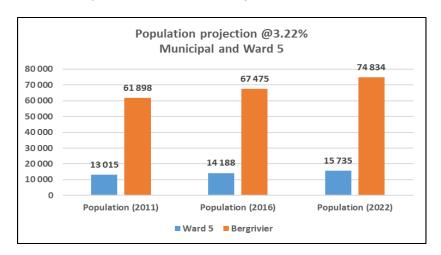
The following is the demographic profile of Ward 5 based on a variety of sources, including the Community Survey of 2016, MERO 2015 and the survey conducted by the municipality in collaboration with the West Coast District Municipality, StatsSA and Provincial Treasury as at March 2017. . Note that not all information is available per ward, and in the case of population statistics, it should be noted that the 2011 StatsSA statistics are based on the previous ward boundaries.

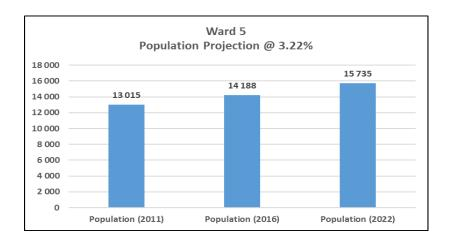
### Population and Household

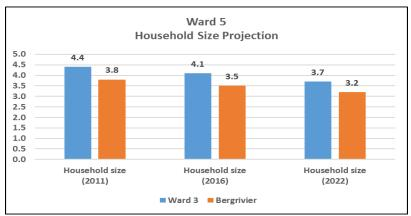
L		20	)11 Actual			⅃┖	201	.6 A	ctual / Esti	ma	te	IJ		20	22 Estimat	te		JL	Actual	/ Es	timate	
	Population (2011)		Households (2011)		Household size (2011)		Population (2016)		Households (2016)		Household size (2016)		Population (2022)		Households (2022)		Household size (2022)		pop. growth 2011-2016 per year		hh. growti 2011-2016 per year	5
Western Cape (WC)	5 822 734		1 634 000		3.6		6 279 730		1 933 876		3.2		6 875 714		2 367 230		2.9		1.52%		3.43%	
West Coast DM	391 766		106 780		3.7		436 403		129 862		3.4		496 731		164 238		3.0		2.18%		3.99%	
Bergrivier	61 897	a.	16 275	a.	3.8	a.	67 474	a.	19 072	a.	3.5	a.	74 834	а.	23 070	a.	3.2	a.	1.74%	a.	3.22%	
ward 1	10 508	a.	2 676	a.	3.9	a.	11 455	e.	3 136	æ.	3.7	æ.	12 704	e.	3 793	€.	3.3	e.	1.74%	e.	3.22%	
ward 2	3 220	a.	1 238		4.2	a.		€.		e.	3.9	e.	6 299		1755		3.6	€.	1.74%	€.	3.22%	
ward 3	8 727	a.	2 480		3.5	α.		e.	2 906	Q.	3.3	e.	10 551		3 5 1 5		3.0	€.	1.74%	e.	3.22%	
ward 4	9 460	a.	1 975		4.8	a.	10 312	e.	2 314	e.	4.5	æ.	11 437		2 800		4.1	€.	1.74%	€.	3.22%	
ward 5		a.		_	4.4	a.	14 188	e.	3 502	æ.	4.1	e.	15 735	€.	4 2 3 6	_	3.7	€.	1.74%	e.	3.22%	
ward 6	3 646	a.	1 212	a.	3.0	a.	3 975	€.	1 420	e.	2.8	e.	4 408	€.	1718	€.	2.6	€.	1.74%	€.	3.22%	
ward 7	11 332		3 705		3.1	<u>a.</u>	12 353		4 342	Q.	2.8	e.	13 700		5 252		2.6	€.	1.74%	€.	3.22%	_
	61 898	a.	16 274	a.	3.8	a.	67 475	a.	19 071	a.	3.5	a.	74 835	a.	23 069	a.	3.2	a.	1.74%	a.	3.22%	_
ites:																						
Actual data from Ce	ous 2011 or Co	nmm	unity Survey	2016	i.														source	Stat	s SA (201)	11

StatsSA 2011

Population & Household Projections 2011 – 2022







Based on above population table. Source StatsSA 2011

### Indigent Households

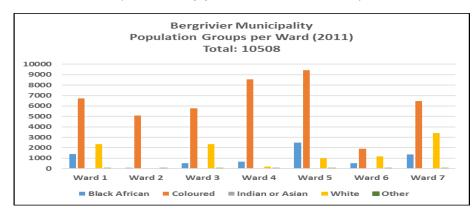
The municipality currently do not have statistics available of indigent households per ward. However, approximately 25% of all households in Bergrivier Municipal Area are indigent.

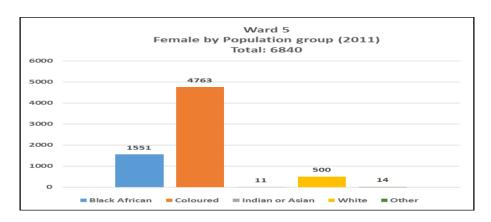
#### **Population Groups**

#### Population Groups 2011 (Source: StatsSA 2011)

Statistics South Africa Descriptive Electoral Wards Gender by Geography by Population group for Person weighted Black African Coloured Indian or Asian Other Total White Western Cape DC1: West Coast WC011: Matzikama WC012: Cederberg WC013: Bergrivier Ward 1 Ward 2 Ward 3 Ward 4 Ward 5 Ward 6 Ward 7 Created on 17 May 2017 Statistics South Africa: Web page: www.statssa.gov.za Support: info@statssa.gov.za Copyright © 2010 Statistics South Africa. All rights reserved.

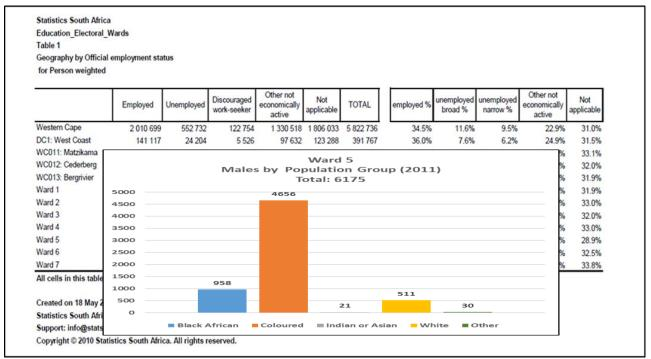
(Based on above population table. Source: StatsSA2011)



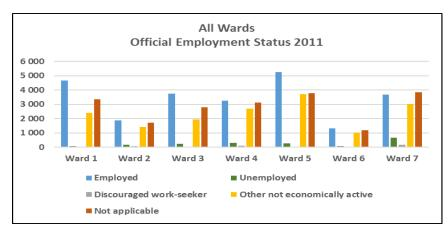


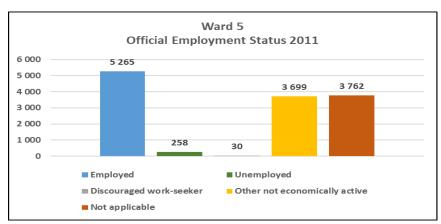
### **Employment**

#### **Employment status**



Source: StatsSA 2011





#### 7.5.3.3Social Profile

There is currently limited information available on the indicators to determine the social-economic profile of a ward. Chapter 4 contains significant information on the social profile of Bergrivier municipal area. Information that could be obtained, include recent statistics from the local school and from the clinics:

#### **Education and Skills**

### Redelinghuys Primary School:

Indicator	2014	2015	2016	2017
Number of learners	203	196	201	205
Average learner/teacher ratio	1/35	1/35	1/35	1/35
Average "dropout" rate	0%	0%	0%	0%
Drop % in FET phase	n/a	n/a	n/a	n/a
Number of primary schools	2	2	2	2
Number of secondary schools	n/a	n/a	n/a	n/a
Number of "no fee" schools	1	1	1	1
Pass rate for Senior Certificate	n/a	n/a	n/a	n/a

#### **Eendekuil Primary School**

Indicator	2014	2015	2016	2017
Number of learners	316	321	326	329
Average learner/teacher ratio	35,1	36	36,2	37
Average "dropout" rate	3	3	3	4
Drop % in FET phase	n/a	n/a	n/a	n/a
Number of primary schools	1	1	1	1
Number of secondary schools	0	0	0	0
Number of "no fee" schools	1	1	1	1
Pass rate for Senior Certificate	n/a	n/a	n/a	n/a

#### Health

Eendekuil clinic	2014	2015	2016	Total clients	Total tested for HIV	Total HIV positive
Headcount 5 years and older	4 667	4 923	3 957	16 500		
Headcount under 5 years	1 001	999	1 041	16 588		
Total clients accepted HCT (incl antenatal)	648	769	466		1 883	
Total clients tested HIV pos (incl antenatal)	7	6	5			18
Diabetes patients put on treatment 18 years and older - new	5	6	0			
Diabetes patients put on treatment under 18 years - new	0	0	0			
Hypertension case put on treatment under 18 years - new	5	5	0			_
Hypertension case put on treatment 18 years and older - new	18	97	1			

Redelinghuys clinic	2014	2015	2016	Total clients	Total tested for HIV	Total HIV positive
Headcount 5 years and older	3 246	3 473	3 321	11 788		
Headcount under 5 years	596	618	534	11 /00		
Total clients accepted HCT (incl antenatal)	357	401	396		1154	
Total clients tested HIV pos (incl antenatal)	13	11	17		41	41
Diabetes patients put on treatment 18 years and older - new	2	1	4			
Diabetes patients put on treatment under 18 years - new	0	0	0			
Hypertension case put on treatment under 18 years - new	0	0	0			
Hypertension case put on treatment 18 years and older - new	5	22	1			_

# 7.5.3.4 Access to Municipal Services

It is important to acknowledge the distinction between bulk and reticulation infrastructure as to understand the priorities engineers at the municipality place on development. The needs of the community reflect predominantly on infrastructure such as streets, pavements, street lighting, water and sanitation on a household and street level. Whereas it is the priority of the municipality to deliver and maintain these services, the focus is also to ensure sustainable bulk infrastructure. This requires specialist knowledge and a study was done in 2016/17 by the municipality on the status of infrastructure. The following is a snapshot of the status of infrastructure in Bergrivier municipal area and the status of the towns in Ward 5 can clearly be seen:

The legend of the snapshot is as follows:

- Red Upgrading needed before 2020
- Yellow Upgrading needed between 2020 and 2025
- Green Upgrading needed between 2025 and 2035

Town	Water Source	WTW	WWTW	Electricity	Storage
Piketberg	00				00
Porterville		C	00		
Velddrif			00	00	
Eendekuil					
Redelinghuys	· ·	C	Septic Tanks		· ·
Aurora			Septic Tanks		· ·
Dwarskersbos	•••		<b></b>	<u></u>	<b></b>

The following is a brief discussion on the status of various infrastructure being delivered and service levels in the urban areas of Eendekuil and Redelinghuys: (Note: the figure for the rural areas will be incorporated once the information has been obtained and verified)

# Access to Piped Water

Piped (tap) water inside dwelling/institution	Piped (tap) water inside yard	Piped (tap) water on community stand: distance less than 200m from dwelling/institution	Piped (tap) water on community stand: distance between 200m and 500m from dwelling/institution	Piped (tap) water on community stand: distance between 500m and 1000m (1km) from dwelling /institution	Piped (tap) water on community stand: distance greater than 1000m (1km) from dwelling/institution	No access to piped (tap) water
441	74	1	-	-		1

Source: StatsSA2011

### • Energy or fuel for cooking

Electricity	Gas	Paraffin	Wood	Coal	Animal dung	Solar	Other	None	Unspecified	Not applicable
509	6	-	4	ı	ı	ı	i	Ī	•	-

Source: StatsSA2011

### • Energy or fuel for lighting

Electricity	Gas	Paraffin	Candles (not a valid option)	Solar	None	Unspecified
512	-	-	5	-	2	-

Source: StatsSA2011

#### Refuse removal

Removed by local authority/private company at least once a week	authority/private company at authority/private company less		Own refuse dump	No rubbish disposal	Other
515	-	-	3	1	ı

Source: StatsSA2011

#### Source of Water

Regional/local water scheme (operated by municipality or other water services provider)	Borehole	Spring	Rain water tank	Dam/pool/stagnant water	River/stream	Water vendor	Water tanker	Other
482	7	21	1	•	1	-	1	7

Source: StatsSA2011

### Toilet facilities

None	Flush toilet (connected to sewerage system)	Flush toilet (with septic tank)	Chemical toilet	Pit toilet with ventilation (VIP)	Pit toilet without ventilation	Bucket toilet	Other
16	440	37	-	-	-	1	24

Source: StatsSA2011

# 7.5.4 INFRASTRUCTURE DEVELOPED AND/OR MUNICIPAL SERVICES DELIVERED IN WARD 5

### 7.5.4.1 Access to Basic Services

The following services are being delivered to indigent households on a sustainable level in Ward 5

	Water		Sanitation					
Urban	RDP	Informal	Septic tanks	Flush toilets				
1 B	Basic + 6kl Water		1	1 Heffing				
	Electricity			Refuse Removal				
Limited	Limited to 20 Amp=50 Units			1 x/week				
	>20 Amp=0							

# 7.5.4.2 Capital spend on bulk infrastructure

Bulk infrastructure	Project	2013/14	2014/15	2015/16
Water	Upgrade water infrastructure	3 200 0001		
	Water infrastructure			3 000 000
	Upgrade water infrastructure		5.900 0001	
Electricity	Replace conventional electricity meters with prepaid		Х	х
	Electricity Network Renewals		х	300 000
Sanitation				14 200 000
Housing				

Roads	Reseal			
	Construction of roads			
	Pave sidewalks			
Cemeteries				
Number of burials		87	81	

# 7.5.4.3 Housing applicants

Although the municipality is only an implementation agent for housing, it is important to highlight the backlog in housing in Ward 5:

Ta	Applicants	Applicants	Applicants	Applicants	Applicants
Town	2011/12	2012/13	2013/14	2014/15	2015/16
Eendekuil	220	220	181	196	193
Redelinghuys	178	179	148	240	245

### 7.5.4.4 Libraries

The municipality delivers library services to the community on an agency basis and has a library in the towns of Eendekuil, Redelinghuys and Versfeld. The following information outlines these services:

### Library books issued per annum

LIBRARY	2011/12	2012/13	2013/14	2014/15	2015/16
Eendekuil	4 305	3 139	2 600	2 625	5 818
Redelinghuys	9 591	7 724	5 314	6 000	5 390
Versfeld	0	0	693	4 247	14 868

# 7.5.4.5 Sport Development

The following sport facilities exist in Ward 5:

Rugby, Soccer, Athletics, Tennis, Netball, Jukskei

#### 7.5.4.6 Law enforcement

The municipality is responsible for law enforcement and the following is a summary of law enforcement in Ward 5:

- \* Patrols in all towns have been increased and regular road blocks and joint operations are being held with the SAPS;
- The enforcement of speed in all the areas;
- \* The education and mentoring of Pre School children to prepare themselves to be responsible road users in the future;
- \* The successful addressing and illumination of illegal squatters on Municipal open spaces;
- The signing of a contract between the SPCA and the Municipality to enhance better service delivery to address the animal needs and welfare. Regular Animal clinics are being held;
- The renewing of a contract between the SPCA and the Municipality to enhance better service delivery to address the animal needs and welfare;
- The education and mentoring of Primary and Pre-school kids to prepare themselves to be responsible road users in the future. The "Daantjie Kat" training program was presented at various schools; and
- The sustained upgrading and refreshing of the road signage and markings in all the different areas of Bergrivier Municipality.

# 7.5.5 Town Planning

The management of planning and development within the Municipality takes place in accordance with National and Provincial legislation, combined with the Municipality's applicable by-laws and policies. The Municipality's by-laws and policies are aligned with National and Provincial directives and aim to facilitate sustainable urban and rural development within the jurisdiction area of the Municipality. Planning also includes all aspects pertaining to the management of municipal immovable property (land).

#### 7.5.5.1 Planning Applications

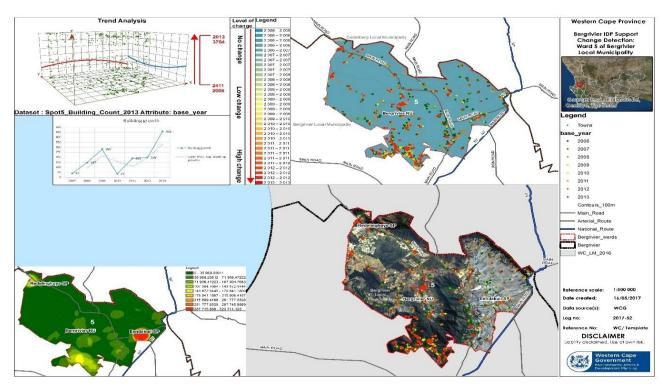
The following indicates the various planning applications which were finalised from 2012 - 16 for ward 5:

:TYPE OF APPLICATION	TOWN	SUBDIVISIONS	REZONINGS	CONSENT USES	DEPARTURES	REMOVAL OF RESTRICTIONS
Planning applications received	Eendekuil	-	-	-	-	-
	Redelinghuys	3	2	-	1	-
	Eendekuil	-	-	-	1	-

Applications finalised/resolved	Redelinghuys	4	1	-	3	-
Applications outstanding	Eendekuil	1	-	-	-	-
	Redelinghuys	-	1	-	-	-

It is important (and legislatively required) to keep record of the various planning decisions made by the competent authority. By spatially depicting these decisions, a visual representation can over time be constructed, which could assist to identify trends, needs and gaps and to direct future decisions on development planning issues.

# 7.5.5.2Change Detection



During 2016, the Department of Environmental Affairs and Development Planning embarked on a project to investigate change detection for building growth trends and hot spot analysis for Western Cape municipalities: "Detecting Building Hotspots". With rapid changes in developments occurring over huge areas within the Western Cape Province, whereby many developments taking place unnoticed and unplanned shows an alarming signal that government planned infrastructure will soon be outrun, and this threatens government service delivery. Change detection is the assessment of the same area or object over specific different periods of time by means of quantitative analysis based on geo-metric registrations, radiometric normalisation,

calibration, classification of change detection schemes, change detection methods and ground truth data (Mas, 1999).

Change detection was conducted through the use of the following methodologies: Data applied in these methodologies was the Eskom Spot 5 satellite building count data, and various geo-statistical analysis techniques were used as a spatial modelling tool to interpolate surface areas using SBC, and in terms of modelling building density point pattern spatial analysis was also carried out using the same data. Trend analysis was included in this project, because it's also a very important technique to show the rate at which building growth patterns are increasing or diminishing, and in which area this is happening. The technical report for the project, dated March 2016, is available for more detailed investigation.

In Ward 5, the above map and illustrative graphs show that the denser development in the Ward can be found around Eendekuil town, with another (slightly less) dense area to the south of the Ward in the mountainous areas north of Goedverwacht. Redelinghuys also shows up as a more dense area than the rest of the agricultural lands in the Ward. Interestingly though is the indication that the building "hot spots" (showing the level of changes from older to more recent) seem to be located more towards the mountainous area in the south of the Ward. The study cannot predict the specific reason for these hot spots, but merely shows trends that decision makers should be aware of, ito significance for service delivery. In the review of the Spatial Development Framework, closer investigation of these trends can direct the recommendations for development over the longer term.

#### 7.5.5.3 Development Priorities

Development priorities include:

• The re-thinking of the future of the towns in ward 5 given the urbanisation taking place to the bigger centres.

#### 7.5.6 LOCAL ECONOMIC DEVELOPMENT

Although the Local Economic Development Strategy is for Bergrivier as a whole, some projects will impact on Ward 5. Some of these projects include:

- \* Enhancing local mobility
- \* Informal trading The municipality provides retail trading spaces at R 100 per month amount. Lease agreements run for a period of 12 months. The purpose of these facilities is to provide traders in the informal economic sector with the opportunity to trade in the central business zones.
- \* LED Training Through the West Coast Business Development Centre, a SMME Forum was established in Piketberg and the WCBDC is also responsible for a continuous programme of small business training in all of the other towns in Bergrivier.

According to a Business Climate Survey (2014) of the West Coast District, more than 60% of businesses were within the retail, wholesale trade, catering and accommodation sectors (MERO 2016 p38). The Small Enterprise Development Agency (SEDA) has also been offering assistance within the West Coast through providing business development support for SMMEs. (MERO 2016, p38). Agri-parks are currently being developed within the West Coast District which will result in opportunities for vegetable and crayfish farmers (MERO 2016, p38).

There are also tourism opportunities within the West Coast in terms of small business offering cycling tours, opening up backpackers as well as transporting tourists to local communities to experience local life. (MERO 2016, p38). Government can assist in the development of SMMEs in the District through creating incentives for foreign store owners to form partnerships with local store owners. This will assist in decreasing the tension between locals and foreigners as well as prevent local store owners from having to shut down their businesses. (MERO 2016, p38).

Improved transportation connectivity between West Coast areas and the Saldanha Bay IDZ would provide opportunity for SMME growth in the District. The SMMEs, which are predominantly locally owned, fall into the following business types, namely engineering, construction, earth moving plant and tippers, transport and logistics, accommodation, catering, security, manufacturing and information technology. Challenges identified for the West Coast District were the lack of funding, lack of capacity, as well as the lack of training. Despite these challenges, the West Coast Development Business Centre (WCBDC) identified that the number of developments in the West Coast District can bring about numerous opportunities for the SMMEs. Bergrivier Municipality has an agreement with the WCBD to assist in the development of SMMEs as they are there to develop and enhance SMMEs through the delivery of quality and cost competitive service (West Coast Development Business Centre, 2016).

#### 7.5.7 BERGRIVIER TOURISM

Bergrivier Tourism Organisation (BTO) - The Bergrivier Tourism Organisation (BTO) manages the tourism function on behalf of the municipality. BTO has offices in Piketberg, Velddrif, Porterville and Goedverwacht. The Municipality provides the BTO with a grant to cover for some of their operational costs during the financial years. The following activities and projects take place in ward 1 and still do on a yearly base:

- Tourism Blue Print was contracted to design a website for Bergrivier Tourism and the URL www.travelbergrivier.co.za was registered as the official website address of the new site;
- BTO attend consumer shows such as the Outdoor Show, CTT Joint Marketing, Cape Town Getaway and
  the Namibian Tourism Expo. Most of these shows involve direct engagement with the public. With the
  exception of the Namibian Tourism Expo, BTO can attend these consumer shows at very low costs as
  most of the expenses are carried by the RTO.

#### 7.5.8 CLIMATE CHANGE AND BIODIVERSITY

The Municipality has a **Climate Change Adaption Plan** which is based on each ward in the Bergrivier area. The Municipality also highlights issues such as continued conservation of coastal, estuary and biodiversity, sustainable water management, developing the alternative energy plan, establish a PPC biomass-to-energy initiative in Piketberg and provide resilient and low carbon low income housing. The Municipality considers the management and promotion of protected areas and critical biodiversity as a socio-economic development priority. Plans and actions which has been taken includes:

- u) Participation in the Local Action for Biodiversity Programme
- v) Use of CBAs in spatial development planning
- w) Conservation of the Berg River Estuary
- x) Adopt a street tree campaign
- y) Coastal cleaning
- z) Cleaning of the Porterville stream
- aa) Clearing of alien vegetation
- bb) The development and implementation of an Estuary and Integrated Coastal Management Plan
- cc) Biodiversity and training for Councillors, official and ward committee members and the municipal residents
- dd) Plans of incorporating green energy, solar geysers and energy efficiency measures in low cost housing

  Other biodiversity programmes include:
  - Recycling in all towns and introduction composting
  - Ongoing efforts of addressing the rehabilitation of waste disposal sites
  - Plans of awareness campaigns among farmers and in public schools to increase awareness of the importance of waste minimization and recycling

#### 7.5.9 NEEDS IDENTIFIED BY Ward 5 FOR THE FOURTH GENERATION IDP

COMMUNITY DEVELOPMENTAL NEEDS IDENTIFIED AND ADDRESSED						
FINANCIAL SERVICES	CORPORATE SERVICES	TECHNICAL SERVICES	OFFICE OF THE MUNICIPAL MANAGER			
Households receive indigent grants (Can't be quantified per ward)	Bergrivier "estuary"	Sewerage Redelinghuys R 10.9 m	Light festival Redelinghuys			
Eendekuil Payment rate: Klippiesdorp-61.52 %, Industrial area-108.04 %, Mun.area-40.21 %, RDP houses-53.66 %	Animal clinic visits 3 years	Sewerage Eendekuil R 4.4 m	Thusong program			

Redelinghuys Payment rate: Mun.area-100.45 %, RDP area- 69.11 %	Library programmes	Floodlights Redelinghuys	Climate change plan		
	Uniform zoning scheme	Construction of streets	E-Centre Eendekuil		
	Law enforcement	Bridge in Eendekuil	Women's day in Piket-bo- berg		
	BTO-Marketing Piket-bo- berg	Upgrading of electricity network	Golden games		
	J	Replace conventional electricity meters with prepaid			
		Construction Katrivier- pipeline R 1.13 m (Eendekuil)			
		Storm water plans			
		Roads resealed/ paving			
COMMUNITY [	DEVELOPMENTAL NEEDS	IDENTIFIED, BUT NOT YET	ADDRESSED		
FINANCIAL SERVICES	CORPORATE SERVICES	TECHNICAL SERVICES	OFFICE OF THE MUNICIPAL MANAGER		
	Incorporate Redelinghuys in sport structure	Cleaning of cemetery and illegal dumping of waste (Redelinghuys)	Transport to larger towns		
	Speed calming at entrance of town – Eendekuil	Control over "land fill site" Redelinghuys	Youth survey		
	Public toilettes in Redelinghuys (Identify	Maintenance of roads (Aandblom, Kotze,			
	land)	Keerom) Redelinghuys	WCBDC-MOU		
	Replace stop signage Redelinghuys	Public toilettes in Redelinghuys	Local Drug Action Committee		
		Ground water investigation Eendekuil			
		Upgrade Reservoir-larger store- capacity Eendekuil			
		Cover at community hall Eendekuil			
		Pavements Eendekuil			
		Bus route at low costing houses			
		Toilet facilities at the cemetery Eendekuil			
N	EW COMMUNITY DEVELOPI	· · · · · · · · · · · · · · · · · · ·			
FINANCIAL SERVICES	CORPORATE SERVICES	TECHNICAL SERVICES	OFFICE OF THE MUNICIPAL MANAGER		
Write of debts (Eendekuil)	Netball court needs upgrade, cricket court (Eendekuil)	Taxi rank facilities and toilet (Eendekuil)	Small farmers (Eendekuil)		
	Library programmes (Eendekuil)	Sewerage system (Eendekuil)	Drop-outs, crime (Eendekuil)		
	Speed calming (Eendekuil	Toilets in Noord- street: gate "vaalblok" (Eendekuil)	Job creation (Eendekuil)		
	Equipment for cricket, netball, chess, pool, darts (Redelinghuys	Roads not finished yet (Eendekuil)	More awareness campaigns for youth		
	Law enforcement (Redelinghuys)	Fencing of storm water channel (Eendekuil)	Installation of landlines (Redelinghuys)		

	Upgrading of tennis		
	court, netball court and	Sewerage system to be	Small businesses
	"jukskei" court	fixed (Eendekuil)	(Redelinghuys)
	(Redelinghuys)  Redelinghuys pavilion at	Church grounds	Local development
	sport grounds	(Eendekuil)	(Redelinghuys)
	Sport Broarias		Day-care centre
		Bus stop (Redelinghuys)	(Redelinghuys)
		Corner light Chrismathys lane(Redelinghuys)	Community hall too expensive (Eendekuil)
		Refuse bins at homes	expensive (centrekuii)
		(Redelinghuys)	
		Beautification of entrance -	
		Redelinghuys	
		Tarring of roads in	
		Aandblom, Engelbrecht and Smit streets	
		Pavements in Oelofberg	
		street and Aandblom	
		street (Redelinghuys)	
		Upgrade drains at HOP	
		houses(Redelinghuys)  Disabled access for	
		Disabled access for disabled people	
		(Eendekuil)	
		Community hall needs	
		curtains (Eendekuil)	
		Kitchen cutlery and	
		crockery (Eendekuil)	
		Rental of community hall too expensive -	
		Redelinghuys	
		Swimming pool and	
		fencing (Redeling-huys)	
		Fencing of sport ground	
		(Redelinghuys) Swimming pool	
		Upgrading of playground	
		(Redelinghuys)	
		Speed bumps in Oelofberg-	
		Chrismathys laan,	
		Aandblom and Sonskyn str	
	OTHER GOVERNMEN	(Redelinghuys)	
			DEPARTMENT OF
DEPARTMENT OF	DEPARTMENT SOCIAL	DEPARTMENT HUMAN	TRANSPORT PUBLIC
EDUCATION	SERVICES	SETTLEMENT	WORKS
Building of crèche and	Centre for elders	Replace "pit latrines"	Extension of highway
aftercare centre Eendekuil	(Eendekuil)	Eendekuil	Eendekuil
	Present teenage	Housing for farm-workers	Dridge O. read (Feedal
	pregnancy programmes (Eendekuil)	Piket-bo-berg	Bridge & road (Eendekuil)
	Building for soup kitchen		
	(Redelinghuys)	Housing (Eendekuil)	
		Housing (Redelinghuys)	
		Outside toilets to be build	
		inside houses	

# 7.5.10 BUDGET & CAPITAL PROGRAMME: 2017/18 - 2019/2020

This section outlines the budgetary provision for Ward 5. It should be noted that a single amount is being budgeted for the development of streets, pavements and street lights. Once the budget has been approved in May 2017, the Directorate Technical Services will develop an annual programme for pavements, streets and street lights in each ward. This draft programme will be communicated with the ward committees as to ensure that the needs as expressed by the community on where these infrastructure needs to be developed, are aligned. This programme will then be worked into the ward plan.

The following is the capital programme for Ward 5:

Capital Items	Description	2017/1	2018/19	2019/20
Bulk Infrastructure				
Water				
Waste Water				
Electricity				
Roads				
Pavements				
Housing				
Storm water				
Community				
facilities (Halls)				
Maintenance of infra	structure			
Water	Programme to be finalised after approval of budget			
Roads	Construction/design roads		175 000	200 000
Pavements	Programme to be finalised after approval of budget			

Street Lights	Programme to be finalised after approval of budget				
Refuse removal	Refuse collection			1 650 000	1 800 000
Cemeteries	Programme to be finalised after approval of budget				
Community	Programme to be finalised after approval of budget				
facilities (Halls)					
Job creation: EPWP	and CWP				
Libraries	Modular library for Versveld library			R800 000	
Sport facilities					
	Programme to be finalised after approval of budget				
Law Enforcement					
	Programme to be finalised after approval of budget				
Social and Youth De	evelopment			l	1
E-centre	Eendekuil E-centre				
Ward projects					
Teenage	Teenage pregnancies				
pregnancies					
Drug abuse	Drug abuse campaign		43 000		
campaign			43 000		
Play parks for	Play parks for children				
children					
Department of Tran	nsport				
Redelinghuys/	To be completed in the MTEF				
Elands bay Road					
	-	•	•	•	

022 962 1660

Redelinghuys/	Regravel		
Aurora			

# 7.5.11 EMERGENCY NUMBERS AND OTHER CONTACT DETAILS

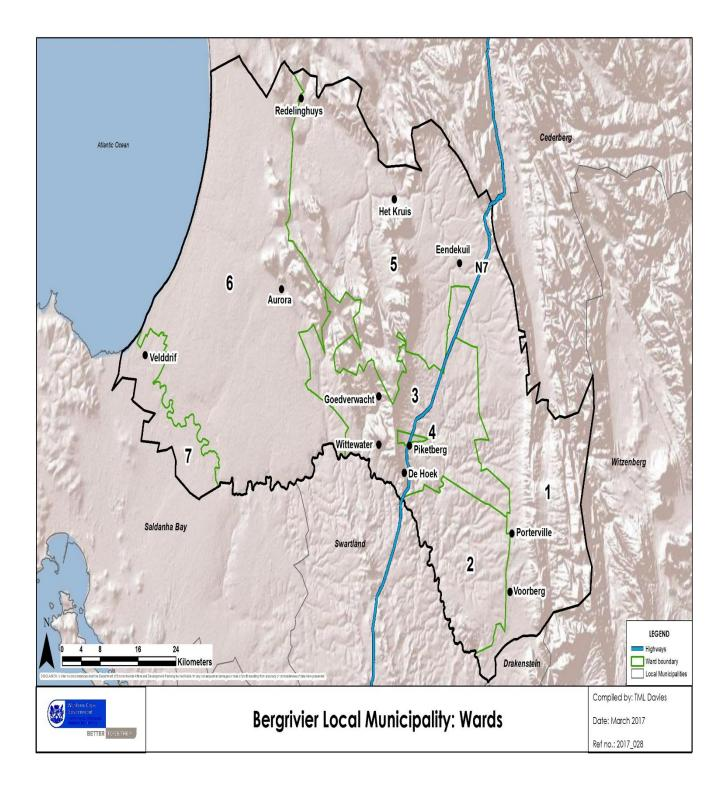
#### WARD 5

SAPS Eendekuil 022 942 1620 **SAPS Rdelinghuys** 022 962 1620 Eendekuil clinic 022 942 1562 Redelinghuys clinic 022 962 1810 **Ambulance Piketberg** 10177 Fire Department 10177 Municipality Eendekuil office 022 942 1780 Municipality Redelinghuys office 022 962 1605 Counselling office (Dept of Social Development) 022 913 1156 or SAPS Schools – Eendekuil Primary School 022 942 1760 022 962 1725 -Redelinghuys Primary School

FIRE EMERGENCY 10177

-Redelinghuys Primary School

#### PART III: CHAPTER 7 – WARD PLANS – WARD 6





#### 7.6.1 PURPOSE OF WARD PLAN

The Fourth Generation IDP (Chapter 4) has significant updated information on the demographic profile of the Bergrivier municipal area. This information forms the baseline to make informed decisions on the future of Bergrivier and therefore defining the vision. One of the most serious constraints currently in the drafting of an IDP is the lack of detailed information on a ward level. Most of the new information obtained, is only available on a municipal level. The problem is further exacerbated by the fact that ward boundaries are political boundaries and could potentially (and did, in preparation for the 2016 elections) change every 5 years.

For these reasons, the baseline information of ward plans will be the baseline information of the relevant local communities and rural areas. This information may at the time of approving the Fourth Generation IDP not be complete and will be updated continuously during the term of the IDP. A survey is currently in the final phase of completion and will enable the municipality to determine the estimated number of people and households in each ward. This will contribute to the development of a more reliable demographic profile for each ward.

However, to ensure a comparative analysis, the 2011-statistics (StatsSA) will form the base of an exercise to determine an estimated, projected demographic profile. The study undertaken by the Department of Agriculture in 2016 on households in the rural areas, will also be incorporated into a complete profile. It is therefore important to note that the ward plan is a collective of information of settlements/towns in the ward and the rural areas. The purpose of the ward plan is not to provide additional information to the situational analysis as contained in Chapter 4 of the IDP, but rather to:

- empower ward councillors and their ward committees with a tool to understand the ward;
- strategically plan the future of the wards, and
- monitor progress being made.

For the aforementioned purposes, the ward plans contain:

- A profile of the ward committee members with contact details;
- A brief demographic profile of the ward;
- A brief profile on the status quo of infrastructure of the ward;
- The needs identified by the community during the Third Generation IDP (that has not been completed due to budgetary constraints) and the needs identified in preparation of the Fourth Generation IDP;
- The provision in the capital budget for the ward for the 2017/18, 2018/19 and 2019/20 medium term budgetary framework; and
- Emergency and other important information for the residents in the ward.

Any changes to the ward plans during the year will therefore only affect the refinement of the demographic profile of towns/settlements and not any of the core elements of the IDP, including the vision, strategic goals and objectives, needs identified by the community and the budget provision for the ward.

# 7.6.2 WARD COMMITTEE MEMBERS

Cllr Audrey Small	Lindsay Constable	Rachel Smit	Johannes Botha	Johannes Basson
Ward Councillor (Ward 6)  Contact Details:  081 073 9918  E-mail  smalla@bergmun.org.za	Youth and child development  Contact details:  078 570 7582	Women  Contact details:  083 356 8626  E-mail  ryl@mtnloaded.co.za	Safety  Contact details:  072 422 9733  E-mail  hercu.griet2@gmail.com	Sport & Culture  Contact details:  074 077 3682  E-mail  basson.joe@gmail.com
		TVICE TICLINOUS COLOR		
Lea Adams	Elsabe Hermanus	Vacant	Michiel Pieters	Mathilda van Hooi
Business	Education and Training		Health and Disables	Agriculture
Contact Details: 076 363 9683	Contact Details:	Aged and Charity	Contact Details:	Contact Details:
E-mail	076 578 9376 		073 447 4911	078 322 1786
1234lea.adams@gmail.com	E-mail  hermanuselsabe@gmail.com			E-mail
				mathildavanhooi@gmail.com

#### 7.6.3 PROFILE OF WARD 6

### 7.6.3.1Geographical Description of Ward 6

Ward 6 is\_predominantly rural and comprises the towns of Aurora, Noordhoek and Dwarskersbos and the rural areas between these settlements.

Aurora is a town on the west coast of South Africa situated 43 kilometers north-west of Piketberg and 29 km south of Redelinghuys. Established in 1906, it was named after the Roman goddess of dawn. Aurora lies against the mountain at the foot of the western flank of the Piketberg Mountain and is a typical Sandveld village. It is full of character, where life seems uncomplicated yet satisfying. The town's reputation as a wonderful space in which to retire or escape the rat race has strengthened and slow development of buildings has ensured that it remains

#### Area of Ward 6:

# Aurora, Noordhoek and Dwarskersbos and the rural areas in-between

"Dwarskersbos is perched on the magnificent West Coast of the Western Cape Province of South Africa, where the icy turquoise waters of the Atlantic Ocean lap mile after untouched mile of shells and sand. This entire region is known for the fishing villages that have dotted the coastline for generations, establishing their own unique culture that is such an integral part of the South African identity today."

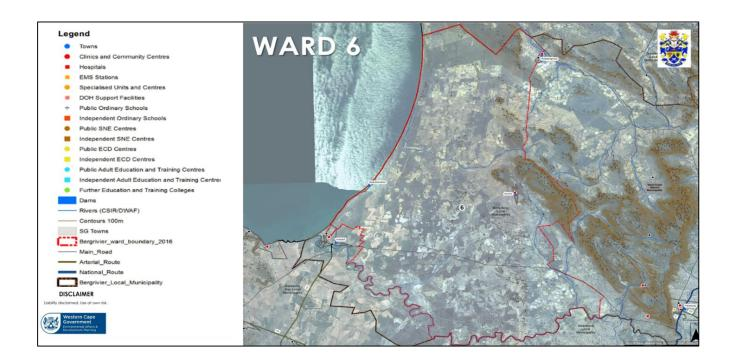
http://www.savenues.com/attractionswc/dwarskersbos.ph

its village feel. After the winter rains, the area is transformed into a paradise of flowers. A quaint town square and Sandveld houses, Aurora is a must in flower season when pink, yellow and orange flowers are everywhere to be seen

Dwarskersbos, a popular holiday resort, is situated 10km north of Velddrif, on the Atlantic seaboard. Its splendid clean, sandy beach stretches for many kilometres. Over the years the town has also become known for its angling, water sports and swimming. In the winter months, whales and rare Heaviside Dolphin can be seen near the coast- a popular attraction to many visitors.

Noordhoek is part of the town of Velddrif, but forms part of Ward 6. Noordhoek is a remnant of the apartheid dispensation and is also one of the poorest areas in Bergrivier municipal area. Noordhoek is characterized by low cost housing and informal housing.

The following map is a demarcation map of Ward 6:



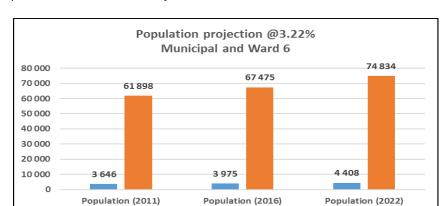
#### 7.6.3.2Demographic Profile

The following is the demographic profile of Ward 6 based on a variety of sources, including the Community Survey of 2016, MERO 2015 and the survey conducted by the municipality in collaboration with the West Coast District Municipality, StatsSA and Provincial Treasury as at March 2017. Note that not all information is available per ward, and in the case of population statistics, it should be noted that the 2011 StatsSA statistics are based on the previous ward boundaries.

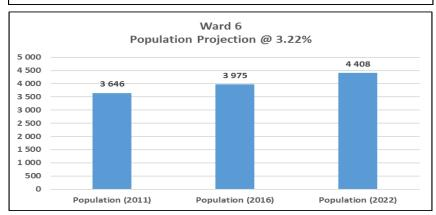
Population & Household

L		20	011 Actual			JL	201	16 A	ctual / Esti	ma	te	┚		20	22 Estimat	te		JL	Actual	/ Est	timate	
	Population (2011)		Households (2011)		Household size (2011)	•	Population (2016)		Households (2016)		Household size (2016)		Population (2022)		Households (2022)		Household size (2022)		pop. growth 2011-2016 per year		hh. growth 2011-2016 per year	
Western Cape (WC)	5 822 734		1 634 000		3.6		6 279 730		1 933 876		3.2		6 875 714		2 367 230		2.9		1.52%		3.43%	
West Coast DM	391 766		106 780		3.7		436 403		129 862		3.4		496 731		164 238		3.0		2.18%		3.99%	
Bergrivier	61 897	a.			3.8	a.	67 474	a.	19 072	a.	3.5	a.			23 070	a.	3.2	a.	1.74%	a.	3.22%	
ward 1	10 508	a.	2 676	_	3.9	a.		e.	3 136	æ.	3.7	e.			3 793	æ.	3.3	€.	1.74%	€.	3.22%	
ward 2	5 210	a.		a.	4.2	a.		e.	1 451		3.9	e.			1755		3.6	e.	1.74%	e.	3.22%	
ward 3	8 727	a.	2 480	а.	3.5	а.		€.	2 906	e.	3.3	۵.				e.	3.0	٠.	1.74%	€.	3.22%	
ward 4	9 460	a.	1 975 2 988	а.	4.8	a.	10 312 14 188		2 314 3 502	e.	4.5 4.1	2.			2 800 4 236		4.1 3.7	€.	1.74%	٠.	3.22%	
ward 5 ward 6	13 015 3 646	a. a.	1 212	а.	3.0	a. a.		0.	1 420	e.	2.8	e.	4 408	_	1718	٠.	2.6	٠.	1.74%	e.	3.22%	
ward 7	11 332	_		a. a.	3.1	a.	12 353	_	4 342		2.8			_	5 252		2.6	e.		e. e.	3.22%	
ward /	61 898		16 274		3.8	a	67 475	_	19 071		3.5	_ <u>e</u> .			23 069		3.2	- <u>*</u> -		- <u>*</u> -	3.22%	_
tes:	01 030	۳.	10 2/4	ű.	3.0	<u>".</u>	0/4/3		130/1	۳.	3.3		/4 033		23003		3.2		1.748		J. L. L. N	-
Actual data from Ce	nus 2011 or C	nmm	unity Survey	2016															source	Stat	s SA (2011	11
stimate. Based on a						s to a	known minic	inal	total in 2016	the	n continui	ne u	nchanged. Ch	eck:	against GIS o	ics.			200.00		(	7
	to 100% due t	•	_	acros	s all ward	s to a	Known minic	ipai	total in 2010	tne	n continuii	ng u	nchanged. Ch	eck.	against GIS p	ncs.						

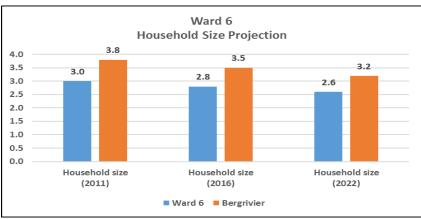
Source: StatsSA 2011



Population & Household Projections (Based on above population table. Source: StatsSA2011)



■ Ward 6 ■ Bergrivier



#### Indigent Households

The municipality currently do not have statistics available of indigent households per ward. However, approximately 25% of all households in Bergrivier Municipal Area are indigent.

#### **Population Groups**

#### Population Groups 2011

Statistics South Africa Descriptive\_Electoral\_Wards
Gender by Geography by Population group
for Person weighted

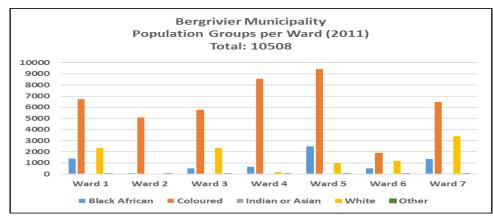
	Black African	Coloured	Indian or Asian	White	Other	Total
Western Cape	1912547	2840404	60761	915053	93969	5822734
DC1: West Coast	64110	260850	2181	61527	3098	391766
WC011: Matzikama	5705	50185	397	9968	892	67147
WC012: Cederberg	6308	37651	171	5462	175	49768
WC013: Bergrivier	7001	43915	256	10456	269	61897
Ward 1	1385	6712	51	2336	24	10507
Ward 2	67	5097	13	5	28	5209
Ward 3	511	5771	41	2345	59	8726
Ward 4	663	8540	41	175	41	9461
Ward 5	2509	9419	32	1011	44	13015
Ward 6	510	1922	24	1181	9	3646
Ward 7	1357	6455	53	3403	64	11333

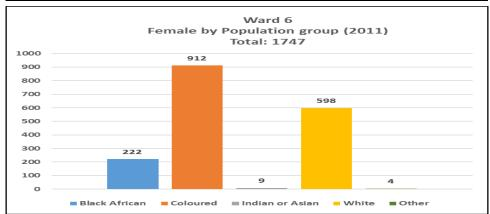
Created on 17 May 2017 Statistics South Africa: Web page: www.statssa.gov.za

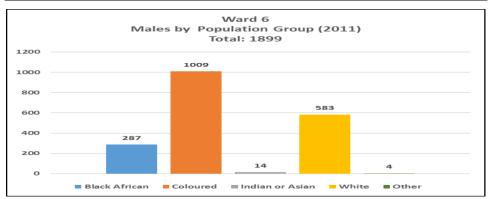
Support: info@statssa.gov.za
Copyright © 2010 Statistics South Africa. All rights reserved.

Source: StatsSA 2011

(Based on above population table. Source: StatsSA2011)







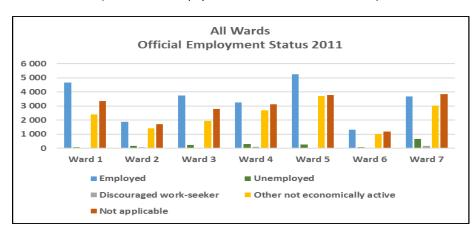
#### **Employment**

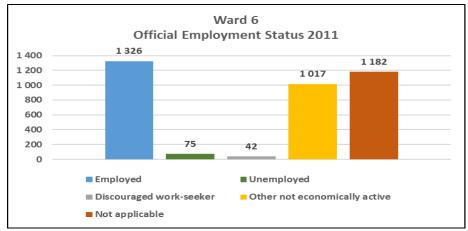
#### **Employment status**

Source: StatsSA2011

Education\_Electoral\_Wards Table 1 Geography by Official employment status Not TOTAL Employed Western Cape 1 330 518 2 010 699 552 732 122 754 1 806 033 5 822 736 34.5% 11.6% 9.5% 22.9% 31.0% 24 204 3 888 391 767 67 149 DC1: West Coast 141 117 5 526 97 632 123 288 36.0% 7.6% 6.2% 24.9% 31.5% WC011: Matzikama 35.5% 23 808 1 302 23.8% 33.1% 15 951 22 200 7.7% 5.8% 37.3% 38.4% WC012: Cederberg 18 540 2 187 657 12 477 15 909 49 770 5.7% 4 4% 25.1% 32 0% WC013: Bergrivier 23 760 462 16 185 19 758 61 896 3.5% 2.8% 26.1% 31.9% 3 351 1 719 Ward 1 4 659 54 33 54 2 406 10 503 44.4% 0.8% 0.5% 22.9% 31.9% 153 1 419 35.8% 4.0% 27.2% Ward 3 3 747 228 21 1938 2 796 8 730 42.9% 2.9% 2.6% 22.2% 32.0% 309 258 Ward 4 3 234 9 459 34.2% 28.4% Ward 5 5 265 3 699 2.2% 2.0% 30 3 762 13 014 40.5% 28.4% 28.9% Ward 6 1 326 42 1 017 Ward 7 3 666 654 165 3012 3 834 11 331 32.4% 26.6% 33.8% All cells in this table have Created on 18 May 2017 Statistics South Africa: Web page: www.statssa.gov.za Support: info@statssa.gov.za
Copyright © 2010 Statistics South Africa. All rights reserved.

(Based on above employment status table. Source: StatsSA2011)





#### 7.6.3.3Social Profile

There is currently limited information available on the indicators to determine the social-economic profile of a ward. Chapter 4 contains significant information on the social profile of Bergrivier municipal area. Information that could be obtained, include recent statistics from the local school and from the clinics:

#### **Education and Skills**

There is currently limited information available on the indicators to determine the social-economic profile of a ward. Chapter 4 contains significant information on the social profile of Bergrivier municipal area. Information that could be obtained, include recent statistics from the local school and from the clinics:

#### **Primary School Aurora**

Indicator	2014	2015	2016	2017
Number of learners	183	183	196	221
Average learner/teacher ratio	1/23	1/23	1/25	1/28
Average "dropout" rate	2%	3%	3%	0%
Drop % in FET phase	0	0	0	0
Number of primary schools	1	1	1	1
Number of secondary schools	0	0	0	0
Number of "no fee" schools	1	1	1	1
Pass rate for Senior Certificate	n/a	n/a	n/a	n/a

#### **Noordhoek Primary School**

Indicator	2014	2015	2016	2017
Number of learners	912	837	927	997
Average learner/teacher ratio	1- 40	1- 40	1- 40	1- 40
Average "dropout" rate	31	24	14	4
Drop % in FET phase	n/a	n/a	n/a	n/a
Number of primary schools	2	2	2	2
Number of secondary schools	1	1	1	1
Number of "no fee" schools	1	1	1	1
Pass rate for Senior Certificate	n/a	n/a	n/a	n/a

#### Health

Aurora clinic	2014	2015	2016	Total clients	Total tested for HIV	Total HVI positive
Headcount 5 years and older	1 231	1 322	1 266	4 422		
Headcount under 5 years	173	227	203	4 422		
Total clients accepted HCT (incl antenatal)	157	153	171		481	
Total clients tested HIV pos (incl antenatal)	2	1	5			8
Diabetes patients put on treat- ment 18 years and older - new	1	4	0			
Diabetes patients put on treatment under 18 years - new	0	0	0			

Hypertension case put on treatment under 18 years - new	0	0	1			
Hypertension case put on treatment 18 years and older - new	3	20	0			
Velddrif clinic	2014	2015	2016	Total clients	Total tested for HIV	Total HVI positive
Headcount 5 years and older	18 765	19 022	17 546	64 591		
Headcount under 5 years	3 308	3 430	2 520	64 591		
Total clients accepted HCT (incl antenatal)	2 106	2694	2 531		7 331	
Total clients tested HIV pos (incl antenatal)	36	48	49		133	133
Diabetes patients put on treatment 18 years and older - new	2	5	12			
Diabetes patients put on treatment under 18 years - new	0	1	0			
Hypertension case put on treatment under 18 years - new	0	1	0			
Hypertension case put on treatment 18 years and older - new	21	22	27			

#### 7.6.3.4Access to Municipal Services

It is important to acknowledge the distinction between bulk and reticulation infrastructure as to understand the priorities engineers at the municipality place on development. The needs of the community reflect predominantly on infrastructure such as streets, pavements, street lighting, water and sanitation on a household and street level. Whereas it is the priority of the municipality to deliver and maintain these services, the focus is also to ensure sustainable bulk infrastructure. This requires specialist knowledge and a study was done in 2016/17 by the municipality on the status of infrastructure. The following is a snapshot of the status of infrastructure in Bergrivier municipal area and the status of towns in Ward 6 can clearly be seen:

The legend of the snapshot is as follows:

- Red Upgrading needed before 2020
- Yellow Upgrading needed between 2020 and 2025
- Green Upgrading needed between 2025 and 2035

Town	Water Source	WTW	WWTW	Electricity	Storage
Piketberg	00				00
Porterville		···	<u></u>	<u></u>	
Velddrif	•		(e)		00
Eendekuil	•		•	•	
Redelinghuys	· ·	···	Septic Tanks	· ·	· ·
Aurora	•	•	Septic Tanks		C
Dwarskersbos	•			(2)	23

The following is a brief discussion on the services delivered and service levels in Dwarskersbos and Aurora collectively. As Noordhoek is part of the statistics of Velddrif, but is part of Ward 6, the statistics for Noordhoek cannot be included in these statistics: (Note: the figure for the rural areas will be incorporated once the information has been obtained and verified)

#### Access to Piped Water

Piped (tap) water inside dwelling/institution	Piped (tap) water inside yard	Piped (tap) water on community stand: distance less than 200m from dwelling/institution	Piped (tap) water on community stand: distance between 200m and 500m from dwelling/institution	Piped (tap) water on community stand: distance between 500m and 1000m (1km) from dwelling /institution	Piped (tap) water on community stand: distance greater than 1000m (1km) from dwelling/institution	No access to piped (tap) water
405	6	-	-	-	-	-

Source: StatsSA2011

#### Energy or fuel for cooking

Electricity	Gas	Paraffin	Wood	Coal	Animal dung	Solar	Other	None	Unspecified	Not applicable
509	6	-	4	-	-	-	-	-	-	-

Source: StatsSA2011

#### • Energy or fuel for lighting

Electricity	Gas	Paraffin	Candles (not a valid option)	Solar	None	Unspecified
406	-	-	3	1	-	-

Source: StatsSA2011

#### Refuse removal

Removed by local authority/private company at least once a week	Removed by local authority/private company less often	Communal refuse dump	Own refuse dump	No rubbish disposal	Other
393	-	-	13	1	3

Source: StatsSA2011

#### Source of Water

Regional/local water scheme (operated by municipality or water services provider)	e Spring	Rain water tank	Dam/pool/ stagnant water	River/stream	Water vendor	Water tanker	Other
---	----------	-----------------------	--------------------------------	--------------	-----------------	-----------------	-------

396	5	6	2	-	-	1	-	-

Source: StatsSA2011

#### Toilet facilities

None	Flush toilet (connected to sewerage system)	Flush toilet (with septic tank)	Chemical toilet	Pit toilet with ventilation (VIP)	Pit toilet without ventilation	Bucket toilet	Other
3	231	174	2	1	-	-	-

Source: StatsSA2011

# 7.6.4 INFRASTRUCTURE DEVELOPED AND/OR MUNICIPAL SERVICES DELIVERED IN WARD 6

#### 7.6.4.1 Access to Basic Services

The following services are being delivered to indigent households on a sustainable level in Ward 6

	Water			Sanitation		
Urban	RDP	Informal	Septic tanks	Flush toilets		
1 B	Basic + 6kl Water		1 1 Heffing			
	Electricity		Refuse Removal			
Limited	Limited to 20 Amp=50 Units			veek		
	>20 Amp=0					

# 7.6.4.2 Capital spend on bulk infrastructure

Bulk infrastructure	Project	2013/14	2014/15	2015/16
Water	Upgrade water infrastructure	3 200 000		
	Water infrastructure			3 000 000
	Upgrade water infrastructure		5 900 000	
Electricity	Replace conventional electricity meters with prepaid		Х	х
	Electricity Network Renewals		х	300 0001

Sanitation				14 200 000
Housing				
Roads	Reseal			
	Construction of roads			
	Pave sidewalks			
Cemeteries				
Number of burials		87	81	

# 7.6.4.3 Housing applicants

Although the municipality is only an implementation agent for housing, it is important to highlight the backlog in housing in Ward 6:

Town	Applicants 2011/12	Applicants 2012/13	Applicants 2013/14	Applicants 2014/15	Applicants 2015/16
Velddrif(including Noordhoek, Laaiplek, Port Owen)	900	827	1087	1178	1149
Aurora	100	293	183	192	171

#### 7.6.4.4 Libraries

#### Library books issued per annum

LIBRARY	2011/12	2012/13	2013/14	2014/15	2015/16
Aurora	7 795	7 464	7 466	7 272	7 064
Noordhoek	24 201	20 764	18 523	17 749	20 689
Dwarskersbos	0	0	693	4 247	5 800

# 7.6.4.5 Sport Development

The following sport facilities exist in Ward 6:

Rugby, Soccer, Athletics, Tennis, Netball, Bowls, Golf, Swimming, Bowls, Racing pigeons, Angling, Jukskei.

#### 7.6.4.6 Law enforcement

The municipality is responsible for law enforcement and the following is a summary of law enforcement in Ward 6:

- Patrols in all towns have been increased and regular road blocks and joint operations are being held with the SAPS;
- The enforcement of speed in all the areas;
- The education and mentoring of Pre School children to prepare themselves to be responsible road users in the future;
- The successful addressing and illumination of illegal squatters on Municipal open spaces;
- The signing of a contract between the SPCA and the Municipality to enhance better service delivery to address the animal needs and welfare. Regular Animal clinics are being held;
- The renewing of a contract between the SPCA and the Municipality to enhance better service delivery to address the animal needs and welfare;
- The education and mentoring of Primary and Pre-school kids to prepare themselves to be responsible road users in the future. The "Daantjie Kat" training program was presented at various schools; and
- The sustained upgrading and refreshing of the road signage and markings in all the different areas of Bergrivier Municipality.

#### 7.6.5 TOWN PLANNING

The management of planning and development within the Municipality takes place in accordance with National and Provincial legislation, combined with the Municipality's applicable by-laws and policies. The Municipality's by-laws and policies are aligned with National and Provincial directives and aim to facilitate sustainable urban and rural development within the jurisdiction area of the Municipality. Planning also includes all aspects pertaining to the management of municipal immovable property (land).

#### 7.6.5.1 Spatial Planning

The Spatial Development Framework (SDF) indicates which type of development should be allowed in the Municipality, where it should take place, and how such development should be undertaken to ensure the best possible outcomes for the Community. It is a spatial manifestation of the IDP and in terms of the legislative requirements the SDF must form an integral part of the IDP (MSA, 2000). There must therefore be alignment between the IDP and the SDF. The Municipal Council approved a new SDF on 26 February 2013 and the underlying principles throughout the SDF include the principles of spatial justice, spatial sustainability and efficiency and spatial resilience. The Bergrivier SDF strives to contribute to meet the following municipal objectives in all the Wards:

Elimination of service and housing backlogs;

- Decrease in poverty;
- Elimination of social exclusion;
- Integration of human settlements;
- Stimulation of economic growth; and
- Development of skills levels.

The SDF is to be reviewed in 2018/2019.

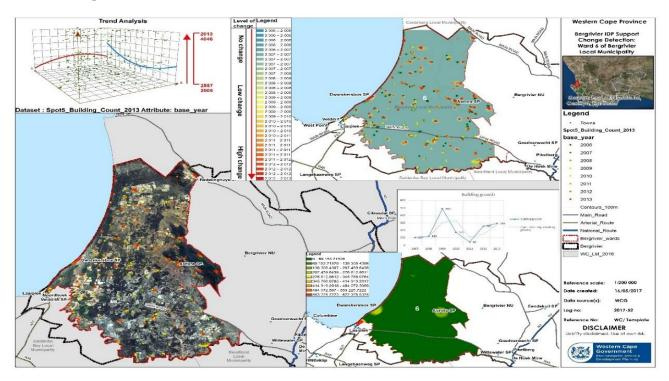
# 7.6.5.2Land Use Management

The following indicates the various planning applications which were finalised from 2012 - 16 for ward 5:

TYPE OF APPLICATION	TOWN	SUBDIVISIONS	REZONINGS	CONSENT USES	DEPARTURES	REMOVAL OF RESTRICTIONS
	Aurora	1	-	-	3	-
Planning applications received	Velddrif	6	2	3	4	5
	Dwarskersbos	1	2	3	3	2
	Aurora	1	-	-	2	-
Applications finalised/resolved	Velddrif	14	3	7	5	7
	Dwarskersbos	3	4	3	4	4
	Aurora	1	0	0	1	0
Applications outstanding	Velddrif	12	0	0	3	6
	Dwarskersbos	3	1	5	5	3

It is important (and legislatively required) to keep record of the various planning decisions made by the competent authority. By spatially depicting these decisions, a visual representation can over time be constructed, which could assist to identify trends, needs and gaps and to direct future decisions on development planning issues.

#### 7.6.5.2Change Detection



During 2016, the Department of Environmental Affairs and Development Planning embarked on a project to investigate change detection for building growth trends and hot spot analysis for Western Cape municipalities: "Detecting Building Hotspots". With rapid changes in developments occurring over huge areas within the Western Cape Province, whereby many developments taking place unnoticed and unplanned shows an alarming signal that government planned infrastructure will soon be outrun, and this threatens government service delivery. Change detection is the assessment of the same area or object over specific different periods of time by means of quantitative analysis based on geo-metric registrations, radiometric normalisation, calibration, classification of change detection schemes, change detection methods and ground truth data (Mas, 1999).

Change detection was conducted through the use of the following methodologies: Data applied in these methodologies was the Eskom Spot 5 satellite building count data, and various geo-statistical analysis techniques were used as a spatial modelling tool to interpolate surface areas using SBC, and in terms of modelling building density point pattern spatial analysis was also carried out using the same data. Trend analysis was included in this project, because it's also a very important technique to show the rate at which building growth patterns are increasing or diminishing, and in which area this is happening. The technical report for the project, dated March 2016, is available for more detailed investigation.

In Ward 6, the above map and illustrative graphs show that the denser development in the Ward can be found around Aurora and Dwarskersbos, as well as the part of Velddrif (Noordhoek) included into the Ward. This trend ito density is to be expected, as it can be assumed by observation. The "hot spots" (the level of change) in Ward 6 indicate most recent building activity (red spots) distributed over the whole Ward, but with some

concentration around Aurora and Redelinghuys, and the banks of the Berg River. Change detection within a Ward should always be viewed in context with the rest of the Municipal area and cross municipal boundaries. The study cannot predict the reason for these hot spots, but merely shows trends that decision makers should be aware of, ito significance for service delivery. In the review of the Spatial Development Framework, closer investigation of these trends can direct the recommendations for the longer term.

#### 7.6.5.3 Development Priorities

Development priorities include:

o The Precinct Plan for Velddrif, including Noordhoek (Ward 6) and the application for funding.

#### 7.6.6 LOCAL ECONOMIC DEVELOPMENT

Although the Local Economic Development Strategy is for Bergrivier as a whole, some projects will impact on Ward 6. Some of these projects include:

- \* Enhancing local mobility
- \* Informal trading The municipality provides retail trading spaces at R 100 per month amount. Lease agreements run for a period of 12 months. The purpose of these facilities is to provide traders in the informal economic sector with the opportunity to trade in the central business zones.
- \* LED Training Through the West Coast Business Development Centre, a SMME Forum was established in Piketberg and the WCBDC is also responsible for a continuous programme of small business training in all of the other towns in Bergrivier.

According to a Business Climate Survey (2014) of the West Coast District, more than 60% of businesses were within the retail, wholesale trade, catering and accommodation sectors (MERO 2016 p38). The Small Enterprise Development Agency (SEDA) has also been offering assistance within the West Coast through providing business development support for SMMEs. (MERO 2016, p38). Agri-parks are currently being developed within the West Coast District which will result in opportunities for vegetable and crayfish farmers (MERO 2016, p38).

There are also tourism opportunities within the West Coast in terms of small business offering cycling tours, opening up backpackers as well as transporting tourists to local communities to experience local life. (MERO 2016, p38). Government can assist in the development of SMMEs in the District through creating incentives for foreign store owners to form partnerships with local store owners. This will assist in decreasing the tension between locals and foreigners as well as prevent local store owners from having to shut down their businesses. (MERO 2016, p38).

Improved transportation connectivity between West Coast areas and the Saldanha Bay IDZ would provide opportunity for SMME growth in the District. The SMMEs, which are predominantly locally owned, fall into the following business types, namely engineering, construction, earth moving plant and tippers, transport and

logistics, accommodation, catering, security, manufacturing and information technology. Challenges identified for the West Coast District were the lack of funding, lack of capacity, as well as the lack of training. Despite these challenges, the West Coast Development Business Centre (WCBDC) identified that the number of developments in the West Coast District can bring about numerous opportunities for the SMMEs. Bergrivier Municipality has an agreement with the WCBD to assist in the development of SMMEs as they are there to develop and enhance SMMEs through the delivery of quality and cost competitive service (West Coast Development Business Centre, 2016).

#### 7.6.7 BERGRIVIER TOURISM

Bergrivier Tourism Organisation (BTO) - The Bergrivier Tourism Organisation (BTO) manages the tourism function on behalf of the municipality. BTO has offices in Piketberg, Velddrif, Porterville and Goedverwacht. The Municipality provides the BTO with a grant to cover for some of their operational costs during the financial years. The following activities and projects take place in ward 1 and still do on a yearly base:

- Tourism Blue Print was contracted to design a website for Bergrivier Tourism and the URL www.travelbergrivier.co.za was registered as the official website address of the new site;
- BTO attend consumer shows such as the Outdoor Show, CTT Joint Marketing, Cape Town Getaway and
  the Namibian Tourism Expo. Most of these shows involve direct engagement with the public. With the
  exception of the Namibian Tourism Expo, BTO can attend these consumer shows at very low costs as
  most of the expenses are carried by the RTO; and
- The annual Bergrivier Canoe Marathon.

#### 7.6.8 CLIMATE CHANGE AND BIODIVERSITY

The Municipality has a **Climate Change Adaption Plan** which is based on each ward in the Bergrivier area. The Municipality also highlights issues such as continued conservation of coastal, estuary and biodiversity, sustainable water management, developing the alternative energy plan, establish a PPC biomass-to-energy initiative in Piketberg and provide resilient and low carbon low income housing. The Municipality considers the management and promotion of protected areas and critical biodiversity as a socio-economic development priority. Plans and actions which has been taken includes:

- ee) Participation in the Local Action for Biodiversity Programme
- ff) Use of CBAs in spatial development planning
- gg) Conservation of the Berg River Estuary
- hh) Adopt a street tree campaign
- ii) Coastal cleaning
- jj) Cleaning of the Porterville stream

- kk) Clearing of alien vegetation
- II) The development and implementation of an Estuary and Integrated Coastal Management Plan mm) Biodiversity and training for Councillors, official and ward committee members and the municipal residents
- nn) Plans of incorporating green energy, solar geysers and energy efficiency measures in low cost housing

  Other biodiversity programmes include:
  - · Recycling in all towns and introduction composting
  - Ongoing efforts of addressing the rehabilitation of waste disposal sites
  - Plans of awareness campaigns among farmers and in public schools to increase awareness of the importance of waste minimization and recycling

#### 7.6.9 NEEDS IDENTIFIED BY WARD 6 FOR THE FOURTH GENERATION IDP

COMMUNITY DEVELOPMENTAL NEEDS IDENTIFIED AND ADDRESSED							
FINANCIAL SERVICES	CORPORATE SERVICES	TECHNICAL SERVICES	OFFICE OF THE MUNICIPAL MANAGER				
Households receive indigent grants (Can't be quantified per ward)	Indigenous sport program in Aurora	Storm water- plan for Velddrif	Golden Games				
Payment rate Noordhoek 95,09 %, Aurora 95,64 % and Dwarskersbos 100,84 %	Animal clinic visits 4 - Velddrif and 3 Aurora	"Potholes" in especially Church street	Climate change plan				
	Electronic system in libraries, shelves, com-puters, air conditioning	Weigh bridge in Velddrif	Thusong program				
	Library programme	"Landfill site" in Velddrif rehabilitated	Premises and funding needed for informal traders				
	Develop "Precinct plan"	"Recycling"	E-Centre in Noordhoek				
	Law enforcement – Patrol- ling, road blocks, preschool education, contract	Housing 107 in Noordhoek					
	Uniform zoning scheme	Electricity network renewals					
		Pavements					
		Water - boreholes in Aurora (R 320 000)					
		Roads reseal and new roads					
		Replace conventional meters with "pre-paid"					
		Sewerage Aurora (R 2,9 mil) and Velddrif (R 69 m					
COMMUNIT	COMMUNITY DEVELOPMENTAL NEEDS IDENTIFIED, BUT NOT YET ADDRESSED						
FINANCIAL SERVICES	CORPORATE SERVICES	TECHNICAL SERVICES	OFFICE OF THE MUNICIPAL MANAGER				

	Energy saving mechanisms in Dwarskersbos caravan park	Aurora speed calming	Survey of SMME's		
	BTO programme	Irrigation of parks	Youth survey		
		Storm water in Noordhoek	-		
	Improve law enforcement	and Aurora	Climate change plan		
	Disaster management	Aurora – map at entrance of town	MOU with WCBDC		
	Upgrade ablution in Dwarskersbos resort	Street lights Primrose Street	Implementation of "precinct plan"		
	Control of traffic in Dwarskersbos	Upgrade old cemetery in Noordhoek	Land for small farmers		
	"Signage" on beaches	Swimming pool in Noordhoek	"Local Drug Action Committee"		
	Regulations on fire-works in Dwarskersbos	Play park in Noordhoek inadequate	Tuk- tuks		
	Speed calming in Falken street	Beautification of Aurora			
	Public toilets (Identifying of land)	Street lights in Trewal street			
	Replace stop signs in Aurora	Awareness of recycling of waste			
		Reseal roads in Noordhoek			
		Public toilets			
		Noordhoek community hall-			
		equipment and new chairs			
		Cleaning of cemetery in Aurora			
		Control over "dumpsite" in			
		Aurora			
		Fees for dumping too high			
N	IEW COMMUNITY DEVELOPM	MENTAL NEEDS IDENTIFIED			
FINANCIAL SERVICES	CORPORATE SERVICES	TECHNICAL SERVICES	OFFICE OF THE MUNICIPAL MANAGER		
	Noordhoek - Pelican beach resort - expect info	Aurora – Lightning in Hoof street to RDP house	Noordhoek – job creation		
	Noordhoek – land for churches	Aurora – monitoring and control at landfill	Agriculture develop- ment of small farmers in Noordhoek		
	Aurora – stop signs must be replaced	Aurora - housing (Waiting lists?)	Programme for "school drop outs"		
		Aurora – Storm water channels unfinished			
		Aurora – old land fill sites need urgent attention			
		Aurora – Cement water			
		channels in Hoof street &			
		change to speed calming			
		Water security (awareness of savings)			
		Transfers of homes in Hoog			
		street			
		Noordhoek – Upgrading of			
		parking area at Noordhoek			
		school			
		Noordhoek – play park in			

Immediately   Noordhoek - Flood lights in   Neil area   Noordhoek - Flood lights in   Neil area   Noordhoek - Solar geysers   Noordhoek - I seater for geyents   Noordhoek   Noordhoek - I seater for geyents   Noordhoek   Noordhoek - I seater for geyents   Noordhoek   Noordhoek - I seater for geyents			Cleaning of Noordhoek	
Viel area   Noordhoek - benches and "walkways" at "Die mond"			-	
Noordhoek - benches and "walkways" at "Die mond"			<u> </u>	
"walkways" at "Die mond" Noordhoek - Solar geysers Rehabilitation of "rioolkanaal Watsonia/ Nerina street Noordhoek - Street lights in Roos street Noordhoek - "Vibracrete" wall in Albatros lane to stop sand Noordhoek - Fixing of "potholes" Noordhoek - Miden Watsonia str on 90 "turn and Albatros str Noordhoek - widen Watsonia str on 90 "turn and Albatros str Noordhoek - pavements Noordhoek - pavements Noordhoek - pavements Noordhoek - 1 seater for events  Beautification on entrances into Noordhoek Noordhoek - pavements Noordhoek - upgrade of road to school "mesh fencing" around Noordhoek paveward A Green park in Noordhoek Dwarskersbos - welcoming signs on both sides Dwarskersbos - welcoming signs on both sides Dwarskersbos irrigation of sport grounds - water that runs away  OTHER GOVERNMENT DEPARTMENTS  DEPARTMENT OF EDUCATION Noordhoek - amalgamation of schools - 1 primary and 1 secondary school Programme for "school drop outs"  Noordhoek - missien Dussiersbool Retirement home Housing Cousside toilets in Outside toilets in				
Noordhoek - Solar geysers   Rehabilitation of "rioolkanaal Watsonia/ Nerina street   Noordhoek - street lights in Ros street   Noordhoek - street   Noordhoek   Noordhoek - street   Noordhoek - street   Noordhoek				
Rehabilitation of "rioolkanaal_ Watsonia/ Nerina street Noordhoek - street lights in Roos street Noordhoek - "Vibracrete" wall in Albatros lane to stop sand Noordhoek - GAP housing Noordhoek - fixing of "potholes" Noordhoek - fixing of "potholes" Noordhoek - miden Watsonia str on 90*turn and Albatros str Noordhoek - miden Watsonia str on 90*turn and Albatros str Noordhoek - pavements Noordhoek - pavements Noordhoek - 1 seater for events Reautification on entrances into Noordhoek Noordhoek - upgrade of road to school "mesh fencing" around Noordhoek Roordhoek Noordhoek graveyard A Green park in Noordhoek Dwarskersbos - welcoming signs on both sides Dwarskersbos - maintenance of "boardwalks" Dwarskersbos irrigation of sport grounds - water that runs away  OTHER GOVERNMENT DEPARTMENTS  DEPARTMENT OF EDUCATION  DEPARTMENT OF EDUCATION  Noordhoek - managamation of clinic & wheelchair friendly  Extension of clinic & wheelchair friendly  Extension of clinic & wheelchair friendly  Retirement home Housing Outside toilets in Oublok to inside Noordhoek inside Noordhoek to inside Noordhoek Noordhoek to inside Noordhoek to inside Noordhoek to inside Noordhoek No				
"rioolkanaal_ Watsonia/ Nerina street Noordhoek - street lights in Roos street Noordhoek - "Vibracrete" wall in Albatros lane to stop sand Noordhoek - GAP housing Noordhoek - fixing of "potholes" Noordhoek - fixing of "potholes" Noordhoek - miden Watsonia str on 90*turn and Albatros str Noordhoek - entrance road on NW-side Noordhoek - entrance road on NW-side Noordhoek - 1 seater for events Roordhoek - 1 seater for events Roordhoek - upgrade of road to school "mesh fencing" around Noordhoek watsonia str on 90*turn and Albatros str Noordhoek - 1 seater for events Roordhoek - 1 seater for events Roordhoek - 1 seater for events Roordhoek - upgrade of road to school "mesh fencing" around Noordhoek graveyard A Green park in Noordhoek Dwarskersbos - welcoming signs on both sides Dwarskersbos - welcoming signs on both sides Dwarskersbos home owners frustrated with long period of approval of building plans Dwarskersbos home owners frustrated with long period of approval of building plans Dwarskersbos irrigation of sport grounds - water that runs away Tuns away Tuns away The Roovernment Departments  DEPARTMENT OF EDUCATION  DEPARTMENT OF HEALTH SERVICES  DEPARTMENT OF HEALTH SERVICES  DEPARTMENT OF HEALTH SERVICES  Outside toilets in Oublok to inside Noordhoek				
Nerina street   Noordhoek - street lights in Roos street   Noordhoek - "Vibracrete" wall in Albatros lane to stop sand   Noordhoek - GAP housing   Noordhoek - GAP housing   Noordhoek - fixing of "potholes"   Noordhoek - mixing of mixing of mixing of "potholes"   Noordhoek - mixing of mixi				
Noordhoek - street lights in Roos street   Noordhoek - "Vibracrete" wall in Albatros lane to stop sand   Noordhoek - GAP housing   Noordhoek - fixing of "potholes"   Noordhoek - fixing of "potholes"   Noordhoek - widen Watsonia str on 90*turn and Albatros str   Noordhoek - entrance road on NW-side   Noordhoek - entrance road on NW-side   Noordhoek - pavements   Noordhoek - pavements   Noordhoek - 1 seater for events   Reautification on entrances into Noordhoek - upgrade of road to school   "mesh fencing" around Noordhoek graveyard   A Green park in Noordhoek   Dwarskersbos - welcoming signs on both sides   Dwarskersbos - maintenance of "boardwalks"   Dwarskersbos - maintenance of "boardwalks"   Dwarskersbos - maintenance of "boardwalks"   Dwarskersbos irrigation of sport grounds - water that runs away   Dwarskersbos irrigation of sport grounds - water that runs away   Department   Depart				
Roos street   Noordhoek - "Vibracrete" wall in Albatros lane to stop sand   Noordhoek - GAP housing   Noordhoek - fixing of "potholes"   Noordhoek - fixing of "potholes"   Noordhoek - widen Watsonia str on 90 "turn and Albatros str   Noordhoek - entrance road on NW-side   Noordhoek - entrance road on NW-side   Noordhoek - pavements   Noordhoek - upgrade of road to school   "mesh fencing" around Noordhoek   Noordhoek - upgrade of road to school   "mesh fencing" around Noordhoek   Dwarskersbos - welcoming signs on both sides   Dwarskersbos - welcoming signs on both sides   Dwarskersbos - maintenance of "Doardwalks"   Dwarskersbos - maint				
wall in Albatros lane to stop sand  Noordhoek - GAP housing  Noordhoek - fixing of "potholes"  Noordhoek - widen Watsonia str on 90*turn and Albatros str  Noordhoek - le widen Watsonia str on 90*turn and Albatros str  Noordhoek - pavements  Noordhoek - seater for events  Beautification on entrances into Noordhoek Noordhoek - upgrade of road to school "mesh fencing" around Noordhoek graveyard  A Green park in Noordhoek  Dwarskersbos - welcoming signs on both sides  Dwarskersbos - mainte-nance of "boardwalks"  Dwarskersbos home owners frustrated with long period of approval of building plans  Dwarskersbos irrigation of sport grounds - water that runs away  OTHER GOVERNMENT DEPARTMENTS  DEPARTMENT OF EDUCATION  Noordhoek - amalgamation of clinic & wheelchair friendly  Retirement home  Housing  Outside toilets in Oublok to inside Noordhoek  Outside toilets in Oublok to inside			_	
Sand   Noordhoek - GAP housing   Noordhoek - Fixing of   "potholes"   Noordhoek - widen   Watsonia str on 90*turn and   Albatros str   Noordhoek - entrance road   On Nw-side   Noordhoek - pavements   Noordhoek - pavements   Noordhoek - pavements   Noordhoek - 1 seater for events   Beautification on entrances   into Noordhoek   Noordhoek - On Nw-side   Noordhoek - pavements			Noordhoek - "Vibracrete"	
Noordhoek - GAP housing   Noordhoek - fixing of "potholes"   Noordhoek - fixing of "potholes"   Noordhoek - widen   Watsonia str on 90*turn and   Albatros str   Noordhoek - entrance road   On NW-side   Noordhoek - pavements   Noordhoek - pavements   Noordhoek - pavements   Noordhoek - 1 seater for   events   Eautification on entrances   into Noordhoek   Upgrade of   road to school   "mesh fencing" around   Noordhoek   Noordhoek   Noordhoek   Noordhoek   Dwarskersbos - welcoming   signs on both sides   Dwarskersbos - maintenance of "boardwalks"   Dwarskersbos - maintenance of "boardwalks"   Dwarskersbos - maintenance of "boardwalks"   Dwarskersbos irrigation of   sport grounds - water that   runs away   OTHER GOVERNMENT DEPARTMENTS      DEPARTMENT OF   EDUCATION   DEPARTMENT DEPARTMENT SOCIAL   SERVICES   DEPARTMENT   SERVICES   DEPARTMENT   HUMAN   SETTLEMENT			wall in Albatros lane to stop	
Noordhoek - fixing of "potholes"			sand	
"potholes"  Noordhoek — widen Watsonia str on 90*turn and Albatros str  Noordhoek — entrance road on NW-side Noordhoek — pavements Noordhoek — 1 seater for events Beautification on entrances into Noordhoek — upgrade of road to school "mesh fencing" around Noordhoek graveyard A Green park in Noordhoek Dwarskersbos — welcoming signs on both sides Dwarskersbos — mainte- nance of "boardwalks" Dwarskersbos — mainte- nance of "boardwalks" Dwarskersbos home owners frustrated with long period of approval of building plans Dwarskersbos irrigation of sport grounds — water that runs away  OTHER GOVERNMENT DEPARTMENTS  DEPARTMENT OF EDUCATION  Noordhoek —amalgamation of schools — 1 primary and 1 secondary school Programme for "school drop outs"  Noordhoek — isden — widen Watsonia — widen Watsonia — water that runs away BERTILEMENT OUtside toilets in Oublok to inside Noordhoek			Noordhoek - GAP housing	
Noordhoek — widen   Watsonia str on 90*turn and   Albatros str			Noordhoek – fixing of	
Watsonia str on 90*turn and Albatros str  Noordhoek – entrance road on NW-side  Noordhoek – pavements Noordhoek – 1 seater for events  Beautification on entrances into Noordhoek – upgrade of road to school "mesh fencing" around Noordhoek graveyard A Green park in Noordhoek Dwarskersbos – welcoming signs on both sides Dwarskersbos – welcoming signs on both sides Dwarskersbos – maintenance of "boardwalks" Dwarskersbos home owners frustrated with long period of approval of building plans Dwarskersbos irrigation of sport grounds – water that runs away  OTHER GOVERNMENT DEPARTMENTS  DEPARTMENT OF EDUCATION  Noordhoek –amalgamation of schools – 1 primary and 1 secondary school  Programme for "school drop outs"  Watsonia str on 90*turn and labatroe road on Noordhoek – entrance of "boardwalks"  DEPARTMENT OF HEALTH SERVICES  DEPARTMENT OF HEALTH SERVICES  Outside toilets in Oublok to inside Noordhoek			"potholes"	
Albatros str  Noordhoek – entrance road on NW-side  Noordhoek – pavements  Noordhoek – 1 seater for events  Beautification on entrances into Noordhoek  Noordhoek – upgrade of road to school  "mesh fencing" around Noordhoek  Noordhoek graveyard  A Green park in Noordhoek  Dwarskersbos – welcoming signs on both sides  Dwarskersbos – maintenance of "boardwalks"  Dwarskersbos irrigation of sport grounds of approval of building plans  Dwarskersbos irrigation of sport grounds – water that runs away  OTHER GOVERNMENT DEPARTMENTS  DEPARTMENT OF EDUCATION  Noordhoek –amalgamation of schools –1 primary and 1 secondary school  Programme for "school drop outs"  Albatros transce road on Noordhoek — noordhoek — noordhoek —amalgamation of schools –1 primary and 1 secondary school  Programme for "school drop outs"  Albatros transce of water that more human secondary school  Programme for "school of clinic & wheelchair friendly  Noordhoek — outside toilets in Oublok to inside Noordhoek — outside toilets in Oublok to inside Noordhoek — noordhoek — outside toilets in Oublok to inside Noordhoek — outside toilets in Oublok to inside Noordhoek — noordhoek — outside toilets in Oublok to inside Noordhoek — outside toilets in Outs				
Noordhoek – entrance road on NW-side  Noordhoek – pavements  Noordhoek – 1 seater for events  Beautification on entrances into Noordhoek Noordhoek – upgrade of road to school "mesh fencing" around Noordhoek Dwarskersbos – welcoming signs on both sides Dwarskersbos – maintenance of "boardwalks" Dwarskersbos home owners frustrated with long period of approval of building plans Dwarskersbos irrigation of sport grounds – water that runs away  OTHER GOVERNMENT DEPARTMENTS  DEPARTMENT OF EDUCATION  Noordhoek – amalgamation of schools – 1 primary and 1 secondary school Programme for "school Pro			Watsonia str on 90*turn and	
On NW-side   Noordhoek – pavements   Noordhoek – 1 seater for events   Beautification on entrances into Noordhoek   Noordhoek   Noordhoek – upgrade of road to school   "mesh fencing" around Noordhoek graveyard   A Green park in Noordhoek   Dwarskersbos – welcoming signs on both sides   Dwarskersbos – maintenance of "boardwalks"   Dwarskersbos home owners frustrated with long period of approval of building plans   Dwarskersbos irrigation of sport grounds – water that runs away   OTHER GOVERNMENT DEPARTMENTS				
Noordhoek - pavements			Noordhoek – entrance road	
Noordhoek — 1 seater for events  Beautification on entrances into Noordhoek  Noordhoek — upgrade of road to school  "mesh fencing" around Noordhoek graveyard  A Green park in Noordhoek  Dwarskersbos — welcoming signs on both sides  Dwarskersbos — maintenance of "boardwalks"  Dwarskersbos home owners frustrated with long period of approval of building plans  Dwarskersbos irrigation of sport grounds — water that runs away  OTHER GOVERNMENT DEPARTMENTS  DEPARTMENT OF EDUCATION  Noordhoek —amalgamation of schools —1 primary and 1 secondary school  Programme for "school drop outs"  Noordhoek — "school drop outs"  Noordhoek — Outside toilets in Oublok to inside Noordhoek  Outside toilets in Oublok to inside Noordhoek				
events  Beautification on entrances into Noordhoek  Noordhoek — upgrade of road to school  "mesh fencing" around Noordhoek  Dwarskersbos — welcoming signs on both sides  Dwarskersbos — maintenance of "boardwalks"  Dwarskersbos home owners frustrated with long period of approval of building plans  Dwarskersbos irrigation of sport grounds — water that runs away  OTHER GOVERNMENT DEPARTMENTS  DEPARTMENT OF EDUCATION  Noordhoek —amalgamation of schools —1 primary and 1 secondary school  Programme for "school drop outs"  Beautification on entrances into Noordhoek  Noordhoek — Programme for "school drop outs"  Beautification on entrances into Noordhoek  Noordhoek — Programme for "school drop outs"  Beautification on entrances into Noordhoek  Noordhoek — Programme for "school drop outs"  Beautification on entrances into Noordhoek  Noordhoek — Programe for "school drop outs"  Beautification on entrances into Noordhoek  Noordhoek — Programe for "school drop outs"  Beautification on entrances into Noordhoek  Noordhoek — Programe for "school drop outs"			·	
Beautification on entrances into Noordhoek  Noordhoek — upgrade of road to school  "mesh fencing" around Noordhoek  A Green park in Noordhoek  Dwarskersbos — welcoming signs on both sides  Dwarskersbos — maintenance of "boardwalks"  Dwarskersbos home owners frustrated with long period of approval of building plans  Dwarskersbos irrigation of sport grounds — water that runs away  OTHER GOVERNMENT DEPARTMENTS  DEPARTMENT OF EDUCATION  Noordhoek —amalgamation of schools —1 primary and 1 secondary school  Programme for "school drop outs"  Beautification on entrances into Noordhoek  Noordhoek — upgrade of road to school  Dwarskersbos in Noordhoek  Dwarskersbos — maintenance of "boardwalks"  Dwarskersbos home owners frustrated with long period of approval of building plans  Dwarskersbos irrigation of sport grounds — water that runs away  DEPARTMENT OF SETTLEMENT  HUMAN SETTLEMENT  HOUSING  Outside toilets in Oublok to inside Noordhoek			Noordhoek – 1 seater for	
into Noordhoek  Noordhoek — upgrade of road to school  "mesh fencing" around Noordhoek  A Green park in Noordhoek  Dwarskersbos — welcoming signs on both sides  Dwarskersbos — maintenance of "boardwalks"  Dwarskersbos home owners frustrated with long period of approval of building plans  Dwarskersbos irrigation of sport grounds — water that runs away  OTHER GOVERNMENT DEPARTMENTS  DEPARTMENT OF EDUCATION  Noordhoek — amalgamation of schools — 1 primary and 1 secondary school  Programme for "school drop outs"  A Green park in Noordhoek  Dwarskersbos — welcoming signs on both sides  Dwarskersbos — maintenance of "boardwalks"  Dwarskersbos home owners frustrated with long period of approval of building plans  Dwarskersbos irrigation of sport grounds — water that runs away  DTHER GOVERNMENT DEPARTMENTS  DEPARTMENT OF HEALTH  SERVICES  DEPARTMENT HUMAN SETTLEMENT  HOUSING  Outside toilets in Oublok to inside Noordhoek  Noordhoek — inside Noordhoek				
Noordhoek — upgrade of road to school  "mesh fencing" around Noordhoek graveyard  A Green park in Noordhoek  Dwarskersbos — welcoming signs on both sides  Dwarskersbos — maintenance of "boardwalks"  Dwarskersbos home owners frustrated with long period of approval of building plans  Dwarskersbos irrigation of sport grounds — water that runs away  OTHER GOVERNMENT DEPARTMENTS  DEPARTMENT OF EDUCATION  Noordhoek —amalgamation of schools — 1 primary and 1 secondary school  Programme for "school drop outs"  Noordhoek — "school drop outs"  Noordhoek — "school drop outs"  Noordhoek — "school drop outs"				
road to school  "mesh fencing" around Noordhoek graveyard  A Green park in Noordhoek Dwarskersbos - welcoming signs on both sides  Dwarskersbos - maintenance of "boardwalks"  Dwarskersbos home owners frustrated with long period of approval of building plans  Dwarskersbos irrigation of sport grounds - water that runs away  OTHER GOVERNMENT DEPARTMENTS  DEPARTMENT OF EDUCATION  Noordhoek -amalgamation of schools - 1 primary and 1 secondary school  Programme for "school drop outs"  Retirement home  Outside toilets in Oublok to inside Noordhoek  Noordhoek  Outside toilets in Oublok to inside Noordhoek				
"mesh fencing" around Noordhoek graveyard  A Green park in Noordhoek  Dwarskersbos — welcoming signs on both sides  Dwarskersbos — maintenance of "boardwalks"  Dwarskersbos home owners frustrated with long period of approval of building plans  Dwarskersbos irrigation of sport grounds — water that runs away  OTHER GOVERNMENT DEPARTMENTS  DEPARTMENT OF EDUCATION  Noordhoek —amalgamation of schools — 1 primary and 1 secondary school  Programme for "school drop outs"  Programme for "school drop outs"  "mesh fencing" around Noordhoek  Dwarskersbos — welcoming signs on both sides  Dwarskersbos — maintenance of "boardwalks"  Dwarskersbos irrigation of sport grounds — water that runs away  DEPARTMENT OF BEALTH  DEPARTMENT SOCIAL SERVICES  SETTLEMENT  HOUSING  Outside toilets in Oublok to inside Noordhoek				
Noordhoek graveyard				
A Green park in Noordhoek  Dwarskersbos — welcoming signs on both sides  Dwarskersbos — maintenance of "boardwalks"  Dwarskersbos home owners frustrated with long period of approval of building plans  Dwarskersbos irrigation of sport grounds — water that runs away  OTHER GOVERNMENT DEPARTMENTS  DEPARTMENT OF EDUCATION  DEPARTMENT OF HEALTH  SERVICES  Extension of clinic & wheelchair friendly  Extension of clinic & wheelchair friendly  Programme for "school drop outs"  A Green park in Noordhoek  Dwarskersbos — water that runs away  Dwarskersbos irrigation of sport grounds — water that runs away  DEPARTMENT OF HEALTH  SERVICES  DEPARTMENT HUMAN SETTLEMENT  Housing  Outside toilets in Oublok to inside Noordhoek				
Dwarskersbos – welcoming signs on both sides  Dwarskersbos – maintenance of "boardwalks"  Dwarskersbos home owners frustrated with long period of approval of building plans  Dwarskersbos irrigation of sport grounds – water that runs away  OTHER GOVERNMENT DEPARTMENTS  DEPARTMENT OF EDUCATION  DEPARTMENT OF HEALTH SERVICES  DEPARTMENT SOCIAL SERVICES  DEPARTMENT HUMAN SETTLEMENT  Noordhoek –amalgamation of schools – 1 primary and 1 secondary school  Programme for "school drop outs"  Dwarskersbos – maintenance of "boardwalks"  Dwarskersbos home owners frustrated with long period of approved of approve			i	
Signs on both sides			•	
Dwarskersbos – maintenance of "boardwalks"  Dwarskersbos home owners frustrated with long period of approval of building plans  Dwarskersbos irrigation of sport grounds – water that runs away  OTHER GOVERNMENT DEPARTMENTS  DEPARTMENT OF EDUCATION  DEPARTMENT OF HEALTH  DEPARTMENT SOCIAL SERVICES  DEPARTMENT HUMAN SETTLEMENT  Noordhoek –amalgamation of schools – 1 primary and 1 secondary school  Programme for "school drop outs"  Dwarskersbos – maintenance of "boardwalks"  Dwarskersbos home owners frustrated with long period of approval of building plans  Dwarskersbos irrigation of sport grounds – water that runs away  DEPARTMENT SOCIAL SERVICES  DEPARTMENT HUMAN SETTLEMENT  Housing  Outside toilets in Oublok to inside Noordhoek				
nance of "boardwalks"  Dwarskersbos home owners frustrated with long period of approval of building plans  Dwarskersbos irrigation of sport grounds – water that runs away  OTHER GOVERNMENT DEPARTMENTS  DEPARTMENT OF EDUCATION  DEPARTMENT OF HEALTH  SERVICES  DEPARTMENT SOCIAL SERVICES  DEPARTMENT SOCIAL SERVICES  Retirement home  Housing  Outside toilets in Oublok to inside Noordhoek  Noordhoek				
Dwarskersbos home owners frustrated with long period of approval of building plans  Dwarskersbos irrigation of sport grounds – water that runs away  OTHER GOVERNMENT DEPARTMENTS  DEPARTMENT OF EDUCATION  Noordhoek –amalgamation of schools – 1 primary and 1 secondary school  Programme for "school drop outs"  Dwarskersbos home owners frustrated with long period of approval of building plans  Dwarskersbos irrigation of sport grounds – water that runs away  DEPARTMENT OF HEALTH  DEPARTMENT SOCIAL SERVICES  DEPARTMENT SOCIAL HUMAN SETTLEMENT  Housing  Outside toilets in Oublok to inside Noordhoek				
frustrated with long period of approval of building plans  Dwarskersbos irrigation of sport grounds – water that runs away  OTHER GOVERNMENT DEPARTMENTS  DEPARTMENT OF EDUCATION  Noordhoek –amalgamation of schools – 1 primary and 1 secondary school  Programme for "school drop outs"  frustrated with long period of approval of building plans  Dwarskersbos irrigation of sport grounds – water that runs away  DEPARTMENT DEPARTMENT SOCIAL SERVICES  DEPARTMENT SOCIAL SERVICES  Retirement home  Outside toilets in Oublok to inside Noordhoek				
OTHER GOVERNMENT DEPARTMENTS  DEPARTMENT OF EDUCATION  Noordhoek –amalgamation of schools – 1 primary and 1 secondary school  Programme for "school drop outs"  OTHER GOVERNMENT DEPARTMENT SOCIAL SERVICES  DEPARTMENT OF HEALTH SERVICES  DEPARTMENT SOCIAL SERVICES  Retirement home  Outside toilets in Oublok to inside Noordhoek				
Dwarskersbos irrigation of sport grounds – water that runs away  OTHER GOVERNMENT DEPARTMENTS  DEPARTMENT OF EDUCATION  DEPARTMENT OF HEALTH SERVICES  DEPARTMENT SOCIAL SERVICES  DEPARTMENT HUMAN SETTLEMENT  Noordhoek –amalgamation of schools – 1 primary and 1 secondary school  Programme for "school drop outs"  DEPARTMENT SOCIAL SERVICES  Retirement home  Outside toilets in Oublok to inside Noordhoek				
Sport grounds – water that runs away  OTHER GOVERNMENT DEPARTMENTS  DEPARTMENT OF EDUCATION  Noordhoek –amalgamation of schools – 1 primary and 1 secondary school  Programme for "school drop outs"  DEPARTMENT OF HEALTH SERVICES  DEPARTMENT SOCIAL SERVICES  Retirement home  Outside toilets in Oublok to inside Noordhoek				
Truns away  OTHER GOVERNMENT DEPARTMENTS  DEPARTMENT OF EDUCATION  Noordhoek -amalgamation of schools - 1 primary and 1 secondary school  Programme for "school drop outs"  DEPARTMENT OF HEALTH SERVICES  DEPARTMENT SOCIAL SERVICES  DEPARTMENT HUMAN SETTLEMENT  Retirement home  Outside toilets in Oublok to inside Noordhoek			_	
DEPARTMENT OF EDUCATION    DEPARTMENT OF HEALTH   DEPARTMENT SOCIAL SERVICES   DEPARTMENT HUMAN SETTLEMENT			1 -	
DEPARTMENT OF EDUCATION  Noordhoek –amalgamation of schools – 1 primary and 1 secondary school  Programme for "school drop outs"  DEPARTMENT OF HEALTH SERVICES  DEPARTMENT SOCIAL SERVICES  Retirement home  Housing  Outside toilets in Oublok to inside Noordhoek		OTHER GOVERNMEN		
DEPARTMENT OF EDUCATION   DEPARTMENT OF HEALTH   SERVICES   SETTLEMENT	DEDA DENACATE OF			DEPARTMENT
Noordhoek –amalgamation of schools – 1 primary and 1 secondary school  Programme for "school drop outs"  Extension of clinic & wheelchair friendly  Extension of clinic & wheelchair friendly  Retirement home  Outside toilets in Oublok to inside Noordhoek		DEPARTMENT OF HEALTH		
Noordhoek –amalgamation of schools – 1 primary and 1 secondary school  Programme for "school drop outs"  Extension of clinic & wheelchair friendly  Retirement home  Outside toilets in Oublok to inside Noordhoek	EDUCATION		SERVICES	
of schools – 1 primary and 1 secondary school  Programme for "school drop outs"  Retirement home  Housing  Outside toilets in Oublok to inside Noordhoek	Noordhoek –amalgamation	Fisherston C III C		
secondary school  Programme for "school drop outs"  Outside toilets in Oublok to inside Noordhoek			Retirement home	Housing
Programme for "school drop outs"  Oublok to inside Noordhoek		wheelchair triendly		
drop outs"  Oublok to Inside Noordhoek	Programme for "school			Outside toilets in
Noordnoek				
Xhosa primary school	u. op outs			Noordhoek
, <b></b>	Xhosa primary school			
	, , , , , , , , , , , , , , , , , , ,			

# 7.6.10 BUDGET & CAPITAL PROGRAMME: 2017/18 - 2019/2020

This section outlines the budgetary provision for Ward 6. It should be noted that a single amount is being budgeted for the development of streets, pavements and street lights. Once the budget has been approved in May 2017, the Directorate Technical Services will develop an annual programme for pavements, streets and street lights in each ward. This draft programme will be communicated with the ward committees as to ensure that the needs as expressed by the community on where these infrastructure needs to be developed, are aligned. This programme will then be worked into the ward plan.

The following is the capital programme for Ward 6:

Capital Items	Description	2017/18 2018/19		2018/19	2019/20		
Bulk Infrastructure							
Water	Programme to be finalised after approval of budget						
Waste Water	Programme to be finalised after approval of budget	f					
Electricity	Programme to be finalised after approval of budget						
Roads	Construction of roads at RDP houses		300 000	350 000	300 000		
Pavements	Programme to be finalised after approval of budget						
Housing	Low cost housing			2 631 579	4 385 965		
Storm water	Programme to be finalised after approval of budget						
Community facilities (Halls)	Programme to be finalised after approval of budget						
Maintenance of infrastr	Maintenance of infrastructure						
Water	Purchase new borehole pumps		50 000	50 000	50 000		
Water	Borehole for irrigation	50 000 300 000					
Water	Refurbish boreholes (Rooigat)				150 000		

Roads	Programme to be finalised after approval of budget			
Pavements	Cement ditches in Aurora	40 000	40 000	40 000
Street Lights	Programme to be finalised after approval of budget			
Refuse removal	Refuse collection point		1 650 000	1 800 000
Cemeteries	Programme to be finalised after approval of budget			
Community facilities	Furniture and equipment-Holiday resorts	100 000	100 000	
Community facilities	Upgrading of ablution blocks at resorts	210 000	270 000	
Community facilities	Replace kitchen cupboards of chalets at beach	100 000		
Community facilities	Sound system for beach resorts		15 000	
Community facilities	Entrances gates/booms for beach resorts		120 000	
Pump station	Replacing screens for pump stations	50 000	50 000	50 000
Pump station	Replacing rising mains in pump stations	100 000	150 000	200 000
Job creation: EPWP and	CWP			
EPWP: Infrastructure	Repair water leakages at HOP Households	40 000		
EPWP: Waste Management	Street cleaning	70 000		
EPWP: Waste Management	Refuse Pickers	65 000		
EPWP: Community Safety	Traffic and Law Enforcement - Full amount for Bergrivier Municipality	180 000		
EPWP: Community Safety	Fire Services and Disaster Management	159 000		
Libraries and Museums				

Libraries	Normal operating cost				
Museum	Grant		23 820		
Sport facilities					
Programme to be finalised	l after approval of budget				
Law Enforcement					
Programme to be finalised af	ter approval of budget				
Social and Youth Develo	pment				
Youth Café					
Ward projects					
Grade 12 project	Grade 12 project linked to Youth Cafe				
Reducing alien	Reducing alien vegetation in Dwarskersbos		42,000		
vegetation			43 000		
Identification of workers	Identification of workers/contractors in Dwarskersbos				
Department of Transpo	rt		1		1
De Hoek/Aurora/					
Versveld					
Redelinghuys/Aurora	Regravel				
Department of Education	on				
None					
Department of Health					
Velddrif clinic	Velddrif clinic				
Department of Social Se	ervices				
None					
<del></del>	<del></del>				

#### 7.6.7 EMERGENCY NUMBERS AND OTHER CONTACT DETAILS

WARD 6 Councillor Audrey Small

Cell 081 073 9918, email smalls@bergmun.org.za,

Office 022 913 1390

SAPS Laaiplek 022 783 8022

Ambulance Vredenburg 022 713 4590

Velddrif Clinic 022 783 0971

Aurora Clinic 022 952 1800

Fire Department 083 272 4129/10177

Municipality Aurora office 022 952 1720

Municipality Velddrif office 022 783 1112

Counselling office


Dept of Social Services - Aurora 022 913 1156 or SAPS

Schools –Aurora High School 022 952 1660

Noordhoek Primary School 022 783 0481

EMERGENCY 10177

#### PART III: CHAPTER 7 – WARD PLANS – WARD 7





#### 7.7.1 PURPOSE OF WARD PLAN

The Fourth Generation IDP (Chapter 4) has significant updated information on the demographic profile of the Bergrivier municipal area. This information forms the baseline to make informed decisions on the future of Bergrivier and therefore defining the vision. One of the most serious constraints currently in the drafting of an IDP is the lack of detailed information on a ward level. Most of the new information obtained, is only available on a municipal level. The problem is further exacerbated by the fact that ward boundaries are political boundaries and could potentially (and did, in preparation for the 2016 elections) change every 5 years.

For these reasons, the baseline information of ward plans will be the baseline information of the relevant local communities and rural areas. This information may at the time of approving the Fourth Generation IDP not be complete and will be updated continuously during the term of the IDP. A survey is currently in the final phase of completion and will enable the municipality to determine the estimated number of people and households in each ward. This will contribute to the development of a more reliable demographic profile for each ward.

However, to ensure a comparative analysis, the 2011-statistics (StatsSA) will form the base of an exercise to determine an estimated, projected demographic profile. The study undertaken by the Department of Agriculture in 2016 on households in the rural areas, will also be incorporated into a complete profile. It is therefore important to note that the ward plan is a collective of information of settlements/towns in the ward and the rural areas. The purpose of the ward plan is not to provide additional information to the situational analysis as contained in Chapter 4 of the IDP, but rather to:

- empower ward councillors and their ward committees with a tool to understand the ward;
- strategically plan the future of the wards, and
- monitor progress being made.

For the aforementioned purposes, the ward plans contain:

- A profile of the ward committee members with contact details;
- A brief demographic profile of the ward;
- A brief profile on the status quo of infrastructure of the ward;
- The needs identified by the community during the Third Generation IDP (that has not been completed due to budgetary constraints) and the needs identified in preparation of the Fourth Generation IDP;
- The provision in the capital budget for the ward for the 2017/18, 2018/19 and 2019/20 medium term budgetary framework; and
- Emergency and other important information for the residents in the ward.

Any changes to the ward plans during the year will therefore only affect the refinement of the demographic profile of towns/settlements and not any of the core elements of the IDP, including the vision, strategic goals and objectives, needs identified by the community and the budget provision for the ward.

# 7.7.2 WARD COMMITTEE MEMBERS

Alderlady Sandra	Michael Lourens	Astrid Dunn	Huibrecht van der Merwe- Bonnet	Abraham Lambrechts
Crafford	Youth and child	Women	Safety	Sport & Culture
Ward Councillor	development	Contact details:	Contact details:	Contact details:
Contact Details:	Contact details:	084 427 8508	082 678 9073	082 450 5053
083 274 0641	073 317 6556	E-mail	E-mail	E-mail
E-mail		astriddunn5@gmail.com	bettiefdsa@gmail.com	herman@dievishuis.co.za
craffords@bergmun.org.za				
Chris van Niekerk	Charlotte Orlam- Talmakkies	Sophie Adams	Nico Vermeulen	James Andrews
Business	Education and Training	Aged and Charity	Health and Disables	Agriculture
Contact Details:	Contact Details:	Contact Details:	Contact Details:	Contact Details:
082 944 8846	073 594 1773	063 429 8828	083 658 4056	083 658 3866
E-mail	E-mail		E-mail	E-mail
chrisvn@afrihost.co.za	charlotorlam@gmail.com		dr.nico@mweb.co.za	jamesa@amawandlep.co.za
HR de Bruin	Graeme Clemitson	Fanie Joubert		
Religion Contact Details:	Environmental Contact Details:	Tax Payers Contact Details:		
082 460 110	064 872 2940	073 073 6559		

#### 7.7.3 PROFILE OF WARD 7

#### 7.7.3.1Geographical Description of Ward 7

Watd 7 is predominantly urban coastal settlement and comprises Velddrif which includes Port Owen and Laaiplek.

Velddrif is a coastal town which functions as a focal point for the fishing industry. The meandering Berg River reflects the tranquillity of this fishing village. A birder's mecca, wader hotspot and fishermen, bokkoms and beaches, this is what life is all about. Before the Carinus Bridge was built over the Bergrivier a 'pont' operated at this spot which was an ideal place for crossing the "drif in die veld' hence Velddrif. Cerebos has many salt pans here which attract wide a variety of birdlife such as Greater and Lesser Flamingos, Great White Pelicans, Chestnut Banded

#### Area of Ward 7:

#### Velddrif which includes Port Owen and Laaiplek

"Peace, silence, tranquillity and lots of space to explore are only some of the terms to describe the beautiful West Coast. And if you throw in the Carinus Bridge, bokkoms, flamingos, fisherfolk and stunning long pristine beaches, then you know you're in Velddrif!"

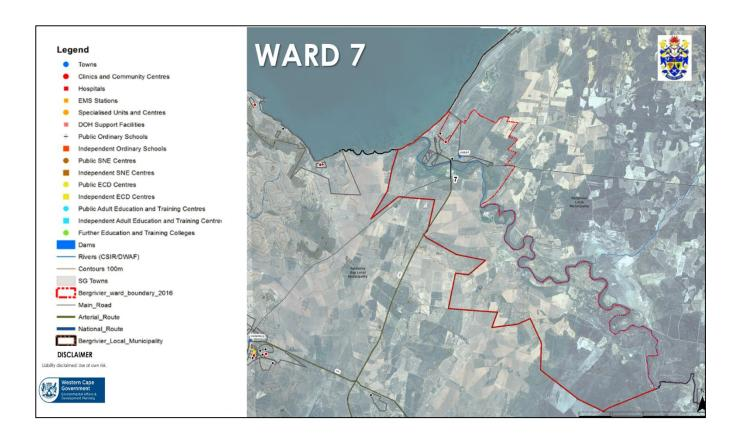
http://www.savenues.com/attractionswc/velddrif.php

Plovers, to name but a few and in October one may have a rare opportunity to see a Red Necked Phalarope. Swartjiesbaai offers an ardent birder larks, maybe a Fish Eagle, Pied Kingfishers, Avocets, along with Black Winged Stilts. If you find yourself at the Carinus Bridge in the middle of July you will see the end of the Bergrivier Canoe Marathon. This event takes place over 4 days starting in Paarl and ending at the Carinus Bridge. The first Berg River Canoe Marathon was held in 1962 and has gained a reputation for being one of the toughest courses in the world, also being the longest in South Africa. As we carry on upstream we pass the bird hide and arrive at 'Bokkom Laan' where bokkoms (dried fish) are made in the same traditional way which dates back more than 300 years. The local fishers are only too happy to share the process with the visitor if asked. A meal at one of the eateries along here is a must.

Port Owen, situated on the banks of the marina and its striking canals, gives opportunity for sailing, due to its sheltered nature and orientation to the prevailing summer wind as it gives access to both the river and the sea.

The harbour at Laaiplek is home to one of two dry docks in South Africa where wooden hulled fishing boats are maintained and refurbished. The harbour is also a buzz with light industries, eateries and curio shops.

The following is a demarcation map of Ward 7:



# 7.7.3.2Demographic Profile

The following is the demographic profile of Ward 7 based on a variety of sources, including the Community Survey of 2016, MERO 2015 and the survey conducted by the municipality in collaboration with the West Coast District Municipality, StatsSA and Provincial Treasury as at March 2017. Note that not all information is available per ward, and in the case of population statistics, it should be noted that the 2011 StatsSA statistics are based on the previous ward boundaries.

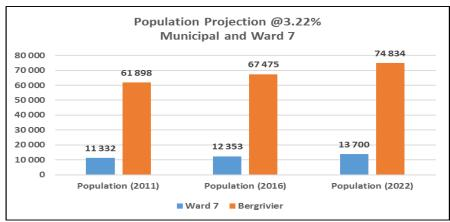
Population & Household

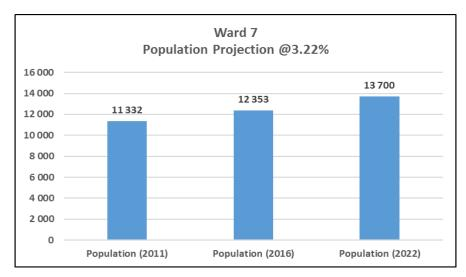
Population & Household projections

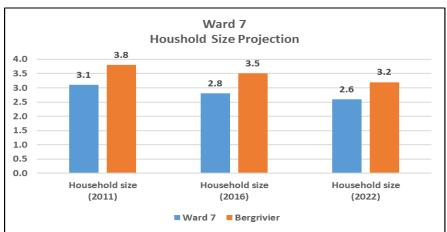
		20	11 Actual			IJ	201	.6 A	Actual / Esti	mat	e	IJ	2022 Estimate					Actual / Estimate				
	Population (2011)		Households (2011)		Househok size (2011)	•	Population (2016)		Households (2016)		Household size (2016)		Population (2022)		Households (2022)		Household size (2022)		pop. growth 2011-2016 per year	•	hh. growth 2011-2016 per year	5
Western Cape (WC)	5 822 734		1 634 000		3.6		6 279 730		1 933 876		3.2		6 875 714		2 367 230		2.9		1.52%		3.43%	
West Coast DM	391 766		106 780		3.7		436 403		129 862		3.4		496 731		164 238		3.0		2.18%		3.99%	
Bergrivier	61 897	a.	16 275	a.	3.8	a.	67 474	a.	19 072	a.	3.5	a.	74 834	a.	23 070	a.	3.2	a.	1.74%	a.	3.22%	
ward 1	10 508	a.	2 676	a.	3.9	a.	11 455	€.	3 136	e.	3.7	e.	12 704	e.	3 793	æ.	3.3	e.	1.74%	e.	3.22%	
ward 2	5 210	a.	1 238		4.2	a.	5 679			æ.	3.9	e.	6 299		1 755		3.6	€.	1.74%	e.	3.22%	
ward 3	8 727	a.	2 480		3.5	a.	9 513			æ.	3.3	æ.	10 551	_	3 5 1 5	_	3.0	€.	1.74%	€.	3.22%	
ward 4	9 460	a.	1 975	σ.	4.8	a.	10 312			æ.	4.5	e.	11 437		2 800		4.1	€.	1.74%	€.	3.22%	
ward 5	13 015	a.	2 988	a.	4.4	a.	14 188	e.	3 502	æ.	4.1	e.	15 735	e.	4 2 3 6		3.7	e.	1.74%	e.	3.22%	
ward 6	3 646	a.	1 212	a.	3.0	a.	3 975	e.	1 420	æ.	2.8	e.	4 408	e.	1718	e.	2.6	e.	1.74%	e.	3.22%	
ward 7	11 332	a.	3 705	a.	3.1	a.	12 353	e.	4 342	œ.	2.8	e.	13 700	e.	5 252	€.	2.6	€.	1.74%	e.	3.22%	
	61 898	a.	16 274	a.	3.8	a.	67 475	a.	19 071	G.	3.5	a.	74 835	α.	23 069	a.	3.2	a.	1.74%	a.	3.22%	
otes:						-	0, 4,5	_	23072		-	-	14033		23 003	_	3.2					
Actual data from C																_			source:	Stat	s SA (2011	1
Estimate, Based or	n assumed equa	pro-	rata growth	acro	ss all ward	s to a	known minic	ipal	total in 2016	ther	continuir	ig ur	ichanged. Ch	eck:	against GIS p	ics.						

# Population & Household Projections

Based on above population table. Source: StatsSA2011)







# Indigent Households

The municipality currently do not have statistics available of indigent households per ward. However, approximately 25% of all households in Bergrivier Municipal Area are indigent.

# **Population Groups**

# Population Groups 2011

Statistics South Africa
Descriptive\_Electoral\_Wards
Gender by Geography by Population group
for Person weighted

	Black African	Coloured	Indian or Asian	White	Other	Total
Western Cape	1912547	2840404	60761	915053	93969	5822734
DC1: West Coast	64110	260850	2181	61527	3098	391766
WC011: Matzikama	5705	50185	397	9968	892	67147
WC012: Cederberg	6308	37651	171	5462	175	49768
WC013: Bergrivier	7001	43915	256	10456	269	61897
Ward 1	1385	6712	51	2336	24	10507
Ward 2	67	5097	13	5	28	5209
Ward 3	511	5771	41	2345	59	8726
Ward 4	663	8540	41	175	41	9461
Ward 5	2509	9419	32	1011	44	13015
Ward 6	510	1922	24	1181	9	3646
Ward 7	1357	6455	53	3403	64	11333

Created on 17 May 2017

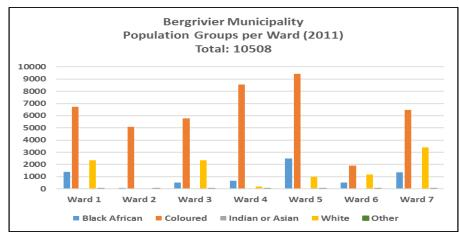
Statistics South Africa: Web page: www.statssa.gov.za

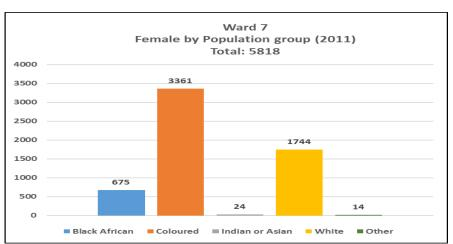
Support: info@statssa.gov.za

Copyright © 2010 Statistics South Africa. All rights reserved.

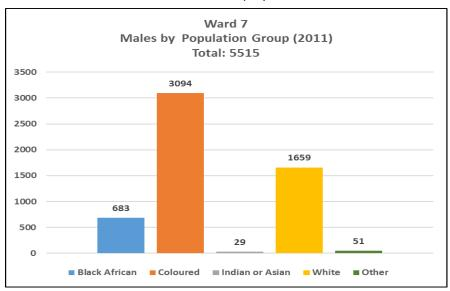
StatsSA 2011

(Based on above population table. Source: StatsSA2011)





# **Employment**



# Employment status

Statistics South Africa

Education\_Electoral\_Wards

Table 1

Geography by Official employment status

for Person weighted

	Employed	Unemployed	Discouraged work-seeker	Other not economically active	Not applicable	TOTAL	employed %	unemployed broad %	unemployed narrow %	Other not economically active	Not applicable
Western Cape	2 010 699	552 732	122 754	1 330 518	1 806 033	5 822 736	34.5%	11.6%	9.5%	22.9%	31.0%
DC1: West Coast	141 117	24 204	5 526	97 632	123 288	391 767	36.0%	7.6%	6.2%	24.9%	31.5%
WC011: Matzikama	23 808	3 888	1 302	15 951	22 200	67 149	35.5%	7.7%	5.8%	23.8%	33.1%
WC012: Cederberg	18 540	2 187	657	12 477	15 909	49 770	37.3%	5.7%	4.4%	25.1%	32.0%
WC013: Bergrivier	23 760	1731	462	16 185	19 758	61 896	38.4%	3.5%	2.8%	26.1%	31.9%
Ward 1	4 659	54	33	2 406	3 351	10 503	44.4%	0.8%	0.5%	22.9%	31.9%
Ward 2	1 863	153	54	1 419	1719	5 208	35.8%	4.0%	2.9%	27.2%	33.0%
Ward 3	3 747	228	21	1 938	2 796	8 730	42.9%	2.9%	2.6%	22.2%	32.0%
Ward 4	3 234	309	111	2 688	3 117	9 459	34.2%	4.4%	3.3%	28.4%	33.0%
Ward 5	5 265	258	30	3 699	3 762	13 014	40.5%	2.2%	2.0%	28.4%	28.9%
Ward 6	1 326	75	42	1 017	1 182	3 642	36.4%	3.2%	2.1%	27.9%	32.5%
Ward 7	3 666	654	165	3012	3 834	11 331	32.4%	7.2%	5.8%	26.6%	33.8%

All cells in this table have been randomly rounded to base 3  $\,$ 

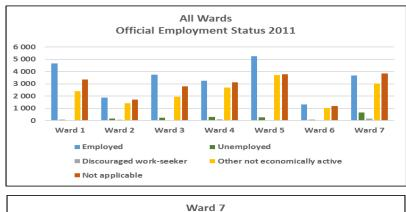
Created on 18 May 2017

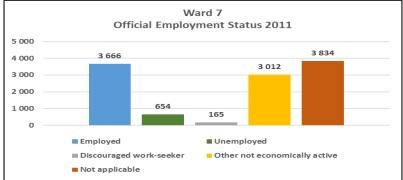
Statistics South Africa: Web page: www.statssa.gov.za

Support: info@statssa.gov.za

Copyright  $\ensuremath{ \odot}$  2010 Statistics South Africa. All rights reserved.

Source: StatsSA2011
(Based on above employment status table. Source: StatsSA2011)





## 7.7.3.3Social Profile

There is currently limited information available on the indicators to determine the social-economic profile of a ward. Chapter 4 contains significant information on the social profile of Bergrivier municipal area. Information that could be obtained, include recent statistics from the local school and from the clinics:

# **Education and Skills**

# Velddrif High School

Indicator	2014	2015	2016	2017
Number of learners	419	404	424	466
Average learner/teacher ratio	1/29.2	1/28.8	1/30.2	1/33.2
Average "dropout" rate	n/a	n/a	n/a	n/a
Drop % in FET fase	0%	1%	2%	0%
Number of primary schools	0	0	0	0
Number of secondary schools	1	1	1	1
Number of "no fee" schools	n/a	n/a	n/a	n/a
Pass rate for Senior Certificate	100%	96%	100%	-

## Health

Velddrif clinic	2014	2015	2016	Total clients	Total tested for HIV	Total HVI positive
Headcount 5 years and older	18 765	19 022	17 546	64 591		

Headcount under 5 years	3 308	3 430	2 520		
Total clients accepted HCT (incl antenatal)	2 106	2694	2 531	7 331	
Total clients tested HIV pos (incl antenatal)	36	48	49	133	133
Diabetes patients put on treatment 18 years and older - new	2	5	12		
Diabetes patients put on treatment under 18 years - new	0	1	0		
Hypertension case put on treatment under 18 years - new	0	1	0		
Hypertension case put on treat- ment 18 years and older - new	21	22	27		

# 7.7.3.4 Access to Municipal Services

It is important to acknowledge the distinction between bulk and reticulation infrastructure as to understand the priorities engineers at the municipality place on development. The needs of the community reflect predominantly on infrastructure such as streets, pavements, street lighting, water and sanitation on a household and street level. Whereas it is the priority of the municipality to deliver and maintain these services, the focus is also to ensure sustainable bulk infrastructure. This requires specialist knowledge and a study was done in 2016/17 by the municipality on the status of infrastructure. The following is a snapshot of the status of infrastructure in Bergrivier municipal area and Velddrif's status can clearly be seen:

The legend of the snapshot is as follows:

- Red Upgrading needed before 2020
- Yellow Upgrading needed between 2020 and 2025
- Green Upgrading needed between 2025 and 2035

Town	Water Source	WTW	WWTW	Electricity	Storage
Piketberg	00				00
Porterville	· ·		00		
Velddrif			00	00	00
Eendekuil					
Redelinghuys	···		Septic Tanks		
Aurora			Septic Tanks		
Dwarskersbos	•••			(!)	

The following is a brief discussion on the services delivered and service levels in Velddrif which is the statistics for Velddrif, Laaiplek and Noordhoek. Statistics on only Velddrif is not available:

# Access to Piped Water

Piped (tap) water inside dwelling/institution	Piped (tap) water inside yard	Piped (tap) water on community stand: distance less than 200m from dwelling/institution	Piped (tap) water on community stand: distance between 200m and 500m from dwelling/institution	Piped (tap) water on community stand: distance between 500m and 1000m (1km) from dwelling /institution	Piped (tap) water on community stand: distance greater than 1000m (1km) from dwelling/institution	No access to piped (tap) water
3206	314	7	3	77	-	15

Source: StatsSA2011

# • Energy or fuel for cooking

Electricity	Gas	Paraffin	Wood	Coal	Animal dung	Solar	Other	None	Unspecified	Not applicable
3318	247	12	8	-	-	11	1	26	-	-

Source: StatsSA2011

# Energy or fuel for lighting

Electricity	Gas	Paraffin	Candles (not a valid option)	Solar	None	Unspecified
3539	2	7	23	5	45	-

Source: StatsSA2011

## Refuse removal

Removed by local authority/private company at least once a week	Removed by local authority/private company less often	Communal refuse dump	Own refuse dump	No rubbish disposal	Other
3568	2	2	46	4	-

Source: StatsSA2011

# Source of Water

Regional/local water scheme (operated by municipality or water services provider)	Borehole	Spring	Rain water tank	Dam/pool/ stagnant water	River/stream	Water vendor	Water tanker	Other
3519	74	1	2	4	1	1	10	11

Source: StatsSA2011

# Toilet facilities

None	Flush toilet (connected to sewerage system)	Flush toilet (with septic tank)	Chemical toilet	Pit toilet with ventilation (VIP)	Pit toilet without ventilation	Bucket toilet	Other
76	2865	503	2	4	5	61	106

Source: StatsSA2011

# 7.7.4 INFRASTRUCTURE DEVELOPED AND/OR MUNICIPAL SERVICES DELIVERED IN WARD 7

# 7.7.4.1 Access to Basic Services

The following services are being delivered to indigent households on a sustainable level in Ward 7

Water			Sanitation			
Urban	RDP	Informal	Septic tanks	Flush toilets		
11	Basic + 6kl Water		1 1 Heffing			
	Electricity		Refuse Removal			
Limited	Limited to 20 Amp=50 Units			x /week		
>20 Amp=0						

# 7.7.4.2 Capital spend on bulk infrastructure

Bulk infrastructure	Project	2013/14	2014/15	2015/16
Water	Upgrade water infrastructure	3 200 0001		
	Water infrastructure			3 000 000
	Upgrade water infrastructure		5 900 000	
Electricity	Replace conventional electricity meters with prepaid		Х	х
	Electricity Network Renewals		х	300 000
Sanitation				14 200 000
Housing				

Roads	Reseal			
	Construction of roads			
	Pave sidewalks			
Cemeteries				
Number of burials		87	81	

# 7.7.4.3 Housing applicants

Although the municipality is only an implementation agent for housing, it is important to highlight the backlog in housing in Ward 7:

Town	Applicants 2011/12	Applicants 2012/13	Applicants 2013/14	Applicants 2014/15	Applicants 2015/16
Velddrif(including Noordhoek, Laaiplek, Port Owen)	900	827	1087	1178	1149

## 7.7.4.4 Libraries

The municipality delivers library services to the community on an agency basis and has a library in the town of Porterville and a mobile library in Berghof. The following information outlines these services:

# Library books issued per annum

LIBRARY	2011/12	2012/13	2013/14	2014/15	2015/16
Velddrif	68 899	68 320	67 217	63 023	65 79

# 7.7.4.5 SA Fisheries Museum

The municipality gave an amount of R 19 000 as a grant in aid to the SA Fisheries Museum in Velddrif. The Municipality plays an active role on the Museum Committee. The following indicates the total amount of visits of SA Fisheries Museum in the years 2012/13, 2013/14 and 2014/15:

Number of visits	2012/13	2013/14	2014/15	2015/16
	-	5 764	3 437	3 501

## 7.7.4.6 Sport Development

The following sport facilities exist in Ward 7:

Rugby, Soccer, Athletics, Tennis, Netball, Bowls, Golf, Swimming, Bowls, Racing pigeons, Angling, Jukskei.

## 7.7.4.7 Law enforcement

The municipality is responsible for law enforcement and the following is a summary of law enforcement in Ward 7:

- Patrols in all towns have been increased and regular road blocks and joint operations are being held with the SAPS;
- The enforcement of speed in all the areas;
- The education and mentoring of Pre School children to prepare themselves to be responsible road users in the future;
- The successful addressing and illumination of illegal squatters on Municipal open spaces;
- The signing of a contract between the SPCA and the Municipality to enhance better service delivery to address the animal needs and welfare. Regular Animal clinics are being held;
- The renewing of a contract between the SPCA and the Municipality to enhance better service delivery to address the animal needs and welfare;
- The education and mentoring of Primary and Pre-school kids to prepare themselves to be responsible road users in the future. The "Daantjie Kat" training program was presented at various schools; and
- The sustained upgrading and refreshing of the road signage and markings in all the different areas of Bergrivier Municipality.

## 7.7.5 TOWN PLANNING

The management of planning and development within the Municipality takes place in accordance with National and Provincial legislation, combined with the Municipality's applicable by-laws and policies. The Municipality's by-laws and policies are aligned with National and Provincial directives and aim to facilitate sustainable urban and rural development within the jurisdiction area of the Municipality. Planning also includes all aspects pertaining to the management of municipal immovable property (land).

# 7.7.5.1 Spatial Planning

The Spatial Development Framework (SDF) indicates which type of development should be allowed in the Municipality, where it should take place, and how such development should be undertaken to ensure the best possible outcomes for the Community. It is a spatial manifestation of the IDP and in terms of the legislative requirements the SDF must form an integral part of the IDP (MSA, 2000). There must therefore be alignment between the IDP and the SDF. The Municipal Council approved a new SDF on 26 February 2013 and the

underlying principles throughout the SDF include the principles of spatial justice, spatial sustainability and efficiency and spatial resilience. The Bergrivier SDF strives to contribute to meet the following municipal objectives in all the Wards:

- Elimination of service and housing backlogs;
- Decrease in poverty;
- Elimination of social exclusion;
- Integration of human settlements;
- Stimulation of economic growth; and
- Development of skills levels.

The SDF is to be reviewed in 2018/2019.

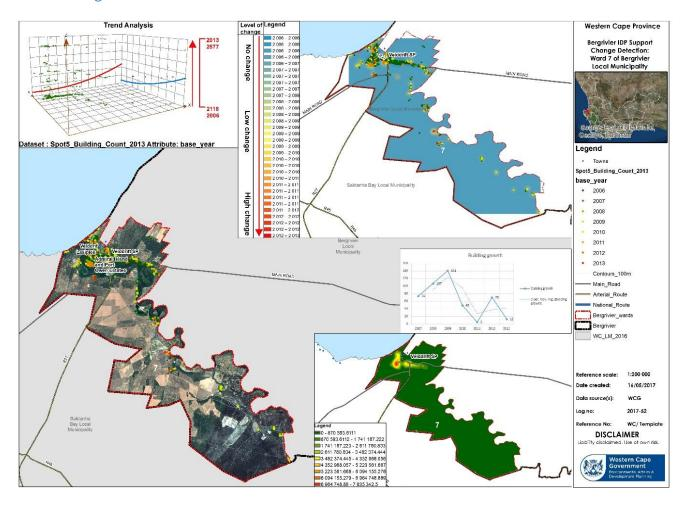
# 7.7.5.2 Land Use Management

The following indicates the various planning applications which were finalised from 2012 - 16 for ward 5:

TYPE OF APPLICATION	TOWN	SUBDIVISIONS	REZONINGS	CONSENT USES	DEPARTURES	REMOVAL OF RESTRICTIONS
Planning applications	Velddrif	10	2	3	4	6
received	Laaiplek	7	7	10	8	7
Applications	Velddrif	14	4	6	5	7
finalised/resolved	Laaiplek	6	6	6	4	4
Applications	Velddrif	8	-	-	1	4
outstanding	Laaiplek	3	3	3	4	4

It is important (and legislatively required) to keep record of the various planning decisions made by the competent authority. By spatially depicting these decisions, a visual representation can over time be constructed, which could assist to identify trends, needs and gaps and to direct future decisions on development planning issues.

# 7.7.5.3 Change Detection



During 2016, the Department of Environmental Affairs and Development Planning embarked on a project to investigate change detection for building growth trends and hot spot analysis for Western Cape municipalities: "Detecting Building Hotspots". With rapid changes in developments occurring over huge areas within the Western Cape Province, whereby many developments taking place unnoticed and unplanned shows an alarming signal that government planned infrastructure will soon be outrun, and this threatens government service delivery. Change detection is the assessment of the same area or object over specific different periods of time by means of quantitative analysis based on geo-metric registrations, radiometric normalisation, calibration, classification of change detection schemes, change detection methods and ground truth data (Mas, 1999).

Change detection was conducted through the use of the following methodologies: Data applied in these methodologies was the Eskom Spot 5 satellite building count data, and various geo-statistical analysis techniques were used as a spatial modelling tool to interpolate surface areas using SBC, and in terms of modelling building density point pattern spatial analysis was also carried out using the same data. Trend analysis was included in this project, because it's also a very important technique to show the rate at which building growth patterns are increasing or diminishing, and in which area this is happening. The technical report for the project, dated March 2016, is available for more detailed investigation.

In Ward 7, the above map and illustrative graphs show that the densest development in the Ward can be found around Velddrif town, with other denser spots of development around the banks of the Berg River. This trend ito density is to be expected, and can be assumed by observation. Interestingly though, the building "hot spots" (the level of change) seem to be trending towards the north of the Ward, closer to the coastline. Change detection within a Ward should always be viewed in context with the rest of the Municipal area and cross municipal boundaries. The study cannot predict the reason for these hot spots, but merely shows trends that decision makers should be aware of, ito significance for service delivery or other relevant considerations, such as sea level rise and spatial justice. In the review of the Spatial Development Framework, closer investigation of these trends can direct the recommendations for the longer term.

# 7.7.5.4Development Priorities

Development priorities include:

o The Precinct Plan for Velddrif, including Noordhoek (Ward 6) and the application for funding.

# 7.7.6 LOCAL ECONOMIC DEVELOPMENT

Although the Local Economic Development Strategy is for Bergrivier as a whole, some projects will impact on Ward 7. Some of these projects include:

- \* Enhancing local mobility
- \* Informal trading The municipality provides retail trading spaces at R 100 per month amount. Lease agreements run for a period of 12 months. The purpose of these facilities is to provide traders in the informal economic sector with the opportunity to trade in the central business zones.
- \* LED Training Through the West Coast Business Development Centre, a SMME Forum was established in Piketberg and the WCBDC is also responsible for a continuous programme of small business training in all of the other towns in Bergrivier.

According to a Business Climate Survey (2014) of the West Coast District, more than 60% of businesses were within the retail, wholesale trade, catering and accommodation sectors (MERO 2016 p38). The Small Enterprise Development Agency (SEDA) has also been offering assistance within the West Coast through providing business development support for SMMEs. (MERO 2016, p38). Agri-parks are currently being developed within the West Coast District which will result in opportunities for vegetable and crayfish farmers (MERO 2016, p38).

There are also tourism opportunities within the West Coast in terms of small business offering cycling tours, opening up backpackers as well as transporting tourists to local communities to experience local life. (MERO 2016, p38). Government can assist in the development of SMMEs in the District through creating incentives for foreign store owners to form partnerships with local store owners. This will assist in decreasing the tension between locals and foreigners as well as prevent local store owners from having to shut down their businesses. (MERO 2016, p38).

Improved transportation connectivity between West Coast areas and the Saldanha Bay IDZ would provide opportunity for SMME growth in the District. The SMMEs, which are predominantly locally owned, fall into the following business types, namely engineering, construction, earth moving plant and tippers, transport and logistics, accommodation, catering, security, manufacturing and information technology. Challenges identified for the West Coast District were the lack of funding, lack of capacity, as well as the lack of training. Despite these challenges, the West Coast Development Business Centre (WCBDC) identified that the number of developments in the West Coast District can bring about numerous opportunities for the SMMEs. Bergrivier Municipality has an agreement with the WCBD to assist in the development of SMMEs as they are there to develop and enhance SMMEs through the delivery of quality and cost competitive service (West Coast Development Business Centre, 2016).

#### 7.7.7 BERGRIVIER TOURISM

Bergrivier Tourism Organisation (BTO) - The Bergrivier Tourism Organisation (BTO) manages the tourism function on behalf of the municipality. BTO has offices in Piketberg, Velddrif, Porterville and Goedverwacht. The Municipality provides the BTO with a grant to cover for some of their operational costs during the financial years. The following activities and projects take place in ward 1 and still do on a yearly base:

- Tourism Blue Print was contracted to design a website for Bergrivier Tourism and the URL www.travelbergrivier.co.za was registered as the official website address of the new site;
- BTO attend consumer shows such as the Outdoor Show, CTT Joint Marketing, Cape Town Getaway and
  the Namibian Tourism Expo. Most of these shows involve direct engagement with the public. With the
  exception of the Namibian Tourism Expo, BTO can attend these consumer shows at very low costs as
  most of the expenses are carried by the RTO; and
- The annual Bergrivier Canoe Marathon.

# 7.7.8 CLIMATE CHANGE AND BIODIVERSITY

The Municipality has a **Climate Change Adaption Plan** which is based on each ward in the Bergrivier area. The Municipality also highlights issues such as continued conservation of coastal, estuary and biodiversity, sustainable water management, developing the alternative energy plan, establish a PPC biomass-to-energy initiative in Piketberg and provide resilient and low carbon low income housing. The Municipality considers the management and promotion of protected areas and critical biodiversity as a socio-economic development priority. Plans and actions which has been taken includes:

- oo) Participation in the Local Action for Biodiversity Programme
- pp) Use of CBAs in spatial development planning
- qq) Conservation of the Berg River Estuary

- rr) Adopt a street tree campaign
- ss) Coastal cleaning
- tt) Cleaning of the Porterville stream
- uu) Clearing of alien vegetation
- vv) The development and implementation of an Estuary and Integrated Coastal Management Plan
- ww) Biodiversity and training for Councillors, official and ward committee members and the municipal residents
- xx) Plans of incorporating green energy, solar geysers and energy efficiency measures in low cost housing.

  Other biodiversity programmes include:
  - Recycling in all towns and introduction composting
  - Ongoing efforts of addressing the rehabilitation of waste disposal sites
  - Plans of awareness campaigns among farmers and in public schools to increase awareness of the importance of waste minimization and recycling

# 7.7.9 NEEDS IDENTIFIED BY WARD 7 FOR THE FOURTH GENERATION IDP

	COMMUNITY DEV	ELOPMENTAL NEEDS I	DENTIFIED AND ADD	PRESSED
FINANCIAL SERVICES	CORPORATE SERVICES	TECHNICAL SERVICES	OFFICE OF THE MUNICIPAL MANAGER	
Households receive indigent grants (Can't be quantified per ward)	Conservation of Bergrivier Estuary	Sewerage R 30 million	Climate change plan	
Payment rate: Port Owen - 109.51 %, Laaiplek -85.96 %, Velddrif (Port)- 100.81 %, Velddrif- 101.89 %	Community safety plan	Indigent received	Thusong	
	Bergrivier Winter carnival	Rehabilitation of "land fill sites"	Golden games	
	BTO-Program	Weigh bridge		
	"Precinct Plan"	Recycling of waste		
	Uniform zoning scheme	Laaiplek harbor main- tenance program		
	Animal clinic (Velddrif)	Highway-interaction R 480 000		
	Law enforcement	Pavements R 200 000		
	Cricket pitch:	Construction of		
	replace carpet	streets R 2m		
	Velddrif library electronic system, new shelves, com- puters, air condi- tioners	Roads resealed R 7.6m		

	т -				
	Programmes in	Housing: Laaiplek-R			
	library	7.3m, Laaiplek-34			
	library	hostels, Velddrif-107			
	S.A. Fisheries	Sanitation Velddrif &			
	museum	Dwarskersbos R 69m			
		Replace conventional			
		meters with "pre-			
		paid" R 1.75m			
		Upgrading of electri-			
		city network R 350			
		000			
		New reservoir R 8.4m			
	+	New reservoir R 8.4m			
		Bulk electricity for			
		housing R 5.1m			
со	MMUNITY DEVELOP	MENTAL NEEDS IDENT	TIFIED, BUT NOT YET	ADDRESSED	
FINIANCIAL	CORRODATE	TECHNICAL	OFFICE OF THE		
FINANCIAL	CORPORATE	TECHNICAL	MUNICIPAL		
SERVICES	SERVICES	SERVICES	MANAGER		
	Regulate traffic in		Transport system		
	night and	Recycling awareness	Dwarskersbos &		
	weekends	projects	Velddrif/ Laaiplek		
			veluurii/ Laaipiek		
	"Signage" to pre-		Action plan for		
	vent overnight	Maintenance of roads	climate change		
	parking				
	Improve law	Replace grass at Port	Area for informal		
	enforcement	Owen entrance with	trade		
	cmorcement	paving.	trauc		
	Animal pound	Tar circle in Allana-	New police station		
	Animai pound	laan Port Owen	New police station		
	Daniel of Tank was be	Canibation, Lasimlet	Strengthen walls at		
	Re use of Taxi-rank:	Sanitation: Laaiplek-	entrance at Port		
	Laaiplek	East street	Owen		
	Disaster				
	management plan	Irrigation of parks	Improve local clinic		
		Storm water master	Local Drug Action		
		plan	Committee		
	+		Youth survey		
	+		Database of		
			SMME's		
	+		SIMILAIT 2		
			MOU - WCBDC		
			Tuk-Tuks		
	1		Implementation of		
			Precinct Plan		
		<u> </u>			
	NEW COMM	IUNITY DEVELOPMENT	AL NEEDS IDENTIFIE	D	
FINANCIAL	CORROBATE	TECHNICAL	OFFICE OF THE		
FINANCIAL	CORPORATE	TECHNICAL	MUNICIPAL		
SERVICES	SERVICES	SERVICES	MANAGER		
	Velddrif – shift	Velddrif – speed	Velddrif – lack of		
	pedestrian crossing	calming at municipal	communication		
	•				
	to OK exit door	crossing	system		
	Velddrif - 4-way	Velddrif – street lights	Velddrif –		
	stop at Velddrif	Kerk lane 7	taxpayers		
	entrance		association		

	Velddrif – shift pedestrian crossing away from munici- pal entrance	Potholes in Velddrif	"Truck stop"		
	Velddrif – markings on roads to be redone	Port Owen – curbs at Elizabeth East Street & General speed calming	Change street names		
	Velddrif – fix speed measures at Bokkomlaan	Upgrading of Port Owen sewerage system			
	Velddrif – owner- ship of Bokkom- laan	Laaiplek – play park			
	Implementation of Bergrivier Management Estuary Forum	Pavements Laaiplek			
	Safety cameras at 4-way stop at Carinus bridge	Laaiplek – reseal of Benguela street			
	Control over traffic flow at Pelican harbour	Laaiplek - "solar geysers"			
	Re-channel heavy traffic out of Voortrekker Road	Public toilets Carinus bridge			
	Upgrading of Pelican resort	Laaiplek – upgrading of public toilets and improved law enforcement at toilets in harbour			
	Public toilets Carinus bridge (Identify land)	Laaiplek –upgrading of sanitation Oos- street, Meyer, Protea, Ou veld			
	ОТ	HER GOVERNMENT DE	PARTMENTS		
DEPARTMENT OF EDUCATION	DEPARTMENT OF HEALTH	DEPARTMENT SOCIAL SERVICES	DEPARTMENT HUMAN SETTLEMENT	DEPRT TRANSPORT PUBLIC WORKS	NEEDS IDENTIFIED ON PRIVATE PROPERTY
Velddrif – adult and youth skills development	Velddrif – secure care unit fencing	Facilities for mental; disability residents	Laaiplek – outside toilets to be build inside houses	Structural integrity of Carinus- bridge	Velddrif – repair of Rooibaai "launching site"
Technical school for non-academic children	Extension of clinic	Support needed for "Luncheon club"/ service centre for elderly people		Rehabilita- tion of Bergrivier "embank- ments" by Carinus bridge	Port Owen – maintenance of marine waterways
One new school (See ward 6) Skills centrum and	Extension of clinic and day hospital	Low-cost housing for elders  Access for disabled			
ABET		people at SAPS			

# 7.7.10 BUDGET & CAPITAL PROGRAMME: 2017/18 - 2019/2020

This section outlines the budgetary provision for Ward 7. It should be noted that a single amount is being budgeted for the development of streets, pavements and street lights. Once the budget has been approved in May 2017, the Directorate Technical Services will develop an annual programme for pavements, streets and street lights in each ward. This draft programme will be communicated with the ward committees as to ensure that the needs as expressed by the community on where these infrastructure needs to be developed, are aligned. This programme will then be worked into the ward plan.

The following is the capital programme for Ward 6:

Capital Items	Description	2017/18	2018/19	2019/20
Bulk Infrastructure				
Water	Programme to be finalised after approval of budget			
Waste Water	Programme to be finalised after approval of budget			
Electricity	Programme to be finalised after approval of budget			
Roads	Programme to be finalised after approval of budget			
Pavements	Programme to be finalised after approval of budget			
Housing	Furniture and equipment	10 000		
Bridge	Weighbridge	750 000		
Stormwater	Programme to be finalised after approval of budget			
Community facilities (Halls)	Programme to be finalised after approval of budget			
Maintenance of infr	astructure			
Water	Sewerage stand by pumps	180 000	180 000	180 000

Roads	ads Programme to be finalised after approval of budget			
Electricity Larger HT Switches-standby battery cell			70 000	
Pavements	avements Paving at ablution facilities at beach resorts		10 000	
Street Lights Programme to be finalised after approval budget				
Refuse removal	Programme to be finalised after approval of budget			
Cemetries	Programme to be finalised after approval of budget			
Community facilities	Furniture and equipment-Holiday resorts	100 000 100 000		
Community facilities	Extend laundry room at Stywelyne beach resort	100 000		
Community facilities	Upgrading of ablution blocks at resorts	210 000	210 000 270 000	
Community facilities	Replace kitchen cupboards of chalets at beach	100 000		
Community facilities	Sound system for beach resorts	15 0000		
Community facilities	Entrances gates/booms for beach resorts		120 000	
Pump station	Replacing screens for pump stations	50 000	50 000	50 000
Pump station	Replacing rising mains in pump stations	100 000	150 000	200 000
Job creation: EPWP	and CWP			
EPWP: Electrical works	Replace overhead lines with cables (Freesia Street)	36 000		
EPWP: Electrical Replace overhead lines with cables (Gousblom works Street)		36 000		
EPWP: Waste Management	Street cleaning	70 000		
EPWP: Waste Management	Refuse Pickers	65 000		

EPWP: Community Safety	nity Traffic and Law Enforcement - Full amount for Bergrivier Municipality				
EPWP: Community Safety	Fire Services and Disaster Management		159 000		
Libraries and Museu	ıms				
Libraries	Normal operating cost				
Museum	Grant		23 820		
Sport facilities					
Programme to be fina	lised after approval of budget				
Law Enforcement					
Programme to be fina	lised after approval of budget				
Social and Youth De	velopment				
Youth Café					
Ward projects	Ward projects				
Youth Cafe	Youth Cafe		42.000		
Programme for the elderly	Programme for the elderly		43 000		
Department of Transport					
Piketberg/Velddrif Road					
Hopefield/Velddrif Road					
Department of Education					
None					
Department of Health					

Velddrif clinic					
Department of Social Services					
None					

# 7.7.11 EMERGENCY NUMBERS AND OTHER CONTACT DETAILS

WARD 7 Alderlady Sandra Crafford

Cell: 083 274 0641, Email craffords@bergmun.org.za

Office 022 783 2086/0837

SAPS - Laaiplek 022 783 8022

Ambulance Vredenburg 022 713 4590

Velddrif Clinic 022 783 0971

Fire Department 083 272 4129/4128

Municipality Aurora office 022 952 1720

Municipality Velddrif office 022 783 1112

Velddrif High School 022 783 0028

FIRE EMERGENCY 10177

PART IV: CHAPTER 8: THE MUNICIPALITY AS THE ENABLER IN IMPLEMENTING THE IDP – SECTOR PLANS AND FRAMEWORKS



Reflections: Flamingos in the Berg River Estuary in Velddrif

Photographer unknown: Photo provided

#### 8.1 INTRODUCTION

The role of the municipality in the fulfilment of the IDP is important. The municipality plays primarily the role of the enabler and facilitator to ensure that the vision, strategic goals and strategic objectives are being fulfilled. It is therefore imperative that the municipality has the ability, capacity and resources to ensure the systematic implementation of the various programme identified in the IDP.

The purpose of this chapter is to outline the organisational structure and various sector plans and frameworks to implement the programmes of the IDP.

#### 8.2 COMPOSITION OF THE MUNICIPALITY

According to Section 2(b) of the Municipal Systems Act, a municipality comprises its political structures, administration and community.

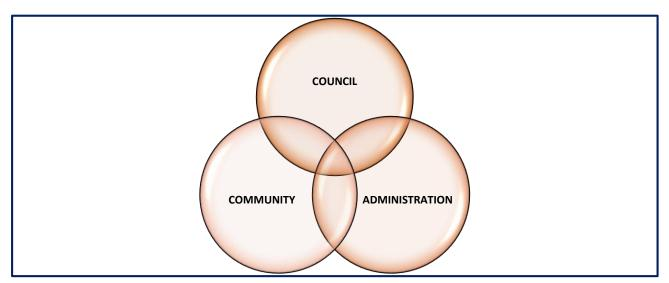


FIGURE 31: COMPOSITION OF A MUNICIPALITY

## 8.2.1 POLITICAL STRUCTURES

Bergrivier Municipality is established in terms of Section 12 of the Local Government Municipal Structures Act, 1998 (Act 117 of 1998) (Municipal Structures Act) as a Mayoral Executive System combined with a Ward Participatory System. The Municipality has the following political structures:

## \* MUNICIPAL COUNCIL

The Municipal Council comprises 13 Councillors, seven of whom are Ward Councillors and six of whom are Proportional Representation (PR) Councillors. The Municipal Council is led by the DA. The Municipal Council meets on a quarterly basis.

The following include photos of each of the newly elected councillors:

# **TABLE 80: COUNCILLOR REPRESENTATION**

## Ald EB Manuel



DA
(Proportional)

**Alderlady SM Crafford** 



Deputy Mayor

DA

(Ward 7)

**Cllr M Wessels** 



DA
(Proportional)

Ald RM van Rooy



Executive Committee

DA

(Ward 4)

Ald A de Vries

Speaker
DA
(Ward 3)

Ald J Josephus



Cllr A Small

C

Cllr A Du Plooy



Cllr SR Claassen



Ward Councilor

DA

(Ward 5)



Ward Councillor DA (Ward 6)



DA
(Ward 2)

**Ald J Swart** 



Ward Councillor

DA

(Ward 1)



Councillor

ANC
(Proportional)

**Alderlady SIJ Smit** 



Councillor
ANC
(Proportional)

Cllr S Lesch




Councillor

ANC
(Proportional)



Councillor

ANC
(Proportional)



Municipal Council 2016/17

After the resignation of Alderman Manuel, 2 ANC Councillors (Alderman Sammy Claassen and Jeff Swart) and the result of the by-election in Ward 5, the Council consists out of the following councillors:

Ald RM van Rooy	Ald SM Crafford	Clir AJ du Plooy	Cllr M Wessels	Ald A de Vries
Executive Mayor DA	Deputy Mayor DA	Ward Councillor DA	Mayoral Committee DA	Speaker DA
DA	(Ward 7)	(Ward 2)	(Proportional)	(Ward 3)
(Ward 4)				
Cllr J Daniels	Cllr A Small	Councillor Botha	Cllr van Wyk	Ald SIJ Smit
Ward Councillor	Ward Councilles	Inquiry and on 26 June 2019	Ward Councillor	
DA	Ward Councillor DA	Inaugurated on 26 June 2018 DA	DA	Councillor ANC
(Ward 1)	(Ward 6)	(Proportional)	(Ward 5)	(Proportional
Cllr S Lesch	Clr D de Bruin  Councillor	Clr M. Adams  Councillor		
Councillor	ANC	ANC	ELS E	ST VITA
ANC (Proportional)	Proportional	Proportional		

#### \* OFFICE OF THE SPEAKER

The Speaker is the Chairperson of the Municipal Council and performs his functions in terms of a framework of powers assigned by legislation and powers delegated by the Municipal Council in terms of the Municipal Systems Act.

#### \* THE EXECUTIVE MAYOR AND EXECUTIVE MAYORAL COMMITTEE

Alderman EB Manuel was elected as Executive Mayor after the municipal elections in August 2016. Alderman Manuel resigned on 23 May 2018 and Alderman Van Rooy was elected as the new Executive Mayor. The Executive Mayor is at the centre of the governance system and is responsible for providing political and strategic leadership. Executive power is vested in the Executive Mayor, in accordance with a framework of powers assigned by legislation as well as powers delegated by the Municipal Council in terms of the Municipal Systems Act, 2000, (Act 32 of 2000). In order to maximise operational efficiency, the Municipal Council has delegated all powers except those which it is may not delegate by law to the Executive Mayor. The Executive Mayor is assisted by the Mayoral Committee. The Executive Mayoral Committee is chaired by the Executive Mayor and comprises the Deputy Mayor and two full time and one ...... Councillors. This Committee meets at least once a month, 10 months of the year.

#### \* PORTFOLIO COMMITTEES

Portfolio Committees are appointed in terms of Section 80 of the Municipal Structures Act. There are currently four three Portfolio Committees, namely a Finance, Technica, Corporate Services and Community Services after the review of the macro-structure. but it is to be reviewed after the approval of the macro-structure. Portfolio Committees are currently chaired by the Deputy Mayor and two three members of the Executive Mayoral Committee respectively. The remaining members of these Committees comprise of the other Councillors. Portfolio Committees meet as and when required but at least once per quarter.

## 8.2.2 THE ADMINISTRATION

A new administrative organisational structure was is currently in the process of being reviewed. The macrostructure for the organisation was approved by the Executive Mayoral Council on 14 March 2017 and served as the basis for the micro-structure. The micro-structure was will be submitted to Council for approval in May 2017. The new structure makes provision for 4 Directorates, namely Finances, Technical Services, Corporate Services and Community Services. The latter is a new directorate. This structure excludes the Office of the Municipal Manager.

DIRECTOR
TECHNICAL SERVICES

DIRECTOR
SERVICES

DIRECTOR
SERVICES

DIRECTOR
CORPORATE
SERVICES

SERVICES

SERVICES

FIGURE 32: CURRENT MACRO STRUCTURE

The municipality currently employ 378 employees (as at the end of June 2018) and the total vacancy rate inclusive of funded posts is 12,22 %. The total staff turnover rate for the financial year to date is 3,86–7.56%.

#### 8.2.3 COMMUNITY AND COMMUNITY STRUCTURES

The Constitution requires the Municipality to encourage the participation of community members and community organisations in the matters of local government. The Community play an integral role in municipal processes and decision making and the challenge is to find the most effective method of implementing two way communication and interaction.

The Municipality's principle structures are Ward Committees, the IDP Representative Forum and Sector Engagements. Chapter 5 explains how these forums are utilised for the IDP process.

#### \* WARD COMMITTEES

Ward Committees are appointed in terms Sections 72 -78 of the Municipal Structures Act and is the communication channel between the Municipality and the Community. Although ward committees are not political structures, it is coupled to the term of office of the Municipal Council.

In September – October 2016 new ward committees were elected. Ward Committees are elected on a sector basis which may include geographic sectors. The diversity of sectors within wards results in the composition of the different Ward Committees differing from ward to ward. Sectors include but are not limited to Ratepayer organisations, Agriculture and agriculture subsectors, organised business, Small businesses, Health, Religion, Community Police Forums, Youth, Social development, Education and training, Sport, Tourism and Women's organisations.

Furthermore, in February 2017 a new ward committee policy was approved to regulate the establishment and operation of Ward Committees and elected Ward Committees for each of the seven wards.

#### IDP REPRESENTATIVE FORUM

On 28 August 2013, the Municipal Council approved the establishment of an IDP Representative Forum in terms of Section 15 of Municipal Planning and Performance Management Regulations. The IDP Representative Forum comprises the following:

- Two ward committee members from each Municipal Ward;
- One representative from the West Coast District Municipality;
- The Executive Mayor, Speaker, Portfolio Committee Chairpersons and two additional councillors from the other parties represented on Council;
- Three officials namely; the Municipal Manager, Strategic Manager, Head; Strategic Services and LED;
   and
- o Three nominees from key sectors within the Municipal Area.

#### \* SECTOR ENGAGEMENTS

Sector engagements take place on an on-going basis. The Municipality is divided into the following 14 Sectors:

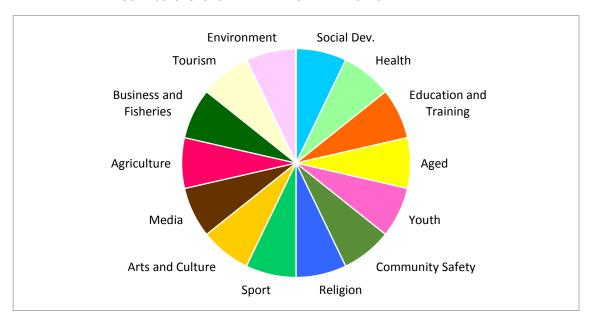


FIGURE 33: SECTORS WITHIN BERGRIVIER MUNICIPALITY

## \* PUBLIC MEETINGS

Public meetings take place at least twice per annum in each town. Additional meetings take place as and when required, such as housing meetings etc.

## 8.3 POWERS AND FUNCTIONS

Section 156, read together with Schedules 4B and 5B of the Constitution sets out the functions of a Municipality. Section 84 of the Municipal Structures Act regulates the division of these functions between

the District and Local Municipality. The following table indicates the functions that Bergrivier Municipality is authorised to perform.

**TABLE 81: MUNICIPAL FUNCTIONS** 

Schedule 4, Part B functions	Yes/No	Schedule 5, Part B functions	Yes/No
Air pollution	Yes	Beaches and amusement facilities	Yes
Building regulations	Yes	Billboards and the display of advertisements in public places	Yes
Child care facilities	Yes	Cemeteries, funeral parlours and crematoria	Yes
Electricity and gas reticulation	Yes	Cleansing	Yes
Firefighting services	Yes	Control of public nuisances	Yes
Local tourism	Yes	Control of undertakings that sell liquor to the public	Yes
Municipal airports	None in our area	Facilities for the accommodation, care and burial of animals	Yes
Municipal planning	Yes	Fencing and fences	Yes
Municipal health services	No (WCDM)	Licensing of dogs	No (WCDM)
Municipal public transport	Yes	Licensing and control of undertakings that sell food to the public	No
Municipal public works only in respect of the needs of municipa-lities in the discharge of their responsibilities to administer functions specifically assigned to them under this Constitution or any other law	Yes	Local amenities	Yes
Pontoons, ferries, jetties, piers and harbours, excluding the regulation of international and national shipping and matters related thereto	Yes	Local sport facilities	Yes

Schedule 4, Part B functions	Yes/No	Schedule 5, Part B functions	Yes/No
Storm water management systems in built-up areas	Yes	Markets	Yes
Trading regulations	Yes	Municipal abattoirs	Yes
Water and sanitation services limited to potable	Yes	Municipal parks and recreation	Yes
water supply systems and domestic waste-water and sewage disposal systems		Municipal roads	Yes
		Noise pollution	Yes
		Pounds	Yes
		Public places	Yes
		Refuse removal, refuse dumps and solid waste disposal	Yes
		Street trading	Yes
		Street lighting	Yes
		Traffic and parking	Yes

# 8.4 HIGH LEVEL FRAMEWORKS AND SECTOR PLANS

The Municipality has a number of high level frameworks and sector plans that must be read in conjunction with the Fourth Generation IDP. These are frameworks and plans that are required in terms of legislation. The table below provides an overview of these frameworks and plans and the status thereof.

**TABLE 82: HIGH LEVEL FRAMEWORKS AND SECTOR PLANS** 

FRAMEWORK / SECTOR PLAN	STATUS
Spatial Development Framework (SDF) (2019-2024).	Approved by the Municipal Council on 26 February 2019. To be reviewed in 5 years' time.
Revised Disaster Management Plan (DMP) and Risk Preparedness Plans (Contingency Plans)	Approved by Municipal Council on 26 May 2014.
Human Settlements Pipeline (HSP)	Approved by the Municipal Council in August 2012.
Water Services Development Plan (WSDP)	A revised WSDP has been developed and approved for the years 2017 – 2022. A Water Service Audit must be approve before the end of October each year by the Mayoral Committee.
Integrated Waste Management Plan (IWMP)	Approved by Council on 18 October 2011 i.t.o.  NEMA:WA. A 2 <sup>nd</sup> Generation IWMP was developed in 2014/15 and approved.
Integrated Coastal Management Plan (ICMP)	ICMP developed for Bergrivier by WCDM. To be approved by Council
Integrated Transport Plan. (ITP)	Plan drafted by WCDM that includes Bergrivier Municipality.
Municipal Infrastructure Plan (MIP)	Completed
Bergrivier Estuary Management Plan	By law in draft format. Draft 2017 developed by Province and to be presented and approved by the Municipal Council
Community Safety Plan (CSP)	Approved on 24 June 2014. To be reviewed
Air Quality Management Plan. (AQMP)	Approved by the Municipal Council in May 2012.
Strategic Risk Register (RR).	Approved by the Municipal Council
Information Communication Technology Plan & Strategy)	Initiative 1 & 2 completed Reviewed annually
Employment Equity Plan (EE)	Reviewed on an annual basis
Workplace Skills Plan (WSP)	Reviewed annually

FRAMEWORK / SECTOR PLAN	STATUS
LED Strategy	Approved by the Municipal Council in 2015
Bergrivier Municipality Biodiversity Report	Approved by the Municipal Council in 2010.
Local Biodiversity Strategic And Action Plan (LBSAP)	Approved by the Municipal Council in 2011
Climate Change Adaption Plan (CCAP)	Approved by the Municipal Council in March 2014.

In addition to the above, the Municipality has a number of master plans and operations and maintenance plans (Standard Operating Procedures).

The following is a short description of each sector and/or framework. Each sector plan is available on request:

## 8.4.1 BERGRIVIER MUNICIPALITY SPATIAL DEVELOPMENT FRAMEWORK (2013)

The Bergrivier Municipal Spatial Development Framework, 2018 (MSDF) has been compiled in terms of the provisions of the Municipal Systems Act, 2000 (MSA, Act 32 of 2000), the Spatial Planning and Land Use Management Act, 2013 (SPLUMA, Act 16 of 2013), the Western Cape Land Use Planning Act, 2014 (LUPA, Act 3 of 2014) and the Bergrivier Municipality By-Law Relating to Municipal Land Use Planning (the By-Law, as per PN 7910 of 6 April 2018.). The Municipal Council approved a new MSDF on 26 February 2019 and is valid until 2024.

The Spatial Development Framework (SDF) indicates which type of development should be allowed in the Municipality, where it should take place, and how such development should be undertaken to ensure the best possible outcomes for the Community. It is a spatial manifestation of the IDP and there must be alignment between the two.

The work set out in this document has been informed by a series of engagements with key stakeholders as well as technical specialists and Bergrivier Municipality officials. Apart from one-on-one consultations held with local residents, with technical officials of the Bergrivier Municipality, and consultations with fellow professionals with direct experience in the study area, the formal engagements undertaken, to date, sought to align with the Municipality's IDP programme and schedule of meetings for public participation.

#### Translating the Legal and Policy Directives into a Spatial Development Concept

Based on the policy directives drawn from the array of international, national, provincial and municipal-scale legal and policy instruments, the Bergrivier Municipality's conceptual approach to spatial development and land use management seeks to embody its IDP Vision and enable the realization of this Vision by focusing on:

 Pursuing social and spatial justice by seeking to promote spatial transformation and the integration of its settlements wherever possible and within available means;

- The promotion of key linkages to hinterland areas where synergistic development processes may be possible;
- A focus on a sustainable investment strategy for the development of infrastructure and facilities that are necessary to underpin social and economic development; and
- The wise management of:
  - land and natural resources
  - Heritage and cultural landscapes

## Municipal Strategic Focus Areas

- Building Resilience: Recognising the importance of ecological infrastructure
- Strengthening Rural-Urban Linkages: Supporting rural-urban co-dependency's and improving linkages
- Promoting Spatial Transformation: Building sustainable and integrated communities
- Excellence in Service Delivery: Enhancing the service functions of towns and settlements
- Transitioning to Smart Infrastructure: Striving for efficiency through investing in smart infrastructure
- Opening-Up Opportunities in the Agricultural and Ocean Economies: Exploring potential in partnerships for land reform towards agricultural development.

The underlying principles throughout the SDF include the principles of spatial justice, spatial sustainability and efficiency and spatial resilience. These principles have been incorporated in the drafting and approved by Council of the precinct plans of Velddrif/Laaiplek Urban Edge and the Porterville CBD.

The following paragraphs comprise an extract from the executive summary of the SDF.

## 1 VISION AND MISSION

To ensure economical prosperous in the Bergrivier Municipal area through the balancing of development and conservation (vision) and making economic opportunities easily accessible to all.

# 2 BRIEF

The Department of Rural Development and Land Reform together with Bergrivier Municipality commissioned the SDF to enable the municipality to facilitate, fast track and monitor urban and rural development. The brief for the project was twofold:

- to update the current approved Spatial Development Framework, and
- to address the rural areas specifically.

The SDF was compiled in terms of Section 26 of the Municipal Systems Act, 2000 (Act 32 of 2000) and comprised seven (7) phases including public participation. The SDF document comprises three (3) volumes:

- Volume I: Status Quo;
- Volume II: Objectives, Strategies and Proposals for the seven (7) wards; and

- Volume III: Public and Departmental Comments.

These 3 volumes address a spatial perspective, a status quo report as well as a spatial development framework for the next five years (2012 – 2017).

# 3 MUNICIPAL OBJECTIVES

The Bergrivier SDF strives to contribute to meet the following municipal objectives:

- 1. Elimination of service and housing backlogs;
- 2. Decrease in poverty;
- 3. Elimination of social exclusion;
- 4. Integration of human settlements;
- 5. Stimulation of economic growth; and
- 6. Development of skills levels.

#### 4 GOAL

The goal of the SDF is to spatially reflect the vision of how the municipal area should develop in the broad sense over the next five (5) years and also indicate the spatial implications of the Integrated Development Plan (IDP) and spatially reflects the integration of the strategies of the various sectoral plans.

## 5 STATUS QUO

The Fourth Generation IDP for the Bergrivier Municipal area determine some Key Performance Indicators (KPI's) based on goals, strategic objectives and development priorities. Of these economic growth, provision of bulk services, well-regulated built environment and responsive development opportunities, preservation of natural environment, community safety and social well-being were noted in the SDF. Issues raised during the IDP process were spatially mapped per ward and town and are included in the SDF.

Regarding the Status Quo compiled for Bergrivier the following environments for the 7 wards within the municipal boundary were addressed:

- i. Bio-physical environment: (geology and soils, building materials and mining, climate, topography and slopes, hydrology, biodiversity, vegetation and fauna, conservation and heritage (almost 82 000 ha of formal and informal conservation areas), agriculture;
- ii. Socio-economic environment: (demographic profile, health, education, employment, unemployment and expenditure, land reform, cemeteries, crime, property market patterns and growth pressures, municipal finances; and
- iii. Built environment; (hierarchy and role of settlements, settlement densities, land use management issues, transportation, water infrastructure, sanitation, solid waste management, energy, telecommunications, human settlements, land, secondary economic sectors, tourism)

## Wards 1 to 7. The towns per ward as addressed covered the following topics:

- Historical overview;
- Locality;
- Demography;
- Town hierarchy;
- Economic base;
- Spatial structuring elements;
- Urban structure; and
- Services and infrastructure;

Regarding proposals for every town the following issues were addressed:

- Connectivity;
- Public areas;
- Services;
- Tourism;
- Land reform & food security;
- Residential;
- Commercial;
- Industrial;
- Education;
- Sport & recreation; and
- Open space network.

## 6. OBJECTIVES AND STRATEGIES

In order to allow the effective management and growth of urban and rural areas overhead spatial objectives and strategies was compiled for the Bergrivier Municipal area. Objectives and strategies were developed for the following urban planning principles:

- (i) Urban Areas;
- (ii) Densification;
- (iii) Urban restructuring;
- (iv) Housing;
- (v) Bulk infrastructure;
- (vi) Connectivity & mobility;
- (vii) Natural Biodiversity and Cultural Heritage Conservation;

(viii) Tourism; and

(ix) Land Reform & Urban Agriculture.

Each town was mapped showing cadastral boundaries, building and structures, and proposals regarding areas to protect, areas to enhance, areas to be restructured as well as new areas for expansion.

#### 7. RURAL

Critical Biodiversity Areas or CBA's as previously determined were available for the whole area of jurisdiction of the municipality and this served as base for determining Spatial Planning Categories in the rural areas. In order to ensure the appropriate management and planning of the rural areas within the Bergrivier Municipality the following rural objectives and strategies were compiled:

- Objective 1: Grow the economy of Bergrivier Municipality:
  - Strategy 1: Support growth in areas with economic potential;
  - Strategy 2: Grow & diversify agricultural markets & products;
  - Strategy 3: Support sustainable mining developments;
  - Strategy 4: Strengthen mobility and economic links;
  - Strategy 5: Strengthen and develop rural tourism.
  - Objective 2: Protect and strengthen the Natural and Built environment:
  - Strategy 6: Regulate rural development according to bioregional planning initiatives;
  - Strategy 7: Conserve and strengthen the cultural and heritage landscapes;
  - Strategy 8: Protect and strengthen the visual agricultural landscape.
  - Objective 3: Provide and support an effective social environment
  - Strategy 9: Protect water sources and catchment areas;
  - Strategy 10: Promote food security;
  - Strategy 11: Provide housing;
  - Strategy 12: Identify and develop viable land reform opportunities; and
  - Strategy 13: Provide and support sustainable rural infrastructure and services.

#### 8. PUBLIC PARTICIPATION

The intention to draft the SDF was made public by means of an advertisement in the press as well as the provincial gazette together with notifications on municipal notice boards as well as notifications to Councillors, Ward Committee members and identified I&AP's as listed with the municipality. Open days were conducted in all seven (7) wards and meetings were held with all Ward Committees. Ample time as prescribed were allowed for written comment on the draft SDF and it was also circulated to all relevant departments, institutions as well as neighbouring municipalities"

The SDF supports physical and social and spatial integration through the following objectives and strategies:

# **TABLE 83: SDF INTEGRATION, OBJECTIVES AND STRATEGIES**

OBJECTIVE	STRATEGIES
	Support applications which promote a greater mix of land uses and Densities.
Encourage integrated settlement patterns in the urban areas.	Ensure that residential areas are supported by adequate supporting social, commercial and recreational and public land uses to contribute to a well-functioning and sustainable living environment.
	Encourage the multi-functional use of social facilities, institutional facilities and recreational spaces.
Improve the accessibility of all services and infrastructure through the implementation of good contextual urban design criteria establishing a good relationship between the people, built environment and natural spaces within the towns.	Encourage good design principles in the design of all developments to encourage, promote and protect the desired sense of place of Bergrivier towns.  New developments to provide for adequate distribution of supporting land uses.

(Volume II: Bergrivier Spatial Development Framework: Strategies and Proposals 2012-2017)

The future spatial development of the towns within the Municipality is indicated on Figures 22 to 30, and is summarised below:

**TABLE 84: SUMMARY: FUTURE SPATIAL DEVELOPMENT OF TOWNS** 

TOWN/WARD	SPATIAL DEVELOPMENT
PORTERVILLE (WARDS 1 & 2)	"The urban edge of Porterville was kerbed as tight as possible around the existing edge as in the Bergrivier SDF of 2008 with minimal extensions to accommodate additional land required to accomplice integrated housing. Porterville has a well -developed service and social infrastructure which should be maintained and further developed to cement the town's role as support town to the surrounding agriculture. The town also provide aspects for further development of the tourism industry"
PIKETBERG (WARDS 3 & 4)	"The urban edge of Piketberg was maintained as is the case with the existing edge as in the Bergrivier SDF of 2008 with minimal changes, because of infill development being contained within this edge. Piketberg has a well-developed commercial and social infrastructure which should be maintained and further developed to support its role as main seat of the municipality. The town also provide aspects for further development of the tourism industry with the interesting projects as proposed"
EENDEKUIL (WARD 5)	"The urban edge of Eendekuil was extended with close links to the existing edge as in the Bergrivier SDF of 2008 and only on developable land. Motivation for the southern extension is that this section of town has a waterborne sewage system and the northern section not. Due to the low growth rate and low development potential of Eendekuil there is no need to provide for subsidised housing in Eendekuil and this housing should be accommodated in the larger towns of Piketberg, and Porterville to ensure sustainable development of all towns. However, due to Eendekuil's role of supplying housing to farm workers of the region there is a need for land to supply serviced erven for self-build housing. Eendekuil has a well-developed social infrastructure which should be maintained and further developed to support social development. The town also provide aspects for further development of the tourism industry with the projects as proposed"
GOEDVERWACHT (WARD 3)	"The villages of Goedverwacht and Wittewater are not formal established towns with any individual ownership of land; therefore no formal urban edge can be demarcated. The need does however exist to determine a proposed village edge to limit uncontrolled growth of these towns and to support sustainable development and a functional urban form. Various Issues, Criteria and Factors as identified in the "Guidelines for the Demarcation of an Urban Edge" compiled by the Department of Environmental Planning were taken into consideration in the demarcation of the village edges of Goedverwacht. The village edge is proposed to be a contained edge to limit linear expansion along the river and also against the steep slopes of the valley. Vacant areas within the existing village footprint should be considered for internal infill development to limit uncontrolled expansion of the village area and to limit cost to the provision of service infrastructure. The focus of development in Goedverwacht should be on the maintenance and support of infrastructure services as well as provision of social supporting services for the residence (youth to the pensioners)"
WITTEWATER (WARD 3)	"The villages of Wittewater and Goedverwacht are not formal established towns with any individual ownership of land; therefore no formal urban edge can be demarcated. The need does however exist to determine a proposed village edge to limit uncontrolled growth of these towns and to support sustainable development and a functional urban form. Various Issues, Criteria and Factors as identified in the "Guidelines for the Demarcation of an Urban Edge" compiled by the Department of Environmental Planning were taken into consideration in the demarcation of the village edges of Wittewater. The village edge is proposed to be a contained edge to limit expansion against the steeper slopes away from existing services and infrastructure. Vacant areas within the existing village footprint should be considered for internal infill development to limit uncontrolled expansion of the village area and to limit cost to the provision of service infrastructure. Expansion around the entry of town should be considered for future housing development. The focus of development in Wittewater should be on the maintenance and support of infrastructure services

TOWN /WARD	SPATIAL DEVELOPMENT
	as well as provision of social supporting services (multi-purpose sport facilities) for the residents to provide alternative forms of recreation especially for the younger children and youth"
REDELINGHUYS (WARD 5)	"The urban edge of Redelinghuys was drawn tighter than the existing edge as in the Bergrivier SDF of 2008. Due to the low growth rate and low development potential of the town there is no need to provide for subsidised housing in Redelinghuys and this housing should be accommodated in the larger towns of Piketberg and Velddrif/Laaiplek to ensure sustainable development of all towns. Redelinghuys has a well-developed social infrastructure which should be maintained and further developed to support social development. The town also provides aspects for further development of the tourism industry with the projects as proposed"
AURORA (WARD 6)	"The urban edge of Aurora was maintained as a tight edge similar to the edge proposed in the Bergrivier SDF of 2008. Due to the low growth rate, low development potential of Aurora and the existing vacant erven in town there is no immediate need to provide for additional land for expansion. Any existing waiting list for subsidised housing should be accommodated in the larger towns of Piketberg, Velddrif and Porterville to ensure sustainable development of all towns. The focus of development in Aurora should be on the maintenance and support of infrastructure services and the development of a stronger business node in town. Aurora has a well-developed social infrastructure which should be maintained and further developed to support the social development of especially the youth. The town also provide aspects for further development of the tourism industry with the rural character of town, the beautiful setting against the backdrop of the Aurora Mountain and the Mc Clear beacon to the north of town"
VELDDRIF / LAAIPLEK (WARD 6 &7)	"The urban edge for Velddrif/ Laaiplek was kerbed as tight as possible around the existing edge as in the Bergrivier SDF of 2008 except for two changes on the north and north-eastern sides. Velddrif/ Laaiplek has a well-developed bulk and social infrastructure which should be maintained and further developed to support the town's function in the region. The town also provide aspects for further development of the tourism industry with the projects as proposed"
DWARSKERSBOS (WARD 6)	"The urban edge of Dwarskersbos was maintained as a tight edge with limited area allowed for expansions. The area for expansion was identified around existing developments east of the entry road to create a more functional urban form. The area for residential infill development immediately east of the southern entry road to Dwarskersbos will counteract linear development along the beachfront. This area of expansion is still within walking distance from the beach and will strengthen a more compact urban form. There are ample vacant erven available in Kersbosstrand. The focus of development in Dwarskersbos should be on the maintenance and support of infrastructure services to support the influx of holiday makers over the holiday periods and to development a stronger central business/community node in town. The conservation of the area located between the beach and the road, between Laaiplek and Dwarskersbos should be investigated. A fossil bank has also been identified in this area"

(Volume II: Bergrivier Spatial Development Framework: Strategies and Proposals 2012-2017)

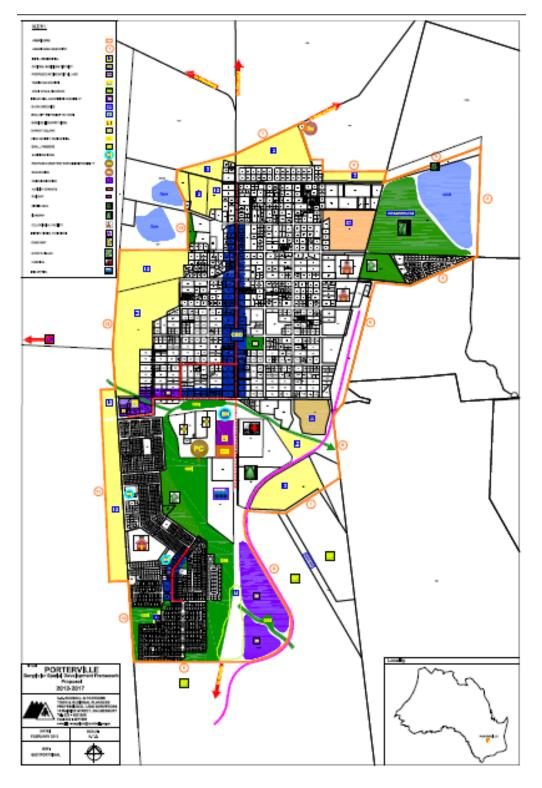


FIGURE 34: SPATIAL DEVELOPMENT: PORTERVILLE

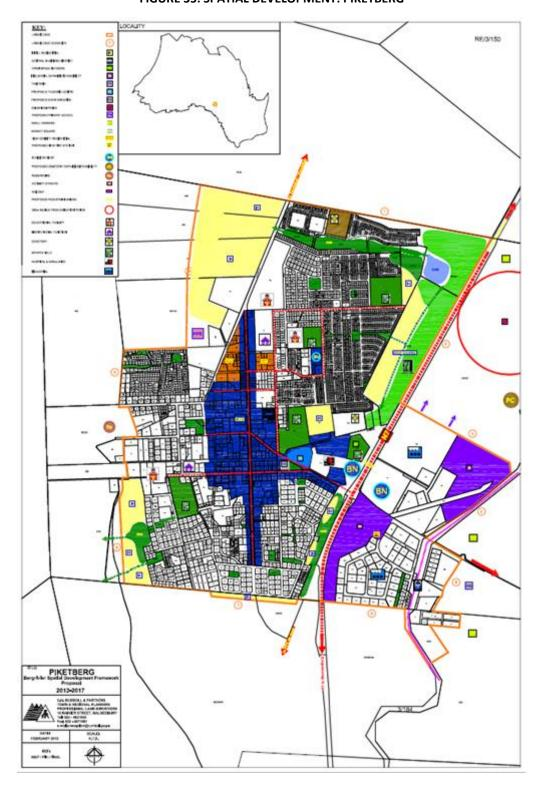


FIGURE 35: SPATIAL DEVELOPMENT: PIKETBERG

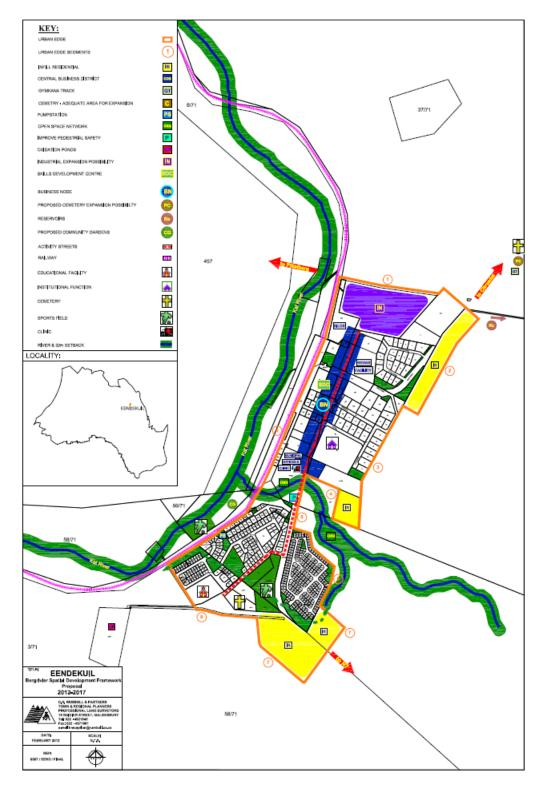


FIGURE 36: SPATIAL DEVELOPMENT: EENDEKUIL

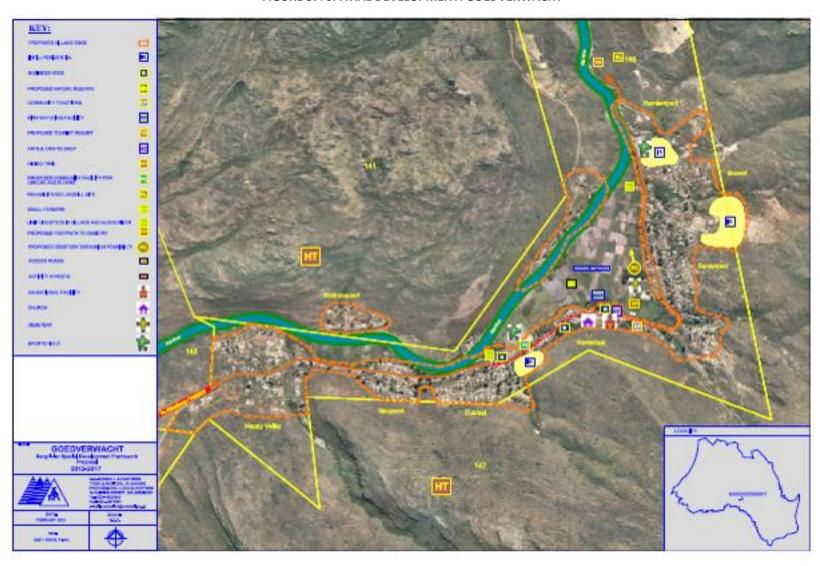


FIGURE 37: SPATIAL DEVELOPMENT: GOEDVERWACHT



FIGURE 38: SPATIAL DEVELOPMENT: WITTEWATER

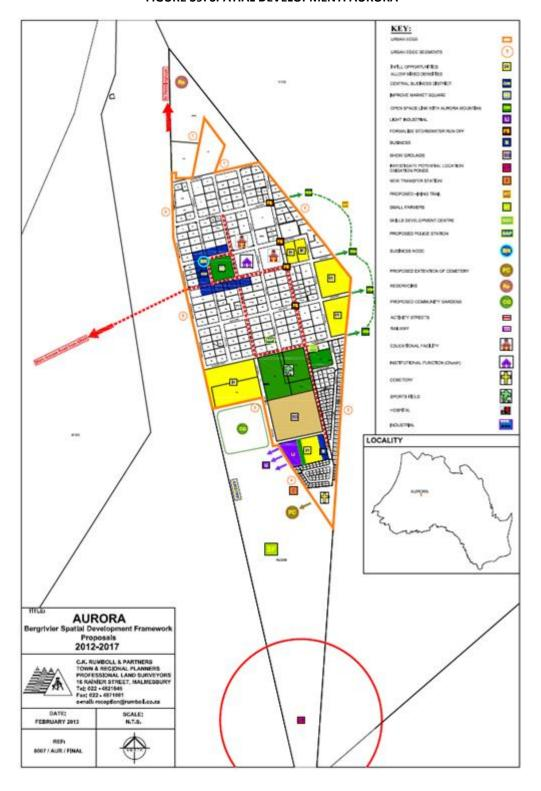


FIGURE 39: SPATIAL DEVELOPMENT: AURORA



FIGURE 40: SPATIAL DEVELOPMENT: REDELINGHUYS

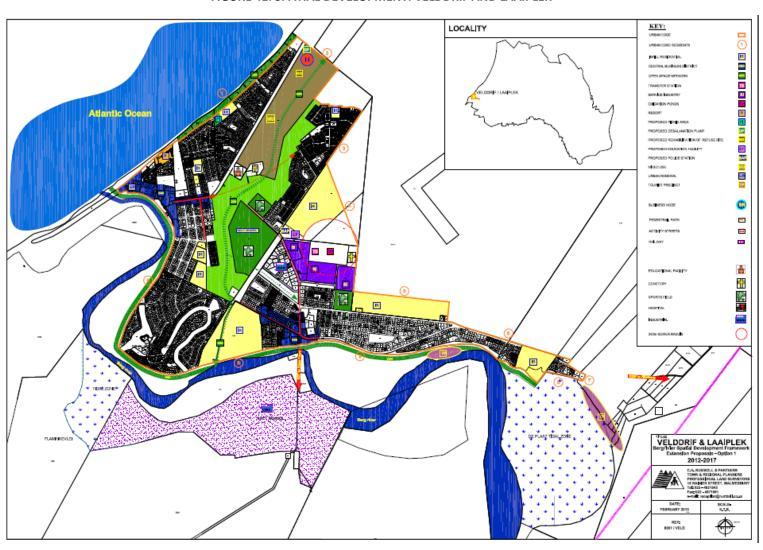


FIGURE 41: SPATIAL DEVELOPMENT: VELDDRIF AND LAAIPLEK

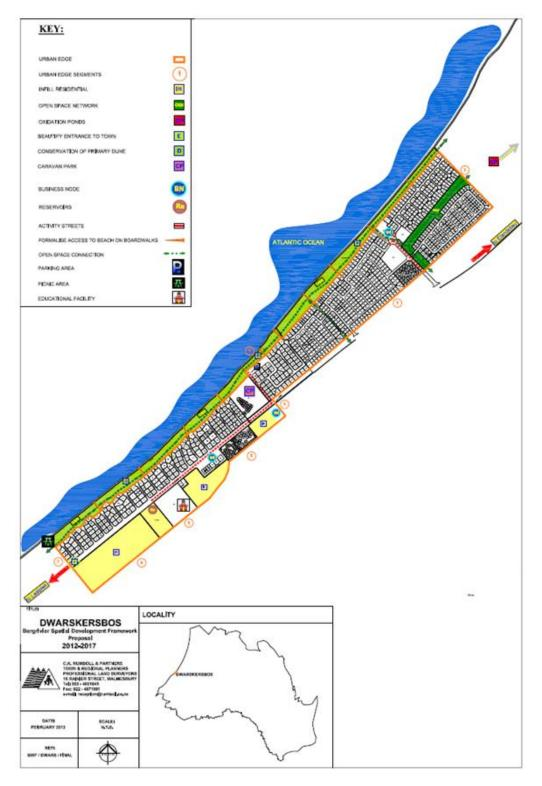


FIGURE 42: SPATIAL DEVELOPMENT: DWARSKERSBOS

## 8.4.2 DISASTER MANAGEMENT PLAN (2015)

#### \* INTRODUCTION

The Municipal Council adopted a Disaster Management Plan (DMP) for the Municipality in 2008. In terms of Section 53(c) of the Disaster Management Act, 2002, (Disaster Management Act 57 of 2002) the plan must be reviewed and updated regularly. The Bergrivier Municipal Disaster Plan was approved on 17 July 2015 by the Mayoral Committee. The current Disaster Management Plan has been reviewed in May 2016 and is available on request. The DM Plan will once again be revised during the 2019/20 financial year.

The Disaster Management Act is a legal instrument that provides coherent and transparent information that aims to reduce minimise and prevent disasters through risk assessment and mitigation strategies. The DMP gives priority to development measures that reduce the vulnerability of disaster prone areas, communities, agriculture and infrastructure. It also promotes disaster management training and community awareness to reduce the vulnerability of communities at risk.

## \* LEGAL FRAMEWORK

Section 53(1) (a) of the Disaster Management Act requires the Municipality to prepare a DMP for its area according to the circumstances prevailing in the area and within the Municipal Disaster Management Framework of the West Coast District Municipality. The Bergrivier DMP must also co-ordinate and align with DMP's of other organs of state. The Municipality must also consult the Community on the preparation or amendment of its DMP.

Section 53(2) (a) of the Disaster Management Act specifies that the DMP must form an integral part of the municipality's IDP and Section 26 (g) of the Municipal Systems Act, 2000 lists "applicable disaster management plans" as core components of an IDP. It would not be practical to include the complete Disaster Management Plan with all its annexure within the IDP, hence the summary.

## \* AIM

The aim of the DMP is to outline a plan of action for the efficient deployment and co-ordination of municipal services, role players and personnel to provide the earliest possible response to a disaster in order to:

- 1. Protect and preserve life and property;
- 2. Minimize the effects of the emergency or disaster on the Bergrivier Municipality;
- 3. Restore essential services.

## \* PURPOSE

The DMP is designed to establish the framework for implementation of the provisions of the Disaster Management Act as well as the related provisions of the Municipal Systems Act, 2000. The purpose of the plan is to outline policy and procedures for both proactive disaster prevention and reactive disaster response and mitigation. This plan confirms arrangements for managing disaster risks and for preparing for, and responding to disasters within the Bergrivier Municipality as required by the Disaster Management Act.

# \* LINKAGE WITH THE INTEGRATED DEVELOPMENT PLAN OF THE BERGRIVIER LOCAL MUNICIPALITY

Both the Municipal Systems Act and the Disaster Management Act require the inclusion of the DMP into the IDP of the Bergrivier Municipality. A separate disaster management plan included in the IDP does not necessarily give evidence of the integration of disaster management into the IDP. All departments and role players submitting input to the content of the IDP must continuously consider the inclusion and integration of disaster risk management into strategies, operational planning and project implementation. Disaster and risk management must also be taken cognisance of in the planning and execution stages of all IDP projects. This will ensure the integration of disaster management into the IDP, and will ensure that all plans and projects are focused on contributing to disaster risk reduction and disaster preparedness – thus reducing the impact of disasters on lives, property, community activities, the economy and the environment.

# \* LINKAGE WITH THE DISASTER MANAGEMENT FRAMEWORK OF THE WEST COAST DISTRICT MUNICIPALITY

The Bergrivier Local Municipality must prepare and execute its disaster management plan within the Disaster Management Framework of the West Coast District Municipality. One of the key performance indicators of the Disaster Management Framework of the West Coast District Municipality is the drafting of detailed Disaster Management Plans by the local municipalities in the District.

## \* STRUCTURE OF THE PLAN

The Municipal Disaster management Plan of the Bergrivier Local Municipality comprises the components indicated in the figure below.

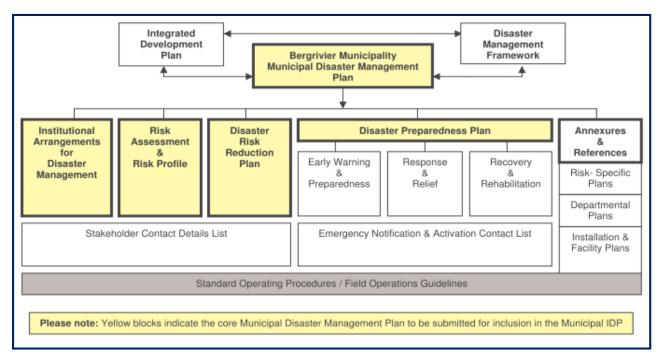


FIGURE 43: COMPONENTS OF THE DISASTER MANAGEMENT PLAN

## **RISK ASSESSMENT**

The following disaster risks were identified during a risk assessment process conducted throughout the West Coast District, including Bergrivier Municipality:

TABLE 85: RISKS REQUIRING RISK REDUCTION AND PREPAREDNESS PLANS

	RISKS REQUIRING RISK REDUCTION PLANS		RISKS REQUIRING RISK PREPAREDNESS (CONTINGENCY) PLANS
0	Fire	0	Fire
0	Drought	0	Drought
0	Road accidents	0	Floods
0	Wind	0	Storms
0	HIV/Aids	0	Wind
0	ТВ	0	Diseases
		0	Food
		0	poisoning
		0	Red tide
		0	Aircraft crash
		0	Storm surges
		0	Hazardous installations
		0	Road accidents
		0	Hazmat incidents – Road, sea and rail
		0	Air pollution
		0	Water pollution
		0	Land degradation
		0	Deforestation

0	Desertification
0	Tornado

A combined Risk Preparedness (Contingency) plan that addresses all of the above was approved as part of the DMP.

Hazards that pose significant threats of disaster to local communities, the region and the country as a whole were identified. These are the types of disasters that could potentially occur within the Municipal Area. The list below describes these hazards and proposes mitigating measures.

**TABLE 86: HAZARDS AND MITIGATION MEASURES** 

HAZARD	DESCRIPTION
Fire	The risk of fires, particularly in the dry season is prevalent throughout the Municipal area. The establishment and staffing of a fire station in Piketberg and the implementation of public awareness initiatives are essential. The establishment of a fire station has been initiated in conjunction with the West Coast District Municipality and a mutual aid agreement concluded for the Fire Fighting function. Bergrivier Municipality is presently in process of appointing of a Chief Fire Officer.
Drought and water supplies	Drought risk is significant throughout the region, particularly in the Sandveld and Coastal areas. The water level in the ground water aquifers has dropped substantially in recent years and in some instances boreholes are no longer productive. Water quality has also declined. In the long term, alternative, sustainable water supplies to the Sandveld and coastal areas are needed. This can be achieved either by desalination plants on the coast or by increasing the capacity of Clanwilliam dam and installing a pipeline to the relevant areas. To limit the current shortages, immediate implementation of a monitoring and control system for the existing boreholes is needed.
Severe weather (storms, wind, rain)	During periods of heavy rainfall in the catchment areas, a number of low-lying areas become inundated. This includes areas of informal housing from time to time. Establishment of the 1:50 and 1:100 year flood-lines along rivers is imperative.
Hazardous materials inci- dents (esp road accidents)	The state of the N7 and the currently unmonitored transportation of hazardous materials create a risk of accidents and exposure to contamination. Implementation of co-operative monitoring of heavy vehicle movements and load identification between the neighbouring traffic authorities is needed to reduce the risk of accidents and spillage. The upgrading of the N7 has just been completed and the road is now at a level that is conducive to the traffic it carries.
Red Tides	The annual phenomenon of rapid increase in the concentration of phytoplankton in the water along the coast results, at times, in the crayfish leaving the water in vast numbers and impacts on the fishing industry as a whole.
Power Outages	The problems experienced by Eskom and the projected inability to meet future demands indicate that power outages are likely to occur on an on-going, if erratic basis. It is therefore imperative that emergency power facilities are put in place to maintain essential services. These include water and sewage treatment facilities.

HAZARD	DESCRIPTION
Chronic Disaster	Chronic conditions relating to, inter alia, primary health, disease, unemployment, poverty, HIV/Aids, TB and substance abuse are of major social consequence. The situation in the country as a whole and in the Western Cape in particular is well documented. Community and local government-driven initiatives are needed to improve and maintain public awareness and to alter mind-sets with respect to responsible medication. Job creation and self-help initiatives will need to be financed and managed.

#### \* RISK REDUCTION PLANS AND CAPACITY

Risk reduction plans that make provision for prevention and mitigation strategies have been compiled through a participative process, but have not been vetted or submitted to feasibility studies. The risk reduction plans outlined in the DMP and its annexures which are implementable must be considered for inclusion within the IDP projects of the Municipality, and if included must be budgeted for in terms of the operating and capital budgets of the Municipality. Each project should be evaluated to determine which Municipal Department should lead its implementation. Where the proposed project falls outside the mandate of the Municipality, the Municipality should establish a lobbying and monitoring mechanism to motivate the need for the project through the correct governmental or societal sector and track progress on the project. It is anticipated that many projects will need to be executed on a partnership level, and in such cases the Municipal Department responsible for service delivery partnerships should take the lead with support from Bergrivier Disaster Management.

The organizational structure for risk reduction within the Municipality includes Bergrivier Disaster Management, the Disaster Management Advisory Forum, the Interdepartmental Disaster Management Committee, Departmental Nodal Points, Departmental Planning Groups, Risk Reduction Project Teams and Preparedness Planning Groups. The Municipality must be committed to disaster risk reduction in its entirety. On-going capacity building programmes will be required to ensure the availability of adequate capacity for risk reduction.

#### \* EARLY WARNING SYSTEMS

Early warning of disasters is co-ordinated through the West Coast District Municipality Disaster Management Centre. The South African Weather Services (SAWS) forward regularly early warning signs to the Municipality.

## \* INSTITUTIONAL ARRANGEMENTS

Shared responsibility for Disaster Management

The responsibility for reducing disaster risk, preparing for disasters, and responding to disasters is shared among all departments and employees of the Bergrivier Municipality, all departments and employees of the West Coast District Municipality with service delivery responsibilities within the Bergrivier Municipality, all Provincial and National Departments and Agencies operating within the Municipality, all sectors of society within the Municipality and, most importantly, all the residents of the Municipality.

## Nodal points for Disaster Management

Disaster risk management is everybody's responsibility, and each Municipal Department must assign a person or section to be the nodal point for Disaster Management activities in that Department. The same applies to National and Provincial Departments and Agencies operating within the Municipality.

## Departments with primary responsibility for specific hazards and disaster risks

Where a Department has primary responsibility for a specific hazard, the Department's role in disaster risk management for that specific hazard will be more than mere participation. It will be required to lead risk reduction as well as preparedness activities due to its expertise in the field.

## Assignment of responsibility to deal with specific disaster risks

Departments that are responsible for specific services in normal conditions will remain responsible for such services during disasters. The declaration of a state of disaster and the tighter co-ordination instituted during disasters does not absolve any agency of its assigned responsibilities. The DMP and legislation assigns responsibility for most disaster risks to specific departments or functions.

## Corporate Disaster Risk Management Structure for the Bergrivier Municipality

The corporate disaster management structure for the Bergrivier municipality must deal with both pro-active and reactive disaster management issues and encompasses more than the Department which is responsible for the function.

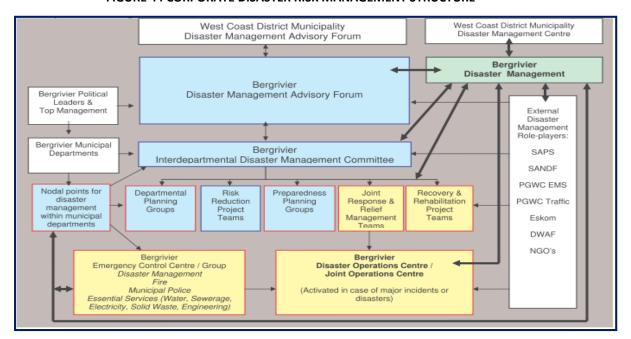


FIGURE 44 CORPORATE DISASTER RISK MANAGEMENT STRUCTURE

The corporate structure includes the following elements:

## \* Bergrivier Disaster Management

The Disaster Management Section of the Bergrivier Municipality must aim to prevent or reduce the risk of disasters, mitigate the severity or consequences of disasters, prepare for emergencies, respond rapidly and effectively to disasters and implement post-disaster recovery and rehabilitation within the Municipality by monitoring, integrating, coordinating and directing the disaster risk management activities of all role players. The slogan "Disaster Management is everybody's business" will be the core principle in each of the Departments of the Bergrivier Municipality. The management structure will plan to maintain existing services and to adapt and deal with the changed circumstances during major incidents or disasters.

## \* Municipal Disaster Management Advisory Forum

The Head Disaster Management attend quarterly the District Advisory Forum as stated in Section 51 of the Disaster Management Act.

## \* Interdepartmental Disaster Management Committee

This is an internal co-ordination forum at management level where instructions from the Advisory Forum can be implemented and tracked. It also serves as a co-ordination forum for disaster management issues within the Municipality. This role can be performed by the top management team of the Municipality, thus reducing the complexity of the disaster management structure.

## \* Departmental Planning Groups

Departmental Planning Groups should be established to deal with internal disaster management issues such as the compilation of departmental disaster management plans and contingency plans for facilities and services of the department. The Departmental disaster management nodal points of such Departments will be involved in these planning groups.

## \* Risk Reduction Project Teams

A multi-disciplinary project team should be convened to address and reduce specific disaster risks. These project teams can also be convened to address specific risk-mitigation issues during the post-disaster recovery and rehabilitation phase or the pre-disaster risk reduction and preparedness phase. Such Teams will determine their own terms of reference and deliverables in consultation with Disaster Management Committee (DMC), and will be responsible for planning, managing and completing multi-disciplinary projects. Project teams under line functions can be convened to take responsibility for activities that address the casual factors of a disaster/incident. Such teams will receive a brief from and report back to the Disaster Manager, and work in close co-operation with the DMC.

## \* Preparedness Planning Groups

This is a multi-disciplinary planning group convened to ensure a high level of preparedness for a specific disaster risk, convened by the primary role-player for the risk and supported by Disaster Management.

## \* Joint Response & Relief Management Teams

Mostly flowing from a preparedness planning group, a team that is mobilized to deal with the immediate response and relief required during or immediately after of major incidents and disasters.

# \* Recovery & Rehabilitation Project Teams

These are project teams managing recovery and rehabilitation after disasters. Departments who are responsible for the maintenance of specific infrastructure are also responsible for the repair or replacement of such infrastructure after disasters. Disaster recovery and rehabilitation must focus on risk elimination or mitigation.

## \* Bergrivier Emergency Control Centre/Group

This is the centre or group providing 24-hour emergency standby that is responsible for day-to-day emergency responses by Municipal Departments and the establishment of strategic communication links.

## \* Bergrivier Joint Operations Centre (JOC)

This is a facility equipped to serve as command and coordination centre during disasters, where the Joint Response & Relief Management Team will convene. Alternative facilities should be identified as back-up to the primary JOC. The JOC/ECC team will be responsible to assess, evaluate and co-ordinate all actions in all phases of the incident. Each line function will be responsible for the implementation of its own departmental disaster plan but the JOC/ECC team will ensure co-ordination and support between Municipal Departments and external bodies. The Joint Operational Centre/Emergency Control Centre will consist of the following:

TABLE 87: COMPOSITION OF JOINT OPERATIONAL CENTRE / EMERGENCY CONTROL CENTRE

INTERNAL	EXTERNAL BODIES
<ul> <li>Municipal Manager</li> <li>Director: Technical Services</li> <li>Director: Corporate Services</li> <li>Director: Financial Services</li> <li>Director Community Services</li> <li>Manager: Planning and Development</li> <li>Manager Public Safety (Public Protection)</li> <li>Chief Fire Officer (Head: Disaster Management)</li> <li>Chief Traffic</li> </ul>	<ul> <li>West Coast Disaster Management Centre</li> <li>Emergency Medical Services</li> <li>SAPS</li> <li>Governmental departments</li> <li>Representatives from other bodies as required</li> </ul>

## RISK ASSESSMENT OF HIGH RISK PROJECTS CONTAINED IN THE IDP

High risk projects contained in this IDP were assessed against known prevailing disaster risks and the necessary preparedness / prevention / mitigation and response plans identified and instituted for projects on the Capital Programme over R 500 000.

## **TABLE 88: IDP PROJECT RISK ASSESSMENT**

PROJECT	TOWN	2016/17	STAKEHOLDERS	RISK DESCRIPTION	RISK RATING	RISK REDUCTION  (PREVENTION/MITIGATION/PREPAREDNESS)  ACTIONS IDENTIFIED AND/OR TAKEN	COMMENTS BY DISASTER MANAGEMENT
Build new reservoir	₩Đ	7,096,200	Consumers Service providers Province (funder)	Delays,  Complex supply chain procedures	High	Proper planning     Effective contract management     Internal communication on complexities of civil contracting	Identified risks adequately addressed
Upgrade water infrastructure	₽₩	<del>2,961,470</del>	Service providers Province (funder)	Delays,  Complex supply chain procedures	High	Proper planning     Effective contract management     Internal communication on complexities of civil contracting	Identified risks adequately addressed
Weighbridge (Refuse removal)	BR	650,000	Community Province	<del>Delays</del>	Low	Proper planning	Identified risks adequately addressed
Driver's Licence Test Yard for	PB & PV	750,000	Community	Delays	Low	o Proper planning	Identified risks adequately addressed
Reseal/Construction of streets	BR	2,000,000	Community	Availability of material, weather, damage claims	Low	<ul> <li>Pavement management system</li> <li>Resealing programme rolled out annually</li> </ul>	Identified risks adequately addressed
Upgrade Cricket Grounds	BR	<del>702,378</del>	Sport clubs  Community  Service providers	Lack of technical expertise, Compulsory allocation from MIG – must be used on sport irrespective of other more pressing infrastructure needs	Low	<ul> <li>→ Proper inter-departmental planning</li> <li>→ Effective contract management</li> </ul>	Identified risks adequately addressed

PROJECT	TOWN	2016/17	STAKEHOLDERS	RISK DESCRIPTION	RISK RATING	RISK REDUCTION  (PREVENTION/MITIGATION/PREPAREDNESS)  ACTIONS IDENTIFIED AND/OR TAKEN	COMMENTS BY DISASTER MANAGEMENT
			Province (funder)				
Upgrade Sports Fields	BR	1,055,952	Sport clubs Community Service providers Province (funder)	Lack of technical expertise, Compulsory allocation from MIG – must be used on sport irrespective of other more pressing infrastructure needs	Low	<ul> <li>Proper inter-departmental planning</li> <li>Effective contract management</li> </ul>	Identified risks adequately addressed
Electricity Network Renewals	BR	800,000	Community	Damage claims if supply is irregular	High	<ul> <li>Proper planning</li> <li>Annual electrical infrastructure replacement programme</li> </ul>	Identified risks adequately addressed
Replacing conventional electricity meters with prepaid	BR	750,000	Community	Loss of income if not replaced	High	<ul> <li>Pre-paid replacement programme to mitigate electricity losses</li> </ul>	Identified risks adequately addressed
Bulk Services Upgrade to Monte Bertha	PV	1,500,000	Community	Damage claims if supply is irregular	High	<ul> <li>Proper planning</li> <li>Annual electrical infrastructure replacement programme</li> </ul>	Identified risks adequately addressed
Electrification of Albatros Development 100 RDP Houses	VD	6 000 000	Beneficiaries, Province (Funding housing)	Unrest, Financial risks	Medium	o Proper planning	Identified risks adequately addressed
Housing	BR	38,550,000	Beneficiaries, Province (funder)	Unrest	High	<ul> <li>Multi – disciplinary PRT Team comprising various specialists meets regularly to plan and monitor project.</li> </ul>	Identified risks adequately addressed

PROJECT	TOWN	2016/17	STAKEHOLDERS	RISK DESCRIPTION	RISK RATING	RISK REDUCTION  (PREVENTION/MITIGATION/PREPAREDNESS)  ACTIONS IDENTIFIED AND/OR TAKEN	COMMENTS BY DISASTER MANAGEMENT
				Financial risks		<ul> <li>Establishment of Community housing committee</li> <li>Communication with Community</li> </ul>	
Microsoft volum Licensing	PB	600,000	Administration, Community	Ineffective use of technology creates weakness in the enterprise	High	Standardization strategy	Identified risks adequately addressed
Enlarge recycling building	, VD	500,000	Community	Non-compliance (MEMA Waste Act)	Medium	<ul><li>Proper planning</li><li>Effective contract management</li></ul>	Identified risks adequately addressed
WWTW	VD	12 575 000	Consumers  Service providers  Province (funder)	Delays,Complex supply chain procedures	High	<ul> <li>Proper planning</li> <li>Effective contract management</li> <li>Internal communication on complexities of civil contracting</li> </ul>	Identified risks adequately addressed

## 8.4.3 STRATEGIC RISK MANAGEMENT PLAN

Section 62(1) (c) of the MFMA requires the Accounting Officer to ensure that the Municipality has an effective, efficient and transparent system of financial and risk management that is supported by a system of internal control. Section 165(2) (b)(IV) requires the Internal Auditor to advise the Accounting Officer and the Audit Committee on risk and risk management. A Risk Register has been compiled and is reviewed on an annual basis. Risks are managed through an internet based risk management system. Reports on risk management are submitted to the Risk Committee on a quarterly basis.

## 8.4.4 COMMUNITY SAFETY PLAN

The Mayoral Committee approved the plan on 23 June 2015. Of particular significance is that many of the activities contained in the plan will require co-operation from other organs of state.

The Vision of the Plan is:

A community where residents have job opportunities and permanent employment; (have the) opportunity to own property; (are) empowered to be able to send their children to high quality education institutions; (have a) stronger sense of community; a place to practice their religion freely; and streets are cordoned off and monitored by the neighbourhood watches.

The overarching objective of the Plan is:

Bergrivier is a cohesive, safe and inclusive community with opportunities for all residents.

Sub objectives of the Plan are:

- \* To establish a functional and inclusive community safety forum & other community safety consultation mechanisms in Bergrivier;
- \* To improve infrastructure, municipal services and facilities that contributes to a safe Bergrivier;
- \* To reduce substance and alcohol abuse in Bergrivier;
- \* To improve community cohesion in the Bergrivier Community;
- \* To improve child protection services;
- To improve learning and create employment opportunities for young people;
- \* To improve police service delivery;
- \* To reduce the levels of domestic violence in the community;
- \* To create safe and developmentally appropriate recreational facilities;
- \* To reduce incidences of cruelty towards animals (maltreatment and fighting); and
- \* To improve road safety.

The complete Bergrivier Community Safety Plan is available as an electronic link when the IDP has been developed in an electronic format. However the outcomes and activities of the plan can be summarized as follows:

#### TABLE 89: COMMUNITY SAFETY PLAN OUTCOMES AND ACTIONS

## 1 TO ESTABLISH A FUNCTIONAL AND INCLUSIVE COMMUNITY SAFETY FORUM & OTHER COMMUNITY SAFETY CONSULTATION MECHANISMS IN BERGRIVIER.

PROBLEM	OUTCOME	ACTIVITY	RESPONSIBLE
High levels of crime and violence and feelings of being unsafe.	<ul> <li>A functional Community Safety Forum has been established</li> <li>Safety plans are formulated, implemented and regularly reviewed and updated</li> <li>Participation and accountability of community in the community safety efforts/structure is achieved</li> <li>Interdepartmental and cross departmental collaboration is achieved in the implementation of the community safety plan</li> <li>All community members are aware of community safety processes and structures</li> <li>Roles and responsibilities defined and members/departments/organisations are aware of their roles and responsibilities</li> <li>Ensure accountability and positive participation of all community members.</li> </ul>	<ul> <li>Ensure buy-in of all stakeholders to implement and promote the Bergrivier safety strategy.</li> <li>Ensure on-going community and stakeholder engagement, problem analysis and planning and through regular CSF meetings.</li> <li>Bi-annual feedback given to community members on the status of implementation.</li> <li>Conduct inter-departmental meetings to facilitate inter-departmental and cross departmental collaboration and communication.</li> </ul>	- Community members - Bergrivier Local Municipality - SAPS - Community Leaders - CPF - DBE - DOH - DSD - DCS - DOJ - Neighbourhood Watch groups - Schools/School Principal - DOCS

## 2 TO IMPROVE INFRASTRUCTURE, MUNICIPAL SERVICES AND FACILITIES THAT CONTRIBUTES TO A SAFE BERGRIVIER.

PROBLEM	OUTCOME	ACTIVITY	RESPONSIBLE

Infrastructural factors influencing residence feelings of safety	<ol> <li>Hotspot areas are well-lit at night and maintained</li> <li>Homeless residents have improved access to shelter</li> <li>Enhanced understanding of the extent of backyard dwellers in Bergrivier.</li> <li>Increased number of houses with running water.</li> <li>Improved knowledge on living greener.</li> </ol>	•	Roll-out street lighting in those areas not currently served/ in crime hotspot areas. Increase in building of homes for residents. Obtain knowledge/information on the amount of backyard dwellers and conditions in which they live in. Improve sanitary services (Water, sewage and waste management). Endorse recycling campaigns and education on living greener with school children and community members in general. Continuous media coverage on living greener. Crime hotspots are cleared of any obstructions and well lit. Neighbourhood watch and the SAPS officials regularly visit identified crime hot-spots.	M M Ui Au	ne Bergrivi unicipality anagement rban uthorities) APS DCS	(Waste
---	---	---	--	--------------------	--	--------

## 3 TO REDUCE SUBSTANCE AND ALCOHOL ABUSE IN BERGRIVIER

PROBLEM	OUTCOME	ACTIVITY	RESPONSIBLE
High levels of substance use and substance related crime	<ol> <li>Increased knowledge on the effects of alcohol and illicit substance abuse.</li> <li>Illegal shebeens are closed-down.</li> <li>Liquor laws are strictly enforced.</li> <li>Greater access to and increased utilisation of psychosocial support services for people addicted to substances.</li> <li>Improve rehabilitation sector within hospitals (Consider capacity as well as the level of services</li> </ol>	<ul> <li>Undertake research detailing the correct zoning for liquor outlets</li> <li>Collect data and information from the SAPS of all the liquor outlets (legal and illegal).</li> <li>Continuously update information on the liquor outlets.</li> <li>Designate a group (Preferably the CPF) to assist the SAPS to ensure that the liquor license holders retain their licenses and operate within rules and regulations.</li> <li>Daily visits to legal shebeens to monitor the trading hours.</li> <li>Daily visits to legal (and illegal) shebeens to remove children under the age of 18 years.</li> <li>Eradicate ALL illegal/unlicensed shebeens.</li> <li>Consult all liquor tradesmen on a quarterly basis.</li> <li>Establish and facilitate Alcoholic Anonymous (AA) and Narcotics Anonymous (NA) meetings.</li> <li>Establish effective and accessible rehabilitation centres.</li> <li>Implement evidence-based substance abuse programmes by the DSD and the DoH.</li> <li>Establish designated clinic rooms for psychiatric patients.</li> <li>Create awareness campaigns around the effects of alcohol misuse.</li> <li>Create greater awareness on the impact of illicit drug use.</li> <li>Distribute materials to educate pregnant mothers on the impact of using alcohol during pregnancy</li> </ul>	<ul> <li>The Bergrivier Local Municipality</li> <li>CPF</li> <li>Community Safety Forum (CSF)</li> <li>Liquor Traders/Tavern Owners</li> <li>DBE</li> <li>DOH</li> <li>DSD</li> <li>CBO</li> <li>FBO</li> <li>Churches</li> <li>DoCS</li> </ul>

<ul> <li>Education initiatives on FAS.</li> <li>Have regular media coverage on the topic of alcohol abuse, drug addition, FAS and the services to help with addiction in the Bergrivier communities.</li> <li>School workshops on alcohol use, drug use, addiction, teenage</li> </ul>	
pregnancy and FAS.	

## 4 TO IMPROVE COMMUNITY COHESION IN THE BERGRIVIER COMMUNITY.

PROBLEM	OUTCOME	ACTIVITY	RESPONSIBLE
Lack of community cohesion and poor morale	<ol> <li>Community members are well connected and aware of community processes, events and concerns.</li> <li>Increased community participation in community activities.</li> </ol>	<ul> <li>Promote and expand existing community and youth activities.</li> <li>Create and implement new activities that are relevant for community cohesion and trust. These activities need to be run jointly by FBOs, CBOs and other stakeholders in the area to foster shared responsibility for safety within the community. For instance, house/street with the best garden campaign/competition or communities should hold annual fundraisers for scholarships.</li> <li>Initiate 'Know your neighbour campaign/competitions.'</li> <li>Ensure that all community programmes and community initiatives are conducted within the regulations drafted by the SAPS, Community Safety Forum and the Municipality.</li> <li>Establish electronic community forums. For instance internet blogs where community members can post there safety concerns anonymously.</li> <li>Increase church-based community activities to create awareness and promote social connectedness.</li> <li>Improve home visitation by church leaders.</li> <li>Conduct personal development workshops to community leaders and then to the community.</li> </ul>	<ul> <li>FBO</li> <li>CPF</li> <li>DSD</li> <li>CBO</li> <li>Churches</li> <li>Tavern owners</li> <li>Schools</li> <li>Department of Sports, Arts and Recreation</li> <li>Community leaders</li> </ul>

## 5 TO IMPROVE CHILD PROTECTION SERVICES.

PROBLEM	OUTCOME	ACTIVITY	RESPONSIBLE
High levels of child abuse and neglect	<ol> <li>Safer school grounds for learners, educators and other school staff</li> <li>School learners feel empowered to report experiences of abuse</li> </ol>	Establish safe afterschool facilities	- DoH - DSD - Educators - CBOs

<ol> <li>School authorities are empowered and know how to respond appropriately to cases of abuse that are reported to them</li> <li>There are registered &amp; well managed places of safety</li> <li>Increased access to state health care professionals</li> <li>Police, social workers and social auxiliary workers are adequately trained to identify &amp; manage cases of child maltreatment.</li> <li>Reported cases of child abuse and neglect are well managed.</li> <li>Increased awareness of violence against children.</li> </ol>	<ul> <li>Establish functional places of safety and safety parents, children's homes.</li> <li>Increase/improve access to state psychologists and health professionals that are involved in cases of child abuse and neglect.</li> <li>Train police and social auxiliary workers on dealing with cases of child abuse.</li> <li>Educate and create awareness around the signs and symptoms and the appropriate responses to child abuse.</li> <li>Ensure that places of safety and foster homes are safe and safety parents are well trained to deal with children who are victims of child abuse and neglect.</li> <li>Improve follow-ups and monitoring of child abuse cases.</li> <li>Improve investigation of child abuse cases by SAPS and Social Workers.</li> <li>Offer parenting skills workshops.</li> </ul>
---	--

## TO IMPROVE LEARNING AND CREATE EMPLOYMENT OPPORTUNITIES FOR YOUNG PEOPLE.

PROBLEM	OUTCOME	ACTIVITY	RESPONSIBLE
Low levels of education and unemployment amongst young people	<ol> <li>Girl learners feel empowered to make decisions around their learning/education</li> <li>Increase in the number of functional ECD centres</li> <li>ECD centres provide quality services</li> <li>Educators are trained on positive discipline</li> <li>Schools have fully functional school safety teams</li> <li>Teachers, principals &amp; the SMT are trained on school safety</li> <li>Programmes established to integrate out of school youth</li> <li>School learners have access to adequate nutrition through feeding schemes</li> <li>All children receive immunisation.</li> <li>Improved school attendance.</li> </ol>	<ul> <li>and economically active individuals.</li> <li>Create awareness of tertiary institutions and bursaries/student loan available.</li> <li>Promote female empowerment and education.</li> <li>Improve ECD centres</li> <li>Establish ECD activities in all regions (incl. playgroups and homebased ECD facilities).</li> <li>Improve awareness of the importance of ECD.</li> </ul>	<ul> <li>DBE</li> <li>DSD</li> <li>Department of Labour (DoL)</li> <li>Bergrivier Local Municipality</li> <li>ECD centres</li> <li>Schools</li> <li>DoH</li> <li>Department of Travel and Tourism (DoTT)</li> </ul>

•	•	Career guidance counselling should be given to learners in senior	
		years of high school.	
•	•	Establish skills development education programmes in order to	
		create more jobs.	
•	•	Implement mentorship initiative and job placement programme.	

## 7 TO REDUCE THE LEVELS OF DOMESTIC VIOLENCE IN THE COMMUNITY

PROBLEM	OUTCOME		ACTIVITY		RESPONSIBLE
	Awareness raised on domestic violence	•	Establish a female-centred multi-agency domestic violence	-	Women's Groups
	2. Women are empowered to make decisions		forum.	-	DoH
93	3. Victims feel empowered to report experiences of	•	Develop mechanisms for women to anonymously report	-	SAPS
<u>е</u>	domestic violence.		experiences of domestic violence.	-	CPFs
violence	4. Women and girls have knowledge about and have access	•	Offer services and support to victims of domestic violence	-	DSD
ţi	to support services for victims of abuse.	•	Provide educational programmes on the short and long term	-	Churches
Jes			effects of domestic violence.	-	CBOs
of domestic		•	Establish or facilitate the use of services offered to families and victims of domestic violence.	-	FBOs
High levels		•	Establish safe havens for women who are victims of domestic violence		
High		•	Offer counselling services to couples, families and perpetrators/victims of domestic violence		
		•	Support groups for victims, children and perpetrators of domestic		
			violence.		

## 8 TO IMPROVE POLICE SERVICE DELIVERY.

PROBLEM	OUTCOME	ACTIVITY	RESPONSIBLE
Poor police service delivery	<ol> <li>The role of police in social crime prevention is clarified.</li> <li>Improved police visibility and patrolling.</li> <li>Improved human resources for policing.</li> <li>Adequate training on dealing with and investigation into child abuse and neglect.</li> <li>Improve relationships between the SAPS and the community.</li> </ol>	<ul> <li>Clarify roles of police officers in the community safety plan.</li> <li>Improve police visibility and patrolling at the hotspots specifically and at the times when community members are most vulnerable.</li> <li>Adequate training on dealing with and investigating child abuse and neglect.</li> <li>Train and employ additional police officers.</li> <li>Collectively prioritise crime prevention concerns.</li> <li>Conduct refresher sessions for the police on legislation such as the Domestic Violence Act and child protection.</li> </ul>	<ul> <li>SAPS</li> <li>Bergrivier Local Municipality</li> <li>DSD</li> <li>Child Protection Agencies</li> <li>Community Safety Forum</li> </ul>

	•	Review roles and responsibilities between SAPS and social workers and where they overlap clearly define the roles of each.	

## 9 TO CREATE SAFE AND DEVELOPMENTALLY APPROPRIATE RECREATIONAL FACILITIES

PROBLEM	OUTCOME	ACTIVITY	RESPONSIBLE
Lack of recreational services for young people	<ol> <li>Better understanding of the needs and priorities of young people.</li> <li>Youth facilities are accessible, utilised and well managed.</li> <li>The provision of recreational activities and facilities that youth are interested in.</li> </ol>	<ul> <li>Do a survey with youths and children to inform the development of any recreational facility (Voice of young people is key) and activities they are interested in getting involved in.</li> <li>Provide facilities that can be used by young people, for instance sports fields and youth centres</li> <li>Measures to encourage the participation of young people in the provided activities and facilities should be implemented.</li> <li>Ensure that these youth centres are well managed and controlled by adults</li> <li>Establish and ensure youths and children's participation in different youth clubs (different sports clubs, chess groups etc.).</li> <li>Increase number of life skills programmes for youths that discuss issues such as drug abuse, teenage pregnancy, bullying, cyberbullying, sexual harassment, depression, safe ICT practices etc.</li> <li>Provide personal development skills to sports coaches so they can impart the same skills to their young sports members.</li> </ul>	<ul> <li>Department of Sports, Arts and Culture</li> <li>Bergrivier Local Municipality</li> <li>CBO's</li> <li>SAPS</li> <li>DSD</li> <li>Churches</li> <li>Schools</li> <li>DBE</li> </ul>

# 10 TO REDUCE INCIDENCES OF CRUELTY TOWARDS ANIMALS (MALTREATMENT AND FIGHTING).

PROBLEM	OUTCOME	ACTIVITY	RESPONSIBLE
Concerning levels of animal fighting	<ol> <li>Awareness raised on animal maltreatment.</li> <li>Efficient and accessible reporting mechanism for animal maltreatment is in place.</li> </ol>	<ul> <li>Improve neighbourhood patrolling by SAPS and CPFs.</li> <li>Create awareness on animal maltreatment.</li> <li>Establish animal control forums.</li> <li>Establish reporting mechanisms for suspected animal abuse.</li> <li>Endorse humane treatment of animals.</li> <li>Create awareness campaign on humane treatment of animals.</li> </ul>	<ul> <li>SAPS</li> <li>Neighbourhood watches</li> <li>Society for the Prevention of Cruelty to Animals (SPCA)</li> </ul>

## 11 TO IMPROVE ROAD SAFETY

PROBLEM	OUTCOME	ACTIVITY	RESPONSIBLE
Reckless driving and speeding	<ol> <li>Reduced speeding.</li> <li>Improved knowledge of traffic laws.</li> <li>Responsible use of the road by all drivers and pedestrians (road accidents often happen when pedestrians use the road while under the influence of alcohol)</li> <li>Ensure roads are well maintained – i.e. potholes fixed etc. since that also impacts road safety</li> <li>Reduced trafficking of drugs on the roads</li> </ol>	<ul> <li>More roadblocks on N7 and West Coast road.</li> <li>Improve road conditions (Especially the West Coast road).</li> <li>Install traffic lights on roads identified as high-speed areas.</li> <li>Improve road signage (including road names, stops signs etc.).</li> <li>Install speed cameras on high speed roads.</li> <li>More speed humps are placed on road around schools and ECD facilities.</li> <li>Initiate scholar patrols at schools to ensure the safety of learners.</li> <li>Increase in vehicle roadworthiness checks.</li> <li>Establish a dedicated truck stop that is well monitored by law enforcement agents.</li> </ul>	<ul> <li>Department of Transport (DoT)</li> <li>Traffic Department</li> <li>Municipality</li> </ul>

This plan will be revised during the 2019/20 financial year

## 8.4.5 HOUSING PIPELINE

The Municipal Council approved a new Housing Pipeline (HP) on 28 August 2012, and appointed a Professional Resource Team (PRT). PRT's are part of a new approach by the Department of Human Settlement to make a significant contribution to the planning and implementation of human settlements through a range of professional service providers. The service of the PRT'S will be rendered as an extension of the Human Settlement Department's function at municipalities where the need exists. The following table depicts the implementation of the Housing Pipeline which has I is currently under revision..

The housing strategy and revised pipeline (2018-2028) was approved by the Executive Mayoral Committee on 25 September 2018 with the understanding / consideration of the following:

- that the framework for the proposed integrated housing strategy and policies is approved;
- that approval is given for scheduling projects over the MTEF and beyond, as contained in Appendix
   A (of the report);
- that the Municipal Manager and the Director of Community Services are authorized to initiate the
  housing buy-out negotiations of Mooiplaas (Piketberg) and Uitvlug (Porterville) and to conclude a
  land availability agreement, subject to future project approval by the province which will also have
  to provide for buying the land;
- that Mooiplaas will be the priority, as the largest percentage of people are on the Piketberg waiting list;
- that the submission of project initiation documents for (Piketberg 156) and (Porterville 171) are supported by Council;
- That the administration continues to identify an additional piece of land in Piketberg so that a shortterm housing project can be launched;
- that additional studies are done regarding FLISP housing along N7 (46) and Watsonia, Piketberg (50) and that a complete report is submitted to the Council as soon as possible;
- that approval for the concept of a large project (+ 2 500 units) in a mixed development across the three major towns (Piketberg, Velddrif and Porterville) and scheduled over a period of 10 years, and as a catalyst project registered at the Province.

TABLE 90: HUMAN SETTLEMENTS PIPELINE (Subject to revison) FOR 20 YEAR PERIOD

Housing Priorities												
Priority	Project	Town	Start	End	Capacity Until							
1	GAP	GAP PB Jul 18 .		Jul 19	46							
2	IRDP	P EK Jul 18 Ju		Jul 19	23							
3	GAP	PV De		Des 20	20							
4	IRDP	РВ	Jul 20	Jul 21	100							
5	IRDP	PV Des 21		Des 22	100							
6	GAP	РВ	Des 21 Des 22		20							
7	IRDP	VD	Jul 23	Jul 24	100							
8	IRDP	IRDP PV Jul 26 Jul 27			100							
9	IRDP	IRDP AU Des 27 Des		Des 28	20							
10	IRDP	IRDP PB		Des 28	100							
11	GAP	GAP PB		Jul 30	20							
12	IRDP	PV	Jul 33	Jul 34	100							
<b>13</b> IRDP PB Des 27 Des 28			100									

			NTEF1		MTEF 2		MTEF 8			Required				Roads &				
No	Place	of Units Requir	2018	2018	2020	2021	2022	2023	2024	2026	2028	Area	Electricity (R)*	Water (R)*	Sewerage R*	Stormwater (R)*	Solid Waste R*	Total
									@35 du/Ha									
1	Piketberg	1977	0	0	156	46	50	200	300	400	400	68	R 0,00	R 0,00	R 0,00	R 0,00	R 0,00	R 0,00
2	Velddrif	1314	0	89	100	100	200	200	200	200	200	38	R 0,00	R 0,00	R 0,00	R 0,00	R 0,00	R 0,00
3	Porterville	1117	0	0	171	100	200	200	200	200	200	32	R 0,00	R 0,00	R 0,00	R 0,00	R 0,00	R 0,00
4	Aurora	67	0	0	0	0	0	0	0	0	0	2	R 0,00	R 0,00	R 0,00	R 0,00	R 0,00	R 0,00
5	Goedverwatch	23	0	0	0		0	0		0	0	1	R 0,00	R 0,00	R 0,00	R 0,00	R 0,00	R 0,00
6	Redelinghuys	249	0	0	0	0	100	100	0	0	0	1	R 0,00	R 0,00	R 0,00	R 0,00	R 0,00	R 0,00
7	Eendekul	229	0	23	0	0	0	0	0	0	0	8	R 0,00	R 0,00	R 0,00	R 0,00	R 0,00	R 0,00
8	Wittewater	13	0	0	0	0	0	0		0	0	1	R 0,00	R 0,00	R 0,00	R 0,00	R 0,00	R 0,00
	Total	4989	0	112	427	248	680	700	700	800	800	143	R 0,00	R 0,00	R 0,00	R 0,00	R 0,00	R 0,00

Subsidies 0 17 984 176 68 554 671 39 500 558 88 315 150 112 401 100 112 401 100 128 458 400 128 458 400

RAW LAND COST: R6 000

SERVICES: R43 626

HOUSE: R110 947

TOTAL: R160 573p/u

## 8.4.6 WATER SERVICES DEVELOPMENT PLAN

The Municipality adopted a Water Services Development Plan (WSDP)in July 2016 and approved by Council in terms of the Water Services Act, 1997 (Act 108 of 1997). The overarching objectives of the WSDP are:

- (i) "To provide for the housing needs of the residents of Bergrivier in a continuous and sustained manner by timely future planning while preserving its distinctive character;
- (ii) To, in co-operation with other role-players, provide the residents of Bergrivier with a healthy economic basis and create a quality environment by sustained planning and in doing to so create job opportunities as well as to promote the expansion of tourism;
- (iii) To provide the residents of Bergrivier with a healthy and safe living environment through the timely establishment of the necessary community facilities;
- (iv) To empower the residents of Bergrivier by the provision and exposure to the necessary academic as well as practical training facilities;
- (v) To support the residents of Bergrivier with the necessary sporting and recreational facilities; and
- (vi) To preserve, conserve and expand the conservation worthy natural environment in harmony with future town development"

The two most critical issues addressed in the WSDP are:

\* The eradication of water and sanitation backlogs:

All households have access to basic water and sanitation. The backlogs that exist pertain to the development of new houses and backyard dwellers. Grants provided by National Government (MIG funds) will be utilised for the upgrading of water and sanitation bulk and service infrastructure.

\* Water Conservation and Water Demand Management (WC/WDM):

The Municipality monitors its water losses on a monthly basis, and is experiencing a decline in its water losses. There are a number of interventions in place to curb water losses and these need to be consolidated into a Water Conservation and Demand Strategy.

## 8.4.7 INTEGRATED WASTE MANAGEMENT PLAN

The 2nd generation Integrated Waste Management Plan (IWMP) was approved by Council in terms of NEMA: WA on condition that comments be obtained from the Department of Environmental Affairs and Development Planning (DEADP). These comments led to a revision that was completed.

The 4 th generation integrated waste management plan is completed and sent to the Department of Environmental Affairs (DEA) for approval. When we received= the approved plan, we will submit the plan to council for final approval.

Training on Integrated Pollutant and Waste Information System (IPWIS) has been done by the Department of Environmental Affairs in April 2015 as all waste types and quantities must be reported online in accordance with the Waste Information System regulations. The municipality installed a weigh bridge in Piketberg and a weigh pad in Velddrif to determine quantities. It has been completed. The by-law for waste minimisation is to be reviewed after the introduction of the Material Recovery Facility and a two bag system, as the current policy is not aligned with the National Environmental Management: Waste Act, 2008 (NEWMA), (Act 59 of 2008).

# 8.4.8 MUNICIPAL INFRASTRUCTURE MASTER PLANS AND OPERATIONAL PLANS

The Municipality develops and maintains its infrastructure in accordance with Master Plans and Operations and Maintenance Plans. The Municipality has the following Master Plans and Operations and Maintenance Plans (Standard Operating Procedures) in place.

The Province is has assisted the Municipality in developing an Electricity Master Plan in 2014/15. The Electricity Master Plan is completed and is in process to be part of IMQS.

**TABLE 91: DRAFT INFRASTRUCTURE MASTER AND OPERATIONAL PLANS** 

MASTER PLANS	OPERATIONS AND MASTER PLANS
<ul> <li>Master Implementation Plan for Infrastructure (Eendekuil and Redelinghuys)</li> <li>Water Master Plan (All towns)</li> <li>Sewerage Master Plan (All towns)</li> <li>Pavement Management System (Includes roads)</li> <li>Storm water Master Plan (Piketberg &amp; Porterville). The development of Master Plans for Redelinghuys &amp; Velddrif in process</li> <li>Sports Facilities Master Plan</li> </ul>	<ul> <li>Cemeteries</li> <li>Roads</li> <li>Potholes</li> <li>Sport fields and swimming pools</li> <li>Solid waste removal</li> <li>Sewerage treatment works</li> <li>Water purification works</li> </ul>

	Infrastructure Priorities										
Priority	Project	Priorities Ten Year Plan		Existing Capacity	Capacity	Additional Capacity	Unit	Town	Start	End	Cost Estimates (Million)
1	Upgrade Water Infrastructure	PV/PB Water Purification	14/15 17/18	750	1500	750	kl/d	PV			
2	Reservoir	Velddrif Reservoir	1415 15/16	5	10	5	MI	VD	Jul 16	Des 16	R 23,63
3	Upgrade WWTW	Porterville WWTW	1516 16/17	750	1500	750	kl/d	PV	Jan 17	Jan 19	R 31,80
4	Reservoir	Piketberg Reservoir	<del>15/16</del>	<del>5,7</del>	<del>8,2</del>	<del>2,5</del>	MI	PB	Des 19	<del>Des 20</del>	R 11,82
4	Refurbishment and upgrade of WWTW (PV)  MIG Ringfenced projects  Upgrade Sports Fields  PV Pumpline  VD Pumpline and Pumpstation  Upgrading of existing stormwater network at low cost housing PB)  Collection Points SW(BR)  Upgrade sidewalks	Porterville WWTW  Velddrf, Porterville, Piketberg  Porterville  Velddrif St Christopher  Piketberg Ward 4  Redelinghuys  (Bergrivier)	17/18/19 18/19 18/19 18/19/20								9 155 884 4 709 000 2 689 116 4 427 562 2 639 183
	Upgrade of roads and stormwater (AUR)	Aurora	18/19								1 130 435

				Infrastructu	re Priorities						
Priority	Project	Priorities Ten Year Plan		Existing Capacity	Capacity	Additional Capacity	Unit	Town	Start	End	Cost Estimates (Million)
	Upgrade of roads and stormwater (RH)	Redelinghuys	19/20								1 304 348
	Upgrade of roads and stormwater (EK)	Eendekuil	19/20								870 271
	Upgrade of roads and stormwater (PV)	Porterville	19/20								1 530 000
	Upgrade of roads and stormwater (PB)	Piketberg	19/20								1 814 640
	Upgrade of roads and stormwater (VD)	Velddrif	19/20								2 934 200
5	Upgrade WWTW	Velddrif WWTW	18/19 19/20	2000	3500	1500	kl/d	VD	Jul 20	Des 21	R 47,70
6	Electric	Velddrif Electric	20/21	8	16	8	Mva	VD	Jul 20	Jul 21	R 8,00
7	Electric	Piketberg Electric	22/23	315	1000	685	Kva	EK	Des 20	Des 21	R 0,69
8	Electric	Velddrif Electric		500	1000	500	Kva	Au	Jul 21	Jul 22	R 0,50
9	Reservoir	Velddrif Reservoir		400	1000	600	KI	EK	Des 21	Des 22	R 2,84
10	Upgrade WTW	Velddrif WTW		200	450	250	kl/d	EK	Jul 22	Jul 23	R 1,78
11	Upgrade WWTW	Velddrif WWTW		140	250	110	kl/d	EK	Jul 22	Jul 23	R 4,66
12	Upgrade WTW	Velddrif WTW		220	450	230	kl/d	Au	Jul 23	Jul 24	R 1,64

	Infrastructure Priorities									
Priority	Project	Priorities Ten Year Plan	Existing Capacity	Capacity	Additional Capacity	Unit	Town	Start	End	Cost Estimates (Million)
13	Upgrade WTW	Velddrif WTW	3200	4500	1300	kl/d	РВ	Jul 23	Jul 24	R 9,28
14	Electric	Velddrif Electric	6	8,5	2,5	Mva	РВ	Des 23	Des 24	R 2,50
15	Reservoir	Velddrif Reservoir	3985	5000	1015	KI	PV	Jul 24	Jul 25	R 4,80
16	Upgrade WWTW	Velddrif WWTW	1500	2000	500	kl/d	PV	Des 24	Jul 26	R 21,20
17	Upgrade WTW	Velddrif WTW	1500	2250	750	KI	PV	Des 24	Jul 26	R 5,35
18	Reservoir	Velddrif Reservoir	550	600	50	KI	Au	Jul 25	Jul 26	R 0,24
19	Reservoir	Velddrif Reservoir	8,2	10,7	2,5	MI	PB	Des 25	Des 26	R 11,82
20	Reservoir	Velddrif Reservoir	10	15	5	MI	VD	Jul 26	Jul 27	R 23,63
21	Upgrade WWTW	Velddrif WWTW	3500	5000	1500	kl/d	VD	Jul 27	Des 28	R 47,70
22	Verdiep Dam	Velddrif Dam	480	550	70	MI	PV	Jul 27	28-Jul	R 1,00
23	Electric	Velddrif Electric	500	600	100	Kva	DKB	Jul 29	Jul 30	R 0,10
24	Upgrade WTW	Velddrif WTW	290	400	110	KI	DKB	Des 32	Des 33	R 0,79
25	Upgrade WTW	Velddrif WTW	4500	6000	1500	kl/d	PB	Jul 33	Jul 34	R 10,71
26	Upgrade WWTW	Velddrif WWTW	4500	5500	1000	kl/d	PB	Jul 34	Des 35	R 42,40
27	Electric	Velddrif Electric	8,5	10	1,5	Mva	PB	Jul 34	Jul 35	R 1,50
										R 318,07

# 8.4.9 INTEGRATED TRANSPORT PLAN

The Municipality does not yet have an Integrated Transport Plan (ITP), but its needs are incorporated into the West Coast District Municipality Integrated Transport Plan which is currently under review. The Table below sets out the current needs for Bergrivier Municipality. The development of an ITP is currently in progress.

One of the most important additional aspects of the transport plan is the need to enhance mobility of the residents within the major towns between the residential areas and the central business district. Negotiations with a potential service provider is currently being conducted to ensure enhanced mobility in an affordable and sustainable manner.

## TABLE 92: INTEGRATED TRANSPORT PLAN: PROJECT IMPLEMENTATION BUDGET AND PROGRAMME

PROJECT NUMBER	AREA	DESCRIPTION		ESTIMAT	ED COST (Decer	nber 2012 Rand	Value)		PROJECT SOURCE
NOWIDER			TOTAL	2012/13	2013/14	2014/15	2015/16	2016/17	SOURCE
		ROAD INFRASTRUCT	URE MAINTENAN	CE AND UPGRAI	DE PROJECTS				
BMU109	Aurora	Design & construction of MR534, km 17.4 to 45.4, Aurora to MR531 Redelinghuys, 28 km	R 280 000 000	R 100 000 000	R 100,000,000	R 50,000,000	R 30,000,000		LITP 2010- 2015
BMU110	Porterville	Upgrade of unsafe intersection between MR526 (R44), km 2.75 and DR2242 to Dasklip Pass	R 2 000 000	R 1,500,000	R 500,000				LITP 2010- 2015
BMU111	Velddrif	Upgrading of a traffic circle at the R27/R399 intersection (Vredenburg turn-off)	R 2,000,000	R 1,000,000	R 1,000,000				LITP 2010- 2015
BMU112	Bergrivier	Reconstruction R399 between Piketberg and Velddrif	R 600 000 000	R 300 000 000	R 100 000000	R 100 000 000	R 100 000 000		LITP 2010- 2015
		MR529, km 0 to 62.2, MR527 De Hoek to Laaiplek Hotel De			100 000000				2013
		Villiers St							
BMU113	Bergrivier	Upgrade R44 (TR2303) km 36.57 to 61.48, Porterville to Jct	R 250 000 000				R 150 000000	R 100 000 000	LITP 2010- 2015
		MR531 Piketberg, 24.91 km							
SUB-TOTAL			R 1 134 000 000	R 402 500 000	R 201 500 000	R 150 000 000	R 280 000 000	R 100 000 000	
PUBLIC TRA	PUBLIC TRANSPORT INFRASTRUCTURE PROJECTS								
BMPT100	Porterville	Design and construction of Taxi rank	R 4,000,000	R 1,000,000	R 3,000,000				LM Meetings
SUB-TOTAL			R 4 000 000	R 1 000 000	R 3 000 000	R 0	R 0	R 0	

PROJECT NUMBER	AREA	DESCRIPTION	ESTIMATED COST (December 2012 Rand Value)							
NUIVIDER			TOTAL	2012/13	2013/14	2014/15	2015/16	2016/17	SOURCE	
	ROAD INFRASTRUCTURE MAINTENANCE AND UPGRADE PROJECTS									
PLANNING 8	& FEASIBILITY	PROJECTS								
BMPF102	Bergriver	Sustained potholes repair through skills development programmes.	R 200,000	R 200,000					IDP 2011 Review	
BMPF103	Bergriver	Establish and sustain safe sidewalks that conform to the minimum requirements of the SOP.	R 40 000 000	R 20 000000	R 20,000,000				IDP 2011 Review	
BMPF104	Bergrivier	Ensure Safe Roads and Roads of reasonable standards by eliminating the backlog through a re-sealing program.	R 20 000 000	R 10,000,000	R 10,000,000				IDP 2011 Review	
BMPF116	Bergrivier	Investigation into alternative transport for farms workers	R 200 000	R 200 000					LITP 2010- 2015	
		currently transported on trucks/bakkies							2013	
BMPF117	Bergrivier	Investigate possibility of increased subsidised scholar	R 300,000	R 300,000					LITP 2010- 2015	
		Transport							2013	
SUB-TOTAL			R 60 700 000	R30 700 000	R 30 000 000	R 0	R 0	R 0		
PEDESTRIAI	N FACILITY PR	OJECTS								
BMP100	Bergrivier	Pave sidewalks in CBD's of Major towns	R 800 000	R 160,000	R 160,000	R 160,000	R 160,000	R 160,000	LITP 2010- 2015	
BMP101	Velddrif	Annual, general construction of sidewalks	R 400 000	R 80,000	R 80,000	R 80,000	R 80,000	R 80,000	LITP 2010- 2015	
BMP102	Porterville	Construct sidewalks along Jakkalskloof Road to Porterville	R 215,000	R 75,000	R 140,000				LITP 2010- 2015	

PROJECT AREA DESCRIPTION ESTIMAT					ESTIMATED COST (December 2012 Rand Value)					
NONBER			TOTAL	2012/13	2013/14	2014/15	2015/16	2016/17	- SOURCE	
	ROAD INFRASTRUCTURE MAINTENANCE AND UPGRADE PROJECTS									
BMP103	Eendekuil	Design & construction of sidewalk from 161 low cost housing area to CBD	R 640,000	R 200,000	R 300,000	R 140,000			LM Meetings	
		Housing area to CoD							LITP 2010- 2015	
BMP104	Wittewater	Improve street lighting in Wittewater	R 100,000	R 100,000					LITP 2010- 2015	
SUB-TOTAL	SUB-TOTAL			R 615,000	R 680,000	R 380,000	R 240,000	R 240,000		
CAPITAL EXI	CAPITAL EXPENDITURE RELATING TO ITP PROJECTS			R 434 815 000	R 235 180 000	R 150 380 000	R280 240 000	R 100 240 000		

# 8.4.10 INTEGRATED COASTAL MANAGEMENT PLAN

The West Coast District Municipality (WCDM) has adopted an Integrated Coastal Management Plan (ICMP) which was presented to the Mayoral Committee on 15 April 2014, and developed one for Bergrivier Municipality. The Bergrivier ICMP is pending adoption, in anticipation of a presentation by DEA & DP.

# 8.4.12 AIR QUALITY MANAGEMENT PLAN (2012)

The Municipal Council adopted an Air Quality Management Plan (AQM) in May 2012. The plan was developed by the West Coast District Municipality for adoption or adoption with amendments by the local municipalities.

The municipality accepts its responsibilities with regard to air quality management, but due to financial constraints, the building of monitoring stations is not regarded as a priority. The current Air Quality Monitoring station at Velddrif (monitored by WCDM and maintenance by Bergrivier Municipality ) is in operation to monitor the Hydrogen Sulphide levelsFurthermore, Bergrivier Municipality has very good air quality given only a few industries in the area with no great impact on air quality. Bergrivier Municipality is presented at the quarterly West Coast Air Quality Working Group meeting where industries are present. Bergrivier Municipality is also part of the Joint Municipal Air Quality Working Group.

The strategic goals and objectives of the plan are:

- i. "Implementing the Air Quality Management Plan within the Local Municipality;
- ii. Assigning clear responsibilities and functions for air quality management at both district and
   Local levels;
- iii. Air quality training of current and future air quality personnel at both district and Local levels;
- iv. Obtaining the necessary resources and funding for air quality management in the Local Municipality;
- v. Preliminary monitoring of identified 'hotspot' areas in the Municipality to determine air pollutant concentrations;
- vi. Undertaking continuous ambient air quality monitoring to obtain a long-term record of air quality in the Municipality;
- vii. Maintaining good air quality within the boundaries of the Local Municipality, with specific emphasis on PM10 and SO2 concentrations;
- viii. Compliance monitoring and enforcement of air quality legislation, policies and regulations in the Local Municipality; and
- ix. Assessing the contribution of agriculture to ambient air quality and establishing measures to control emissions from these sources"

The complete Air Quality Management Plan is available on request.

## 8.4.13 CLIMATE CHANGE ADAPTION PLAN

The Municipality is participating in the Department of Environmental Affairs and Development Planning (DEADP) Municipal Support Programme, and has been assisted to develop a Climate Change Adaption Plan (CCAP).

The Plan identifies 5 intervention areas namely;

- 1. Mainstreaming of climate change adaptation into municipal governance;
- 2. Climate resilient low income housing;
- 3. Storm water management;
- 4. Conservation of natural resources; and
- 5. Agriculture.

These interventions are set out in more detail in the table below:

A direct outcome of this plan was a joint funding application to National Treasury with the African Climate Change Development Initiative (ACDI) for funding for a complementary currency project to be known as the FLOW Programme, (Fostering Local Well Being), which is being rolled out in its third phase already. The Council of Bergrivier Municipality approved co-funding of R 200 000 for the FLOW program—and—is—a youth—project—addressing—social, economic—and—environmental—issues.—The municipality has also won a national award for the programme.

Other matters aligning climate change with infrastructure development, resonates on the completion of the Bergrivier Electricity Master Plan funded by Provincial Government, the Integrated Transport Plan and the Integrated Waste Management Plan, with a focus on reduction of waste transport, contribute to managing climate change matters.

## **TABLE 93: CLIMATE CHANGE PLAN INTERVENTIONS**

## 1 MAINSTREAMING OF CLIMATE CHANGE ADAPTATION INTO MUNICIPAL GOVERNANCE

PROBLEM STATEMENT	PROJECT	DETAIL
Adaptation to climate change should not be viewed as a separate function of the Municipality but rather be mainstreamed as a consideration in all planning and development. Capacity needs to be developed amongst all stakeholders, knowledge co-produced and shared, and valuable experience developed around successful climate adaptation. A priority that needs to be addressed is how to get increased political buy-in to the climate adaptation process to ensure that the identified adaptation interventions can be taken forward effectively. The timeline for the implementation of identified adaptation interventions will depend on the availability of funding, and if there is no available funding how long it will take to source funding Successful implementation is also dependant on the coordination of environmental forums/structures.	Capacity building and awareness – officials and decision makers to create buy in.  Capacity building - community  Environment sector engagement	<ul> <li>Training and information dissemination</li> <li>Seminar to create awareness and information dissemination</li> <li>Green Ambassadors – youth development programme (EPWP)</li> <li>Targeted participatory planning process to include environmental issues in IDP (Environment Sector engagements)</li> </ul>

# 2 CLIMATE RESILIENT LOW INCOME HOUSING

PROBLEM STATEMENT	PROJECT	DETAIL
Typically in the past, no consideration was given to climatic considerations when designing low cost housing. Low cost houses are essentially cement shacks with little or no insulation and no inclusion of any measures to mitigate local climate risk. This situation not only compromises the health of residents, but also serves to increase their vulnerability to climate hazards associated with climate change, such as increased temperatures, increased intensity of rainfall, increased intensity of wind, etc.	Assess the potential for new low cost housing developments to be more climate resilient.	<ul> <li>Ensure climate risk reduction considerations are incorporated into the design of new housing developments, e.g.</li> <li>Must do environmental/vulnerability assessments / redo mapping of flood lines</li> <li>Disaster Risk Assessment of Bergrivier and broader West Coast District currently being undertaken.</li> </ul>
Bergrivier Municipality currently has a housing pipeline, which will result in the construction of low cost houses in various towns in the Municipal Area over the next five years. This provides the ideal opportunity to include climate considerations into the design of the development as well as individual houses.	Greening RDP housing design.	<ul> <li>Explore the potential for RDP house to be more environmentally friendly and suitable for climate impacts (intense heat, water runoff, etc.).</li> <li>Investigate what additional funding would be needed to make houses more 'climate resilient'</li> </ul>

There is also a need to retrofit the existing low cost housing; however this will		•	How to minimize subsidies for these households –
pose a challenge as existing houses are now in private ownership.			rainwater tanks and solar options. (both existing and new
			housing).
		•	Could link to Aurora solar farm trust/Solaire project and
			enterprise fund. Build capacity to maintain and create jobs
			around it.
		•	Vertical gardens should be investigated (insulation, food,
			improved use of water).
	'Green building' retrofitting of	•	Rainwater tanks, solar water heaters, and vertical gardens
	existing low cost housing	•	Solaire direct Solar Trust in Aurora (Project – Enterprise
			Fund – trying to build local jobs, maintenance, etc.)

## 3 STORM WATER MANAGEMENT

PROBLEM STATEMENT	PROJECT	DETAIL
The Municipality's storm water management plans for Piketberg did not fully take into account the effect of run-off water from the mountain, and as a result, many houses in the northern part of Piketberg, including the recently constructed low cost houses flood on a regular basis. As a result of this, when rain is forecast for Piketberg, the Municipality puts sandbags to divert water away from the area. This is however not sustainable, particularly in view of the rainfall intensification trends in the area. This problem also manifests in other areas of the Municipality and storm water related issues always receive a high priority during the public participation process that accompanies revisions to the IDP. Master plans are in place to deal with this and other infrastructure related issues but funding to implement these plans is limited. One of the projects contained in the storm water master plan is the diversion of excess storm water into a dam as a flood prevention measure in Piketberg. These plans therefore provide an opportunity to include climate change considerations into new infrastructure planning and development.	Improved management of storm water  Investigate alternative use of storm water  Regulation of storm water drainage (By-law)	across the municipality through the restriction of the amount of hard surfaces allowed on a particular erf. This will encourage infiltration of water on site rather than having to increase the design specifications of the storm water system to accommodate growing urban areas and /
		or increased intensity of rainfall.

## 4 ALIEN VEGETATION REMOVAL

PROBLEM STATEMENT	PROJECT	DETAIL
Invasive alien vegetation compromises the availability of water in the Berg River, and increases the fire risk in the area as a whole. Climate projections indicate a trend towards higher mean annual temperatures in the area, which will increase the fire risk as well as potentially compromising water supply. Bergrivier Municipality can play a more significant role in alien clearing initiatives in the area through utilisation of the Extended Public Works Programme (EPWP), as well as increased municipal representation on initiatives such as the Department of Water Affairs, Department of Agriculture's Land Care programme, Department of Environmental Affairs' Working for Water and Working for Wetlands programmes. There is also significant potential to participate in programmes of the West Coast District Municipality.  Localising involvement at the municipal level will increase job opportunities in the area, which may have a related positive affect on reducing the challenges associated with the dependence on seasonal work in the area. At present most of the municipality's EPWP funds are spent on infrastructure related projects, however the Western Cape Government EPWP co-ordinator could assist with the utilisation of EPWP funds to develop invasive alien vegetation clearing projects. A concern was raised that many women are excluded from participating in EPWP projects, due to the fact that they receive social grants. This needs to be investigated, as there are a lot of female-headed households in the municipality who are missing out on this employment opportunity.  Private sector involvement is essential to the climate adaptation process, and in the area of alien vegetation clearing there is already a proposed PPC biomass-to-energy initiative underway in the Piketberg area. This provides an opportunity for the municipality to partner with the private sector around this and other similar initiatives with the support of the Provincial Green Economy Programme. There is also a potential opportunity to link in with and uti	Expand and participate in existing alien clearing programmes  To develop and implement an Invasive species monitoring, control and eradication plan.  Obtaining specialist input for the development of such a plan and to ensure long term implementation of this plan.  To indicate and change to Invasive species monitoring, control and eradication for Bergrivier as invasive species of fauna and flora to be looked at and not only vegetation, also all invasive land and aquatic animal species.  Expand existing Working on Fire programmes	<ul> <li>EPWP budget to include projects aimed at clearing invasive alien plants and fighting bush fires</li> <li>Ensure that Municipality is represented on the EPWP Environmental Arts &amp; Culture Sector meeting.</li> <li>Source funding for alien clearing projects</li> <li>Send resulting biomass to local industry; like PPC (part of existing process whereby they are obtaining a permit to burn solid waste)</li> <li>Expand PPC solid waste burning project (part of an existing process)</li> <li>Green economy opportunity         <ul> <li>Value chain for Bio Mass</li> </ul> </li> <li>Clear water hyacinths         <ul> <li>Partnership with Department of Agriculture and West Coast District Municipality who are already involved</li> </ul> </li> <li>Fire Protection Associations         <ul> <li>Need increased support so that can go into lowlands areas</li> <li>Join FPAs – linked to the Veld and Forest Fire Act</li> </ul> </li> <li>Build synergies with Disaster Management through EPWP</li> <li>Increased support so that the municipality can employ people permanently (an existing challenge)</li> </ul>

adaptation planning at some point, which could significantly open up further	
collaborative and/or funding opportunities. Funding is currently a constraint,	
but a few projects have been initiated nonetheless under this initiative	

# **5 AGRICULTURE**

PROBLEM STATEMENT	PROJECT	DETAIL
The agriculture sector was less involved in this planning process, which is primarily attributable to the time of year when the meetings were held. Despite this there was a great interest in climate change and the impact thereof on the agriculture sector. The contribution of the Agriculture sector in funding some of the early work on the implications of climate change for the Sandveld is also acknowledged. The sector thus needs to be a priority for further engagement. It was suggested that a forum be established so that farmers (small-scale and commercial) can be assisted with long-term planning, and the clear identification of stresses, priority threats and adaptation opportunities, as well as integration within the municipality strategy. This will also be necessary so that the agricultural sector can be represented more in the IDP planning process, as an on-going engagement. There was a suggestion that a municipal representative participate in the existing agricultural unions which could be taken further, as the unions have on a number of occasions expressed interest in understanding climate change implications.		<ul> <li>Targeted participatory planning process for Agricultural Sector in IDP (Agriculture Sector engagements)</li> <li>Mainstream agriculture sector into municipal planning</li> <li>Municipality should have a representative on the Agriculture Union</li> </ul>

# 8.4.14 BERGRIVIER MUNICIPALITY BIODIVERSITY REPORT (2010)

The Municipality is a member of Local Action for Biodiversity (LAB) Programme, which is run by ICLEI – Local Governments for Sustainability's Global Biodiversity Centre, in partnership with International Union for Conservation of Nature (IUCN). The key objective of the LAB programme is to support municipalities to integrate biodiversity into all aspects of their local governance. The report provides a detailed assessment of the status quo of our biodiversity and biodiversity management in the Bergrivier Municipal Area. This document forms the basis for the LBSAP which is a practical plan to give effect to the Bergrivier Municipality Biodiversity Report. The objectives of the LBSAP are:

- 1. "Full integration of biodiversity conservation into the institutional and planning frameworks, governance and regulatory processes and policies of Bergrivier Municipality.
- 2. Management, conservation and sustainable utilisation of Bergrivier Municipality's aquatic and terrestrial biodiversity assets.
- Community appreciation and active participation in the conservation of Bergrivier Municipality's biodiversity.
- 4. Enhanced human well-being and poverty reduction through the mainstreaming of biodiversity conservation into the local economy."

The LBSAP identifies projects that will be implemented over a 10 year timeframe. Resource constraints have resulted in a re-prioritisation of projects with specific focus on the revision of the SDF, recycling, composting, awareness and the development of a botanical garden which will be ongoing. The LBSAP projects are indicated in the table below:

# TABLE 94: OBJECTIVES, STRATEGIES AND PROJECTS OF THE LBSAP

OBJECTIVES		STRATEGIES		PROJECTS	
			SHORT TERM PROJECTS	MEDIUM TERM PROJECTS	LONG TERM PROJECTS
Full integration of biodiversity conservation into the institutional and planning frameworks, governance and regulatory processes	1.	Develop the capacity of Bergrivier Municipality to effectively manage its biodiversity and broader environmental issues	Create a position for an environmental manager /officer in the office of the municipal manager and fill the position with a suitable incumbent.  Biodiversity training and induction programme for Councillors, officials and	-	Repeat Biodiversity training and induction programme for Councillors, officials and ward committee members
and policies of Bergrivier Municipality			ward committee members		
	2.	Integrate biodiversity considerations into municipal planning, policies and by-laws		Develop and implement a policy to guide development within critical biodiversity, critical ecological support and other natural areas	Develop a uniform LUMS for the Bergrivier Municipality
				Rezone municipal critical biodiversity and critical ecological support areas	-
				Develop and implement an urban greening policy /By-law	-
				Develop and implement a green procurement policy	-
				Develop and implement an Air Quality By-law	-

OBJECTIVES		STRATEGIES		PROJECTS	
			SHORT TERM PROJECTS	MEDIUM TERM PROJECTS	LONG TERM PROJECTS
				Revision of the SDF	-
Management, conservation and sustainable utilisation of Bergrivier Municipality's aquatic	3.	species that are impacting negatively on Bergrivier Municipality's biodiversity	Development and implementation of an Invasive Species Monitoring, Control and Eradication Plan	On-going implementation of the Invasive Species Monitoring, Control and Eradication Plan	On-going implementation of the Invasive Species Monitoring, Control and Eradication Plan
and terrestrial biodiversity assets	4.	Conserve freshwater aquatic ecosystems through sustainable use and	-	Urban rain water harvesting	Urban rain water harvesting continued
		management of water resources	-	Develop a water pollution risk reduction plan	-
	5.	Reduce the impact of waste and pollution on biodiversity	-	Closure and rehabilitation of all unlicensed solid waste disposal sites	-
	6.	Engage actively and implement measures to facilitate private conservation of Bergrivier's biodiversity	Revise the rates policy of the Municipality to encourage the conservation of biodiversity by private land owners	On-going revision of the Municipality's rates policy to encourage the conservation of biodiversity by private land owners	On-going revision of the Municipality's rates policy to encourage the conservation of biodiversity by private land owners
			-	Facilitate the conclusion of a stewardship agreement with the Moravian Church/Goedverwacht Community to care for the Platkloof River and its surrounds	-
			Piketberg Botanical Garden	Adopt a street tree campaign	On-going adopt a street tree campaign

	OBJECTIVES		STRATEGIES		PROJECTS	
				SHORT TERM PROJECTS	MEDIUM TERM PROJECTS	LONG TERM PROJECTS
		7.	Clean and green urban areas to promote biodiversity	-	-	Garden competition
3.	Community appreciation and active participation in the conservation of Bergrivier Munici- pality's biodiversity	8.	Create an awareness of the importance of conserving biodiversity through targeted awareness programmes	Develop and implement an annual awareness programme	On-going annual awareness programme	On-going annual awareness programme
4.	Enhanced human well- being and poverty reduction through the mainstreaming of biodiversity conservation into the	9.	Facilitate international conservation status for the Berg Estuary through active participation on the BEMF	Actively participate in the activities of the BEMF and fulfil the municipality's role in the management, conservation and sustainable development of the Berg Estuary	On-going	On-going
	local economy	10	. Link biodiversity conservation to job creation and entrepreneurship	-	Roll out of urban waste recycling project to all urban areas of the Municipality	On-going roll out of urban waste recycling project to all urban areas of the Municipality
				-	Coastal cleaning and beautification  Clean Porterville stream	Compost making project

The Municipality also participates in the following:

- \* The Greater Cederberg Fire Protection Association (GCFPA) (Working on Fire): The aim of the GCFPA is to improve integrated fire management on the properties of the more than 400 members of the GCFPA, many of which are situated in critical biodiversity areas.
- \* The Berg Estuary Management Forum (BEMF) which was constituted in March 2010. The Forum comprises representatives of Local and District Municipalities, Provincial Government, Department of Water Affairs, Department of Environmental Affairs and Tourism, Cape Nature, Velddrif Berg River Conservation Association, Farmers, Fish Factories and Civil Organizations. The aim of the Forum is to conserve and protect the Berg River Estuary. The Municipality makes an annual contribution to the BEMF, and attend the meetings.
- \* Working for the Coast Programme on the Saldanha Olifants River Project which targets the conservation, upgrading and beautification of the coastal areas whilst creating jobs.
- \* The Municipality participates in the Greenest Municipality Competition and was awarded the Achiever Award for the Biodiversity Management, Coastal Management and Beautification category of the competition in the 2013/14 Competition.

## 8.4.15 LOCAL ECONOMIC DEVELOPMENT (LED) STRATEGY

A comprehensive Economic Development Strategy is currently being drafted and once approved, it will replace this section in the IDP.

The purpose of LED is to enhance economic growth to ensure an improvement in the quality of life for all its residents firstly and secondly to enhance the revenue of the municipality. It is a process where the public sector, business and non-governmental sector collectively apply focussed attention and energy to create an environment conducive for economic growth and employment generation and improve the sustainability of the local economy based on a local competitive and comparative economic profile.

One of the national perspectives for economic development is the distinction between the First Economy, the Second Economy and the Third Economy and as LED is a mechanism to reduce poverty systematically through all these 3 levels, clearly defined short term to long term interventions are required. It will also be critical to clearly identify the beneficiaries per strategy as the focus will necessarily have to be on all levels: from SMME development, enterprise development, a focus on ensuring that no retention on existing businesses occurs and to direct job creation.

An extensive LED Strategy has been developed and approved by Council in May 2015 and is electronically available. The LED strategy was also a collective of all former initiatives, including the PACA processes, undertaken by the Municipality.

The main objectives of the LED strategy are therefore:

- To provide a situational analysis of the economy of Bergrivier to serve as baseline information for the LED strategy;
- ii. To define and describe the institutional mechanism for implementation
- iii. To identify and describe potential short term projects to commence with a process towards achieving the strategic objective of LED

In working towards achieving the LED objectives, the following points of departure in the drafting of the strategy, include:

- i. It must be realistic and be able to manage expectations
- ii. Stakeholders participation must be by choice
- iii. Over ambitious plans tend to result in LED losing credibility
- iv. The identified strategy and plans must be able to meet with available resources and capacity for implementation

An extensive strategy has since May 2015 been developed and led to the establishment of the Bergrivier Economic Development Forum. The BEDF is a collaborative platform between the municipality, corporative business sector and strategic shareholders. A number of strategic partners have also been identified and relationships have deepened over the last few months. The relationship with the West Coast Business Development Centre needs to be highlighted. The centre already conducted numerous training and mentoring initiatives for SMME's in Bergrivier by various service providers and organised the SMME's into a structure to ease flow of information and communication.

Flowing from the BEDF, four working committees have been established, namely

- i. Governance Working Committee
- ii. Agriculture and Agro-Processing Working Committee
- iii. Entrepreneurship Working Committee
- iv. Youth and Education Working Committee

The working committees meet at least quarterly and has developed a programme for implementation. Challenges with the LED Strategy remain an inability to implement it on a continuous bases due to a lack of capacity. For the purposes of the IDP, it is important to summarize again the competitive advantages and disadvantages of Bergrivier:

**TABLE 95: GENERAL COMPETITIVE ADVANTAGES AND DISADVANTAGES** 

COMPETITIVE ADVANTAGES	COMPETITIVE DISADVANTAGES
<ul> <li>Agriculture</li> <li>Tourism which also contributes to retirement</li> <li>N7 feet and wheels is a major advantage that should be utilised to benefit the local economy</li> <li>R27 (end of West Coast road) feet and wheels (Velddrif) is of major advantage</li> <li>The local retail centre is growing fast</li> <li>Bergrivier Municipality has a developmental mind set</li> </ul>	Limited marketing of attractions  Provincial roads are in an inadequate condition  Variation in quality of school education  Limited skills and training, including business skills training  Limited activities for the youth  Racism persists in many areas which implies a lack of social cohesion  Cases of gatekeeping in the private and public sector stifles/wastes opportunities for growth  Limited affordable business property  Limited investment in town beautification is required  Limited of rental housing  Slow internet connectivity and weak cell phone reception in some areas  Difficulty of access to DTI grants are stifling business opportunities

The competitive advantages and disadvantages of specific sectors namely, Agriculture (and agro processing) and Tourism (inland and coastal) was also assessed.

TABLE 96: COMPETITIVE ADVANTAGES AND DISADVANTAGES OF THE AGRICULTURE SECTOR AND AGRO
PROCESSING

COMPETITIVE ADVANTAGES	COMPETITIVE DISADVANTAGES
<ul> <li>Good quality crops in table grapes, wheat, rooibos, berries, fruits and other are yielded</li> <li>Well established business for export markets exists (fruit farmers and cooling facilities)</li> <li>Farmers are well organised and up to date</li> <li>Well-developed agro-processing ventures exist</li> <li>New opportunities exists in rooibos cultivation and processing</li> <li>There is space and water to expand higher value crops such as grapes and berries</li> <li>Agri-tourism creates new opportunities and funding streams</li> </ul>	<ul> <li>High import tax on agriculture equipment and machinery (to be confirmed)</li> <li>Trend of reduction in farmers due to economies of scale</li> <li>Agro-processing does not create room for small &amp; emerging players</li> <li>Over spraying of pesticides may have negative environmental impact and economic consequences</li> </ul>

TABLE 97: COMPETITIVE ADVANTAGES AND DISADVANTAGES OF THE TOURISM SECTOR

COMPETITIVE ADVANTAGES	COMPETITIVE DISADVANTAGES
INL	AND
<ul> <li>Numerous natural resources and attractions creating things to do – 22 waterfalls, Beaverlac, mountain biking, hiking, 4X4.s</li> <li>Beautiful landscapes and vistas which change over seasons</li> <li>Roads allow for access to top of mountains</li> <li>World class paragliding – multi-site venue</li> <li>Safe and affordable quality of life for retirement community – access to hospitals</li> <li>Potential for wedding tourism</li> <li>Multiple heritage sites</li> <li>Experience the country life only 1.5 hours from Cape Town with agro-processing (breweries, wineries, farmers markets)</li> <li>Eco-tourism – Berg estuary, Verlorenvlei, Rocher Pan</li> <li>Bo-Berg farm experience</li> </ul>	<ul> <li>Room for improved strategy around marketing the tourism sector</li> <li>Very little cross marketing and sharing of things to do</li> <li>Anchor attractions need upgrading and better facilities for the public</li> <li>Signage inadequate and delayed by red tape – treasures are hidden from by-passers</li> <li>Society still divided by race</li> <li>Unnecessary petty rivalry in tourism and amongst businesses</li> <li>Short term thinking with regard to tourism, e.g. farmers not opening farms for cycling routes</li> <li>More public information</li> <li>Not yet targeting the mountain biking market</li> <li>Need stronger focus on preserving what we have in Bergrivier</li> </ul>
COA	STAL

- o Authentic fishing village experience
- Safe and affordable quality of life
- Good for retirement, with hospital proximity
- Variety of birds and opportunities for photography
- Good, safe beach at Dwarskersbos shallow and small waves
- Numerous heritage assets
- Wedding tourism potential
- Niche sailing market
- Housing rental opportunities empty holiday houses for IDZ staff in Saldanha

- Room for improved strategy around marketing the tourism sector – very little cross marketing and sharing of things to do
- Anchor attractions need upgrading and better facilities for the public
- Limited signage treasures hidden from passers by
- Poor customer service in retail and service sector
- Poor attitude towards tourism within pockets of the community
- Limited skills to unlock value in the area

Through public participation processes, a number of potential projects have been identified that could make an impact and include:

- i. Identify and package tourism activities (things to do).
- ii. Upgrade anchor attractions.
- iii. New/revised destination marketing campaign.
- iv. Improve signage.
- v. Promote property investment opportunities.
- vi. Promote approval of making caravan park site next to the N7 available to investors.
- vii. Investigate reduction of import tariffs on agricultural machinery.
- viii. Hospitality- and entrepreneurship- training in skills centre.
- ix. Improved responsiveness to good economic development initiatives.
- x. Establish a portfolio committee for economic development.
- xi. Strengthen organised business

#### 8.4.16 SECTOR PLANS AND FRAMEWORKS IN THE DEPARTMENT ADMINISTRATIVE SERVICES

#### INFORMATION TECHNOLOGY

IT in the Municipality has enjoyed great interest from Management and has matured from being operational focused to enhancing Service delivery through various platforms. The greater attention is evident from the governance of IT to the policies and applications that are in operation.

Some of the goals of IT include:

- Ensure stakeholder value of business: This is to ensure that municipal systems is aligned with IT Strategy and or is aligned to the IDP.
- Managed Business risk (safeguarding of assets including information). Provide security of information, processing infrastructure and applications
- Ensure compliance with external laws and internal policies.
- Create a customer-orientated service culture. Ensuring adequate use of applications, information and technology to enable service delivery through the use of ICT.

The complete sector plan for ICT is available electronically.

## • RECORDS AND ARCHIVES

Records Management is a process of ensuring the proper creation, maintenance, use and disposal of records to achieve efficient, transparent and accountable governance. Sound records management is a collective responsibility which all staff members have an equal obligation to maintain.

Records management can only be effective and efficient if:

- Records are considered a business process designed to support business objectives;
- Records are considered a resource and are utilised fully and cost effectively to realise business objectives;
- A record management culture is created and maintained which will facilitate efficient and timely decision making.
- All users are aware of the policies, procedures and tools for managing records. The full cooperation of users is necessary to file documents into the filing system and to protect records against loss and damage.
- Update website information.

#### COMMITTEE AND SECRETARIAL SERVICES

A number of structured and scheduled meetings take place during the course of every financial year and include:

#### **COUNCIL MEETINGS**

- Section 37(c) of the Municipal Structures Act requires Municipal Councils to meet quarterly (minimum of 4 meetings), but the Bergrivier Municipal Council meet almost monthly (ordinary and special) during the course of the year.
- The absenteeism of Councillors is reported to the Speaker monthly by the Manager:
   Administrative Services. Administration
- The Speaker is the Chairperson of the Council enforcing the Code of Conduct for Councillors.

## **EXECUTIVE MAYORAL COMMITTEE MEETINGS**

- The Mayoral Committee meets twice a month (Ordinary and Special). All reports required in terms of legislation are submitted timeously.
- The Executive Mayoral Committee function within the delegated powers of council.

#### **PORTFOLIO COMMITTEE MEETINGS**

- Portfolio Committees appointed in terms of Section 79 & 80 of the Municipal Structures Act, 1998, (Act 117 of 1998) are Corporate, (Section 79), Community Financial and Technical (Section 80) Services Portfolio Committees, which are chaired by the Deputy Mayor and the two members of the Mayoral Committee and one Councillor appointed by the Council.
- The remaining members of these Committees comprise of other Councillors.
- Portfolio Committees have no powers and may only make recommendations to the Mayoral Committee.
- Portfolio Committees meet once a month for at least 11 months of the year.

#### **AD-HOC COMMITTEE MEETINGS**

- Performance and Audit Committee meets quarterly.
- Risk Management Committee meets quarterly.
- Municipal Public Accounts Committee meet twice a year.
- Oversight Committee: Their first meeting commences after Council has approved the draft Annual Report and ±4 meetings are held thereafter).

#### **LABOUR FORUM MEETINGS**

 Labour Forum Committee meets every second month irrespectively whether formal or informal meetings.

- Training Committee meets every second month irrespective whether formal or informal meetings.
- Occupational and Health Committee meets every second month irrespective whether formal or informal meetings.

#### SENIOR MANAGEMENT MEETINGS

- Formal Senior Management Meetings take place two weekly and is chaired by the Municipal Manager with the Directors.
- Informal meetings are held every two weeks.

#### IMPLEMENTATION OF BERGRIVIER MUNICIPALITY BY LAW RELATING TO MUNICIPAL LAND USE

#### **PLANNING**

- Authorised Official meetings: monthly.
- Municipal Tribunal meetings: two times per month.
- Appeal Authority: monthly / as per request.

## COMPILATION/DISTRIBUTION OF AGENDAS AND MINUTES OF ALL COUNCIL MEETINGS

#### **AGENDAS**

All the agendas for all council meetings (including committee meetings) are generated electronically and distributed to the Councillors and members not less than three days prior to the scheduled meeting.

#### **MINUTES**

- Minutes are distributed electronically at least within 7 days after each meeting.
- All approved Council and Mayoral Committee minutes are signed by the chairperson and placed on the municipal website.

#### NOTICES OF ORDINARY AND SPECIAL COUNCIL MEETINGS

Notices in terms of Section 19 of the Local Government: Municipal Systems Act, Act 32 of 2000 of Council meetings (Ordinary/Special) are advertised in the printed media as well as on the municipal website at least 7 days prior to all meetings.

# 8.4.17 SECTOR PLANS AND FRAMEWORKS IN THE DEPARTMENT HUMAN RESOURCE MANAGEMENT

## THE EMPLOYMENT EQUITY PLAN

The Employment Equity Act, 1998, (Act 55 of 1998) requires the Municipality to develop an Employment Equity Plan. The Employment Equity Plan must comply with the requirements set out in section 20 (1) of the Act. The Employment Equity Act (EEA) makes it compulsory for designated employers to implement affirmative action (AA). The Municipality is a designated employer and is therefore required to employ, train and retain the services of employees belonging to designated previously disadvantaged population groups.

The objectives of the Employment Equity Plan are to:

- i. "Promote equal opportunity and fair treatment in employment through the elimination of unfair discrimination;
- ii. Promoting diversity and respect for all employees;
- iii. Identify training and development needs, and to develop and encourage skills development for all our staff in keeping with functional and strategic requirements;
- iv. Make a positive contribution to the affirmation of historically disadvantaged individuals in a meaningful and constructive manner; and
- v. Achieving equitable representation of all demographic groups at all levels and in all categories of the workforce as ultimate tangible objective."

The Municipality's goal is to achieve a workforce profile that is broadly representative of the Western Cape people by the end of October 2017 2018. This is done through the setting of numerical goals which are based on an annual labour turnover of 5% as well as the employee age distribution. The following table sets out the Municipality's Employment Equity goals

**TABLE 98: NUMERICAL GOALS OF THE EMPLOYMENT EQUITY PLAN** 

OCCUPATIONAL LEVELS		MA	<b>LE</b>		FEMALE				TOTAL
	А	С	1	W	А	С	1	W	
EAP <sup>3</sup>	<del>17,3%</del>	<del>27,5%</del>	<del>0,2%</del>	<del>8,2%</del>	<del>14,3%</del>	<del>25,0%</del>	0,1%	<del>7,4%</del>	100%
	8.6 %	32.6 %	<del>0.3 %</del>	7.6 %	7.7 %	34.0 %	0.3 %	8.1 %	
WFP <sup>4</sup> Nov 2013	4,1%	60,9%	0,0%	<del>8,1%</del>	0,8%	<del>19,7%</del>	0,0%	6,0%	100%

<sup>&</sup>lt;sup>3</sup> Economic Active Profile - Quarterly Labour Force Survey published by Statistics South Africa

<sup>&</sup>lt;sup>4</sup> Workforce Profile

OCCUPATIONAL LEVELS		MA	<b>ALE</b>			FEMALE			
	А	С	1	W	А	С	1	W	
	4.3 %	58.1 %		8.4 %	1.1 %	19.1 %		5.9 %	
Actual WFP (A)	16	<del>235</del>	-	<del>33</del>	3	<del>76</del>	-	23	<del>386</del>
		216		30	4	71		20	357
Target WFP Sept 2018	<del>67</del>	<del>106</del>	<del>1</del>	<del>32</del>	<del>55</del>	<del>97</del>	0	<del>29</del>	<del>386</del>
(B)	31	177	0	31	24	99		18	380
EE Differential (A-B)	<del>-51</del> -	<del>129</del> 39	<del>-1</del>	1	<del>-52</del>	<del>-21</del>	<del>-0</del>	<del>-6</del>	-
	15			-1	-20	-28		2	-23
			Top mai	nagemen	t				
Current Profile (2012)	0,0%	25,0%	0,0%	50,0%	0,0%	0,0%	0,0%	25,0%	100%
Goals Oct 2013	0	1	0	2	0	0	0	1	4
Goals Oct 2014	0	1	0	2	0	0	0	0	3
Goals Oct 2015	0	1	0	2	0	0	0	0-1	<del>3 4</del>
Goals Oct 2016	0	1	0	2	0	0	0	0-1	<del>3 4</del>
Goals Oct 2017	0	1	0	2	0	0	0	0-1	<del>3 4</del>
Goals Oct 2018	0	1	0	2	0	0	0	<del>0</del> -1	<del>3 4</del>
OL Target 2017	0,0%	<del>33,3%</del>	0,0%	<del>66,7%</del>	0,0%	0,0%	0,0%	0,0%	100%
Desired Representation		25 %		50 %				25 %	
		9	Senior ma	anageme	nt				
Current Profile <del>(2012)</del>	0,0%	<del>33,3%</del> 22,2%	0,0%	<del>55,6%</del> 66,7%	0,0%	0,0%	0,0%	11,1%	100%
Goals Oct 2013	0	<del>2</del> 2	0	<del>5-</del> 6	0	0	0	1	9
Goals Oct 2014	0	3	0	5	0	0	0	1	9
Goals Oct 2015	0	3	0	4	0	1	0	1	9
Goals Oct 2016	1	2	0	4	0	1	0	1	9
Goals Oct 2017	1	2	0	3	1	1	0	1	9
<del>OL Target 2017</del>	11,1%	22,2%	0,0%	33,3%	11,1%	11,1%	0,0%	11,1%	100%
Desired Representation									
Professio	nally qua	lified and	experie	nced spec	cialists an	nd mid-ma	anageme	nt	

OCCUPATIONAL LEVELS		MA	ALE			TOTAL						
	Α	С	1	W	А	С	1	W				
Current Profile (2012)	0,0%	<del>50,0%</del> 47,1%	0,0%	<del>41,7%</del> 29,4%	0,0%	<del>0,0%</del> 17,6%	0,0%	<del>8,3%</del> 5,9%	100%			
Goals Oct 2013	θ	6	0	<del>5</del>	0	θ	0	1	<del>12</del>			
Goals Oct 2014	0	<del>6</del> 8	0	4	0	1	0	1	<del>12</del> 17			
Goals Oct 2015	1-0	<del>5</del> 8	0	4	0	1	0	1	<del>12</del> 17			
Goals Oct 2016	<del>1</del> 0	48	0	3	1	2	0	1	<del>12</del> 17			
Goals Oct 2017	1	47	0	3	1	2	0	1	<del>12</del> 17			
Goals Oct 2018	1	7							17			
OL Target 2017  Desired representation	8,3% 5.9 %	33,3%	0,0%	<del>25,0%</del> 17.6%	<del>8,3%</del> 5,9%	16,7%	0,0%	<del>8,3%</del> 5,9%	100%			
Skilled technical and a	Skilled technical and academically qualified workers, junior management, supervisors, foremen, and superintendents											
Current Profile <del>(2012)</del>	<del>1,8%</del> 0,9%	44,6% 45,6%	0,0%	<del>10,7%</del> 9,6%	<del>0,0%</del> 0,9%	<del>28,6%</del> 28,1%	0,0%	<del>14,3%</del> 14,9%	100%			
Goals Oct 2013	2	<del>50</del>	θ	12	0	32	θ	16	<del>112</del>			
Goals Oct 2014	<del>2</del> 1	<del>50-</del> 52	0	<del>12</del> 11	<del>0</del> 1	32	0	<del>16</del> 17	<del>112</del> 114			
Goals Oct 2015	4-2	<del>47</del> 51	0	<del>11</del> 10	42	<del>31</del> 34	0 <del>-30</del> 37	14	<del>112</del> 114			
Goals Oct 2016	<del>7</del> 5	<del>44</del> 46	0	<del>11</del> 10	<del>6</del> 2		0	13	112			
Goals Oct 2017	<del>10-</del> 8	<del>41</del> 43	0	<del>10</del> 9	₽3	<del>29</del> 39	0	<del>29</del> 39	<del>112</del> 114			
Goals Oct 2018	9	44	0	9	3	39	0	10	114			
OL Target 2017 Desired Representation	11,6%	34,8%	0,0%	8,0%	8,9%	25,0%	0,0%	11,6%	100%			
	Semi	i-skilled a	nd discre	tionary d	lecision r	making						
Current Profile <del>(2012)</del>	1,2%	<del>68,6%</del> 68,2%	0,0%	<del>5,8%</del> 5,9%	<del>2,3%</del> 2,4%	<del>19,8%</del> 20,0%	0,0%	<del>2,3%</del> 2,4%	100%			
Goals Oct 2014	1	<del>59</del> 58	0	5	2	17	0	2	<del>86</del> -85			
Goals Oct 2015	2	<del>55</del> 54	0	5	4	18	0	2	<del>86-</del> 85			

OCCUPATIONAL LEVELS		MA	<b>ALE</b>			FEMALE					
	А	С	1	W	А	С	1	W			
Goals Oct 2016	4	<del>51</del> 50	0	5	5	19	0	2	<del>86-</del> 85		
Goals Oct 2017	6	<del>47</del> 46	0	5	6	20	0	2	<del>86-</del> 85		
Goals Oct 2018	87	43	0	5	8	20	0	2	<del>86-</del> 85		
OL Target 2017	9,3%	50,0%	0,0%	<del>5,8%</del>	9,3%	23,3%	0,0%	<del>2,3%</del>	100%		
Desired representation	8,2%			5,9%	9,4%	23,5%		2,4%			
	l	Unskilled	and defi	ned decis	ion maki	ng					
Current Profile (2012)	<del>8,8%</del> 9,3%	73,0% 72,8%	0,0%	0,7%	0,7%		0,0%	0,0%	100%		
Goals Oct 2014	<del>13</del> 14	108 110	0	1	1	25	0	0	<del>148-</del> 151		
Goals Oct 2015	<del>17</del> 14	101	0	<del>1</del> 2	4	<del>25</del> 29	0	<del>0</del> 1	<del>148</del> 151		
Goals Oct 2016	<del>18</del> 14	94	0	<b>⊋</b> 5	6	<del>27</del> 31	0	1	<del>148</del> 151		
Goals Oct 2017	<del>19</del> 13	87	0	<del>3</del> 7	8	<del>29</del> 34	0	2	<del>148</del> -151		
Goals Oct 2018	<del>20</del> 13	80	0	49	11	<del>30</del> 35	0	3	<del>148</del> 151		
OL Target 2017	<del>13,5%</del>	<del>54,1%</del>	0,0%	2,7%	<del>7,4%</del>	<del>20,3%</del>	0,0%	2,0%	100%		
Desired Representation	8,6%	53,0%		6,0%	7,3%	23,2%					
TOTAL PERMANENT	<del>43</del>	<del>169</del>	0	<del>26</del>	<del>31</del>	<del>81</del>	0	<del>20</del>	<del>370</del>		
OCT <del>17-</del> 18	31	177		31	24	99		18	380		
Goals Oct 2013	<del>16</del>	<del>227</del>	0	<del>30</del>	3	<del>74</del>	0	<del>21</del>	<del>371</del>		
Goals Oct 2014	<del>24</del>	<del>212</del>	0	<del>28</del>	<del>12</del>	<del>75</del>	0	<del>19</del>	<del>370</del>		
Goals Oct 2015	<del>30</del>	198	0	<del>28</del>	<del>17</del>	<del>78</del>	0	<del>19</del>	<del>370</del>		
Goals Oct 2016	<del>37</del>	<del>182</del>	0	<del>27</del>	24	<del>81</del>	0	<del>19</del>	<del>370</del>		
Goals Oct 2017	43	<del>177</del>	θ	<del>29</del>	<del>31</del>	<del>83</del>	θ	22	<del>385</del>		

The workforce profile in each occupational category as set out in the 2013 2017 Employment Equity Report that was submitted to the Department of Labour during January 2014 2018 is reflected below:

# TABLE 92: PROFILE OF THE MUNICIPAL WORKFORCE PER CATEGORY

The complete Employment Equity Sector Plan is available as electronically.

# THE WORKPLACE SKILLS PLAN

The Municipality has developed a Workplace Skills Plan (WSP) for 2014/15 which was approved in April 2014. The Workplace Skills Plan for 2015/16 will be approved before the end of the financial year. The Training Committee is functional and the municipality participates in the shared training programmes that are facilitated across the District. The municipality also participates in the Masakh'iSize Bursary programme for infrastructure scarce skills.

**TABLE 99: PROFILE OF THE MUNICIPAL WORKFORCE PER CATEGORY** 

CATEGORY	YEAR	AM	СМ	IM	WM	AF	CF	IF	WF	TOTAL
Top Management	2013	0	3	0	1	0	0	0	1	5
	2014	-	1	-	2	-	-	-	1	4
	2015	-	1	-	2	-	-	-	1	4
	2016	-	1	-	2	-	-	-	1	4
	2017	-	1	-	2	-	-	-	1	4
	<del>Coals 2014</del>	9	4	9	2	9	9	9	4	4
		AM	СМ	IM	WM	AF	CF	IF	WF	
Senior Management	2013	0	3	0	6	0	0	0	1	10
	2014	-	3	-	6	-	-	-	1	10
	2015	-	3	-	<del>6-</del> 5	-	1	-	1	<del>11</del> 10
	2016	0	3	0	5	0	1	0	1	10
	2017	0	3	0	5	0	1	0	1	10
	<del>Goals 2014</del>	<u>e</u>	3	Đ	45	Đ	<del>0</del>	<b>9</b>	4	9
		AM	СМ	IM	WM	AF	CF	IF	WF	
Professionally qualified and experienced specialists and	2013	1	8	0	5	0	0	0	1	15
middle management	2014	1	8	-	5	-	-	-	1	15
	2015	-	7	-	7	-	<del>2</del> 3	-	0	<del>16-</del> 17
	<del>Coals 2014</del>	1	£	9	5	9	9	9	4	<del>15</del>
	2016	1	8	0	8	0	3	0	1	21
	2017	1	7	0	6	0	4	0	0	18
		AM	CM	IM	WM	AF	CF	IF	WF	
	2013	1	44	0	11	1	30	0	15	102

Skilled technical and academically qualified workers,	2014	1	44	-	11	1	30	-	15	102
junior management, supervisors, foremen, and	2015	<del>2</del> 0	<del>47</del> 46	-	<del>10-</del> 7	1	<del>31</del> 29	-	19	<del>110</del> 102
superintendents	<del>Goals 2014</del>	2	<del>50</del>	9	<del>12</del>	0	32	8	<del>16</del>	112
	2016	0	46	0	7	1	29	0	19	102
	2017	2	50	0	9	1	35	0	17	114
		AM	CM	IM	WM	AF	CF	IF	WF	
Semi-skilled and discretionary decision-making	2013	10	117	0	7	3	36	0	2	175
	2014	1	56	-	5	2	16	-	2	82
	2015	<del>4</del> 3	<del>68-</del> 65	0	<del>4</del> 5	<del>4</del> 3	38	0	<del>3</del> 2	<del>121</del> 116
	Goals 2014	£	<del>59</del>	Đ	5	£	<del>17</del>	<b>£</b>	2	<del>86</del>
	2016	3	65	0	5	3	38	0	2	116
	2017	4	70	0	6	4	44	0	2	130
		AM	CM	IM	WM	AF	CF	IF	WF	
Unskilled and defined decision making	2013	13	104	-	1	1	25	-	-	144
	2014	13	104	-	1	1	25	-	-	144
	2015	<del>10-</del> 12	<del>86</del> 96	0	<del>1</del> 2	1	<del>20</del> 21	0	0	<del>118</del> 132
	Goals 2014	13	108	<b>Q</b>	4	1	25	9	•	148
	2016	12	96	0	2	1	21	0	0	132
	2017	9	96	0	2	1	22	0	0	130

The complete Employment Equity Sector Plan is available as electronically.

## THE WORKPLACE SKILLS PLAN

The Municipality has developed a Workplace Skills Plan (WSP) for <del>2014/15</del> 2018/19 which was approved in April <del>2014</del> 2018. The Workplace Skills Plan for <del>2015/16</del> 2018/19 will be approved before the end of the financial year. The Training Committee is functional and the municipality participates in the shared training programmes that are facilitated across the District. The municipality also participates in the <del>Masakh'iSize Bursary</del> in the Provincial Treasury Capacity Building programme <del>for</del> infrastructure scarce skills.

The complete Workplace SkillIs Plan is available electronically.

### 8.4.18 PROGRAMMES, SYSTEMS AND BY-LAWS

The Municipality also has a number of programmes, systems and by-laws in place namely:

#### INTEGRATED MUNICIPAL INFORMATION SYSTEM

Bergrivier Municipality identified the need for an integrated document and records management system that supports the medium to long term information needs of the municipality. The system officially came into operation on 1 June 2013 and assists the Municipality to manage its documents, agendas and minutes, calendars, contracts. The System also has a Customer Care Module for the management of complaints.

#### **COMMUNICATION**

The Municipality publishes bi-annual newsletters to inform residents about important Municipal matters. The Municipality has its own website www.bergmun.org.za on which news, general information, public documents and calls for tenders and quotes are placed. Media liaison is an ongoing activity and full use is made of community and regional papers to keep the public up to date with the latest developments.

#### PERFORMANCE MANAGEMENT

Performance Management is done in terms of the Performance Management Policy approved on 26 June 2012 and is currently in the process of review. The Performance Management System is an internet based system that uses the approved Service Delivery Budget Implementation Plan (SDBIP) as its basis. The SDBIP is a layered plan comprising a Top Layer SDBIP and Departmental SDBIPs. The Top Layer SDBIP is developed following the approval of the budget and comprises quarterly high level service delivery targets. Performance reporting on the top layer SDBIP is done to the Mayoral Committee and Council on a quarterly, half yearly (Mid-year Budget and Performance Assessment Report) and annual basis (Annual Report). These performance reports are made available on our website. The TL-SDBIP for 2017/18 is to be discussed in Chapter 11.

#### **COMPLIANCE MANAGEMENT**

Compliance is managed through an internet based compliance management system Eunomia, which was implemented in July 2013. Reports on compliance are submitted to the Performance and Audit Committee on a quarterly basis.

## **MUNICIPAL BY-LAWS**

The following table indicates the status of the Municipality's by-laws.

#### **TABLE 100: STATUS OF MUNICIPAL BY-LAWS**

#### **ADOPTED**

- 1. Advertising and signage By-law(2009) & Amendment of Advertising and Signage By-law (2013)
- 2. Cemeteries and crematoria (2009
- 3. Commonage (2009)
- 4. Credit control, tariffs and debt collection (2009)
- 5. Electricity supply (2009)
- 6. Fences and walls (2009)
- 7. Fire Safety (2009)
- 8. Impoundment of animals (2009)
- 9. Informal Trading (2009)
- 10. Bylaw relating to public busses and taxis (2009)
- 11. Bylaw relating to roads and streets (2009)
- 12. Solid waste disposal (2009)
- 13. Sporting facilities (2009)
- 14. By-law relating to water supply, sanitation services and Industrial effluent (2009)
- 15. Storm water management (2009)
- 16. Liquor Trading (2013) Air Polution Control (2013)
- 17. Rules of order (2013) & Amendment (2018)
- 18. Air pollution (2009) By-Law Relating the Control of Undertakings that Sell Liquor to the Public (2018)
- 19:-Municipal Land use Planning (2015) Municipal Land Use Planning (2018)
- 20. Prevention of Public Nuisances and Public Nuisances arising from the keeping of animals (2010)
- 21. Public Amenities By-Law (2010)
- 22. Property Rates (2012)
- 23.-Advertising & Signage (amendment)(2013)
- 24. House shop (2014

CHAPTER 9: MUNICIPAL PROGRAMMES LINKED TO THE STRATEGIC GOALS AND STRATEGIC OBJECTIVES



Paragliding: A popular sport in Porterville

Photographer unknown: Photo provided

## 9.1 INTRODUCTION

The municipality as the enabler and facilitator of the Integrated Development Plan needs to plan programmes and projects for the period 2017 – 2022. These plans must be linked to the strategic goals and objectives as outlined in Chapter 2 and must ensure that the identified goals and objectives are being reached. These programmes/projects can at the time of drafting the IDP either be funded or unfunded, but needs to be incorporated into the IDP to ensure that the planning process is complete. Funding for the unfunded programmes/projects necessarily needs to be sourced.

This chapter is an overview of the focus areas per directorate linked to the identified strategic goals and strategic objectives. The purpose of this chapter is therefore to give an overview of the intended programmes for the period 2017 - 2022.

## 9.2 PROGRAMMES AND PROJECTS LINKED TO STRATEGIC GOALS AND OBJECTIVES

The strategic goals and objectives for the Fourth Generation IDP have been redrafted as to ensure a more focussed approach and to enhance integrated planning and development within the organisation as well. The table below provides an overview of the newly formulated goals and strategic objectives. The game changers linked to the goals and objectives can be viewed in Chapter 2. The alignment of the Municipality's goals and strategic objectives to the National and provincial planning framework will be demonstrated in Chapter 3.

The following are the newly formulated strategic goals and objectives:

STRATEGIC GOALS	STRATEGIC OBJECTIVES				
	1.1 To budget strategically, grow and diversify our revenue and ensure value for money-services				
Strategic Goal 1	.2 To create an efficient, effective, economic and accountable administration				
Strenghten financial sustainability and further enhancing good governance	1.3 To provide a transparent and corruption free municipality				
	1.4 To communicate effectively with the public				
	2.1 To develop and provide bulk infrastructure				
Strategic goal 2 Sustainable service delivery	2.2 To maintain existing bulk infrastructure and services				
outenable services up not y	2.3 To be responsive to the developmental needs of the communities				
	3.1 To improve the regulatory environment for ease of doing business				
Strategic Goal 3	3.2 To facilitate an environment for the creation of jobs				
Facilitate an enabling environment for economic growth to alleviate poverty	3.3 To improve the transport systems and enhance mobility of poor isolated communities in partnership with sector departments				
	3.4 To alleviate poverty				
Strategic Goal 4:	4.1 to promote healthy life styles through the provision of facilities and opportunities				
Promote a safe, healthy, educated and integrated	4.2 To promote a safe environment for all who live in Bergrivier				
community	4.3 to create innovative partnerships with sector departments for improved education outcomes and opportunities for youth development				
Strategic Goal 5:	5.1 to develop, manage and regulate the built environment				
A sustainable, inclusive and integrated living environment	5.2 to conserve and manage the natural environment and mitigate the impacts of climate change				

The following is an in-depth discussion on the planned functions and activities aligned with the strategic goals and objectives:

#### 9.2.1 STRATEGIC GOAL 1: A FINANCIALLY VIABLE AND SUSTAINABLE MUNICIPALITY

9.2.1.1 STRATEGIC OBJECTIVE 1: To budget strategically, grow and diversify our revenue and ensure value for money services

The Municipality's ability to render quality services is inextricably linked to its financial viability. Revenue is derived from three sources, namely: property rates, municipal service charges and government grants and subsidies. Property rates are payable by all property owners within the Municipal Area and service charges are payable by all consumers of services such as water, electricity etc. This revenue funds the bulk of the Municipality's operational costs and we are thus dependent on the consumer fulfilling their obligations if we are to provide value for money services.

#### **CHALLENGES**

## i. Indigent households

Poverty is impacting on a municipality's financial viability and manifests in a high number of indigent households who qualify for indigent support. The indigent grant which is financed from the portion of the equitable share in terms of the Division of Revenue Act (DORA) is no longer adequate to cover actual service costs. This is being exacerbated by increased migration into the area as evidenced by the increase in population statistics.

## ii. An inadequate and declining revenue base

Existing sources of revenue are no longer adequate to financially sustain the Municipality. The Municipality has a narrow rates base, but cannot consider excessive increases on rates and service fees as the ability of many of consumers to pay their accounts is already severally impaired by the declining economy.

## iii. Unfunded mandates

The Municipality performs a number of functions that are not core municipal functions for which the municipality are not subsidised or only partially subsidised namely housing, vehicle licencing and libraries. These services place additional pressure on the already inadequate and declining rates base but are essential to the Community.

## iv. Infrastructure and bulk service backlogs

Bulk service and service infrastructure is exceeding design capacity and the inability to provide sufficient bulk capacity makes the municipality unable to respond to development opportunities.

#### v. The cost of compliance

Compliance, although essential comes at a substantial cost to the Municipality in terms of man hours and systems. All Municipalities have the same compliance obligations irrespective of the size of the Municipality and this is particularly challenging to smaller Municipalities such as Bergrivier who have limited personnel. Compliance will be addressed under Strategic Objective 3.

## vi. Standard Chart of Accounts (SCOA)

National Treasury introduced the SCOA project during the past years. This reform is seen as the biggest reform in local government since the implementation of the MFMA. All municipalities must be had to be mSCOA compliant from ready by 1 July 2017.

#### **DEVELOPMENT PRIORITIES**

## i. Sound Financial Management

- The Municipality has sound financial management policies and procedures which it implements judiciously and high priority is placed on financial compliance. These measures will be continued and include:
  - The annual review of financial policies as required by the MFMA;
  - o The annual review of assessment rates and service tariffs;
  - o The implementation of stringent credit control measures, and
  - The implementation of GRAP.

## ii. Expenditure/ Supply Chain Management / Assets

- The SCM unit needs to be fully developed and resourced to improve on procurement. Standard operating procedures have been implemented and this has proved to be effective. A centralized order system was put in place from 1 July 2013 and the electronic management of this system is the next step;
- Improved expenditure management, especially expenditure on consultants. An expenditure control
  and cost saving intervention plan has already been adopted by the Finance Portfolio Committee and
  this will continue to be implemented over the IDP cycle, and
- The SCM Unit which is also responsible for asset management has been centralised at the Municipality's main office in Piketberg.

## iii. Financial sustainability (Income / Debtors / Credit Control / Enquiries)

- The identification and application for alternate revenue sources and continuous efforts will be made to identify alternate revenue sources through IGR structures as well as other avenues. Revenue enhancement is a risk in terms of the 2015/16 Risk Register;
- Stringent credit control measures and application of the credit control policy;
- Improving debtor management, especially alternative measures to collect overdue accounts.
   Debtor Management is a risk in terms of the 2015/16 Risk Register;
- Improving the management of water and electricity losses;

- The review of the indigent register to ensure that all indigents qualify for their indigent grant and expansion of the indigent grant programme to qualifying indigents. The increase in population could have a significant effect on the number of indigents; and
- o Improving debtor management, especially alternative measures to collect overdue accounts; and
- o The development of a long term financial plan.

## iv. Budget / Reporting / Financial Statements

o Improved financial reporting as required by Legislation and National and Provincial Treasury Guidelines.

## v. Systems / Property Valuation and Rates

- Improving financial systems: Information technology was a risk in terms of the 2015/16 Risk Register. Our financial management system hardware and software must be upgraded in accordance with our needs and to comply with the requirements of the mSCOA regulations. This will be done in phases through the Municipal Finance Management Grant;
- Municipal property rates are is one of our most important sources of income and it is imperative that the rates be based on credible valuations which are undertaken in terms of the Local Government: Municipal Property Rates Act. A General valuation was done during 2017/18 2012/13 and took effect on 1 July 20138. Two supplementary valuations will be done each year over the remainder of the IDP cycle; and
- o Implementation of SCOA.

**TABLE 101: MUNICIPAL FINANCE OPERATIONAL ACTIVITY PLAN** 

Row Labels	Sum of Original BUD1819	Sum of Adjustment BUD1819	Sum of Final BUD1920	Sum of Final BUD2021	Sum of Final BUD2122
Finance	844 174.00	844 174.00	672 174.00	160 000.00	-
Furniture &					
Equipment Finance	32 000.00	32 000.00	20 000.00	20 000.00	-
Vehicle	160 000.00	160 000.00	-	140 000.00	-
Vesta - Phoenix	652 174.00	652 174.00	652 174.00	-	-

The full capital program is contained in Chapter 10.

## 9.2.1.2 STRATEGIC OBJECTIVE 2: To create an efficient, effective, economic and accountable administration

A well-managed and resourced institution is the foundation of good service delivery and there needs to be adequate office space, human resource capacity, equipment, fleet and technology to enable the municipality to provide quality value for money services and high standards of customer care.

THE MUNICIPAL ADMINISTRATION

#### **DEVELOPMENT PRIORITIES**

i. Administrative and Committee Systems

The municipality will focus on improving administrative and committee systems and procedures to improve efficiency. The IMIS electronic document system was acquired in 2012/13, and this facility improved management of mail, records and Council and Committee Agendas. The electronic document management system, Integrated Municipal Information System (IMIS), greatly improved the management, flow, control and reporting of mail, official records, Committee Agendas and Minutes. The strategic decision was made in the 2017/18 financial year to deploy the upgrade of IMIS from version 6 to version 7.

## ii. Information technology communication systems

During 2012/13 an Information Communication Technology Strategy Framework was adopted that aligned ICT objectives and strategies with the business needs. During 2013/14 the State IT Agency assisted with a new ITC Strategic Plan which was approved on 24 June 2014 and has been used as a guideline for ICT budgeting purposes. The ICT Steering Committee was established in 2011 and ICT governance policies approved in 2013. Priority will be given to the implementation of this plan.

The Municipality took a strategic decision to assimilate various disparate ICT systems, and established a corporate GIS system. The plan is to establish a central Management Information System that will assist with revenue collection, budgeting, reporting and good governance.

**TABLE 102: MUNICIPAL ADMINISTRATION OPERATIONAL ACTIVITY PLAN** 

Row Labels	Sum of Original BUD1819	Sum of Adjustment BUD1819	Sum of Final BUD1920	Sum of Final BUD2021	Sum of Final BUD2122
Furniture & Equipment - Corporate					
Services	8 000.00	8 000.00	30 000.00	20 000.00	20 000.00
Photocopier machine for new office building	-	ı	150 000.00	-	-
Recording equipment for committee room	-	-	-	160 000.00	-
Sedan Vehicle	-	-	190 000.00	-	-
Furniture and equipment - Director Corporate Services	10 000.00	10 000.00	40 000.00	35 000.00	35 000.00
IMIS: Upgrade from version 6 to 7	-	-	-	250 000.00	100 000.00
Installation of fire suppression system in archives and server room	250 000.00	-	_	450 000.00	-
IT Equipment (Move to Community Services)	-	-	-	110 000.00	-
IT System Upgrade (Enhancement of IT system : Business continuity)	500 000.00	750 000.00	640 000.00	500 000.00	500 000.00
Replacement of computers	340 000.00	340 000.00	250 000.00	250 000.00	250 000.00

#### • HUMAN RESOURCE MANAGEMENT AND LABOUR RELATIONS

#### **DEVELOPMENT PRIORITIES**

#### i. Good Labour Relations

The fostering of good labour relations is on-going.

#### ii. Staff morale and wellness

Programmes and other initiatives will be implemented to boost staff morale and ensure that the wellbeing of staff are addressed. (On-going).

## iii. Policy development

HR Policy review and development: An extensive HR policy audit was undertaken during 2012/13 which identified which human resource policies need to be reviewed. Policy reviews will be done in accordance with this. (On going).

Policy development and reviews will be done continuously.

## iv. Occupational Health and safety (OHS)

An Occupational Health and Safety Plan has been developed and it will be ensured that all legislative requirements pertaining to OHS are complied with (on-going).

## v. Skills development

Skills development of Councillors and Officials: The municipality needs to focus on ensuring that it has the skills and competencies that is needed in the future. The municipality also needs to focus on reducing the utilisation of consultants and service providers by developing in-house skills resources. This is addressed in the Work Place Skills Plan which will be implemented on an on-going basis.

## vi. Employment Equity

A new Employment Equity Plan was approved by Council on 26 March 2013 will be approved by Council. Delays are being experienced with the transformation of the Municipality as difficulty is experienced in attracting suitably qualified personnel from designated groups. The municipality needs to focus on improved compliance with the Employment Equity Plan (On-going).

## vii. Career Path Plan

Development of a career path plan to retain skilled personnel whom the Municipality has invested time and money training.

**TABLE 103: HUMAN RESOURCES OPERATIONAL ACTIVITY PLAN** 

Row Labels	Sum of Original BUD1819	Sum of Adjustment BUD1819	Sum of Final BUD1920	Sum of Final BUD2021	Sum of Final BUD2122
Computers for Training	-	-	-	150 000.00	-
Electronic Filing System	-	-	-	150 000.00	-
Furniture & Equipment -					
Human Resources	30 000.00	30 000.00	30 000.00	30 000.00	30 000.00

Row Labels	Sum of Original BUD1819	Sum of Adjustment BUD1819	Sum of Final BUD1920	Sum of Final BUD2021	Sum of Final BUD2122
Portable Meeting Recorder	-	-	30 000.00	-	-
Sedan Vehicle	-	-	-	-	-
Time and Attendance System (PAYDAY)	_	_	_	_	_

DEVELOPMENT PRIORITY	LINK	INTERVENTION / ACTIVITY	FUNDING	FINANCIAL YEAR
Occupational Health & Safety	-	Implementation of Audit Risk results	-	<del>2017-2022</del> 2019-2024
Occupational Health & Safety	-	Facilitating and conducting regular safety inspections	-	<del>2017 2022</del> 2019-2024
Occupational Health & Safety	-	Annual Assessment Report	-	<del>2017-2022</del> 2019-2024
Employment Equity	EE Plan	Conduct a quantitative analysis of the workforce by determining the percen-tage of under-representation of designated groups in every occupational level	-	<del>2017-2022</del> 2019-2020
Employment Equity	EE Plan	Quarterly reports regarding Employment Equity Achievements in the municipality	-	<del>2017-2022</del> 2019-2024
Employment Equity	EE Plan	Increase the representation of people with disabilities" with 0,5% per year.	=	<del>2017/2018</del>
Recruitment	-	Implementing an electronic application system Developing the means to reduce the time taken to fill vacancies (Staff)	-	<del>2017-2022</del> 2019-2020
Career Path Plan	=	Conduct an assessment of the municipality's organogram and identify scarce skills posts	-	<del>2017/2018</del>
Labour Relations	=	Purchase a time and attendance system	R250 000	<del>2018/2019</del>
Policy development	-	Regular review of HR related policies to bring them in line with new legislation and collective agreements	-	<del>2017-2022</del> 2019-2024
Personnel administration	-	Furniture and Equipment	R 30 000	2019-2020
Personnel administration	-	Portable meeting recorder	R 30 000	2019-2020
Personnel administration	-	Electronic Filling Filing system	R300 000 R 150 000	<del>2017-2022</del> 2020-2021

DEVELOPMENT PRIORITY	LINK	INTERVENTION / ACTIVITY	FUNDING	FINANCIAL YEAR
Personnel administration	-	Computers for Training	R 150 000	2020-2021
Training and Development	<del>WSP</del>	All grants successfully claimed against the skills development levy will exclusively be utilized for purposes of the education, training and develop-ment of staff or purposes closely linked to the education, training, and develop-ment of staff.	H	<del>2017- 2022</del>
Training and Development	WSP	Maximize all appropriate oppor-tunities for Discretionary grants and other training opportunities offered by the LGSETA and other SETA'S	-	<del>2017-2022</del> 2019-2024
Training and Development	WSP	Source additional funding from the LGSETA and other SETA'S to implement identified training	-	<del>2017-2022</del> 2019-2024
Training and Development	WSP	Implementation of training as identified in the WSP	-	<del>2017-2022</del> 2019-2024

## 9.2.1.3 STRATEGIC OBJECTIVE 3: To provide a transparent and corruption free municipality

The Municipality will strive to improve its governance and accountability, by ensuring that the necessary systems and structures are in place. Structures will be adequately capacitated and supported to play the role that is expected of them. It is also imperative that the Municipality maintain good intergovernmental and other beneficial external relations.

#### i. COMPLIANCE

## **DEVELOPMENT PRIORITIES**

Improve compliance levels: the municipality needs to build capacity and optimally use the compliance management system, Eunomia. This is to continuously improve compliance to National and Provincial legislation as well as National and Provincial Reporting Guidelines. (On going).

## ii. ANTI- FRAUD AND CORRUPTION

## **DEVELOPMENT PRIORITIES**

Anti-fraud and corruption is a game changer to ensure zero tolerance to fraud and corruption transgressors. This will be addressed on an on-going basis as part of the Anti-fraud and corruption strategy. (On going).

## iii. CLEAN AUDIT

#### **DEVELOPMENT PRIORITIES**

Bergrivier municipality again achieved a clean audit for the 2015/16 2017/18 financial year. The municipality will continuously strives to achieve this achievement in future. (On going).

#### iv. RISK MANAGEMENT

#### **DEVELOPMENT PRIORITIES**

The municipality will strive to improve risk management by identifying and managing risks on an ongoing basis and will give specific attention to the risks as identified in the Risk Register. (Strategic and Departmental). The risk register will be available electronically linked to the electronic IDP. (On going).

## V. OVERSIGHT

#### **DEVELOPMENT PRIORITIES**

The municipality is improving the oversight role of all Committees (Internal and external) involved in Oversight: This includes the development of the capacity of Portfolio Committees as well as streamlining and ensuring optional functionality of other Committees who play an oversight roll such as the Audit, Performance Management, MPAC and Oversight Committee.

#### v. INTEGRATED DEVELOPMENT PLANNING

## **DEVELOPMENT PRIORITIES**

- Improve integration of municipal planning processes: The municipality needs to integrate planning processes more closely, especially the IDP, budget and performance management system;
- The Municipality will actively participate in the Provinces intergovernmental relations initiatives,
   with specific attention to the Joint Planning Initiative, the IDP Indaba's and MGRO; and
- The Municipality will also play the role required of it to ensure successful roll out of the Back to Basics initiative.

#### vi. PERFORMANCE MANAGEMENT

#### **DEVELOPMENT PRIORITIES**

Improve performance management and reporting: the municipality will focus on improving performance reporting standards, cascading performance management to senior and middle management and ensure continuous evaluation of performance.

# vii. POLICY AND BY-LAW DEVELOPMENT

#### **DEVELOPMENT PRIORITIES**

Policies and by-laws are reviewed / developed on an on-going basis.

#### viii. INTERGOVERNMENTAL RELATIONS

#### **DEVELOPMENT PRIORITIES**

- Bergrivier Municipality prides itself on innovative partnerships to ensure a collective approach to
  developments. Optimal use of the Intergovernmental structures will be made to ensure much
  needed programmes and funding from national and provincial departments. This will specifically
  be on educational and social wellness programmes.
- Thusong Programme:

Bergrivier was allocated funds to build a Thusong Centre in Piketberg in 2012/13, but the project could not proceed due to insufficient commitment from tenants from Provincial and Government Departments and insufficient funding to construct and manage a Thusong Centre. There is still a dire need for the government services that are part and parcel of the Thusong Programme, and emphasis is currently placed on a Mobile Thusong Programmes throughout the Municipal area.

#### viii. INTERNATIONAL RELATIONS

#### **DEVELOPMENT PRIORITIES**

i. Bergrivier Municipality has developed strong relations with Heist-op-den-Berg in Belgium and will focus on waste management, public participation and youth development programmes. Bergrivier Municipality has applied for funding from the Belgium Federal Government and the final outcome of the application is awaited. The following funding is currently under consideration:

Outcome	Year	Capital	Operational	Staff	Total requested	New scenario budget
	2017	16 666	10 000	23 334	50 000	30 000
CD4.	2018	16 666	10 000	23 334	50 000	40 000
SD1: Stedenband	2019	20 000	12 000	28 000	60 000	30 000
BERGRIVIER	2020	20 000	12 000	28 000	60 000	40 000
BENGRIVIER	2021	20 000	12 000	28 00	60 000	40 000
	Totaal	93 332	56 000	130 668	280 000	180 000

## 9.2.1.4 Strategic Objective 4: To communicate effectively with the public

#### i. PUBLIC PARTICIPATION

#### **DEVELOPMENT PRIORITIES**

- The municipality will improve the stakeholder management through the continuous identification of key stakeholders, and sectors and the updating of the stakeholder data base.
- The municipality will also review the stakeholder participation forums, with a view to making them more inclusive and effective (On-going).
- The municipality will continue the process of engaging individually with the 14 sectors identified within the municipality through the newly elected ward committees (On-going).

#### ii. WARD COMMITTEES

#### **DEVELOPMENT PRIORITIES**

• Ward Committee development: The Ward Committees were elected in September 2016, and inducted and trained in October 2016. The ward committees have also been directly involved in the prioritisation of community needs and identification of projects to address some of these needs during their term of office. The Department of Strategic Services also needs to ensure that there is sufficient administrative support to the Ward Committees to perform their duties.

#### iii. COMMUNICATION

#### **DEVELOPMENT PRIORITIES**

Dedicated attention will be given on improving internal and external communication. Internally the focus will be on improving inter-departmental planning, functioning, liaison, cooperation and communication. Externally the focus will be to communicate with the communities through improved newsletters, web content, bulk email and text messages and by ensuring that the public documents are more user friendly.

## iv. IMPROVED CLIENT SERVICES

The municipality will endeavour to improve client services and will review the Customer Care Charter. An annual Client Services Survey is done annually to measure compliance with the standards contained in the charter. The municipality will also focus on the management and resolution of complaints (on-going).

## 9.2.2 STRATEGIC GOAL 2: SUSTAINABLE SERVICE DELIVERY

This strategic objective relates to the core function of the municipality in providing basic services to the Community. Adequate bulk and service infrastructure is a prerequisite to the provision of services that provide for the basic needs of the community and enables the municipality to respond to development opportunities that

## 9.2.2.1 To develop and provide bulk infrastructure

Most of the bulk service infrastructure in all the major towns is exceeding its design capacity which makes the municipality unable to respond to development opportunities and in so doing grow the local economy. It even limits our ability to provide for housing which is a basic human right. Bulk service infrastructure is funded through MIG funding and our allocations are as follows for the remainder of this IDP cycle.

Although there is a major improvement in the spare capacity of especially bulk water and waste water infrastructure, care must be taken to allow for developments within the limits of the available bulk capacity.

Adjustme WY PROJECT\_OWN\_DESCRIPTI **Original** Final Final Final DeptDescription **DORP** nt BUD2021 BUD1819 BUD1920 BUD2122 ON BUD1819 **PV Pumpline** 2 689 116 Sewerage PV 1 2 689 116 1 646 201 Refurbishment and PV 9 155 884 Waste Water Treatment 9 155 884 upgrade of WWTW Sports Grounds and VD, EK, **MIG Ringfenced projects** 4 709 000 4 709 000 Stadiums PV (sport) **VD Pumpline and** VD 4 427 562 4 909 812 Sewerage Pumpstation Upgrading of existing Storm Water Management PB stormwater network at 2 639 183 low cost housing Solid Waste Removal BR Collection Points SW (BR) 5 409 000 **Upgrade Sidewalks** BR 3 230 000 Roads (Bergrivier) Upgrade of roads and 2 414 000 Roads AUR \_ 1 130 435 stormwater Upgrade of roads and Roads RED 1 304 348 stormwater Upgrade of roads and Roads PV 1 530 000 2 125 000 stormwater Upgrade of roads and РΒ 1814640 Roads stormwater Upgrade of roads and Roads VD 2 934 200 stormwater Upgrade of roads and ΕK 869 271 1 304 348 Roads stormwater 16 554 16 554 12 017 12 493 13 178 000 000 000 000 000

**TABLE 104: MIG INFRASTRUCTURE** 

#### i. WATER

The Municipality provides water services to all towns in its area of jurisdiction with the exception of Goedverwacht, Wittewater and De Hoek which are private towns.

#### **CHALLENGES**

## • Bulk service provision

Bulk water supply is one of the most critical development issue and features high on the priority lists of almost all our towns. The availability of bulk water supplies in Piketberg and Velddrif (complete the construction of a 5 Ml reservoir 16/17 financial year to address some of the backlogs) is also inadequate to allow for any significant development. The drought forced us to be innovative regarding storage capacity. Bergrivie Municipality apply for a Section 30 A permit in terma of the NEMA legislation which allow us to make minor changes in the rivier bed to create additional ways of storage capacity. Council also made provision for an water augmentation program to enable us to sunk 4 successful borehole which still have to ve equipped and connected to the existing network. The water allocation for Piketberg and Velddrif is also a concern and the usage is exceeding the current allocation from the Department of Water and Sanitation. The storage capacity of Piketberg needs to be increased by 3.5 Ml, but the limitations of MIG funding allocations only allow the municipality to proceed after the upgrading of the Waste Water Sewerage Plant at Porterville.

#### **DEVELOPMENT PRIORITIES**

## i. Reducing bulk and service infrastructure capacity backlogs (water)

The current reality for the next five years is that the only water related infrastructure will be the construction of the reservoir Piketberg (planned for 20/21) to increase the storage capacity, mainly because of the limited Municipal Infrastructure Grant allocated to Bergrivier Municipality. The implementation of the water augmentation plan as well as the additional storage capacity in the Berg river assist a great deal in reducing our water backlogs with minimal financial implications

## ii. Master Plan development and revision

The Water and Sewerage Master Plan was updated in June 2015.

## iii. Water Services Development Plan

The Water Services Development Plan (WSDP) was reviewed by 30 June 2016. Water losses at the end of the 2015/16 financial year were at 10,53.

The full capital program is contained in Chapter 10, but the most significant capital development priorities are indicated on the table below:

**TABLE 104: WATER CAPITAL DEVELOPMENT PRIORITIES** 

Row Labels	Sum of Original BUD1819	Sum of Adjustment BUD1819	Sum of Final BUD1920	Sum of Final BUD2021	Sum of Final BUD2122
Water Distribution	6 155 000.00	5 211 000.00	685 000.00	1 485 000.00	2 362 000
Augmentation	10 000.00	10 000.00	-	-	-

Row Labels	Sum of Original BUD1819	Sum of Adjustment BUD1819	Sum of Final BUD1920	Sum of Final BUD2021	Sum of Final BUD2122
Build New Reservoir					
(Piketberg)	-	-	-	-	-
Data logger - Riemvasmaak	-	-	-	-	-
Furniture & Equipment - Water	-	-	10 000.00	10 000.00	12 000.00
Ground Water Investigations (VD)	250 000.00	-	-	-	-
Pressure valve (Renew)	140 000.00	140 000.00	-	-	-
Pumps (standby)	220 000.00	220 000.00	180 000.00	200 000.00	200 000.00
Pyp Vervangingsprogram	200 000.00	200 000.00	_	300 000.00	300 000.00
Refurbish Water Towers	-	-	-	-	500 000.00
Replace asbestos pipes and valves	-	-	-	150 000.00	150 000.00
Replace Mains from Source	_	-	_	100 000.00	100 000.00
Replace redundant meters	150 000.00	150 000.00	220 000.00	250 000.00	250 000.00
Replace water meters	150 000.00	356 000.00	180 000.00	200 000.00	250 000.00
Soft Starters Monte Bertha	-	-	-	-	300 000.00
Standby booster pump	125 000.00	125 000.00	-	-	-
Tools	-	-	25 000.00	25 000.00	25 000.00
Water conservation demand management intervention	4 910 000.00	4 010 000.00	-	150 000.00	150 000.00
Water Renewals	-	-	70 000.00	100 000.00	125 000.00
Row Labels	Sum of Original BUD1819	Sum of Adjustment BUD1819	Sum of Final BUD1920	Sum of Final BUD2021	Sum of Final BUD2122
Water Treatment	150 000.00	150 000.00	300 000.00	320 000.00	460 000.00
Dam Safety Reports	-	-	-	-	90 000.00
Purchase new borehole pumps	50 000.00	50 000.00	50 000.00	-	-
Refurbish boreholes (Rooigat)	-	-	-	-	-
Security at Reservoir/Pump Stations	-	-	150 000.00	200 000.00	250 000.00
Telemetery: Water	100 000.00	100 000.00	100 000.00	120 000.00	120 000.00

## ii. SANITATION

The Municipality provides sanitation services to all towns in its area of jurisdiction with the exception of Goedverwacht, Wittewater and De Hoek which are private towns.

## **CHALLENGES**

Challenges impacting on the delivery of basic services (sanitation) are:

## • Bulk service provision

Adequate bulk sanitation capacity is a prerequisite to development and insufficient bulk capacity is limiting development potential, especially in Porterville and Velddrif. Bergrivier Municipality will

start with the upgrading of the Waste Water Treatment Works at Porterville during the 2017/18 financial year. The scope of the works versus the available MIG funding will only allow us to complete the project during the 2018/20 financial year. The next project regarding Waste Water will be the upgrading of the Velddrif Waste Water Works and is planned for construction to start during the 2021/22 financial year. The civil component of the waste water treatment works (WWTW) is completed and we are currently in the process of implementing the mechanical en electrical components of the waste water treatment works. The capacity of the WWTW has been doubled from 0.75 MI/day to a capacity of 1.5 MI/day.

## **DEVELOPMENT PRIORITIES**

## Reducing bulk and service infrastructure capacity backlogs

The upgrading of the Piketberg and Velddrif Waste Water Treatment Works with the least spare capacity available is the highest priority to reduce the Waste Water backlogs.

## Master Plan development and revision

The Water and Sewerage Master Plan was updated in June 2015.

The full capital program is contained in Chapter 10, but the most significant capital development priorities are indicated on the table below:

**TABLE 105: SANITATION CAPITAL DEVELOPMENT PRIORITIES** 

Row Labels	Sum of Original BUD1819	Adjustment		Sum of Final BUD2021	Sum of Final BUD2122
Sewerage	3 547 116.00	3 547 116.00	6 826 763.00	6 217 812.00	1 600 000.00
Fencing Sewer Pump Stations	60 000.00	60 000.00	150 000.00	250 000.00	300 000.00
Furniture & Equipment - Sewerage	8 000.00	8 000.00	8 000.00	8 000.00	10 000.00
New Vacuum Tanker Truck	-	-	-	-	-
PV Pumpline	2 689 116.00	2 689 116.00	1 646 201.00	-	-
Replace rising mains in pump stations	150 000.00	150 000.00	-	200 000.00	220 000.00
Sewer Renewals	60 000.00	60 000.00	60 000.00	100 000.00	120 000.00
Sewerage stand by pumps	180 000.00	180 000.00	40 000.00	250 000.00	300 000.00
Switchgear and pumps	120 000.00	120 000.00	200 000.00	200 000.00	300 000.00
Telemetry	120 000.00	120 000.00	130 000.00	130 000.00	150 000.00
Telemetry at pump stations	150 000.00	150 000.00	150 000.00	150 000.00	180 000.00
Tools	10 000.00	10 000.00	15 000.00	20 000.00	20 000.00
VD Pumpline	-	-	-	-	-
VD Pumpline and Pumpstation	-	-	4 427 562.00	4 909 812.00	-

#### iii. ELECTRICITY

The Municipality is responsible for the distribution of electricity in all urban areas except Goedverwacht, Wittewater and De Hoek. The Municipality only distributes electricity to a small portion of Eendekuil where the low cost houses are situated (162 households). ESKOM distributes electricity to the areas not serviced by the Municipality.

#### **CHALLENGES**

#### **Bulk service provision**

There is an adequate bulk supply at this stage, but additional capacity may be required to accommodate development applications depending on the energy requirements of the development. Although there is currently enough capacity available in general, Velddrif and Piketberg is fast reaching their maximum capacity. Energy control measures like the implementation of solar panels, the installation of LED lights and a ripple control system will also become a priority in order to curbe and control usage rather than expanding the Eskom capacity at a very high cost.

The Municipality also start preparing look at innovative methods to manage energy supply and/or alternative means of energy.

#### **DEVELOPMENT PRIORITIES**

- The upgrading of bulk services and reticulation network
- The minimization of electricity losses

Electricity losses were  $\frac{10.13 \%}{9.65 \%}$  for  $\frac{2015/16}{16}$  2017/18 financial year and the municipality will strive to continuously reduce losses (on-going).

The full capital program is contained in Chapter 10, but the most significant capital development priorities are indicated on the table below:

**TABLE 106: ELECTRICITY CAPITAL DEVELOPMENT PRIORITIES** 

Row Labels	Sum of Original BUD1819	Sum of Adjustment BUD1819	Sum of Final BUD1920	Sum of Final BUD2021	Sum of Final BUD2122
Electricity	5 086 695.65	5 478 000.00	8 828 391	8 597 826	10 537 826
Bulk meter replacement	60 000.00	60 000.00	60 000.00	80 000.00	90 000.00
Furniture & Equipment - Electricity	8 000.00	8 000.00	60 000.00	80 000.00	90 000.00
High tension circuit breakers	30 000.00	30 000.00	-	50 000.00	60 000.00
High tension pole replacements	50 000.00	50 000.00	-	80 000.00	80 000.00
Ht Feeder to Redelinghuys	200 000.00	200 000.00	-	-	-
Install mini - sub for increased demand Basson str Res area P/V	-	-	-	-	400 000.00
Install mini - sub for increased demand in industrial area	410 000.00	410 000.00	-	-	-

Larger HT Switches - standby battery cell	70 000.00	70 000.00	-	-	120 000.00
Mid block lines	-	-	340 000.00	400 000.00	500 000.00
Network Renewals	600 000.00	600 000.00	750 000.00	1 100 000	1 000 000
Piet Retief Sub	-	1	-	-	-
Radios	-	-	50 000.00	160 000.00	_
Replace Dwarskerbos O/H lines with Cable	-	1	600 000.00	700 000.00	800 000.00
Replace O/H feeder to Monte Bertha	-	-	600 000.00	700 000.00	950 000.00
Replace streetlights - EEDSM	-	-	1 000.00	-	-
Replace Switchgear C/O Lang and Kloofstreet P{/B	-	-	400 000.00	-	-
Replace Switchgear Peperstreet Sstation P/B and Minisub	-	-	-	-	500 000.00
Replace swithgear at Museum sub Porterville	-	-	-	-	600 000.00
Replacing conventional electricity meters with prepaid	500 000.00	500 000.00	750 000.00	900 000.00	1 000 000
VD Bulk Upgrading switching station and feeders	2 608 695.65	3 000 000.00	5 217 391	4 347 826	4 347 826
Voertuigvervanging/Cherry Picker	550 000.00	550 000.00	-	-	-
Row Labels	Sum of Original BUD1819	Sum of Adjustment BUD1819	Sum of Final BUD1920	Sum of Final BUD2021	Sum of Final BUD2122
Street Lighting	180 000.00	180 000.00	170 000.00	240 000.00	-
Meter streetlights	30 000.00	30 000.00	30 000.00	40 000.00	-
Replace street lights	150 000.00	150 000.00	140 000.00	200 000.00	-

## iv. ROADS (INCLUDING CURBS AND PAVEMENTS)

## **CHALLENGES**

Roads are maintained and developed in accordance with the Pavement Management System. The Community expressed dissatisfaction with the state of the roads during the previous IDP Public Participation Process, but many of the roads that they were dissatisfied with are Provincial roads which were given through to the Department of Transport and Public Works. The Municipality plans to upgrade some of the roads in the smaller towns by using own funds and MIG funds.

#### **DEVELOPMENT PRIORITIES**

- The upgrading of the road network
- The Pavement Management System and Storm Water Master Plan must be updated regularly (subject to funding).
- The development of an Integrated Transport Plan (ITP) (In process)

The full capital programme is contained in Chapter 10, but the most significant capital development priorities are indicated on the table below:

**TABLE 107: ROADS AND PAVEMENTS CAPITAL DEVELOPMENT PRIORITIES** 

Row Labels	Sum of Original BUD1819	Sum of Adjustment BUD1819	Sum of Final BUD1920	Sum of Final BUD2021	Sum of Final BUD2122
Roads	6 018 000	6 518 000	9 404 054	14 523 188	15 029 000
Aankoop van Veeldoelige Watertrok	-	-	900 000.00	900 000.00	-
Aankoop van Vragmotor ( Tipper)	550 000.00	785 000.00	-	-	-
Bus Route	-	-	-	-	100 000.00
Cement ditches in Aurora	60 000.00	60 000.00	60 000.00	80 000.00	80 000.00
Chemical sprayer mounted on LDV	-	-	-	-	-
Concrete Mixer	-	-	-	-	50 000.00
Construction of Roads	-	-	-	-	500 000.00
Construction of roads: RDP Houses	350 000.00	350 000.00	300 000.00	300 000.00	300 000.00
Construction/Design of roads	350 000.00	350 000.00	400 000.00	600 000.00	800 000.00
Digger	-	-	-	-	-
Furniture & Equipment - Roads	8 000.00	8 000.00	10 000.00	10 000.00	10 000.00
Harden Pavements	-	-	-	-	-
Harden pavements (Wyk 3 & 4)	200 000.00	200 000.00	200 000.00	200 000.00	250 000.00
Hardening of Pavements - Walking Routes	-	100 000.00	-	-	-
Leveling of Noordhoek Pavements	-	200 000.00	-	-	-
Pave sidewalks (PV - 200 & VD - 200)	350 000.00	350 000.00	400 000.00	450 000.00	500 000.00
Radios	20 000.00	20 000.00	-	-	-
Redelinghuys Aandblomstraat	-	200 000.00	-	-	-
Reseal Voortrekker Road	-	-	-	500 000.00	500 000.00
Reseal/Construction of streets	1 800 000.00	1 800 000.00	2 000 000.00	2 200 000.00	2 400 000.00
Street name curb stones	50 000.00	50 000.00	-	50 000.00	50 000.00
Tools	60 000.00	60 000.00	80 000.00	100 000.00	100 000.00
Tracking Devices	50 000.00	50 000.00	-	50 000.00	50 000.00
Transport Trailers Multi Purpose	-	-	-	-	70 000.00
Upgrade of roads and stormwater	-	-	3 304 054.00	7 583 188.00	4 539 000.00
Upgrade Sidewalks (Bergrivier)	-	-	-	-	3 230 000.00
Verleng Calendullastraat	300 000.00	65 000.00	-	-	-
Voertuigvervanging	1 870 000.00	1 870 000.00	1 750 000.00	1 500 000.00	1 500 000.00
Walk Behind Roller	-	-	-	-	-

# v. STORM WATER

# **CHALLENGES**

Storm water infrastructure is maintained and developed in accordance with the Storm Water Master Plan in Piketberg and Porterville, which are the priority areas. A plan is in process of being developed for Redelinghuys and Velddrif.—The Municipality plans to use MIG funds in order to alleviate some of the storm water problems in ward 4 Piketberg.

#### **DEVELOPMENT PRIORITIES**

Systematic upgrading and maintenance of the storm water systems.

The full capital program is contained in Chapter 10, but the most significant storm water capital development priorities are indicated on the table below:

**TABLE 108: STORM WATER CAPITAL DEVELOPMENT PRIORITIES** 

Row Labels	Sum of Original BUD1819	Sum of Adjustment BUD1819	Sum of Final BUD1920	Sum of Final BUD2021	Sum of Final BUD2122
Storm Water Management	280 000.00	480 000.00	2 984 183	385 000.00	551 000.00
Construction of storm water channels at low cost houses	230 000.00	230 000.00	290 000.00	290 000.00	300 000.00
Flood Prevention (116 Houses)	-	-	-	40 000.00	40 000.00
Furniture & Equipment - Stormwater Management	5 000.00	5 000.00	5 000.00	5 000.00	6 000.00
Low water bridge: Park Street	10 000.00	10 000.00	15 000.00	15 000.00	15 000.00
Opgradering/ Konstruksie van Brue - Porterville	-	200 000.00	-	-	-
Stabilise "Wintervoor" (Flood prevention)	35 000.00	35 000.00	35 000.00	35 000.00	40 000.00
Subsurface Drains	-	-	-	-	150 000.00
Upgrading of existing stormwater network at low cost housing	-	-	2 639 183	-	-

#### vi. SOLID WASTE MANAGEMENT

#### **CHALLENGES**

#### Land fill sites

The rehabilitation of landfill sites was deemed a priority by almost all our Communities which is testimony to an ever increasing level of environmental awareness that must be encouraged. All the landfills are licenced, but the rehabilitation costs of these sites remain a challenge. The rehabilitation of the Piketberg site is estimated to cost R 25.983 million while the Porterville site will cost R 23.535 million. The total rehabilitation cost of the landfill sites are estimated at R 87 million rand. The Municipality does not have the cash reserves for this expenditure, but nevertheless regards it as a priority and will endeavour to obtain funding. The closure and rehabilitation of the Velddrif site forms part of a land exchange in terms of which the new owner will bear the rehabilitation costs.

### **DEVELOPMENT PRIORITIES**

Implementation of the Draft Integrated Waste Management Plan

# Rehabilitation of solid waste disposal sites

The full capital program is contained in Chapter 10, but the most significant capital development priorities are indicated on the table below:

**TABLE 109: WASTE MANAGEMENT CAPITAL DEVELOPMENT PRIORITIES** 

Row Labels	Sum of Original BUD1819	Sum of Adjustment BUD1819	Sum of Final BUD1920	Sum of Final BUD2021	Sum of Final BUD2122
Solid Waste Removal	1 102 000.00	1 102 000.00	977 000.00	708 000.00	6 683 000.00
Collection Points SW (BR)	-	-	-	-	5 409 000.00
Enlarge recycling building (VD/PB)	700 000.00	700 000.00	400 000.00	-	-
Establish composting facility (VD/PB)	100 000.00	100 000.00	200 000.00	300 000.00	300 000.00
Fence at Transfer Station	250 000.00	250 000.00	250 000.00	250 000.00	-
Furniture & Equipment - Refuse Removal	6 000.00	6 000.00	6 000.00	6 000.00	8 000.00
Recycling Building	-	-	-	-	-
Refuse Bins and stands	30 000.00	30 000.00	30 000.00	40 000.00	40 000.00
Refuse carts	10 000.00	10 000.00	-	16 000.00	18 000.00
Refuse collection point (RH/DKB/EK)	-	-	-	-	-
Refuse compactor	-	-	-	-	-
Replace CEX 1592	-	-	-	-	900 000.00
Tools	6 000.00	6 000.00	6 000.00	6 000.00	8 000.00
Trailers x2	-	-	85 000.00	90 000.00	-
Row Labels	Sum of Original BUD1819	Sum of Adjustment BUD1819	Sum of Final BUD1920	Sum of Final BUD2021	Sum of Final BUD2122
Waste Water Treatment	9 235 884.00	9 235 884.00	2 520 000.00	1 020 000.00	380 000.00
Chlorine Contact Channels	-	-	-	400 000.00	-
Chlorine Scale	-	-	20 000.00	-	-
Fencing WWTW	-	-	-	250 000.00	300 000.00
Refurbishment and upgrade of WWTW	9 155 884.00	9 155 884.00	-	-	-
Refurbishment and upgrade of WWTW (own funding)	-	-	2 500 000.00	-	-
Roof at Inlet Works (Green Drop requirements)	30 000.00	30 000.00	-	300 000.00	-
Security at WWTW	50 000.00	50 000.00	-	70 000.00	80 000.00

# 9.2.2.2 To maintain existing bulk infrastructure and services

# i. WATER

## **CHALLENGES**

## • Service infrastructure:

Maintenance and upgrading of the water network is done in accordance with the Water and Sewerage Master Plan and is on-going.

## • Compliance with Blue Drop Standards

Compliance to Blue Drop Standards is becoming increasingly difficult and costly and the Municipality has insufficient funding to upgrade plants and network infrastructure in order to adhere to the compliance prerequisites.

#### **DEVELOPMENT PRIORITIES**

 Maintenance and development of water service infrastructure and networks to maintain a good standard of service delivery

Maintenance and upgrading of the water network is done in accordance with the Water and Sewerage Master Plan and is on-going. Water losses due to ageing infrastructure are identified as a risk.

#### Compliance with Blue Drop Standards

Water Quality is determined against four criteria, namely Microbiological (Health), Chemical (Health) Physical (Non Health), SANS 241. On average per town, the water quality increase from 92 % to 96.7 % during the past two years. The Municipality continuously strive to increase the water quality in the region.

#### ii. SANITATION

#### **CHALLENGES**

Challenges impacting on the delivery of basic services (sanitation) are:

Service infrastructure

Maintenance and upgrading of the sewer network is done in accordance with the Water and Sewerage Master Plan and is on-going.

• Compliance with Green Drop Standards

Compliance to Green Drop Standards is becoming increasingly difficult and costly and the Municipality has insufficient funding to upgrade plants and network infrastructure in order to adhere to the compliance prerequisites.

#### **DEVELOPMENT PRIORITIES**

 Maintenance and development of sanitation service infrastructure and networks to maintain a good standard of service delivery Maintenance and upgrading of the sewerage network in accordance with the Water and Sewerage Master Plan and is on-going

## • Compliance with green drop standards

The Municipality continuously strives to control the quality of its waste water and will strive to achieve Green Drop Status for all its waste water treatment plants. The upgrading of our Waste Water Treatment plants according to our Infrastructure plan is critical in order to better the quality of the waste water affluent.

#### iii. ELECTRICITY

The Municipality is responsible for the distribution of electricity in all urban areas except Goedverwacht, Wittewater and De Hoek. The Municipality only distributes electricity to a small portion of Eendekuil where the low cost houses are situated (162 households). ESKOM distributes electricity to the areas not serviced by the Municipality

#### **CHALLENGES**

#### Service infrastructure

Maintenance and upgrading of the electrical network is done in accordance with the Electricity Master Plan and is on-going.

## iv. ROADS (INCLUDING CURBS AND PAVEMENTS)

#### **CHALLENGES**

#### Road infrastructure

Roads are maintained and developed in accordance with the Pavement Management System. The Community expressed dissatisfaction with the state of the roads during the previous IDP Public Participation Process, but many of the roads that they were dissatisfied with are Provincial roads which were given through to the Department of Transport and Public Works.

#### **DEVELOPMENT PRIORITIES**

Priorities are mainly determined as calculated by the pavement management system.

#### v. STORM WATER

#### **CHALLENGES**

#### Storm water infrastructure

Storm water infrastructure is maintained and developed in accordance with the Storm Water Master Plan in Piketberg and Porterville, which are the priority areas. A plan is in process of being developed for Redelinghuys and Velddrif.

#### **DEVELOPMENT PRIORITIES**

Systematic upgrading and maintenance of the storm water systems.

#### vi. SOLID WASTE

#### **CHALLENGES**

The Municipality runs an efficient refuse removal service in all urban areas and all the waste that is collected is taken to the refuse transfer stations at Piketberg, Aurora, Velddrif and Porterville from where it is transported to licenced landfill sites in the Swartland and Saldanha Bay Municipality in accordance with agreements concluded with these Municipalities.

Recycling has been rolled out in all towns and the composting of waste has commenced. This initiative has appositive effect on our environment and the added advantage of reducing the cost of disposing of refuse at the landfill sites referred to above.

#### **DEVELOPMENT PRIORITIES**

## Recycling

Reduction of waste transport costs through on-going implementation and expansion of recycling and composting programme (On-going).

#### Cleaner Towns

Creating cleaner towns through EPWP (On-going).

## 9.2.2.3 To be responsive to the developmental needs of the communities

Infrastructure development and the maintenance thereof remains the core function of municipalities. Public participation processes focus strongly on this matter and the needs and priorities of these needs are being discussed in length in Chapter 5. It needs to be emphasized that the process to align the budget with the needs of the communities (as per ward) has been duly undertaken.

# 9.2.3 STRATEGIC GOAL 3: FACILITATE AN ENABLING ENVIRONMENT FOR ECONOMIC GROWTH TO ALLEVIATE POVERTY

According to the National Framework for Local Economic Development (2006) the Municipality's primary role is to create an environment where the overall economic and social conditions of the Municipality are conducive to the creation of employment opportunities, which is being done through the provision of bulk and service infrastructure and the provision of good value for money services. The financial viability of the Municipality, good governance and a developmentally orientated accountable administration also play a key role. Local economic development is not the responsibility of any singular sphere of government or department within government or sector and success will only be achieved through the combined efforts of all role players.

#### **CHALLENGE**

The local economy of Bergrivier municipal area is in decline, and a dire need for local economic development was expressed in 2015. The dire need for local economic development was reiterated during the IDP Public Participation Process as job creation and poverty alleviation was expressed. The declining local economy impacts on local businesses and many find it increasingly difficult to survive which in turn impacts negatively on the social conditions of our Community where unemployment and poverty are rife. This economic decline also affects the financial viability of our Municipality as the bulk of our service rendering is funded by the income received for property rates and service fees. Many of the Municipality's consumers are unable to pay for their rates and services, while others are subsidised through indigent grants.

In May 2015 Council approved a Local Economic Strategy which led to the establishment of the Bergrivier Economic Development Forum. This forum is a collaborative platform between the private and public sector and 4 working committees commenced with work in 2016. All these working committees have specific projects to ensure economic growth and skills development. The projects identified by the working committees will be placed on the electronic version of the IDP.

However, as local economic development needs to take place on a multi-dimensional level, the following strategic objectives and projects have been identified to ensure that the strategic goal is reached.

A new Economic Development Strategy is currently being drafted and will be incorporated into the IDP on completion and approval.

# 9.2.3.1 STRATEGIC OBJECTIVE 3.1: TO IMPROVE THE REGULATORY ENVIRONMENT FOR EASE OF DOING BUSINESSY

# i. Preferential Procurement Policy and Strategy

The municipality will, whenever the procurement of goods and services arise, apply the constitutional imperatives governing supply chain management in terms of Section 127 of the Constitution in relation and alignment to Section 152 and 153 of the Constitution, as well as the National

Development Plan. This will enable the municipality to give effect to Section 152 and 153 of the Constitution and in doing so, the municipality will explore all possible avenues of procurement strategies before any commitment for any procurement process will be authorized. The municipality will also ensure that all envisaged expenditure after the budget has been approved, will be populated in the various departments' procurement plans. No procurement process will be allowed outside of the authorized signed off procurement plans of the municipality as this ensure that all procurement expenditure are aligned to a procurement strategy.

## 9.2.3.2 STRATEGIC OBJECTIVE 3.2: TO FACILITATE AN ENVIRONMENT FOR THE CREATION OF JOBS

## i. Bergrivier Economic Development Forum

The municipality focused on establishing and improving relationships with the business sector to maximise Corporate Social Investment (CSI) potential. This was done through establishment of the Bergrivier Economic Development Forum on 5 November 2015, with four working committees driving the Economic Development Forum.

## ii. SMME Support

The capacity of SMME's must be stimulated to enable them to play a meaningful role in the economy. This can be achieved through the assistance of key role players such as the Department of Trade and Industry, SEDA, West Coast Business Development Centre (WCBDC) and other stakeholders who have programmes that the centre and municipality can tap into. The Municipality has already provided office facilities to the West Coast Business Development Centre to make them more accessible to the community. The municipality and the WCBDC are in a constructive working relationship and regular training sessions are being facilitated by the WCBDC. SMME's have also been organised into their own structure in Piketberg and these structures will be duplicated in Porterville and Velddrif. A range of projects have already been identified in empowering SMME's and will be rolled out on an annual basis. It is still envisaged to have a full time WCBDC office in Piketberg with the necessary infrastructure and logistics serving the whole of Bergrivier.

## iii. Strategic LED Partnerships

Local economic development is dependent on the combined vision and actions of all stakeholders, and it is essential that partnerships are established and that the municipality participate in all available forums to capitalise on available opportunities such as the Saldanha IDZ.

## iv. Laaiplek Harbour

For the development of the Laaiplek Harbour, the Department of Agriculture, Forestry and Fisheries commissioned a Harbours Study which identified Laaiplek Harbour as a harbour with economic potential. Optimal use needs to be made of potential opportunities arising from this. (On-going)

#### v. Velddrif Precinct Plan

The Department of Rural Development and Land Reform assisted the Municipality with the development of a Precinct Plan for Velddrif which has been finalised and which will require implementation. Funding will have to be sourced for the implementation. There is an alignment between the Precinct Plan and the proposed Harbour Development referred to above.

#### vi. Porterville CBD Precinct Plan

The Municipality has developed a Precinct Plan for Porterville CBD, which will also require implementation. Funding will have to be sourced for the implementation.

## vii. Piketberg RSEP Programme

A process has commenced to develop a precinct plan for Piketberg in a specific area of the town. This process needs to be further developed and will lead to integration and development of certain key geographical areas.

## viii. Strategic partnerships with investors

One of the key programmes is the development of strategic partnerships with investors to ensure that investors employ local people and offer business opportunities to local people, especially SMME's. Investors can also include investing in the skills development of the local youth and unemployed.

## ix. FLOW Ambassadors

This project is a youth project addressing social, economic and environmental issues which is funded by the African Climate Change Development Initiative (ACDI) of the University of Cape Town through Flemish and Bergrivier Municipality funding that was channeled through National Treasury. FLOW is an acronym for Foster Local Well-being.

# x. TOURISM DEVELOPMENT

Bergrivier Tourism and its affiliate local tourism offices manage the local tourism function on behalf of the Municipality. The Municipality makes an annual contribution to their operational costs and to enable them to implement their Tourism Strategy. The full business plan of the BTO will be available with the electronic IDP.

# 9.2.3.3 STRATEGIC OBJECTIVE 3.3: TO IMPROVE TRANSPORT SYSTEM AND ENHANCE MOBILITY OF POOR ISOLATED COMMUNITIES IN PARTNERSHIP WITH SECTOR DEPARTMENTS

#### i. Mobility in the major towns

One of the major constraints of local residents is the remnants of the previous dispensation where residential areas are far removed from the central business district. This implies that residents have to walk far in summer and winter conditions with shopping bags or to their places of employment. To

address this, service providers are being sourced to provide local transport solutions which are costeffective for local residents.

## 9.2.3.4 STRATEGIC OBJECTIVE 3.4: TO ALLEVIATE POVERTY

## i. Job Creation

The municipality create jobs firstly through optimal use of the EPWP Programme. The Municipality will receive R 1 601 000 for the EPWP Programme for 2017/18. There are sub programmes to the EPWP Programme and the Municipality is using the infrastructure and environment and culture sub programme. The Social sub sector will also be utilised in the financial year to assist with law enforcement. The list of projects for 2017/18 will be finalised and included in the final IDP Revision.

TABLE 110: EPWP PROJECTS 2016/17

	BREAKDO	WN OF JOB CREA	TION						
SUMMARY									
PROJECT	BENEFICIARIES	DAYS WORKED	AMOUNT	Y/M	Y/F	A/M	A/F		
Maintenance of roads & repairs	11	1621	R 170,256.00	76	5	29	1		
Paving of Roads	38	496	R 51,800.00	11	0	27	0		
Repair of Water leakages	24	329	R 33,909.92	14	8	2	0		
Weeding of Sidewalks	118	1642	R 157,100.00	49	31	24	14		
Painting of road markings	35	654	R 62,500.00	2	27	0	6		
Community Safety	12	356	R 42,720.00	12	0	0	0		
Cleaning Of Parks and open Spaces	69	948	R 91,300.00	39	3	27	0		
Collecting and Sorting	90	1515	R 147,300.00	59	14	12	4		
Street Cleaning	36	381	R 38,780.00	14	16	3	3		
Green Ambassadors	24	407	R 40,700.00	9	15	0	0		
	457	8349	R 836,365.92	285	119	124	28		

TABLE 111: EPWP PROJECTS 2017/18

Project Name	Sector Name	Days Employed (year)	Work Opportunities (year)	Work Opportunities women (year)	Work Opportunities Youth (year)	Work Opportunities People with Disabilities (year)	FTE	Minimum Wage
National Totals		266 247	6 561	2 922	3 477	68	1 158	
Bergrivier		9 449	291	77	172	2	41	
Goedverw acht Water	Infrastructure Sector	1 255	21	6	11	-	5,5	R62 400,00
Wittew ater Water	Infrastructure Sector	690	12	1	2	-	5,5	R62 400,00
IGWC 17-18 STREET CLEANING	Environment and Culture Sector	1 689	55	28	31	-	7,3	R70 650,00
IGWC17-18 DATA CAPTURING	Social Sector	60	1	1	1	-	,3	R384,00
IGWC17-18 ELECTRICAL WORKS	Infrastructure Sector	288	9	-	8	-	1,3	R100,00
IGWC17-18 FENCING MUNICIPAL COMMON	Infrastructure Sector	48	3		2	-	,2	R100,00
IGWC17-18 LAW ENFORCEMENT	Social Sector	500	15	60	484	-	2,2	R234 000,00
IGWC17-18 PARKS AND BEAUTIFICATIONS	Environment and Culture Sector	434	12	3	8	-	1,9	R142 000,00
IGWC17-18 RECYCLING OF WASTE	Environment and Culture Sector	2 227	79	26	49	17	9,7	R372 750,00
IGWC17-18 ROADS AND STORMWATER MAINTENANCE	Infrastructure Sector	1 414	52	2	27	23	6,1	R73 500,00
IGWC17-18 WATER CONSERVATION LEAK DETECTION	Infrastructure Sector	240	8	1	2	-	1,0	R100,00
WC 17/18 ADMIN STAFF	Social Sector	248	5	2	5	-	1,1	R120,00
WC 17/18 MAINTENANCE OF MUNICIPAL BUILDINGS	Infrastructure Sector	286	13	3	9	-	1,2	R100,00
WC 17/18 Maintenance of Resorts	Environment and Culture Sector	70	6	2	3	-	,3	R120,00

## ii. Community Workers Programme

The second programme for job creation will be through the Community Workers Programme. Bergrivier Municipality has been selected for the 2016/17 financial year to employ 500 people from the poor communities to work 3 days per week for R 86/day. The ward committees will be used to assist in the identification of potential opportunities for temporary employment and to recruit from the poorest of the poor. Training will also be provided as per sector

## iii. Food security

Although food security is not per se the mandate of local government, the municipality is seeking investors to drive a programme ensuring that all residents have access to food security, necessarily amongst the poorest of the poor.

## 9.2.4 STRATEGIC GOAL 4: PROMOTE A SAFE, HEALTHY, EDUCATED AND INTEGRATED COMMUNITY

9.2.4.1 STRATEGIC OBJECTIVE 4.1: TO PROMOTE HEALTHY LIFE STYLES THROUGH THE PROVISION OF SPORT AND OTHER FACILITIES AND OPPORTUNITIES

#### i. SPORT DEVELOPMENT AND FACILITIES

Each town has sport facilities which are managed by Local Sports Councils who, are also responsible for sports-development. The Municipality supports these Sports Councils through an annual grant, and maintains and upgrades the facilities on an on-going basis. On 1 January 2017 Mr Herman Kordom was appointed as Head Sport Development and resigned in October 2017. Ms. Rethabile Sewé was appointed on 1 June 2018. She reports directly to the Head: Facilities Management.

Sport infrastructure is provided through the Municipal Infrastructure Grant (MIG). In terms of MIG, municipalities are required to allocate 5 % of their allocation to the development of sport facilities.

#### **DEVELOPMENT PRIORITIES**

## Implementation of the Sport Master Plan

The Sports Master Plan was submitted to the Mayoral Committee on 14 April 2015 for approval. Although approval has not been granted for the Sports Master Plan, the MIG projects identified were indeed approved by the Executive Mayoral Committee. The Sport Master Plan will now serve at the Mayoral Committee Meeting in April 2019, for final approval. Lyners Consulting Engineers was appointed to review the Sport Master Plan and the draft will be communicated and workshopped with all roleplayers before resubmitted to the Mayoral Committee for approval. It needs to be emphasized that the development of a Sports Programme is an identified game changer, to enhance the strategic objectives of the municipality.

The following Sports MIG projects has been identified:

- Bully Pitches at Smitpark Sports grounds in Velddrif
- Completion of clubhouse at Smitpark Sports grounds in Velddrif
- Lights at Eric Goldschmidt Sports grounds in Velddrif
- Upgrade of Eric Goldschmidt Sports grounds
- Extension of pavilion at Smitpark Sports grounds in Velddrif
- Extension of Clubhouse at Rhinopark in Piketberg
- Multi-purpose centre in Piketberg
- Upgrading of Watsonia Sports grounds
- Upgrading of Piketberg Show grounds as part of Rhinopark
- Upgrading of Pella Park in Porterville: B Veld
- Indoor sports centre in Porterville

- Extension of Pavilion at Pella Park
- Upgrading of netball courts in Bergrivier Area
- New Club house at Eendekuil Sports grounds
- Upgrade of Redelinghuys Sports grounds
- Upgrade of Aurora Sports grounds.

After thorough discussions with Local Sports Councils and the Bergrivier Sports Forum, the following MIG projects have been selected as strategic priorities:

- Extension of pavilion at Smit Sportsgrounds
- New cricket ground for Velddrif
- Netball courts with ablution facilities for Piketberg
- Extension of roof of pavilion at Rhino Park in Piketberg
- Athletics track at Watsonia Sportsgrounds in Piketberg
- Upgrading of B field at Watsonia Sports Grounds
- Upgrading of lights at both Watsonia Sportsgrounds and Rhino Park in Piketberg
- Upgrade of Pella Park in Porterville: B field, vehicle parking and extension of sportsgrounds
- Upgrading of drainage system at Pella Park in Porterville
- Pavilions at Wittewater, Goedverwacht and Eendekuil Sportsgrounds
- Club house facilities at Eendekuil Sportsgrounds
- Parking at Eendekuil Sportsgrounds

The full capital program is contained in Chapter 10, but the most significant capital development priorities are indicated on the table below:

**TABLE 112: SPORT DEVELOPMENT CAPITAL DEVELOPMENT PRIORITIES** 

Row Labels	Sum of Original BUD1819	Sum of Adjustment BUD1819	Sum of Final BUD1920	Sum of Final BUD2021	Sum of Final BUD2122
Sports Grounds and Stadiums	4 994 000.00	4 774 000.00	1 835 000.00	310 000.00	280 000.00
Borehole for irrigation	-	-	-	-	-
Furniture & Equipment - Sport Facilities and Swimming	5 000.00	5 500.00	5 000.00	-	-
Irrigation rising main to EHB Goldscmidt	250 000.00	-	-	-	-
MIG Ringfenced projects (sport)	4 709 000.00	4 709 000.00	-	-	-
Opgradering van krekietveld	-	-	250 000.00	-	-
Security Measures	-	-	600 000.00	-	-
Sport Equipment	10 000.00	-	-	-	-
Tools	20 000.00	19 500.00	30 000.00	-	-
Upgrade of New Buildings (Goldsmidt Sportveld)	-	-	300 000.00	250 000.00	200 000.00
Upgrade Sport Fields	-	-	-	-	-

Row Labels	Sum of Original BUD1819	Sum of Adjustment BUD1819	Sum of Final BUD1920	Sum of Final BUD2021	Sum of Final BUD2122
Upgrading of Buildings	-	-	50 000.00	60 000.00	80 000.00
Vehicles (PV & VD)	-	-	600 000.00	-	-
Upgrading Sportgrounds	-	40 000.00	-	-	1
Row Labels	Sum of Original BUD1819	Sum of Adjustment BUD1819	Sum of Final BUD1920	Sum of Final BUD2021	Sum of Final BUD2122
Swimming Pools	83 000.00	86 000.00	90 000.00	100 000.00	210 000.00
Replace pumps at swimmig pools	18 000.00	64 256.00	40 000.00	50 000.00	60 000.00
Swimming Pool Renewals	15 000.00	5 000.00	50 000.00	50 000.00	50 000.00
Swimming Pool Repairs (PB)	50 000.00	16 744.00	-	-	100 000.00

#### ii. HOLIDAY RESORTS

The Municipality has holiday resorts in Laaiplek and Dwarskersbos, which need to be maintained at a high standard at all times as they contribute to local tourism.

## **DEVELOPMENT PRIORITIES**

#### i. Enhance the revenue from resorts

A Revenue Enhancement Plan was developed to enhance revenue from the resorts. and will be revisited during the 2017/18 financial year.

## ii. Marketing

Provision is made to advertise holiday resorts in newspapers and magazines.

## iii. Upgrading of resorts

Improvement of facilities is done on an on-going basis.

## iv. Resort viability study

A viability study will be done for the resorts which examines potential management models to enhance their financial viability. Council is currently in a process to reconsider the future of the resorts.

## v. Resort Master Plan

Vhuxwi Management and Planning was appointed to develop a Resort Master Plan.

The full capital programme is contained in Chapter 10, but the most significant capital development priorities are indicated on the table below:

#### **TABLE 113: HOLIDAY RESORT DEVELOPMENT PRIORITIES**

Row Labels	Sum of Original BUD1819	Sum of Adjustment BUD1819	Sum of Final BUD1920	Sum of Final BUD2021	Sum of Final BUD2122
<b>Holiday Resorts</b>	1 222 000.00	1 001 000.00	200 000.00	980 000.00	950 000.00
Full Height Double Turnstile	-	1	-	-	-
Furniture & Equipment - Holiday Resorts	100 000.00	100 000.00	100 000.00	-	250 000.00
Furniture & Equipment - Resort Halls	25 000.00	14 000.00	50 000.00	50 000.00	50 000.00
Marketing Material (Gazebo's)	-	-	-	50 000.00	-
Paving at ablution facilities at Beach Resorts	10 000.00	10 000.00	20 000.00	20 000.00	50 000.00
Pelikaan Beach Resort Development	407 000.00	57 000.00	-	-	-
Recreational Equipment (Games)	-	-	-	50 000.00	30 000.00
Replace Cupboards of chalets at Beach Resorts	50 000.00	30 000.00	-	50 000.00	50 000.00
Reservations System	-	1	-	-	-
Sound System for Beach Resorts	-	1	-	30 000.00	-
Tools and Equipment	30 000.00	23 000.00	30 000.00	30 000.00	50 000.00
Upgrading of ablution blocks at resorts	270 000.00	467 000.00	-	-	470 000.00
Vehicles (LDV)	330 000.00	300 000.00	-	700 000.00	-

## iii. COMMUNITY FACILITIES

The Municipality has community halls in each town.

# **DEVELOPMENT PRIORITIES**

# i. Maintenance and upgrading

Community facilities will be maintained and upgraded on an on-going basis.

The full capital program is contained in Chapter 10, but the most significant capital development priorities are indicated on the table below:

**TABLE 114: COMMUNITY HALLS CAPITAL DEVELOPMENT PRIORITIES** 

Row Labels	Sum of Original BUD1819	Sum of Adjustment BUD1819	Sum of Final BUD1920	Sum of Final BUD2021	Sum of Final BUD2122
Community Halls and Facilities	320 000.00	340 000.00	150 000.00	800 000.00	400 000.00
Cutlery (Community hall)	10 000.00	-	-	15 000.00	-
Furniture & Equipment Community Hall	30 000.00	90 000.00	50 000.00	90 000.00	70 000.00
Paving Community Hall	30 000.00	-	-	95 000.00	80 000.00
Public Amenities	250 000.00	250 000.00	-	300 000.00	-

Replace fence -				50 000.00	50 000.00
commonage	_	_	_	30 000.00	30 000.00
Upgrading of Community Halls	-	-	100 000.00	250 000.00	200 000.00

#### iv. COMMUNITY PARKS AND OPEN SPACES

Community parks and public open spaces have important recreational and conservation value. A key priority is to develop parks into fully functional spaces, which provide safe and secure recreational opportunities for all communities in the municipal area. In addition the municipality has embarked on a process to facilitate greater safety awareness, even as far as the purchase, installation and maintenance of playground equipment is concerned. The Municipality enters the Greenest Town Competition regularly and has been acknowledged for its contributions to biodiversity conservation and climate change.

#### **DEVELOPMENT PRIORITIES**

- Maintenance and upgrading
- Community parks will be maintained and upgraded on an on-going basis. Every effort is being made to ensure that all equipment is fully functional and user-friendly. At the same time, the surface-areas (turfs) of play-parks will receive attention, so that it is free from safety hazards. Ouma Wiesa Play Park in Velddrif and Anna Swarts Play Park in Porterville will be upgraded during the 2018/19 financial year, and other play parks will also be upgraded if the approved budgets allows for it.
- Greenest Town Competition
- The Municipality will enter the Greenest Town Competition as this is a good barometer of how well we are caring for and promoting our environment.

The full capital program is contained in Chapter 10, but the most significant capital development priorities are indicated on the table below:

**TABLE 115: COMMUNITY PARKS CAPITAL DEVELOPMENT PRIORITIES** 

Row Labels	Sum of Original BUD1819	Sum of Adjustment BUD1819	Sum of Final BUD1920	Sum of Final BUD2021	Sum of Final BUD2122
Community Parks	66 000.00	316 000.00	1 449 000.00	530 000.00	885 000.00
4 Ton Tipper (PV)	-	•	200 000.00	-	-
Brush Cutter	-	-	60 000.00	65 000.00	70 000.00
Cement benches - open spaces	12 000.00	11 000.00	20 000.00	45 000.00	20 000.00
Fencing	-	-	200 000.00	-	300 000.00
Furniture & Equipment - Community Parks	4 000.00	254 000.00	9 000.00	10 000.00	15 000.00
Lawn mowers	50 000.00	51 000.00	100 000.00	100 000.00	120 000.00
Toilets (PV Dam)	-	-	60 000.00	60 000.00	60 000.00

Tractor (PB & PV)	-	-	600 000.00	-	-
Upgrading of Community Parks	-	-	200 000.00	250 000.00	300 000.00

#### v. LOCAL DRUG ACTION COMMITTEES

The Central Drug Agency (CDA) is the body authorised in terms of the Prevention and Treatment of Drug Dependency Act, 1992 (Act 20 of 1992), as amended, as well as the Prevention of and Treatment for Substance Abuse Act, 2008 (Act 70 of 2008), as amended, to develop a National Drug Master Plan (NDMP) and to direct, guide and oversee its implementation, as well as to monitor and evaluate the success of the NDMP. The NDMP is designed to bring together government departments and other stakeholders in the field of substance abuse to combat the use and abuse of and dependence on dependence-forming substances and related problems. It sets out the contribution and role of various government departments at national and provincial level in fighting the scourge of substance abuse. It also recognises the need for a significant contribution to be made by other stakeholders in the country.

Local structures should be established within a municipal area and sub committees should function in each town/ward where possible from a logistic point of view. The Local Drug Action Committee must at least convene on a quarterly basis and reports directly to the municipal official appointed to liaise and coordinate the functionality of the structure. The municipality should if possible give administrative support to the structure. The Mayor is the champion and his office must be informed regarding the progress made with the establishment of the structure on a regular basis.

#### 9.2.4.2 STRATEGIC OBJECTIVE 4.2: TO PROMOTE A SAFE ENVIRONMENT FOR ALL WHO LIVE IN BERGRIVIER

#### i. TRAFFIC AND LAW ENFORCEMENT

An analysis of community needs revealed that the second highest priority in the Municipal Area is improved law enforcement from all spheres of government tasked with enforcing the law. There are a number of stakeholders involved in law enforcement from both the Municipality, the West Coast District Municipality and other spheres of government and a concerted effort is required to create a safe environment.

One of the game changers for this strategic objective is to develop a zero-tolerance programme for law transgressions.

#### **DEVELOPMENT PRIORITIES**

#### i. Develop a zero-tolerance programme for law transgressions

The purpose is to develop a programme that will be aimed at an awareness for zero-tolerance on law transgressions. This programme will have to be integrated and will include all municipal departments and provincial and national sectors involved in the enforcement of the law.

#### ii. Revenue enhancement

Enhance the revenue from traffic fines (Implement revenue enhancement plan) (on-going).

#### iii. Visibility

Review constantly Traffic Operational Plan to enhance visibility and optimal functionality of law enforcement officers.

#### iv. EPWP

Implement programmes to utilise unemployed persons for Law Enforcement.

#### v. Replacement of vehicles and equipment

Replacement of vehicles and equipment is on-going.

# vi. Implement Community Safety Plan

Implementation of the Community Safety Plan initiatives is on-going.

**TABLE 116: TRAFFIC AND LAW ENFORCEMENT DEVELOPMENT PRIORITIES** 

Row Labels	Sum of Original BUD1819	Sum of Adjustment BUD1819	Sum of Final BUD1920	Sum of Final BUD2021	Sum of Final BUD2122
Traffic Control	843 000.00	843 000.00	1 270 000.00	1 480 000.00	330 000.00
Airconditioners	20 000.00	20 000.00	-	-	-
Bicycles	-	-	-	-	-
Daantjie Kat Costume	-	-	30 000.00	-	-
Driver's Licence Test Yard for Piketberg	350 000.00	350 000.00	600 000.00	-	-
Furniture & Equipment - Traffic Department	8 000.00	8 000.00	30 000.00	30 000.00	30 000.00
Motor Cycles	-	-	-	-	-
New Traffic Vehicles	250 000.00	242 000.00	-	450 000.00	300 000.00
Pool Vehicle	-	-	-	-	-
Road marking machines	-	-	60 000.00	-	-
Roadworthy Equipment	-	-	-	1 000 000.00	-
Traffic calming measures (Speed bumps) Bring Traffic	200 000.00	200 000.00	250 000.00	-	-
Vehicle Equipment	15 000.00	23 000.00	-	-	-
Vehicle Law Enforcement	-	-	300 000.00	-	-

#### a. FIRE AND DISASTER MANAGEMENT

The revised Disaster Management Plan was submitted and approved by the Mayoral Committee on 17 June 2015 May 2016. The Municipality is responsible for disaster management in its area of jurisdiction as well as fire services in urban areas. The Municipality has developed a Fire and Disaster Management 5 Year-Service Improvement Plan and is also in process of revising its Disaster Management Plan during 2019/20. These Plans will be finalised by the end of the financial year. The lack of a fully functional Fire Department is identified as a risk.

#### **DEVELOPMENT PRIORITIES**

#### i. Disaster Management Plan

Implement a revised Disaster Management Plan during 2019/20.

#### ii. Implement Community Safety Plan

Implementation of the Community Safety Plan initiatives is on-going. Community Safety Plan will be revised during 2019/20.

#### iii. Fire and Disaster Management 5 Year Service Improvement Plan

Implementation of the Fire and Disaster Management 5 Year Service Improvement Plan will be on-going.

## iv. Fire -By-law

The Municipality's Fire By-law was revised in 2015/16 during 2020/21 financial year.

TABLE 117: FIRE AND DISASTER MANAGEMENT CAPITAL DEVELOPMENT PRIORITIES

Row Labels	Sum of Original BUD1819	Sum of Adjustment BUD1819	Sum of Final BUD1920	Sum of Final BUD2021	Sum of Final BUD2122
Fire Fighting and Protection	208 000.00	208 000.00	1 165 000	275 000.00	160 000.00
4x4 Fire Fighting Vehicle	-	-	-	-	-
4x4 Fire Fighting Vehicle (grant funded)	-	-	830 000.00	-	-
Air Compressors	-	-	-	_	-
Computer Equipment & Printers	20 000.00	20 000.00	70 000.00	30 000.00	10 000.00
Facilities for fire fighting equipment	-	-	-	-	-
Fire fighting equipment	30 000.00	30 000.00	65 000.00	125 000.00	70 000.00
Furniture & Equipment - Fire	8 000.00	8 000.00	10 000.00	50 000.00	10 000.00
Radio network for Disaster Management & Traffic Services	50 000.00	50 000.00	40 000.00	30 000.00	30 000.00
Rebuilding of fire fighting vehicles	100 000.00	-	-	-	-

Replacementof Fire Fighting Pump	-	-	-	40 000.00	40 000.00
Service vehicle	-	-	1	1	1
Upgrade Fire House	-	-	150 000.00	-	-
Upgrading Fire Building - Velddrif	-	100 000.00	-	-	-

#### ii. CONTROL OF ANIMALS

The Municipality supports private animal welfare organisations and has concluded an agreement with Swartland SPCA in Darling to render this function on the Municipality's behalf. A new agreement will be signed during June/July 2017. Velddrif Animal Care (VAC) and Piketberg Outreach also assist with thus function.

#### iii. CEMETERIES

Communities did not place a high priority on the development of cemeteries during the IDP Public Participation Process, but would like to see improved maintenance standards.

## **DEVELOPMENT PRIORITIES**

## i. Maintenance and upgrading

Cemeteries will be maintained and upgraded on an on-going basis.

**TABLE 118: CEMETERIES CAPITAL DEVELOPMENT PRIORITIES** 

Row Labels	Sum of Original BUD1819	Sum of Adjustment BUD1819	Sum of Final BUD1920	Sum of Final BUD2021	Sum of Final BUD2122
Cemetaries	295 000.00	295 000.00	495 000.00	815 000.00	720 000.00
Expansion of Cemetary - PB	-	-	100 000.00	150 000.00	200 000.00
Fence - New cemetery	200 000.00	200 000.00	175 000.00	-	-
Furniture & Equipment - Cemetaries	5 000.00	5 000.00	10 000.00	10 000.00	10 000.00
Gravel access roads - cemetery	80 000.00	80 000.00	100 000.00	180 000.00	100 000.00
Toilet & Store - PV	-	-	100 000.00	250 000.00	300 000.00
Tools	10 000.00	10 000.00	10 000.00	10 000.00	10 000.00
Upgrade entrance and parking	-	-	-	215 000.00	100 000.00

# 9.2.4.3 STRATEGIC OBJECTIVE 4.3: TO CREATE INNOVATIVE PARTNERSHIPS WITH SECTOR DEPARTMENTS FOR IMPROVED EDUCATION OUTCOMES AND OPPORTUNITIES FOR YOUTH DEVELOPMENT

#### i. LIBRARIES AND MUSEUMS

Collection of information resources, in print or in other forms, that is organized and made accessible for reading or study. Today's libraries is a place in which literary and artistic material, such as books, periodicals, newspapers, pamphlets, DVD's and CD's are kept for reading, reference, or lending. The public library consists of four (4) components, librarians, library material, borrowers and buildings. The librarian should strive to empower the community, improve the quality of life, encourage a lifelong learning, connect people with technology and reach out to people of all ages. One of the main tasks of a librarian is to educate borrowers in the use of library material and help them choose the correct material and giving information when needed. Libraries are the functional mandate of the Department of Cultural Affairs and Sport (Western Cape Library Services) and the Municipality manages 11 community libraries and 3 mini libraries on their behalf.

Museums are the functional mandate of the Department of Cultural Affairs and Sport. The two museums of the municipality, the Jan Danckaert Museum in Porterville and the Piketberg Museum are managed by Museum Committees and are given a grant in aid by the municipality to cover some of their operational costs. The Municipality also gave a grant in aid to the SA Fisheries Museum in Velddrif. The Municipality plays an active role on the Museum Committee.

#### **DEVELOPMENT PRIORITIES**

#### Good quality library and information services

The Municipality aims to provide library and information services of a high quality and does this with operational and capital grants provided by the Department of Sport, Art and Culture.

**TABLE 119: LIBRARY CAPITAL DEVELOPMENT PRIORITIES** 

Row Labels	Sum of Original BUD1819	Sum of Adjustment BUD1819	Sum of Final BUD1920	Sum of Final BUD2021	Sum of Final BUD2122
Libraries and Archives	620 000.00	620 000.00	600 000.00	700 000.00	360 000.00
Airconditioners	-	1	-	150 000.00	200 000.00
Book Detection System	-	-	-	250 000.00	-
Replacement of photocopiers	-	-	100 000.00	150 000.00	160 000.00
Shelves/Tables/Office furniture for libraries	20 000.00	20 000.00	100 000.00	150 000.00	-
Upgrading of Noordhoek Library	600 000.00	600 000.00	400 000.00	-	-

**TABLE 120: TOTAL BUDGET: LIBRARY CAPITAL DEVELOPMENT PRIORITIES** 

FINANCIAL YEAR	FUNDING	BUDGET
2017/18	PAWK	R 0
2018/19	PAWK	R 1 470,000
2019/20	PAWK	R 650,000
2020/21	PAWK	R 1 050,000
2021/22	PAWK	R 1 000,000

#### ii. SOCIAL DEVELOPMENT PROGRAMMES

There is a need for social programmes in the municipal area and the municipality work co-operatively with other spheres of government, corporates and NGO's to bring social programmes to Bergrivier. Of particular importance is the provision of support to people with disabilities.

#### **DEVELOPMENT PRIORITIES**

#### i. Youth Café

The Youth Café concept is being designed, developed and implemented by the Department of Social Development of the Western Cape Provincial Government. Youth cafes have already successfully been established in George, Mitchells Plain, Vanguard (the latter 2 areas in Cape Town). The purpose is to provide a vibrant and safe environment for the youth where they can access opportunities to develop their skills, personal development and opportunities. The café also offers a cashless environment using a digital currency (ZLATO) enabling the youth to earn rewards by doing acts of kindness in their communities. The youth can also purchase a variety of café items and spend their digital currency at local merchants through a controlled market. The first Youth Café will be in Noordhoek in Velddrif and it is envisaged to develop another Youth Café in Piketberg.

## ii. A Youth Programme

A Youth Programme is in the process of being drafted and include activities such as:

#### a. The FLOW Programme

- b. An electronic database of bursaries available, job opportunities available and internships.
- c. LOTYDE
- d. Early Childhood Development.

#### iii. CDW Programme

Develop and implement a CDW programme for the year that addresses social issues on a quarterly basis (On-going)

#### iv. Porterville Skills Development Centre

An important skills development initiative that is in the final planning stages is the development of a Skills Centre in Porterville that is funded by PPC. PPC has also planned for funding for a similar POP centre in Piketberg and land will have to be identified for this. However, the need in Piketberg is for a one-stop centre that can include a Thusong Centre (especially to house the Department of Home Affairs), a youth centre, a single library for Piketberg given that both libraries are too small and office space for the West Coast Business Development Centre. This can potentially be addressed through the RSEP programme.

#### v. Neighbourhood Development Plans

The Department of Local Government has assisted the Municipality with the development of neighbourhood development plans for Porterville and Noordhoek in Velddrif. Funding will have to be sourced for the implementation.

#### vi. Thusong Programme

The Municipality will continue to participate in the Thusong Programme to ensure that our Community has access to government services.

## vii. Memoranda of understanding

The Municipality has embarked on a process of concluding memoranda of understandings with Provincial Departments such as Social Development and Community Safety to ensure co-operation and alignment of initiatives. This must be done annually and expanded to include other Departments.

## 9.2.5 STRATEGIC GOAL 5: A SUSTAINABLE, INCLUSIVE AND INTEGRATED LIVING ENVIRONMENT

#### 9.2.5.1 STRATEGIC OBJECTIVE 5.1: TO DEVELOP, MANAGE AND REGULATE THE BUILD ENVIRONMENT

#### i. SPATIAL PLANNING and LAND USE MANAGEMENT

The Spatial Planning and Land Use Management Act, 2013 (Act 16 of 2013) was introduced on 1 July 2015 as a national framework act for land use planning, hereafter referred to as SPLUMA. Within the Western Cape Province, the Western Cape Government repealed the Land Use Planning Ordinance, 1985 (Ordinance 15 of 1985) and approved the Western Cape Land Use Planning Act, 2014 (Act 3 of 2014), hereafter referred to as LUPA. Both SPLUMA and LUPA via their own legislative that municipalities must give effect to the provisions of SPLUMA and LUPA via their own legislative powers. Council passed in terms of section 156(2) of the Constitution read with section 11(3)(m) of the Local Government: Municipal Systems Act, 2000 (Act 32 of 2000) a law on municipal land use planning. Bergrivier Municipality: By-Law Relating to Municipal Land Use Planning was subsequently published in the Provincial Gazette. The Municipal planning environment is set to change radically with the promulgation of the Spatial Planning and Land Use Management Act, 2013 (Act 16 of 2013) (SPLUMA) and the Provincial Land Use Planning Act, 2013 (LUPA) during the second half of 2015. This legislation will have severe financial implications for the Municipality.

#### **DEVELOPMENT PRIORITIES**

#### i. Implementation of SPLUMA and LUPA

A Uniform Zoning Scheme was compiled and published in the Provincial Gazette Extraordinary on 1 7 June 2016.

## ii. Re-development of Show Grounds

Re-development of the show grounds was done. Additional planning is done for the surrounding municipal land, together with Provincial Government, to optimise community integration potential.

#### iii. Precinct plans

Expansion of Porterville Precinct Plan required

#### iv. Regulatory Framework for conservation and restoration of protected areas

The Municipality has a protected area in Redelinghuys as well as other areas which have the potential to become protected areas, e.g. the Berg River estuary and these need to be effectively managed.

The full capital programme is contained in Chapter 10, but the most significant capital development priorities are indicated on the table below:

**TABLE 121: SPATIAL PLANNING CAPITAL DEVELOPMENT PRIORITIES** 

Row Labels	Sum of Original BUD1819	Sum of Adjustment BUD1819	Sum of Final BUD1920	Sum of Final BUD2021	Sum of Final BUD2122
Planning and Development	1 000 000.00	1 041 000.00	4 607 000	50 000.00	50 000.00
4X4 Vehicle (Inspections) (Environmental)	-	-	-	-	-
Aankoop van Erf PB	-	41 000.00	-	-	-
Coastal Protection (By-Law Implementation) (Environmental)	-	-	50 000.00	50 000.00	50 000.00
Felt Notice/Info Board + File Cabinets (Planning)	-	-	32 000.00	-	-
Printer/Scanner (Colour A4/A3) (Planning)	-	-	5 000.00	-	-
Public Lauch Site Parking Bay Allocation DKB(Environmental)	-	-	10 000.00	-	-
Public Launch Site Boom Gate and Fence DKB (Environmental)	-	-	10 000.00	-	-
Regional Socio Projects (Piketberg)	-	-	2 000 000	-	-
Regional Socio Projects (Porterville)	-	-	2 500 000	-	-
Regional Socio Projects (RSEP Funding)	1 000 000.00	1 000 000.00	-	-	-

#### iii. HOUSING

Housing is a function of the Department of Human Settlements and the municipality's role is to manage the housing waiting list and the implementation of projects. *The municipality is therefore only the implementation agent*. Projects for this function are listed under Housing Pipeline referred to in Chapter 4.

#### **DEVELOPMENT PRIORITIES**

#### i. Housing Pipeline

The following projects are planned for the next financial years:

- \* Top Structures on 89 erven in Velddrif (2018/19 and 2019/20);
- \* Servicing of 134 erven (Albatros Street) in Velddrif (2015/16);
- \* Top structures and services for 23 erven at Eendekuil; and
- Purchasing of land for low cost housing.
- Project Initiation Documents were submitted for two new projects in Porterville (171 units)
   and Piketberg (156 units)

**TABLE 122: HOUSING BUDGET: DEVELOPMENT PRIORITIES** 

Row Labels	Sum of Original BUD1819	Sum of Adjustment BUD1819	Sum of Final BUD1920	Sum of Final BUD2021	Sum of Final BUD2122
Housing (Core)	8 000.00	29 000.00	28 000.00	1	-
Cabinets	-	-	20 000.00	-	-
Furniture & Equipment - Housing	8 000.00	29 000.00	8 000.00	-	-
Vehicles	-	-	-	-	-

#### ii. BUILDING CONTROL

#### **DEVELOPMENT PRIORITIES**

Building control is one of the game changers of the Fourth Generation IDP and the development of a problem building by-law and ensuring 100 % enforcement of building regulations will form the basis of the building control. On -going regulation of building activities.

Row Labels	Sum of Original BUD1819	Sum of Adjustment BUD1819	Sum of Final BUD1920	Sum of Final BUD2021	Sum of Final BUD2122
<b>Building Control</b>	8 000.00	8 000.00	8 000.00	-	-
Furniture & Equipment - Building Control	8 000.00	8 000.00	8 000.00	-	-

#### iii. RURAL DEVELOPMENT

#### **DEVELOPMENT PRIORITIES**

The Municipality needs to fully play the role that is required of it in terms of rural development. One of the key priorities will be the conclusion of a service delivery agreement with the Moravian Church of South Africa to render services in Goedverwacht and Wittewater, a process which commenced in 2012/13 and is on-going.

Negotiations with the Department of Rural Development and Land Reform will also commence to identify potential projects for the alleviation of poverty and the creation of either jobs or business opportunities in the rural areas. Such projects can include the potential investor that is interested in investing in Bergrivier and who will create food producing areas for small farmers and households to provide to a national retailer.

9.2.5.2 STRATEGIC OBJECTIVE 5.2: TO CONSERVE AND MANAGE THE NATURAL ENVIRONMENT AND MITIGATE THE IMPACTS OF CLIMATE CHANGE

#### i. POLLUTION (AIR QUALITY)

The West Coast Air Quality Working group meets on a quarterly basis with all role-players to discuss air quality matters and complaints. Air quality monitoring station will be placed during June 2017 in Velddrif which enable us to do air quality monitoring as defined in the Air Quality Management Plan. The project is funded by the West Coast District Municipality and the Department of Environmental Affairs and Development Planning. The Manager: Community Services represents Bergrivier Municipality at these meetings.

The Municipal Council adopted an Air Quality Management Plan (AQM) in May 2012. The plan was developed by the West Coast District Municipality for adoption or adoption with amendments by the local municipalities. EnvirWorks has been appointed by West Coast District Municipality (WCDM) to review and update the WCDM's Air Quality Management Plan for the Local Municipalities within 2019.

An Air Pollution Control By – law has also been approved by Council in November 2013.

The West Coast District Municipality has funded and installed an ambient air quality monitoring station located at Velddrif within the Bergrivier Municipality. Data collection takes place daily for the Hydrogen Sulphide (H2S) levels monitored for the region by Argos Scientific. Levels of this pollutant is captured in the monthly reports submitted to the West Coast District Municipality and distributed from there to the Bergrivier municipality. Bergrivier Municipality take part in the following two forums/ working groups:

- West Coast Air Quality Working Group (WCAQWG). This working group is chaired by the WCDM
   Air Quality Officer and is attended by representatives of all listed activities within the area of
   jurisdiction of the West Coast District Municipality;
- Joint Municipal Air Quality Working Group (JMAQWG). To improve communication and cooperation between District and Local Municipal Air Quality Officers a communication platform has been established on 17 February 2015. A memorandum of understanding (MoU) is in place. The Air Quality Officer for Bergrivier Municipality was delegated and appointed on 31/07/2019. This is the Environmental Planning Management Officer for Bergrivier Municipality.

#### **DEVELOPMENT PRIORITIES**

# Air quality monitoring

Monitoring of air quality in terms of the Air Quality Management Plan.

#### ii. ENVIRONMENTAL MANAGEMENT (BIODIVERSITY CONSERVATION AND CLIMATE CHANGE)

The Municipality has an approved Local Biodiversity Strategy and Action Plan (LBSAP) and a Climate Change Adaptation Plan. We continuously try and source funding for other projects especially those that have local economic development and conservation potential such as alien vegetation removal through partner organisations such as the West Coast Biosphere, Table Mountain Fund etc.

#### **DEVELOPMENT PRIORITIES**

#### i. Biodiversity Conservation

- Implement LBSAP
- Awareness and training;
- Piketberg Botanical Garden (subject to funding);
- Promote community involvement and awareness of Redelinghuys Nature Reserve and utilise its potential as a tourist attraction.
- o Enhance protected area status of other CBA's in co-operation with Cape Nature.
- o Participation in Bergrivier Improvement Project.
- Investigate the possibility of obtaining protected area status for the Piketberg Mountain in co-operation with the Moravian Church in co-operation with Cape Nature.
- o Assist with the establishment of Natural Resource User Groups (NRUG's).

## ii. Climate Change

- Implementation of Climate Change Adaptation Plan
- FLOW Ambassadors Phase 2: FLOW is an acronym for Foster Local Well-being. This project is a youth project addressing social, economic and environmental issues which is funded by the African Climate Change Development Initiative (ACDI) of the University of Cape Town through Flemish funding that was channelled through National Treasury. This project is currently being co-funded by the municipality.
- Development of a Climate Change Mitigation Plan (Subject to funding);
- Develop an alternate energy plan (Subject to funding).
- A Climate Change Adaption Plan was developed for the Municipality in partnership with the Climate Change Sub Directorate of the Western Cape Department of Environmental Affairs and Development Planning as part of their Municipal Support Programme. This plan was approved by the Council in March 2014.
- Five year revision must be done on this plan, once the Climate Change Bill, 2018 (was up for public comment) is finilised.

#### iii. COASTAL AND ESTUARY MANAGEMENT

The West Coast District Municipality (WCDM) has adopted an Integrated Coastal Management Plan (ICMP) and developed one for Bergrivier Municipality. The Bergrivier ICMP is pending adoption. Local Municipalities have concerns regarding the cost implications of the ICMP's. There is also an Estuary Management Plan which was developed by Cape Nature and which assigns roles and responsibilities to all organisations that are tasked with management of the Estuary. CES Environmental and Social Advisory Services has been appointed by the West Coast District Municipality (WCDM) to review and update the District's Coastal Management Programme (CMP) as well as the CMPs for the Local Municipalities within 2019.

Berg River Estuarine Management Plan (Draft 2017) was developed by Province (DEADP- Department of Environmental Affairs and Development Planning) and to be presented to and approved by Bergrivier Municipal Council in 2019/20.

## **DEVELOPMENT PRIORITIES**

#### i. Implement Coastal Management Plan

Implement responsibilities in terms of Integrated Coastal Management Plan when approved (subject to funding)

## ii. Working for the Coast

The Municipality participates in the National Department of Environmental Affairs Working for the Coast Programme.

# iii. Berg Estuary Management Forum (BEMF)

The Municipality participates in the BEMF and we provide a grant in aid to them to manage our responsibilities relating to the Estuary.

The draft Bergrivier Estuary Management By-law has been approved by the Mayoral Committee on 8 December 2016 and has been advertised for public comment. By law relating to the management and use of the Berg River Estuary is in draft, but in the final process to be approved by Bergrivier Municipal Council and with a proposed date of implementation being the 1st of July 2019

# PART IV - CHAPTER 10: ALIGNMENT OF THE IDP WITH THE BUDGET



Bokkoms: A Dying trade in Velddrif

Photographer unknown: Photo provided

#### 10.1 BUDGET AND FINANCIAL PLAN

Over the past financial years via sound and strong financial management, Bergrivier Municipality has moved internally to a position of relative financial stability. During the 2017/18 financial year, the municipality's cash flow position is projected to increase at year end due to the municipality focusing on growing its cash surpluses to ensure all relevant reserves and provisions are cash-backed. There is also a high level of compliance with the MFMA and other legislation directly affecting financial management.

The Municipal Systems Act, Section 26(h) requires a municipality to include a financial plan, which must have budget projection of at least the next 3 years in the annual Integrated Development Plan (IDP). In essence, this financial plan is a medium term strategic framework on how the municipality plans to deliver services within financial means.

The Bergrivier Municipality's Medium Term Revenue and Expenditure Framework (MTREF) materially complies with the latest budget regulations, as well as the requirements of the National Treasury (MFMA Circulars). This plan has been prepared taking in consideration the priorities and direction established by the municipality during the 2018/2019 budget deliberations.

The balancing act is to achieve the strategic objectives with available financial resources, and to always consider the effect of tariff adjustments on the community at large, and specifically the poor. In today's difficult economic conditions, NERSA recently announced the tariff increases by Eskom to municipalities should be 2.11 % and the tariff increases by municipalities to consumers should be limited to 1.88 % for the 2017/18 financial year. Other tariffs all increased by 7.90% which results in household bills rising between 4% to 6% year on year for small to large households.

The financial principles and policies that the municipality has fundamentally adhered to for many years continues to lead the municipality's financial stability and sustainability into the coming years. These principles and policies will establish the basic framework for the responsible management of the municipality's financial resources.

The Municipality received credit rating was affirmed at Ba3 with a stable outlook. This provides the platform whereby we have budgeted for external borrowing to finance Capital Projects in the amount of R23 million over the next three years. The proposed borrowing for 2017/18 is R6 million.

The financial position of the municipality is planned to remain healthy whereby we can comfortably cover our short term obligations. The current ratio is planned to grow from 380% current liability coverage in 2017/18 to 386% current liability coverage in 2019/20.

## 10.1.1 CAPITAL PROGRAMME

Our priority remains the development and maintenance of our infrastructure resulting in Technical Services receiving 85 % of the Capital Budget allocation over the three year budget period. The following table sets out the Municipality's capital expenditure over the next three years:

**TABLE 116: THREE YEAR CAPITAL EXPENDITURE** 

Original BUD18/19	Adjustment BUD18/19	Final BUD19/20	Final BUD20/21	Final BUD21/22
45 663 869.65	45 857 674.00	47 177 565.00	42 345 826.00	43 362 826.00

The following map and table sets out the capital expenditure per town. Bergrivier projects are projects where the allocation will be divided between towns.

FIGURE 45: SPATIAL REPRESENTATION OF MUNICIPAL CAPITAL DEVELOPMENT PROGRAMME

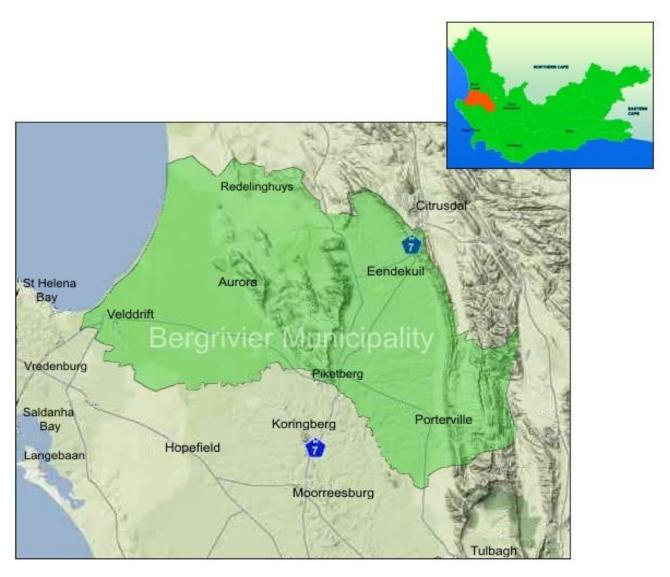


Table 117: Capital Programme per Town

Row Labels	Sum of Original BUD1819	Sum of Adjustment BUD1819	Sum of Final BUD1920	Sum of Final BUD2021	Sum of Final BUD2122
AU	285 000.00	285 000.00	1 440 435.00	380 000.00	2 894 000.00
BR	14 340 174.00	13 722 174.00	11 021 174.00	14 024 000.00	20 593 000.00
DKB	55 000.00	37 000.00	680 000.00	780 000.00	900 000.00
EK	-	-	869 271.00	1 404 348.00	200 000.00
EK/PV	-	-	-	-	90 000.00
РВ	3 803 000.00	3 998 500.00	7 496 183.00	4 765 640.00	2 508 000.00
РВ	350 000.00	350 000.00	600 000.00	-	-
PB & PV	150 000.00	150 000.00	820 000.00	250 000.00	250 000.00
PB/RH	-	-	85 000.00	90 000.00	-
PB+Aur+ RH	250 000.00	250 000.00	-	300 000.00	-
PV	13 525 000.00	13 735 000.00	8 036 201.00	3 630 000.00	6 290 000.00
PV & VD	350 000.00	350 000.00	1 000 000.00	450 000.00	500 000.00
RH	375 000.00	575 000.00	2 334 348.00	300 000.00	400 000.00
RH & EK	100 000.00	100 000.00	10 000.00	-	-
VD	6 671 695.65	6 896 000.00	12 354 953.00	15 971 838.00	8 737 826.00
VD & AUR	-	-	10 000.00	-	-
VD + PB	700 000.00	700 000.00	420 000.00	-	-
VD, EK, PV	4 709 000.00	4 709 000.00	-	-	-
Grand Total	45 663 869.65	45 857 674.00	47 177 565.00	42 345 826.00	43 362 826.00

The following table contains the three year capital expenditure programme as contained in the budget.

## TABLE 118: THREE YEAR CAPITAL EXPENDITURE PROGRAMME WITH PROJECTS

DeptDescription	DORP	PROJECT_OWN_DESCRIPTION	FUNDING	Original BUD181 9	Adjustment BUD1819	Final BUD1920	Final BUD2021	Final BUD2122
Administrative and Corporate Support	BR	Sedan Vehicle	cr	-	-	190 000	-	-
Traffic Control	BR	Road marking machines	cr	-	-	60 000	-	-
Traffic Control	BR	New Traffic Vehicles	cr	250 000	242 000	-	450 000	300 000
Holiday Resorts	BR	Vehicles (LDV)	cr	330 000	300 000	-	700 000	=
Roads	BR	Voertuigvervanging	cr	1 870 000	1 870 000	1 750 000	1 500 000	1 500 000
Roads	PB	Aankoop van Veeldoelige Watertrok	cr		-	900 000	900 000	-
Electricity	PV	Voertuigvervanging/Cherry Picker	el	550 000	550 000	-	-	-
Sports Grounds and Stadiums	BR	Vehicles (PV & VD)	cr	-	-	600 000	-	-
Community Parks	BR	Tractor (PB & PV)	cr	-	-	600 000	-	-
Community Parks	PV	4 Ton Tipper (PV)	cr	-	-	200 000	-	-
Traffic Control	BR	Vehicle Law Enforcement	cr	-	-	300 000	-	-
Fire Fighting and Protection	RH	4x4 Fire Fighting Vehicle (grant funded)	fire grant	-	-	830 000	-	-
Traffic Control	BR	Daantjie Kat Costume	cr	-	-	30 000	-	-
Solid Waste Removal	PB/RH	Trailers x2	cr	-	-	85 000	90 000	-
Mayor and Council	]	Diverse office furniture and equipment	cr	50 000	50 000	50 000	20 000	20 000
Municipal Manager	BR	Furniture and equipment - MM Office	cr	6 000	6 000	6 000	10 000	-
Economic Development/Planning	BR	Furniture and equipment	cr	8 000	8 000	10 000	-	-
Economic Development/Planning	PB	Wykskomitee Projek - Wyk 3 (TV Skerms)	cr	5 500	5 500	-	-	-
Economic Development/Planning	PB	Wykskomitee Projek - Wyk 4 (Braaiplekke)	cr	7 500	-	-	-	-
Economic Development/Planning	VD	Wykskomitee Projek - Wyk 6 (Speelparke)	cr	6 000	6 000	-	-	-
Economic Development/Planning	VD	Wykskomitee Projek - Wyk 6 (Ingang by Noordhoek)	cr	10 000	10 000	-	-	-
Planning and Development	PB	Regional Socio Projects (RSEP Funding)	RSEP	1 000 000	1 000 000		-	-
Building Control	BR	Furniture & Equipment - Building Control	cr	8 000	8 000	8 000	-	-
Finance	BR	Furniture & Equipment - Finance	cr	32 000	32 000	20 000	20 000	-
Finance	BR	Vehicle	cr	160 000	160 000	-	140 000	-
Finance	BR	Vesta - Phoenix	fmg	652 174	652 174	652 174	-	-
Human Resources	BR	Furniture & Equipment - Human Resources	cr	30 000	30 000	30 000	30 000	30 000
Human Resources	BR	Electronic Filing System	cr	-	-	-	150 000	-
Information Technology	BR	Replacement of computers	cr	340 000	340 000	250 000	250 000	250 000

DeptDescription	DORP	PROJECT_OWN_DESCRIPTION	FUNDING	Original BUD181 9	Adjustment BUD1819	Final BUD1920	Final BUD2021	Final BUD2122
Information Technology	BR	IT System Upgrade (Enhancement of IT system : Business continuity)	cr	500 000	750 000	640 000	500 000	500 000
Information Technology	BR	IT Equipment (Move to Community Services)	cr	-	-	-	110 000	-
Information Technology	BR	Installation of fire suppression system in archives and server room	cr	250 000	-	-	450 000	-
Property Services	BR	Furniture & Equipment - Council Property	cr	4 000	4 000	4 000	4 000	5 000
Property Services	BR	Tools	cr	8 000	8 000	8 000	10 000	10 000
Property Services	BR	Air conditioners - offices	cr	30 000	30 000	30 000	50 000	50 000
Community Halls and Facilities	PV	Replace fence - commonage	cr	-	-	-	50 000	50 000
Property Services	BR	Security at municipal buildings	cr	125 000	125 000	125 000	000	175 000
Municipal Manager	BR	Municipal Buildings (including Architectural)	el	2 000 000	2 000 000	-	-	-
Community Halls and Facilities	PB+Aur+R H	Public Amenities	cr	250 000	250 000	-	300 000	-
Administrative and Corporate Support	BR	Furniture & Equipment - Corporate Services	cr	8 000	8 000	30 000	20 000	20 000
Administrative and Corporate Support	BR	Recording equipment for committee room	cr	-	-	-	160 000	-
Director: Corporate Services	BR	Furniture and equipment - Director Corporate Services	cr	10 000	10 000	40 000	35 000	35 000
Solid Waste Removal	BR	Furniture & Equipment - Refuse Removal	cr	6 000	6 000	6 000	6 000	8 000
Solid Waste Removal	BR	Tools	cr	6 000	6 000	6 000	6 000	8 000
Solid Waste Removal	PB	Refuse carts	cr	10 000	10 000	-	16 000	18 000
Solid Waste Removal	BR/3	Refuse Bins and stands	cr	30 000	30 000	30 000	40 000	40 000
Solid Waste Removal	PB	Establish composting facility (VD/PB)	el	100 000	100 000	200 000	300 000	300 000
Solid Waste Removal	VD + PB	Enlarge recycling building (VD/PB)	el	700 000	700 000	400 000		-
Solid Waste Removal	VD	Fence at Transfer Station	cr	250 000	250 000	250 000	250 000	-
Libraries and Archives	PB	Replacement of photocopiers	pawk		-	100 000	150 000	160 000
Libraries and Archives	BR	Shelves/Tables/Office furniture for libraries	pawk	20 000	20 000	100 000	150 000	-
Libraries and Archives	BR	Airconditioners	pawk	-	-	-	150 000	200 000
Libraries and Archives	PV	Book Detection System	pawk	-	-	-	250 000	-
Libraries and Archives	VD	Upgrading of Noordhoek Library	pawk	600 000	600 000	400 000	-	-
Community Halls and Facilities	PV	Paving Community Hall	cr	30 000	-	-	95 000	80 000
Community Halls and Facilities	BR	Cutlery (Community hall)	cr	10 000	-	-	15 000	-
Community Halls and Facilities	BR	Furniture & Equipment Community Hall	cr	30 000	90 000	50 000	90 000	70 000

DeptDescription	DORP	PROJECT_OWN_DESCRIPTION	FUNDING	Original BUD181 9	Adjustment BUD1819	Final BUD1920	Final BUD2021	Final BUD2122
Cemetaries	PV	Gravel access roads - cemetery	cr	80 000	80 000	100 000	180 000	100 000
Cemetaries	PV	Upgrade entrance and parking	cr	-	-	-	215	100
Cemetaries	BR	Furniture & Equipment - Cemetaries	cr	5 000	5 000	10 000	10 000	10 000
Cemetaries	BR	Tools	cr	10 000	10 000	10 000	10 000	10 000
Cemetaries	РВ	Fence - New cemetery	cr	200 000	200 000	175 000	-	-
Sewerage	VD	Replace rising mains in pump stations	cr	150 000	150 000	-	200 000	220 000
Sewerage	VD	Fencing Sewer Pump Stations	cr	60 000	60 000	150 000	250 000	300 000
Sewerage	BR	Furniture & Equipment - Sewerage	cr	8 000	8 000	8 000	8 000	10 000
Sewerage	BR	Tools	cr	10 000	10 000	15 000	20 000	20 000
Sewerage	BR	Sewer Renewals	cr	60 000	60 000	60 000	100 000	120 000
Sewerage	BR	Telemetry	cr	120 000	120 000	130 000	130 000	150 000
Sewerage	VD	Switchgear and pumps	cr	120 000	120 000	200 000	200 000	300 000
Sewerage	VD	Telemetry at pump stations	cr	150 000	150 000	150 000	150 000	180 000
Sewerage	VD	Sewerage stand by pumps	cr	180 000	180 000	40 000	250 000	300 000
Sewerage	PV	PV Pumpline	mig	2 689 116	2 689 116	1 646 201	-	-
Waste Water Treatment	VD	Security at WWTW	cr	50 000	50 000	-	-	=
Waste Water Treatment	РВ	Chlorine Contact Channels	el	-	-	-	400 000	-
Waste Water Treatment	VD	Roof at Inlet Works (Green Drop requirements)	cr	30 000	30 000	-	300 000	=
Waste Water Treatment	PV	Refurbishment and upgrade of WWTW	mig	9 155 884	9 155 884	-	-	-
Waste Water Treatment	PV	Refurbishment and upgrade of WWTW (own funding)	el	-	-	2 500 000	-	-
Storm Water Management	BR	Furniture & Equipment - Stormwater  Management	cr	5 000	5 000	5 000	5 000	6 000
Storm Water Management	PV	Low water bridge: Park Street	cr	10 000	10 000	15 000	15 000	15 000
Storm Water Management	PV	Stabilise "Wintervoor" (Flood prevention)	cr	35 000	35 000	35 000	35 000	40 000
Storm Water Management	РВ	Construction of storm water channels at low cost houses	cr	230 000	230 000	290 000	290 000	300 000
Housing (Core)	BR	Furniture & Equipment - Housing	cr	8 000	29 000	8 000	-	-
Traffic Control	BR	Roadworthy Equipment	cr	-	-	-	1 000 000	-
Traffic Control	BR	Vehicle Equipment	cr	15 000	23 000	-	-	-
Traffic Control	BR	Airconditioners	cr	20 000	20 000	-	-	-
Traffic Control	РВ	Driver's Licence Test Yard for Piketberg	cr	350 000	350 000	600 000	-	-

DeptDescription	DORP	PROJECT_OWN_DESCRIPTION	FUNDING	Original BUD181 9	Adjustment BUD1819	Final BUD1920	Final BUD2021	Final BUD2122
Traffic Control	BR	Furniture & Equipment - Traffic Department	cr	8 000	8 000	30 000	30 000	30 000
Fire Fighting and Protection	BR	Fire fighting equipment	cr	30 000	30 000	65 000	125 000	70 000
Fire Fighting and Protection	BR	Rebuilding of fire fighting vehicles	cr	100 000	-	-	-	-
Fire Fighting and Protection	BR	Radio network for Disaster Management & Traffic Services	cr	50 000	50 000	40 000	30 000	30 000
Fire Fighting and Protection	BR	Furniture & Equipment - Fire	cr	8 000	8 000	10 000	50 000	10 000
Fire Fighting and Protection	BR	Computer Equipment & Printers	cr	20 000	20 000	70 000	30 000	10 000
Fire Fighting and Protection	BR	Replacementof Fire Fighting Pump	cr	-	-	-	40 000	40 000
Community Parks	BR	Furniture & Equipment - Community Parks	cr	4 000	254 000	9 000	10 000	15 000
Community Parks	РВ	Cement benches - open spaces	cr	12 000	11 000	20 000	45 000	20 000
Community Parks	BR	Lawn mowers	cr	50 000	51 000	100 000	100 000	120 000
Sports Grounds and Stadiums	BR	Furniture & Equipment - Sport Facilities and Swimming	cr	5 000	5 500	5 000	-	-
Sports Grounds and Stadiums	VD	Irrigation rising main to EHB Goldscmidt	cr	250 000	-	-	-	-
Sports Grounds and Stadiums	PB	Sport Equipment	cr	10 000	-	-	-	-
Sports Grounds and Stadiums	BR	Tools	cr	20 000	19 500	30 000	-	-
Sports Grounds and Stadiums	VD, EK, PV	MIG Ringfenced projects (sport)	mig	4 709 000	4 709 000	-	-	-
Swimming Pools	BR	Swimming Pool Renewals	cr	15 000	5 000	50 000	50 000	50 000
Swimming Pools	РВ	Replace pumps at swimmig pools	cr	18 000	64 256	40 000	50 000	60 000
Swimming Pools	РВ	Swimming Pool Repairs (PB)	cr	50 000	16 744	-	-	100 000
Holiday Resorts	VD	Marketing Material (Gazebo's)	cr	-	-	-	50 000	-
Holiday Resorts	VD	Sound System for Beach Resorts	cr	-	-	-	30 000	-
Holiday Resorts	VD	Paving at ablution facilities at Beach Resorts	cr	10 000	10 000	20 000	20 000	50 000
Holiday Resorts	VD	Recreational Equipment (Games)	cr	-	-	-	50 000	30 000
Holiday Resorts	DKB	Tools and Equipment	cr	30 000	23 000	30 000	30 000	50 000
Holiday Resorts	VD	Furniture & Equipment - Holiday Resorts	cr	100 000	100 000	100 000	-	250 000
Holiday Resorts	VD	Replace Cupboards of chalets at Beach Resorts	cr	50 000	30 000	-	50 000	50 000
Holiday Resorts	VD	Upgrading of ablution blocks at resorts	cr	270 000	467 000	-	-	470 000
Holiday Resorts	VD	Pelikaan Beach Resort Development	cr	407 000	57 000	-	-	-
Holiday Resorts	DB	Furniture & Equipment - Resort Halls	cr	25 000	14 000	50 000	50 000	50 000
Water Distribution	BR	Furniture & Equipment - Water	cr	-	-	10 000	10 000	12 000
Water Distribution	EK	Replace Mains from Source	cr	-	-	-	100 000	100 000

DeptDescription	DORP	PROJECT_OWN_DESCRIPTION	FUNDING	Original BUD181 9	Adjustment BUD1819	Final BUD1920	Final BUD2021	Final BUD2122
Water Distribution	VD	Ground Water Investigations (VD)	cr	250 000	-	-	-	-
Water Distribution	BR	Tools	cr	-	-	25 000	25 000	25 000
Water Distribution	BR	Water Renewals	cr	-	-	70 000	100 000	125 000
Water Distribution	BR	Water conservation demand management intervention	CR (Ringfenced)	4 910 000	4 010 000	-	150 000	150 000
Water Distribution	PB	Replace asbestos pipes and valves	cr	-	-	-	150 000	150 000
Water Distribution	VD	Replace water meters	cr	150 000	356 000	180 000	200 000	250 000
Water Distribution	PB/PV	Replace redundant meters	cr	150 000	150 000	220 000	250 000	250 000
Water Distribution	PB	Pressure valve (Renew)	cr	140 000	140 000	-	-	-
Water Distribution	BR	Pumps (standby)	cr	220 000	220 000	180 000	200 000	200 000
Water Distribution	BR	Pyp Vervangingsprogram	cr	200 000	200 000	-	300 000	300 000
Water Distribution	PV	Standby booster pump	cr	125 000	125 000	-	-	-
Water Distribution	BR	Augmentation	public	10 000	10 000	-	-	-
Water Treatment	VD	Telemetery: Water	cr	100 000	100 000	100 000	120 000	120 000
Water Treatment	AU	Purchase new borehole pumps	cr	50 000	50 000	50 000	-	-
Roads	BR	Tracking Devices	cr	50 000	50 000	-	50 000	50 000
Roads	AU	Construction/Design of roads	cr	175 000	175 000	200 000	300 000	400 000
Roads	RH	Construction/Design of roads	cr	175 000	175 000	200 000	300 000	400 000
Roads	BR	Furniture & Equipment - Roads	cr	8 000	8 000	10 000	10 000	10 000
Roads	PB	Radios	cr	20 000	20 000	ı	-	-
Roads	AU	Cement ditches in Aurora	cr	60 000	60 000	60 000	80 000	80 000
Roads	BR	Street name curb stones	cr	50 000	50 000	1	50 000	50 000
Traffic Control	BR	Traffic calming measures (Speed bumps) Bring Traffic	cr	200 000	200 000	250 000	-	-
Roads	BR	Tools	cr	60 000	60 000	80 000	100 000	100 000
Roads	РВ	Harden pavements (Wyk 3 & 4)	cr	200 000	200 000	200 000	200 000	250 000
Roads	РВ	Construction of roads: RDP Houses	el	350 000	350 000	300 000	300 000	300 000
Roads	1,2,6,7	Pave sidewalks (PV - 200 & VD - 200)	cr	350 000	350 000	400 000	450 000	500 000
Roads	BR	Reseal/Construction of streets	el	-	-	2 000 000	2 200 000	2 400 000
Roads	1	Reseal/Construction of streets	el	150 000	150 000	-	-	-
Roads	2	Reseal/Construction of streets	el	150 000	150 000	-	-	-
Roads	3	Reseal/Construction of streets	el	300 000	300 000	-	-	-

DeptDescription	DORP	PROJECT_OWN_DESCRIPTION	FUNDING	Original BUD181 9	Adjustment BUD1819	Final BUD1920	Final BUD2021	Final BUD2122
Roads	4	Reseal/Construction of streets	el	300 000	300 000	-	-	-
Roads	5	Reseal/Construction of streets	el	100 000	100 000	-	-	-
Roads	6	Reseal/Construction of streets	el	600 000	600 000	-	-	-
Roads	7	Reseal/Construction of streets	el	200 000	200 000	-	-	-
Roads	РВ	Aankoop van Vragmotor ( Tipper)	el	550 000	785 000	-	-	-
Roads	РВ	Verleng Calendullastraat	el	300 000	65 000	-	-	-
Electricity	PV	Replace O/H feeder to Monte Bertha	cr	-	-	600 000	700 000	950 000
Electricity	VD	VD Bulk Upgrading switching station and feeders	DoE	2 608 696	3 000 000	5 217 391	4 347 826	4 347 826
Electricity	RH	Ht Feeder to Redelinghuys	cr	200 000	200 000	-	-	-
Electricity	VD	Mid block lines	cr	-	-	340 000	400 000	500 000
Electricity	PV	High tension pole replacements	cr	50 000	50 000	-	80 000	80 000
Electricity	BR	Furniture & Equipment - Electricity	cr	8 000	8 000	60 000	80 000	90 000
Electricity	PV	High tension circuit breakers	cr	30 000	30 000	-	50 000	60 000
Electricity	PV	Bulk meter replacement	cr	60 000	60 000	60 000	80 000	90 000
Electricity	BR	Replacing conventional electricity meters with prepaid	cr	500 000	500 000	750 000	900 000	1 000 000
Electricity	BR	Network Renewals	el	600 000	600 000	750 000	1 100 000	1 000 000
Electricity	VD	Larger HT Switches - standby battery cell	cr	70 000	70 000	-	-	120 000
Electricity	PV	Install mini - sub for increased demand in industrial area	cr	410 000	410 000	-	-	-
Street Lighting	BR	Meter streetlights	cr	30 000	30 000	30 000	40 000	-
Street Lighting	BR	Replace street lights	cr	150 000	150 000	140 000	200 000	-
Director Community Services	РВ	Furniture & Equipment - New Offices	cr	-	150 000	-	-	-
Fire Fighting and Protection	VD	Upgrading Fire Building - Velddrif	cr	-	100 000	-	-	-
Sports Grounds and Stadiums	PV	Upgrading Sportgrounds	cr	-	40 000	-	-	-
Planning and Development	РВ	Aankoop van Erf PB	cr	-	41 000	-	-	-
Roads	RH	Redelinghuys Aandblomstraat	cr	-	200 000	-	-	-
Roads	VD	Leveling of Noordhoek Pavements	cr	-	200 000	-	-	-
Roads	BR	Hardening of Pavements - Walking Routes	cr	-	100 000	-	-	-
Storm Water Management	PV	Opgradering/ Konstruksie van Brue - Porterville	cr	-	200 000	-	-	-
Economic Development/Planning	РВ	Wykskomitee Projek - Wyk 4 (Waghalte by Kliniek )	cr	-	10 000	-	-	-

DeptDescription	DORP	PROJECT_OWN_DESCRIPTION	FUNDING	Original BUD181 9	Adjustment BUD1819	Final BUD1920	Final BUD2021	Final BUD2122
Administrative and Corporate Support	BR	Photocopier machine for new office building	cr	-	-	150 000	-	-
Information Technology	BR	IMIS: Upgrade from version 6 to 7	cr	-	-	-	250 000	100 000
Planning and Development	PB	Printer/Scanner (Colour A4/A3) (Planning)	cr	-	-	5 000	-	-
Human Resources	BR	Computers for Training	cr	-	-	-	150 000	-
Human Resources	BR	Portable Meeting Recorder	cr	-	-	30 000	-	-
Planning and Development	РВ	Felt Notice/Info Board + File Cabinets (Planning)	cr	-	-	32 000	-	-
Planning and Development	VD	Public Launch Site Boom Gate and Fence DKB (Environmental)	cr	-	-	10 000	-	-
Planning and Development	VD	Public Lauch Site Parking Bay Allocation DKB(Environmental)	cr	-	-	10 000	-	-
Planning and Development	VD	Coastal Protection (By-Law Implementation) (Environmental)	cr	-	-	50 000	50 000	50 000
Planning and Development	PV	Regional Socio Projects (Porterville)	RSEP	-	-	2 500 000	-	-
Planning and Development	PB	Regional Socio Projects (Piketberg)	RSEP	-	-	2 000 000	-	-
Sports Grounds and Stadiums	VD	Upgrade of New Buildings (Goldsmidt Sportveld)	cr	-	-	300 000	250 000	200 000
Sports Grounds and Stadiums	BR	Security Measures	cr	-	-	600 000	-	-
Housing (Core)	BR	Cabinets	cr	-	-	20 000	-	-
Community Parks	BR	Upgrading of Community Parks	cr	-	-	200 000	250 000	300 000
Community Parks	BR	Brush Cutter	cr	-	-	60 000	65 000	70 000
Community Parks	BR	Fencing	cr	-	-	200 000	-	300 000
Fire Fighting and Protection	VD	Upgrade Fire House	cr	-	-	150 000	-	-
Cemetaries	PV	Toilet & Store - PV	cr	-	-	100 000	250 000	300 000
Cemetaries	РВ	Expansion of Cemetary - PB	cr	-	-	100 000	150 000	200 000
Community Halls and Facilities	BR	Upgrading of Community Halls	cr	-	-	100 000	250 000	200 000
Sports Grounds and Stadiums	BR	Upgrading of Buildings	cr	-	-	50 000	60 000	80 000
Sports Grounds and Stadiums	VD	Opgradering van krekietveld	sport	-	-	250 000	-	-
Community Parks	PV	Toilets (PV Dam)	cr	-	-	60 000	60 000	60 000
Electricity		Replace Dwarskerbos O/H lines with Cable	cr	-	-	600 000	700 000	800 000
Electricity	PV	Install mini - sub for increased demand Basson str Res area P/V	el	-	-	-	-	400 000
Electricity	PV	Replace swithgear at Meuseum sub Porterville	el	-	-	-	-	600 000
Electricity	РВ	Replace Switchgear C/O Lang and Kloofstreet P{/B	el	-	-	400 000	-	-

DeptDescription	DORP	PROJECT_OWN_DESCRIPTION	FUNDING	Original BUD181 9	Adjustment BUD1819	Final BUD1920	Final BUD2021	Final BUD2122
Electricity	PB	Replace Switchgear Peperstreet Sstation P/B and Minisub	el	-	-	-	-	500 000
Electricity	BR	Replace streetlights - EEDSM	cr (EEDSM)	-	-	1 000	-	-
Municipal Manager	PB	Furniture and Office Equipment	cr	-	-	5 000	-	-
Municipal Manager	PB	Corel Draw Graphics Suite 2018 (Software)	cr	-	-	20 000	-	-
Property Services	PV	Generator at municipal office	cr	-	-	200 000	-	-
Property Services	VD	Generator at municipal office	cr	-	-	-	300 000	-
Electricity	PB	Radios	cr	-	-	50 000	-	-
Electricity	VD	Radios	cr	-	-	1	80 000	-
Solid Waste Removal	PV	Replace CEX 1592	cr	-	-	-	-	900 000
Street Cleaning	BR	Mechanical Brooms	cr	-	-	-	-	220 000
Waste Water Treatment	PB/VD	Chlorine Scale	cr	-	-	20 000	-	-
Waste Water Treatment	BR	Security at WWTW	cr	-	-	-	70 000	80 000
Waste Water Treatment	BR	Fencing WWTW	cr	-	-	-	250 000	300 000
Storm Water Management	РВ	Subsurface Drains	cr	-	-	-	-	150 000
Storm Water Management	PV	Flood Prevention (116 Houses)	cr	-	-	-	40 000	40 000
Water Distribution	PV	Soft Starters Monte Bertha	cr	-	-	1	-	300 000
Water Distribution	VD	Refurbish Water Towers	cr	-	-	1	-	500 000
Water Treatment	E/PV	Dam Safety Reports	cr	-	-	1	-	90 000
Water Treatment	BR	Security at Reservoir/Pump Stations	cr	-	-	150 000	200 000	250 000
Roads	EK	Bus Route	cr	-	-	-	-	100 000
Roads	BR	Construction of Roads	cr	-	-	1	-	500 000
Roads	BR	Transport Trailers Multi Purpose	cr	-	-	1	-	70 000
Roads	BR	Concrete Mixer	cr	-	-	1	-	50 000
Electricity	VD	Radios	cr	-	-	1	80 000	-
Roads	VD	Reseal Voortrekker Road	cr	-	-	1	500 000	500 000
Economic Development/Planning		To be provided	cr	-	-	10 000	-	-
Economic Development/Planning		To be provided	cr	-	-	10 000	-	-
Economic Development/Planning		To be provided	cr	-	-	10 000	-	-
Economic Development/Planning		To be provided	cr	-	-	10 000	-	-
Economic Development/Planning		To be provided	cr	-	-	10 000	-	-
Economic Development/Planning		To be provided	cr	-	-	10 000	-	-

DeptDescription	DORP	PROJECT_OWN_DESCRIPTION	FUNDING	Original BUD181 9	Adjustment BUD1819	Final BUD1920	Final BUD2021	Final BUD2122
Economic Development/Planning		To be provided	cr	-	-	10 000	-	-
Economic Development/Planning		Furniture and equipment	cr	-	-	25 000	-	-
Sewerage	VD	VD Pumpline and Pumpstation	mig	-	-	4 427 562	4 909 812	-
Storm Water Management	РВ	Upgrading of existing stormwater network at low cost housing	mig	-	-	2 639 183	-	-
Solid Waste Removal	BR	Collection Points SW (BR)	mig	-	-	-	-	5 409 000
Roads	BR	Upgrade Sidewalks (Bergrivier)	mig	-	-	-	-	3 230 000
Roads	AUR	Upgrade of roads and stormwater	mig	-	-	1 130 435	-	2 414 000
Roads	RED	Upgrade of roads and stormwater	mig	-	-	1 304 348	-	-
Roads	PV	Upgrade of roads and stormwater	mig	-	-	-	1 530 000	2 125 000
Roads	РВ	Upgrade of roads and stormwater	mig	-	-	-	1 814 640	-
Roads	VD	Upgrade of roads and stormwater	mig	-	-	-	2 934 200	-
Roads	EK	Upgrade of roads and stormwater	mig	-	-	869 271	1 304 348	-

45 663 870	45 857 674	47 177 565	42 345 826	43 362 826
---------------	------------	------------	------------	------------

# 10.1.2 MEDIUM TERM REVENUE AND EXPENDITURE FRAMEWORK

The following table contains Medium Term Revenue and Expenditure Framework (MTREF) as contained in the budget.

Table 119: MTREF


# New table replaced Table A4 of 2017/18 financial year

WC013 Bergrivier - Table A4 Budgeted Financial Performance (revenue and expenditure)

WC013 Bergrivier - Tal	R	2015/1 6	2016/1 7	2017/1 8		Current Ye			2019/ Reven	20 Medium ue & Exper Framework	nditure
R thousand	1	Audite d Outco me	Audite d Outco me	Audite d Outco me	Origin al Budge t	Adjust ed Budge t	Full Year Foreca st	Pre- audit outco me	Budge t Year 2019/ 20	Budge t Year +1 2020/ 21	Budge t Year +2 2021/ 22
Revenue By Source											
Property rates	2	52 508	56 440	62 607	67 182	67 182	67 182	67 182	71 681	75 553	79 632
Service charges - electricity revenue Service charges - water	2	88 630	94 401	94 502	112 164	112 933	112 933	112 933	122 325	129 039	136 058
revenue Service charges -	2	23 888	24 789	19 309	21 866	22 367	22 367	22 367	27 266	29 421	31 481
sanitation revenue Service charges - refuse	2	10 238	11 080	12 071	12 906	12 938	12 938	12 938	13 987	15 323	16 669
revenue  Rental of facilities and	2	17 396	18 980	19 742	21 263	21 514	21 514	21 514	22 998	25 121	27 386
equipment Interest earned - external		4 292	5 310	5 319	908	1 068	1 068	1 068	1 132	1 211	1 295
investments		4 297	5 839	6 729	5 119	5 139	5 139	5 139	5 447	5 828	6 236
Interest earned - outstanding debtors		3 776	4 268	5 275	4 285	4 285	4 285	4 285	4 542	4 860	5 200
Dividends received		-	-		-	-	-	-	-	-	-
Fines, penalties and forfeits		7 447	9 813	7 098	9 691	8 368	8 368	8 368	12 472	13 344	14 278
Licences and permits		1 219	-		11	11	11	11	262	281	301
Agency services		2 200	3 809	4 016	4 210	4 210	4 210	4 210	4 413	4 722	5 052
Transfers and subsidies		42 691	42 607	48 799	61 748	58 891	58 891	58 891	67 092	61 454	66 888
Other revenue	2	2 787	8 987	9 744	7 373	7 796	7 796	7 796	12 212	8 786	9 400
Gains on disposal of PPE		69	-	566	-	-	_	-	-	-	_
Total Revenue (excluding capital transfers and contributions)		261 437	286 323	295 779	328 727	326 702	326 702	326 702	365 830	374 943	399 876
Expenditure By Type	-										
Employee related costs	2	95 281	102 242	111 581	125 027	120 898	120 898	120 898	134 015	143 403	154 232
Remuneration of councillors		5 282	5 359	5 822	6 378	6 319	6 319	6 319	6 720	7 082	7 463
Debt impairment	3	8 174	12 294	12 182	14 142	17 104	17 104	17 104	21 475	22 695	23 985
Depreciation & asset impairment	2	17 514	19 621	20 636	21 891	22 365	22 365	22 365	23 284	24 539	25 856
Finance charges		11 582	12 662	12 835	14 014	13 045	13 045	13 045	13 968	14 723	15 517
Bulk purchases	2	73 030	78 829	77 803	79 480	82 370	82 370	82 370	95 089	100 224	105 637
Other materials	8	_	_	-	11 415	11 537	11 537	11 537	12 042	12 702	13 376

I	I	I	Ì	Ì	I	I	i	i	i	i	l I
Contracted services		-	-	-	24 447	22 008	22 008	22 008	27 386	19 375	20 408
Transfers and grants	,	3 214	3 551	4 150	5 281	5 281	5 281	5 281	6 028	5 953	6 275
Other expenditure	4, 5	40 026	41 999	46 295	33 771	34 412	34 412	34 412	35 143	36 990	38 947
Loss on disposal of PPE		-	63	-	_	-	_	_	_	_	_
Total Expenditure		254 103	276 620	291 303	335 845	335 339	335 339	335 339	375 150	387 686	411 696
Surplus/(Deficit)		7 334	9 703	4 476	(7 119)	(8 637)	(8 637)	(8 637)	(9 320)	(12 743)	(11 820)
Transfers and subsidies - capital (monetary allocations) (National / Provincial and District)		19 660	12 308	14 950	21 435	21 826	21 826	21 826	24 067	17 541	17 886
Transfers and subsidies - capital (monetary allocations) (National / Provincial Departmental Agencies, Households, Non- profit Institutions, Private Enterprises, Public											
Corporatons, Higher Educational Institutions) Transfers and subsidies -	6	_	-	-	_	_	_	_	_	_	_
capital (in-kind - all)					-	-	-	_	-	-	-
Surplus/(Deficit) after capital transfers & contributions		26 994	22 011	19 426	14 316	13 189	13 189	13 189	14 746	4 798	6 066
Taxation		_	ı	ı	_	_	_	-	_	_	_
Surplus/(Deficit) after taxation		26 994	22 011	19 426	14 316	13 189	13 189	13 189	14 746	4 798	6 066
Attributable to minorities		_	ı	ı	_		_	_	_	_	_
Surplus/(Deficit) attributable to municipality		26 994	22 011	19 426	14 316	13 189	13 189	13 189	14 746	4 798	6 066
Share of surplus/ (deficit) of associate	7	_	-	_	_		_	_	-	_	_
Surplus/(Deficit) for the year		26 994	22 011	19 426	14 316	13 189	13 189	13 189	14 746	4 798	6 066

PART VI - CHAPTER 11: EVALUATION OF THE ORGANISATION IN THE IMPLEMENTATION OF THE IDP AND BUDGET (PERFORMANCE MANAGEMENT).



Photographer unknown: Photo provided

## 11.1 PERFORMANCE MANAGEMENT

Performance Management is done in terms of the Bergrivier Municipality Performance Management Policy and uses the Service Delivery Budget Implementation Plan (SDBIP) as its basis. The MFMA defines the SDBIP as:

"a detailed plan approved by the mayor of a municipality in terms of section 53 (1) (c)(ii) for implementing the municipality's delivery of services and the execution of its annual budget and which must include (as part of the top-layer) the following:

- (a) projections for each month of:
  - (i) revenue to be collected, by source: and
  - (ii) operational and capital expenditure, by vote.
  - (b) service delivery targets and performance indicators for each quarter".

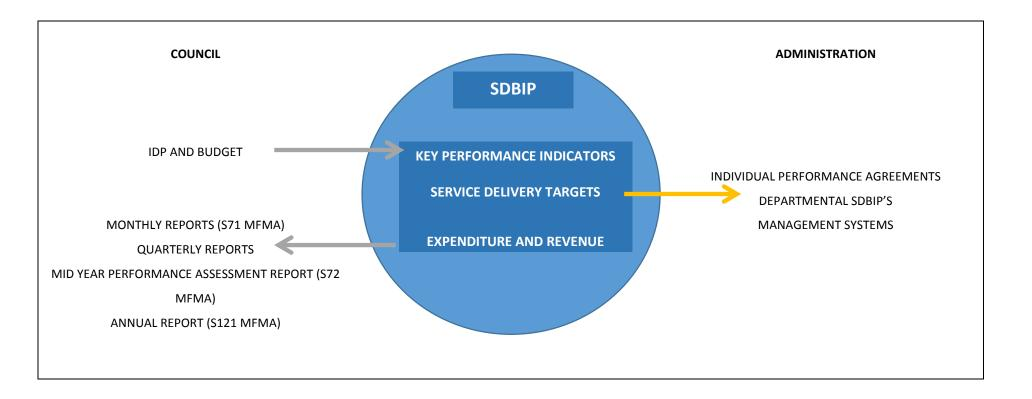
The SDBIP is a management, implementation and monitoring tool. It enables the Municipality to give effect to its Integrated Development Plan (IDP) and Budget.

The SDBIP is a layered plan comprising a Top Layer SDBIP and Departmental SDBIP's. The Top Layer SDBIP comprises quarterly high level key performance indicators and service delivery targets for each quarter and is a public document. Performance reporting on the top layer SDBIP is done to the Mayoral Committee and Council on a quarterly, half yearly (Mid-year Budget and Performance Assessment Report) and annual basis (Annual Report). Any amendments to the Top Layer SDBIP must be approved by Council following the submission of the Mid-year Budget and Performance Assessment Report and the approval of the adjustment budget.

Departmental SDBIP's are informed by the Top Layer SDBIP and contain more detail. Departmental SDBIP's are used by Portfolio Heads and the Senior Management of the administration to monitor performance of individuals and departments on a monthly basis. Monthly performance reports are submitted to the Portfolio Committee assigned to each Department after which these reports are noted by the Executive Mayoral Committee and Council. Amendments to Departmental SDBIPs are done on approval by the Municipal Manager.

The Municipalities draft key performance indicators will be submitted with the final IDP. The final SDBIP will be approved by the Mayor within 28 days of the approval of the budget. The following diagram illustrates the SDBIP as a management, implementation and monitoring tool.

#### FIGURE 46: THE SDBIP AS A MANAGEMENT, IMPLEMENTATION AND MONITORING TOOL



As sis t	Direct orate [R]	Nationa I Outco me [R]	National KPA [R]	NDP Objective [R]	IDP Objecti ve [R]	Municip al KPA [R]	KPI Name [R]	Unit of Measure ment	Provincial Strategic Objective s [R]	War d [R]	KPI Owne r [R]	Baselin e	POE	KPI Calcula tion Type [R]	Targe t Type [R]	Ann ual Tar get	Q1	Q2	Q3	Q4
	List	List	List	List	List	List	500 characters	500 characte rs	List	Mun Ref ;	List	200 charact ers	200 characters	List	List	Nu mb er	Nu mb er	Nu mb er	Nu mb er	Nu mbe r
	0																			
							Office	of the I	<b>Municipa</b>	l Mai	nager									
1	Office of Muni cipal Mana ger	Sustain able human settlem ents and improv ed quality of househ old life	Basic Service Delivery	Economy and Developm ent	Sustai nable Service Deliver y	Basic Service Delivery	The percentag e of the municipal capital budget actually spent on capital projects as at 30 June 2020 (Actual amount spent on capital projects/ Total amount budgeted for capital projects) X 100	% of Capital budget spent as at 30 June 2020 [(Actual amount spent on capital projects /Total amount budgete d for capital projects) X100]	Embed good governan ce and integ rated service delivery t hrough partnershi ps and spatial alignment	All	Muni cipal Mana ger	95%	AFS and Section 71 In-Year Monthly & Quarterly Budget Statement	Last Value	Perce ntage	95%	0%	10%	40%	95%

2	Office of Muni cipal Mana ger	A respons ive and accoun table, effectiv e and efficien t local govern ment system	Municipal Transformati on and Institutional Developmen t	Developin g a capable and Developm ent State	Streng then Financi al Sustai nabilit y and further enhan ce Good Gover nance	Municip al Transfo rmation and Instituti onal Develop ment	complianc e with Selection & Recruitme nt Policy when vacant posts within the 3 highest levels of managem ent are filled subject to suitably qualified candidates	% complia nce with the selectio n and recruitm ent policy	Embed good governan ce and integ rated service delivery t hrough partnershi ps and spatial alignment	All	Muni cipal Mana ger	100%	Minutes of Council meeting for appointm ent of top 2 levels & appointm ent letter and signed service contract for level 3	Stand- Alone	Perce ntage	100 %	100 %	100 %	100 %	100 %
3	Office of Muni cipal Mana ger	A respons ive and accoun table, effective and efficien t local government system	Municipal Transformati on and Institutional Developmen t	Developin g a capable and Developm ent State	Streng then Financi al Sustai nabilit y and further enhan ce Good Gover nance	Municip al Transfo rmation and Instituti onal Develop ment	Improve staff productivit y & responsive ness through quarterly leadership developm ent meetings and/or initiatives	Number of Leaders hip Forum Meeting s and/or other leadersh ip initiative s	Embed good governan ce and integ rated service delivery t hrough partnershi ps and spatial alignment	All	Muni cipal Mana ger	4	Attendanc e registers and/or copies of Power- Point presentati on made and/or approved programm e of session(s) held.	Accum ulative	Num ber	4	1	1	1	1

4	Office of Muni cipal Mana ger	A respons ive and accoun table, effective and efficient local government system	Municipal Financial Viability and Management	Developin g a capable and Developm ent State	Streng then Financi al Sustai nabilit y and further enhan ce Good Gover nance	Municip al Financia I Viability and Manage ment	MFMA Section 131(1): Ensure that any issues raised by the Auditor General in an Audit Report are addressed by 30 June 2010	% of issues raised by the Auditor General in an audit report address ed.	Embed good governan ce and integ rated service delivery t hrough partnershi ps and spatial alignment	All	Muni cipal Mana ger	100%	Final Audit Report of Auditor- General issued after auditing financial statement s & PDO's for 2018/19 financial year	Carry Over	Perce ntage	100 %	0%	0%	0%	100 %
5	Office of Muni cipal Mana ger	A respons ive and accoun table, effective and efficient local government system	Municipal Financial Viability and Management	Fighting Corruptio n	Streng then Financi al Sustai nabilit y and further enhan ce Good Gover nance	Municip al Transfo rmation and Instituti onal Develop ment	Develop a risk based audit plan with an internal audit plan (RBAP) (MFMA - Section 165(2)(a)) & submit to Audit Committe e by 30 June 2020	RBAP with internal audit program me submitt ed to the Audit Committ ee by 30 June 2020	Embed good governan ce and integ rated service delivery t hrough partnershi ps and spatial alignment	All	Muni cipal Mana ger	1	Audit Committe e minutes	Carry Over	Num ber	1	0	0	0	1
6	Office of Muni cipal Mana ger	A respons ive and accoun table, effective and efficient local government system	Good Governance and Public Participation	Developin g a capable and Developm ent State	Streng then Financi al Sustai nabilit y and further enhan ce Good Gover nance	Good Govern ance and Public Particip ation	Convene a Councillor & Senior Managem ent strategic planning session for IDP & budget process by 30 Nov 2019	Strategic planning session held by 30 Novemb er 2019	Embed good governan ce and integ rated service delivery t hrough partnershi ps and spatial alignment	All	Muni cipal Mana ger	1	Minutes of and/or presentati on at the strategic planning and/or team building session	Carry Over	Num ber	1	0	1	0	0

7	Office of Muni cipal Mana ger	A respons ive and accoun table, effective and efficient local government system	Good Governance and Public Participation	Developin g a capable and Developm ent State	Streng then Financi al Sustai nabilit y and further enhan ce Good Gover nance	Good Govern ance and Public Particip ation	Communic ate with the public on a regular basis through printed media	Number of editions and/ or commun ications	Embed good governan ce and integ rated service delivery t hrough partnershi ps and spatial alignment	All	Muni cipal Mana ger	8	Articles publish in printed media and/or press statement s released, including internal and/or external newsletter s	Accum ulative	Num ber	16	4	4	4	4
8	Office of Muni cipal Mana ger	A respons ive and accoun table, effective and efficient local government system	Good Governance and Public Participation	Developin g a capable and Developm ent State	Streng then Financi al Sustai nabilit y and further enhan ce Good Gover nance	Good Govern ance and Public Particip ation	Regular ward committee meetings and/or engageme nts	Number of ward committ ee meeting s and/or engage ments	Embed good governan ce and integ rated service delivery t hrough partnershi ps and spatial alignment	All	Muni cipal Mana ger	28	Minutes of ward committe e meetings and separate attendanc e register of each ward committe e per engageme nt	Accum ulative	Num ber	42	14	7	7	14
9	Office of Muni cipal Mana ger	A respons ive and accoun table, effectiv e and efficien t local govern ment system	Local Economic Developmen t	Economy and Developm ent	Facilita te an enabli ng enviro nment for econo mic growth	Local Econom ic Develop ment	Determine the KPI's required to measure the impact of the Economic Developm ent Strategy by 31 December 2019	No of KPI's determi ned to measure the impact of the Economi c Develop ment Strategy by 31	Create opportuni ties for growth and jobs	All	Muni cipal Mana ger	New KPI	Minutes of Economic Portfolio Committe e approving the KPI's to measure the impact of the Economic Developm ent Strategy	Carry Over	Num ber	1	0	1	0	0

								Decemb er 2019												
10	Office of Muni cipal Mana ger	A respons ive and accoun table, effectiv e and efficien t local govern ment system	Good Governance and Public Participation	Developin g a capable and Developm ent State	Streng then Financi al Sustai nabilit y and further enhan ce Good Gover nance	Good Govern ance and Public Particip ation	Develop a well-functionin g communic ations departme nt by submitting a crisis communic ation guideline to EMC by 30 June 2019	A crisis commun ication guidelin e submitt ed to EMC by 30 June 2020	Embed good governan ce and integ rated service delivery t hrough partnershi ps and spatial alignment	All	Muni cipal Mana ger	New KPI	Minutes of EMC Meeting	Carry Over	Num ber	1	0	0	0	1
11	Office of Muni cipal Mana ger	A respons ive and accoun table, effectiv e and efficien t local govern ment system	Municipal Transformati on and Institutional Developmen t	Developin g a capable and Developm ent State	Streng then Financi al Sustai nabilit y and further enhan ce Good Gover nance	Municip al Transfo rmation and Instituti onal Develop ment	Commenc ement of recruitme nt and selection process of all vacant funded positions to ensure sustainabl e service delivery within 30 days of vacancy occuring.	Proof of Selectio n and Recruit ment Requisiti on submitt ed to HR within 30 days of vacancy occuring	Embed good governan ce and integ rated service delivery t hrough partnershi ps and spatial alignment	All	Muni cipal Mana ger	New KPI	Signed requisition for filling of vacant position	Stand- Alone	Perce ntage	100 %	100 %	100 %	100 %	100 %

12	Office of Muni cipal Mana ger	A respons ive and accoun table, effectiv e and efficien t local govern ment system	Good Governance and Public Participation	Developin g a capable and Developm ent State	Streng then Financi al Sustai nabilit y and further enhan ce Good Gover nance	Municip al Transfo rmation and Instituti onal Develop ment	Develop a culture of zero tolerance to corruption and dishonesty by the efficient completion of disciplinar y steps in terms of the Anti Fraud and Corruption Policy .	% of transgre ssions inititate d in terms of the Anti- Fraud and Corrupti on Policy	Embed good governan ce and integ rated service delivery t hrough partnershi ps and spatial alignment	All	Muni cipal Mana ger	100%	Quarterly reports to Portfolio Committe e or EMC when applicable	Stand- Alone	Perce ntage	100 %	100 %	100 %	100 %	100 %
13	Corpo rate Servic es	A develo pment- orienta ted public service and inclusiv e citizens hip	Municipal Transformati on and Institutional Developmen t	Developin g a capable and Developm ent State	Streng then Financi al Sustai nabilit y and further enhan ce Good Gover nance	Municip al Transfo rmation and Instituti onal Develop ment	The percentag e of the Corporate Services capital budget excl grant funding actually spent on capital projects as at 30 June 2020 (Actual amount spent on capital projects/ Total amount budgeted for capital	% of Capital budget excl grant funding spent as at 30 June 2020 [(Actual amount spent on capital projects / Total amount budgete d for capital projects) X 100]	Embed good governan ce and integ rated service delivery t hrough partnershi ps and spatial alignment	All	Direct or Corpo rate Servic es	95%	AFS and Section 71 In-Year Monthly & Quarterly Budget Statement compiled from VESTA Financial System each month	Last Value	Perce ntage	95%	0%	10%	40%	95%

							projects) X100													
14	Corpo rate Servic es	A develo pment-orienta ted public service and inclusiv e citizens hip	Municipal Transformati on and Institutional Developmen t	Developin g a capable and Developm ent State	Streng then Financi al Sustai nabilit y and further enhan ce Good Gover nance	Municip al Transfo rmation and Instituti onal Develop ment	The developm ent and approval of at least 1 SOP per quarter for Human Resources	Number of SOP's for Human Resourc es develop ed and approve d by the Municip al Manage r	Embed good governan ce and integ rated service delivery t hrough partnershi ps and spatial alignment	All	Direct or Corpo rate Servic es	4	Approved and signed-off SOP's by the Municipal Manager	Accum ulative	Num ber	4	1	1	1	1
15	Corpo rate Servic es	vibrant , equitab le and sustain able rural commu nities and food security	Municipal Transformati on and Institutional Developmen t	Transfor ming Human Settlemen ts	Sustai nable and inclusi ve living enviro nment	Municip al Transfo rmation and Instituti onal Develop ment	Monitorin g of the approved RSEP project plan for Bergrivier within the approved budget.	Co- ordinati on of Quarterl y Technica I meeting of RSEP	Enable a resilient, sustainabl e, quality and inclusive living environm ent	All	Direct or Corpo rate Servic es	1	Minutes of RSEP Technical Committe e	Accum ulative	Num ber	4	1	1	1	1
16	Corpo rate Servic es	A respons ive and accoun table, effective and efficient local government system	Good Governance and Public Participation	Developin g a capable and Developm ent State	Streng then Financi al Sustai nabilit y and further enhan ce Good Gover nance	Municip al Transfo rmation and Instituti onal Develop ment	Develop a culture of zero tolerance to corruption and dishonesty by the efficient completio n of disciplinar y steps in terms of the Anti	% of transgre ssions inititate d in terms of the Anti- Fraud and Corrupti on Policy	Embed good governan ce and integ rated service delivery t hrough partnershi ps and spatial alignment	All	Direct or Corpo rate Servic es	100%	Quarterly reports to Portfolio Committe e or EMC when applicable	Stand- Alone	Perce ntage	100 %	100 %	100 %	100 %	100 %

							Fraud and Corruption Policy .													
17	Corpo rate Servic es	A develo pment-orienta ted public service and inclusiv e citizens hip	Municipal Transformati on and Institutional Developmen t	Developin g a capable and Developm ent State	Streng then Financi al Sustai nabilit y and further enhan ce Good Gover nance	Municip al Transfo rmation and Instituti onal Develop ment	Monitor the process to enable interfacing between the Vesta Financial System and sub- systems on a regular basis to ensure all requireme nts are met in accordanc e with the ITC policy	At least 4 reports submitt ed to Portfolio Committ ee	Embed good governan ce and integ rated service delivery t hrough partnershi ps and spatial alignment	All	Direct or Corpo rate Servic es	4	Minutes of Corporate Services Portfolio Committe e	Accum ulative	Num ber	4	1	1	1	1
18	Corpo rate Servic es	A skilled and capable workfor ce to support inclusiv e growth	Municipal Transformati on and Institutional Developmen t	Developin g a capable and Developm ent State	Streng then Financi al Sustai nabilit y and further enhan ce Good Gover nance	Municip al Transfo rmation and Instituti onal Develop ment	95% of training budget spent by 30 June 2020 to implement the Work Place Skills Plan (Total amount spent on training/T otal amount budgeted) x100)	% of the training budget spent by 30 June 2020 to impleme nt the Work Place Skills Plan	Embed good governan ce and integ rated service delivery t hrough partnershi ps and spatial alignment	All	Direct or Corpo rate Servic es	95%	Monthly Trial Balance & Quarterly Budget Statement	Last Value	Perce ntage	95%	0%	20%	50%	95%

19	Corpo rate Servic es	A skilled and capable workfor ce to support inclusiv e growth	Municipal Transformati on and Institutional Developmen t	Developin g a capable and Developm ent State	Streng then Financi al Sustai nabilit y and further enhan ce Good Gover nance	Municip al Transfo rmation and Instituti onal Develop ment	Develop 3 annual departme ntal strategies, one for each of the following, namely Human Resources, Planning and Developm ent and Administra tion and submit to Portfolio Committe e by 15 December 2019	No of strategie s submitt ed to Portfolio Committ ee by 15 Decemb er 2019	Embed good governan ce and integ rated service delivery t hrough partnershi ps and spatial alignment	All	Direct or Corpo rate Servic es	New KPI	Minutes of Corporate Services Portfolio Committe e	Carry Over	Num ber	3	0	3	0	0
20	Corpo rate Servic es	A skilled and capable workfor ce to support inclusiv e growth	Municipal Transformati on and Institutional Developmen t	Developin g a capable and Developm ent State	Streng then Financi al Sustai nabilit y and further enhan ce Good Gover nance	Municip al Transfo rmation and Instituti onal Develop ment	Review a central Human Resources master file for all statistical queries and approved by CFO by 30 June 2020	Number of reviews of Human Resourc es master files compile d and approve d by the CFO by 30 June 2020	Embed good governan ce and integ rated service delivery t hrough partnershi ps and spatial alignment	All	Direct or Corpo rate Servic es	New KPI	Approved and signed-off master file by CFO	Carry Over	Num ber	1	0	0	0	1

21	Corpo rate Servic es	A respons ive and accoun table, effective and efficient local government system	Municipal Transformati on and Institutional Developmen t	Developin g a capable and Developm ent State	Streng then Financi al Sustai nabilit y and further enhan ce Good Gover nance	Municip al Transfo rmation and Instituti onal Develop ment	Commenc ement of recruitme nt and selection process of all vacant funded positions to ensure sustainabl e service delivery within 30 days of vacancy occuring.	Proof of Selectio n and Recruit ment Requisiti on submitt ed to HR within 30 days of vacancy occuring	Embed good governan ce and integ rated service delivery t hrough partnershi ps and spatial alignment	All	Direct or Corpo rate Servic es	New KPI	Signed requisition for filling of vacant position	Stand- Alone	Perce ntage	100 %	100 %	100 %	100 %	100 %
22	Corpo rate Servic es	A respons ive and accoun table, effective and efficien t local govern ment system	Municipal Transformati on and Institutional Developmen t	Developin g a capable and Developm ent State	Streng then Financi al Sustai nabilit y and further enhan ce Good Gover nance	Municip al Transfo rmation and Instituti onal Develop ment	Conduct a Business Impact and Risk Assessmen t by 31 March 2020	No of submittt ed Business Impact and Risk Analysis Report to Portfolio Committ ee	Embed good governan ce and integ rated service delivery t hrough partnershi ps and spatial alignment	All	Direct or Corpo rate Servic es	New KPI	Minutes of Corporate Services Portfolio Committe e	Carry Over	Num ber	1	0	0	1	0
23	Corpo rate Servic es	Protecti on and enhanc ement of environ mental assets and netural resourc es	Basic Service Delivery	Environm ental Sustainabi lity and Resilience	Sustai nable and inclusi ve living enviro nment	Basic Service Delivery	Ensure the implement ation of the Berg River Estaury By-Law by entering into a Service Level Agreemen t with Cape	No of signed Service Level Agreem ent by 30 March 2020	Embed good governan ce and integ rated service delivery t hrough partnershi ps and spatial alignment	All	Direct or Corpo rate Servic es	New KPI	Signed SLA	Carry Over	Num ber	1	0	0	1	0

								Nature and Bergrivier Municipali ty by 31 December 2019	Tech	nical Services											
ľ									%	,,,,,,,,,,,,,,,,,,,,,,,,,,,,,,,,,,,,,,,											
	24	Techn ical Servic es	A respons ive and accoun table, effective and efficien t local govern ment system	Basic Service Delivery	Developin g a capable and Developm ent State	Sustai nable Service Deliver y	Basic Service Delivery	Limit unaccount ed for water to 10% by 30 June 2020 {(Number of Kilolitres Water Purchased or Purified minus Number of Kilolitres Water Sold (incl free basic water) / Number of Kilolitres Water Purchased or Purified x 100}	unaccou nted water by 30 June 2020 {(Numbe r of Kilolitres Water Purchas ed or Purified minus Number of Kilolitres Water Sold (includin g Free basic water ) / Number of Kilolitres Water Purchas ed or Purified vater Purchas ed or Purified × 100}	Embed good governan ce and integ rated service delivery t hrough partnershi ps and spatial alignment	All	Direct or: Techn ical Servic es	10%	Relevant note in Annual Financial Statement s for the year ended 30 June 2020	Revers e Last Value	Perce ntage	10%	0%	0%	0%	10%

25	Techn ical Servic es	A respons ive and accoun table, effective and efficien t local govern ment system	Basic Service Delivery	Developin g a capable and Developm ent State	Sustai nable Service Deliver y	Basic Service Delivery	95% of MIG funding allocated for the financial year to build a new pipeline (Disa street) in Porterville by 30 June 2020 [(Total amount spent/ Total amount allocated)x 100]	% of MIG funding allocate d for the financial year to build a new pipeline (Disa Street) in Portervil le by 30 June 2020.	Embed good governan ce and integ rated service delivery t hrough partnershi ps and spatial alignment	All	Direct or: Techn ical Servic es	95%	Detailed Excel Capital Report	Last Value	Perce ntage	95%	0%	20%	60%	95%
26	Techn ical Servic es	A respons ive and accoun table, effective and efficient local government system	Basic Service Delivery	Developin g a capable and Developm ent State	Sustai nable Service Deliver y	Basic Service Delivery	95% of MIG funding allocated for the financial year to build a new pipeline and pump station (ST Christophe r Street) in Velddrif by 30 June 2020 [(Total amount spent/ Total amount	% of MIG funding allocate d for the financial year to build a new pipeline and pump station (St Christop her Street) in Velddrif by 30 June 2020	Embed good governan ce and integ rated service delivery t hrough partnershi ps and spatial alignment	All	Direct or: Techn ical Servic es	95%	Detailed Excel Capital Report	Last Value	Perce ntage	95%	0%	20%	60%	95%

							allocated)x 100]													
27	Techn ical Servic es	A respons ive and accoun table, effective and efficient local government system	Basic Service Delivery	Developin g a capable and Developm ent State	Sustai nable Service Deliver y	Basic Service Delivery	Upgrading of existing stormwate r network at low cost housing PB) by 30 June 2020 [(Total amount spent/ Total amount allocated)x 100]	% of MIG funding allocate d for the financial year to upgrade the existing stormwa ter network at low cost housing PB) by 30 June 2020	Embed good governan ce and integ rated service delivery t hrough partnershi ps and spatial alignment	All	Direct or: Techn ical Servic es	95%	Detailed Excel Capital Report	Last Value	Perce ntage	95%	0%	20%	60%	95%
28	Techn ical Servic es	A respons ive and accoun table, effective and efficient local government system	Basic Service Delivery	Developin g a capable and Developm ent State	Sustai nable Service Deliver y	Basic Service Delivery	Upgrade of roads and stormwate r Aurora by 30 June 2020 [(Total amount spent/ Total amount allocated)x 100]	% of MIG funding allocate d for the financial year to upgrade the roads and stormwa ter Aurora by 30 June 2020	Embed good governan ce and integ rated service delivery t hrough partnershi ps and spatial alignment	All	Direct or: Techn ical Servic es	95%	Detailed Excel Capital Report	Last Value	Perce ntage	95%	0%	20%	60%	95%

29	Techn ical Servic es	A respons ive and accoun table, effective and efficient local government system	Basic Service Delivery	Developin g a capable and Developm ent State	Sustai nable Service Deliver y	Basic Service Delivery	Upgrade of roads and stormwate r Redelingh uys by 30 June 2020 [(Total amount spent/ Total amount allocated)x 100]	% of MIG funding allocate d for the financial year to upgrade the roads and stormwa ter Redeling huys by 30 June 2020	Embed good governan ce and integ rated service delivery t hrough partnershi ps and spatial alignment	All	Direct or: Techn ical Servic es	95%	Detailed Excel Capital Report	Last Value	Perce ntage	95%	0%	20%	60%	95%
30	Techn ical Servic es	A respons ive and accoun table, effective and efficient local government system	Basic Service Delivery	Developin g a capable and Developm ent State	Sustai nable Service Deliver y	Basic Service Delivery	Upgrade of roads and stormwate r Eendekuil by 30 June 2020 [(Total amount spent/ Total amount allocated)x 100]	% of MIG funding allocate d for the financial year to upgrade the roads and stormwa ter Eendeku il by 30 June 2020	Embed good governan ce and integ rated service delivery t hrough partnershi ps and spatial alignment	All	Direct or: Techn ical Servic es	95%	Detailed Excel Capital Report	Last Value	Perce ntage	95%	0%	20%	60%	95%

31	Techn ical Servic es	A respons ive and accoun table, effectiv e and efficien t local govern ment system	Basic Service Delivery	Developin g a capable and Developm ent State	Sustai nable Service Deliver y	Basic Service Delivery	Limit unaccount ed for electricity to 10% by 30 June 2020 {(Number of Electricity Units Purchased and/or Generated - Number of Electricity Units Sold (incl Free basic electricity) ) / Number of Electricity Units Purchased and/or Generated and/or Generated ) × 100}	% unaccou nted electricit y by 30 June 2020 {(Numbe r of Electricit y Units Purchas ed and/or Generat ed - Number of Electricit y Units Sold (incl. Free basic electricit y) )/ Number of Electricit y Units Purchas ed and/or Generat ed) × 100}	Embed good governan ce and integ rated service delivery t hrough partnershi ps and spatial alignment	All	Direct or: Techn ical Servic es	10%	Relevant note in Annual Financial Statement s for the year ended 30 June 2019	Revers e Last Value	Perce	10%	0%	0%	0%	10%
32	Techn ical Servic es	A respons ive and accoun table, effective and efficien	Basic Service Delivery	Developin g a capable and Developm ent State	Sustai nable Service Deliver y	Basic Service Delivery	95% of the MIG conditiona I grant spent by 30 June 2020 to upgrade	% of MIG conditio nal grant spent by 30 June 2020	Embed good governan ce and integ rated service delivery t	All	Direct or: Techn ical Servic es	95%	Monthly Budget Statement -transfers & grant expenditu re (Table C7) of	Last Value	Perce ntage	95%	10%	40%	60%	95%

		t local govern ment system					infrastruct ure [(Total amount spent/Tota I allocation received)x 100]		hrough partnershi ps and spatial alignment				Section 71 In-Year Monthly & Quarterly Budget Statement or detailed Excell Capital Report							
33	Techn ical Servic es	A respons ive and accoun table, effective and efficien t local govern ment system	Basic Service Delivery	Developin g a capable and Developm ent State	Sustai nable Service Deliver y	Basic Service Delivery	95% of conditiona I road maintenan ce operationa I grant spent by 30 June 2020 [(Total amount spent/ Total allocation received)x 100]	% of conditio nal road mainten ance operatio nal grant spent by 30 June 2020	Embed good governan ce and integ rated service delivery t hrough partnershi ps and spatial alignment	All	Direct or: Techn ical Servic es	95%	Monthly Budget Statement -transfers & grant expenditu re (Table C7) of Section 71 In-Year Monthly & Quarterly Budget Statement or detailed Excell Capital Report	Last Value	Perce ntage	95%	0%	0%	60%	95%
34	Techn ical Servic es	A respons ive and accoun table, effective and efficient local government system	Good Governance and Public Participation	Developin g a capable and Developm ent State	Sustai nable Service Deliver y	Basic Service Delivery	Raise public awareness on recycling to reduce household waste with awareness initiatives	Number of awarene ss initiative s	Embed good governan ce and integ rated service delivery t hrough partnershi ps and spatial alignment	All	Direct or: Techn ical Servic es	2	Pamphlets & notices distribute d	Accum ulative	Num ber	2	0	1	0	1

35	Techn ical Servic es	A respons ive and accoun table, effective and efficien t local govern ment system	Basic Service Delivery	Developin g a capable and Developm ent State	Sustai nable Service Deliver y	Basic Service Delivery	95% spend of transferre d funds before end September 2019 (Jan 2019 - Dec 2019) for the implement ation of the approved business plan on the waste programm e by 30 June 2020 ((Total amount spent/ Total approved budget) x 100) (subject to in internatio nal funding	% of funds transferr ed before end Septem ber 2019 (Jan 2019 - Dec 2019) spend by 30 June 2020	Embed good governan ce and integ rated service delivery t hrough partnershi ps and spatial alignment	All	Direct or: Techn ical Servic es	100%	Reports submitted to Belgium Federal Governme nt	Last Value	Perce	95%	0%	30%	60%	95%
36	Techn ical Servic es	A respons ive and accoun table, effectiv e and efficien t local govern ment system	Basic Service Delivery	Developin g a capable and Developm ent State	Sustai nable Service Deliver Y	Basic Service Delivery	95% water quality level obtained as per SANS 241 physical & micro parameter s as at 31 December 2019 and	% water quality level as at 31 Decemb er 2019 and 30 June 2020	Embed good governan ce and integ rated service delivery t hrough partnershi ps and	All	Direct or: Techn ical Servic es	95%	Monthly Supply System Drinking Water Quality Performan ce Report & Excel Summary of Drinking	Last Value	Perce ntage	95%	0%	95%	0%	95%

							30 June 2020		spatial alignment				Water Quality							
37	Techn ical Servic es	A respons ive and accoun table, effectiv e and efficien t local govern ment system	Basic Service Delivery	Developin g a capable and Developm ent State	Sustai nable Service Deliver y	Basic Service Delivery	Sign SLA's for each developm ent to facilitate an environme nt conducive to infrastruct ure developm ent in partnershi p with the developer and/or investors. Signed SLA's/total number of developm ents where SLA's are required)	% of develop ments with Signed SLA's with develop ers and/or investor s	Embed good governan ce and integ rated service delivery t hrough partnershi ps and spatial alignment	All	Direct or: Techn ical Servic es	100%	Signed SLA's	Stand- Alone	Perce ntage	100 %	100 %	100 %	100 %	100 %
38	Techn ical Servic es	Sustain able human settlem ents and improv ed quality of househ old life	Basic Service Delivery	Developin g a capable and Developm ent State	Sustai nable Service Deliver y	Basic Service Delivery	Do bi- annual inspection s per major town for building transgressi ons and submit report to Portfolio Committe e with findings	Number of reports submitt ed to the Portfolio Committ ee	Embed good governan ce and integ rated service delivery t hrough partnershi ps and spatial alignment	All	Direct or: Techn ical Servic es	2	Agenda of Technical Portfolio Committe e	Accum ulative	Perce ntage	2	0	1	0	1

							and law enforceme nt actions instituted													
39	Techn ical Servic es	Decent employ ment throug h inclusiv e econo mic growth	Basic Service Delivery	Economy and Developm ent	Facilita te an enabli ng enviro nment for econo mic growth	Local Econom ic Develop ment	Create full time equivalent s (FTE's) in terms of the EPWP programm e by 30 June 2020	Number of FTE's created by 30 June 2020	Create opportuni ties for growth and jobs	All	Direct or: Techn ical Servic es	61	EPWP Performan ce Report	Accum ulative	Num ber	61	0	0	0	61
40	Techn ical Servic es	A respons ive and accoun table, effective and efficient local government system	Municipal Transformati on and Institutional Developmen t	Developin g a capable and Developm ent State	Streng then Financi al Sustai nabilit y and further enhan ce Good Gover nance	Municip al Transfo rmation and Instituti onal Develop ment	Commenc ement of recruitme nt and selection process of all vacant funded positions to ensure sustainabl e service delivery within 30 days of vacancy occuring.	Proof of Selectio n and Recruit ment Requisiti on submitt ed to HR within 30 days of vacancy occuring	Embed good governan ce and integ rated service delivery t hrough partnershi ps and spatial alignment	All	Direct or: Techn ical Servic es	New KPI	Signed requisition for filling of vacant position	Stand- Alone	Perce ntage	100 %	100 %	100 %	100 %	100 %

41	Techn ical Servic es	A respons ive and accoun table, effectiv e and efficien t local govern ment system	Municipal Transformati on and Institutional Developmen t	Developin g a capable and Developm ent State	Streng then Financi al Sustai nabilit y and further enhan ce Good Gover nance	Municip al Transfo rmation and Instituti onal Develop ment	Develop a culture of zero tolerance to corruption and dishonesty by the efficient completio n of disciplinar y steps in terms of the Anti Fraud and Corruption Policy .	% of transgre ssions inititate d in terms of the Anti- Fraud and Corrupti on Policy	Embed good governan ce and integ rated service delivery t hrough partnershi ps and spatial alignment	All	Direct or: Techn ical Servic es	100%	Quarterly reports to Portfolio Committe e or EMC when applicable	Stand- Alone	Perce ntage	100 %	100 %	100 %	100 %	100 %
42	Finan cial Servic es	A develo pment- orienta ted public service and inclusiv e citizens hip	Municipal Financial Viability and Management	Developin g a capable and Developm ent State	Streng then Financi al Sustai nabilit y and further enhan ce Good Gover nance	Municip al Financia I Viability and Manage ment	Institute legal processes by 30 June 2020 against 95% of non- exchange debtors to improve credit control (Number of rates & availability charges debtors older than 90 days handed over for collection/ Total	% of non-exchang e debtors against whom legal action can be and was institute d by 30 June 2020	Embed good governan ce and integ rated service delivery t hrough partnershi ps and spatial alignment	All	Direct or Finan ce	95%	NT Age Analysis Report generated from the VESTA financial system	Carry Over	Perce ntage	95%	0%	50%	75%	95%

							number of rates & availability chargers debtors older than 90 days)x100]													
43	Finan cial Servic es	A develo pment-orienta ted public service and inclusiv e citizens hip	Municipal Financial Viability and Management	Developin g a capable and Developm ent State	Streng then Financi al Sustai nabilit y and further enhan ce Good Gover nance	Municip al Financia I Viability and Manage ment	Achieve a payment percentag e of 96% as at 30 June 2020 ((Gross Debtors Closing Balance + Billed Revenue - Gross Debtors Opening Balance + Bad Debts Written Off)/Billed Revenue) x 100)	Payment % as at 30 June 2020 ((Gross Debtors Closing Balance + Billed Revenue - Gross Debtors Opening Balance + Bad Debts Written Off) /Billed Revenue ) x 100)	Embed good governan ce and integ rated service delivery t hrough partnershi ps and spatial alignment	All	Direct or Finan ce	96%	Monthly Debtors Report submitted to the Finance Portfolio Committe e compiled from VESTA Financial System for each month	Last Value	Perce ntage	96%	60%	96%	96%	96%
44	Finan cial Servic es	A develo pment-orienta ted public service and inclusiv e citizens hip	Municipal Financial Viability and Management	Developin g a capable and Developm ent State	Streng then Financi al Sustai nabilit y and further enhan ce Good Gover nance	Municip al Financia I Viability and Manage ment	Complete the monthly bank reconciliati ons within 30 days after month end	Number of bank reconcili ations complet ed monthly within 30 days after month end	Embed good governan ce and integ rated service delivery t hrough partnershi ps and spatial alignment	All	Direct or Finan ce	12	Bank reconciliat ions signed-off by the Director Finance	Accum ulative	Num ber	12	3	3	3	3

45	Finan cial Servic es	A develo pment-orienta ted public service and inclusiv e citizens hip	Municipal Financial Viability and Management	Developin g a capable and Developm ent State	Streng then Financi al Sustai nabilit y and further enhan ce Good Gover nance	Municip al Financia I Viability and Manage ment	Submit monthly Section 71 Report to National Treasury i.t.o. MFMA before 10th working day of each month	Number of reports submitt ed	Embed good governan ce and integ rated service delivery t hrough partnershi ps and spatial alignment	All	Direct or Finan ce	12	Section 71 report & proof of submissio n to National Treasury	Accum ulative	Num ber	12	3	3	3	3
46	Finan cial Servic es	A develo pment-orienta ted public service and inclusiv e citizens hip	Municipal Financial Viability and Management	Developin g a capable and Developm ent State	Streng then Financi al Sustai nabilit y and further enhan ce Good Gover nance	Municip al Financia I Viability and Manage ment	Submit monthly VAT 201 returns to SARS by 25th of each month	Number of VAT 201 returns submitt ed to SARS	Embed good governan ce and integ rated service delivery t hrough partnershi ps and spatial alignment	All	Direct or Finan ce	12	VAT 201 return and proof of submissio n to SARS	Accum ulative	Num ber	12	3	3	3	3
47	Finan cial Servic es	A develo pment-orienta ted public service and inclusiv e citizens hip	Municipal Financial Viability and Management	Developin g a capable and Developm ent State	Streng then Financi al Sustai nabilit y and further enhan ce Good Gover nance	Municip al Financia I Viability and Manage ment	100% of the FMG conditiona I grant spent by 30 June 2020 [(Total amount spent/ Total allocation received) x100]	% of FMG conditio nal grant spent by 30 June 2020	Embed good governan ce and integ rated service delivery t hrough partnershi ps and spatial alignment	All	Direct or Finan ce	100%	Table SC7(1) of the Monthly Section 71 report	Last Value	Perce ntage	100 %	25%	55%	80%	100 %

48	Finan cial Servic es	A develo pment-orienta ted public service and inclusiv e citizens hip	Municipal Financial Viability and Management	Developin g a capable and Developm ent State	Streng then Financi al Sustai nabilit y and further enhan ce Good Gover nance	Municip al Financia I Viability and Manage ment	Monitor the implement ation of the VESTA system to ensure MScoa complianc e and submit report/dat a strings to National Treasury	Number of reports/ data strings submitt ed to National Treasury	Embed good governan ce and integ rated service delivery t hrough partnershi ps and spatial alignment	All	Direct or Finan ce	11	Proof of Data strings submitted to National Treasury for validation by email	Accum ulative	Num ber	11	2	3	3	3
49	Finan cial Servic es	A respons ive and accoun table, effective and efficient local government system	Good Governance and Public Participation	Developin g a capable and Developm ent State	Streng then Financi al Sustai nabilit y and further enhan ce Good Gover nance	Municip al Transfo rmation and Instituti onal Develop ment	Develop a culture of zero tolerance to corruption and dishonesty by the efficient completio n of disciplinar y steps in terms of the Anti Fraud and Corruption Policy .	% of transgre ssions inititate d in terms of the Anti-Fraud and Corrupti on Policy	Embed good governan ce and integ rated service delivery t hrough partnershi ps and spatial alignment	All	Direct or Finan ce	100%	Quarterly reports to Portfolio Committe e or EMC when applicable	Stand- Alone	Perce ntage	100 %	100 %	100 %	100 %	100 %

50	Finan cial Servic es	A respons ive and accoun table, effectiv e and efficien t local govern ment system	Municipal Transformati on and Institutional Developmen t	Developin g a capable and Developm ent State	Streng then Financi al Sustai nabilit y and further enhan ce Good Gover nance	Municip al Transfo rmation and Instituti onal Develop ment	Commenc ement of recruitme nt and selection process of all vacant funded positions to ensure sustainabl e service delivery within 30 days of vacancy occuring.	Proof of Selectio n and Recruit ment Requisiti on submitt ed to HR within 30 days of vacancy occuring	Embed good governan ce and integ rated service delivery t hrough partnershi ps and spatial alignment	All	Direct or Finan ce	New KPI	Signed requisition for filling of vacant position	Stand- Alone	Perce ntage	100 %	100 %	100 %	100 %	100 %
				ı				I	Council				T.							
51	Finan cial Servic es	A respons ive and accoun table, effective and efficient local government system	Municipal Financial Viability and Management	Developin g a capable and Developm ent State	Streng then Financi al Sustai nabilit y and further enhan ce Good Gover nance	Municip al Financia I Viability and Manage ment	Number of formal household s that receive piped water (credit & pre-paid water) that is connected to the municipal water infrastruct ure network as at 30 June 2020	Number of househo lds which are billed for water or have prepaid meters as at 30 June 2019	Embed good governan ce and integ rated service delivery t hrough partnershi ps and spatial alignment	All	Direct or Finan ce	9 238	Debtors Accrual Report extracted from VESTA Financial System	Last Value	Num ber	9 117	0	0	0	9 117

52	Finan cial Servic es	A respons ive and accoun table, effectiv e and efficien t local govern ment system	Municipal Financial Viability and Management	Developin g a capable and Developm ent State	Streng then Financi al Sustai nabilit y and further enhan ce Good Gover nance	Municip al Financia I Viability and Manage ment	Number of formal household s connected to the municipal electrical infrastruct ure network (credit & prepaid electrical metering) (Excl Eskom areas) at 30 June 2020	Number of househo Ids billed for electricit y or have prepaid meters (Excl Eskom areas) at 30 June 2020 ( Conlog + Active meters)	Embed good governan ce and integ rated service delivery t hrough partnershi ps and spatial alignment	All	Direct or Finan ce	9 484	Debtors Accrual Report from VESTA Financial System & CONLOG pre-paid monthly electricity report (Conlog + Active meters)	Last Value	Num ber	9 484	0	0	0	9 484
53	Finan cial Servic es	A respons ive and accoun table, effective and efficient local government system	Municipal Financial Viability and Management	Developin g a capable and Developm ent State	Streng then Financi al Sustai nabilit y and further enhan ce Good Gover nance	Municip al Financia I Viability and Manage ment	Number of formal household s connected to the municipal waste water sanitation/ sewerage network for sewerage service, irrespective of number of water closets (toilets) at 30 June 2020	Number of househo Ids which are billed for sewerag e at 30 June 2020	Embed good governan ce and integ rated service delivery t hrough partnershi ps and spatial alignment	All	Direct or Finan ce	7 346	Debtors Accrual Report extracted from VESTA Financial System	Last Value	Num ber	7 423	0	0	0	7 346

54	Finan cial Servic es	A respons ive and accoun table, effective and efficient local government system	Municipal Financial Viability and Management	Developin g a capable and Developm ent State	Streng then Financi al Sustai nabilit y and further enhan ce Good Gover nance	Municip al Financia I Viability and Manage ment	Number of formal household s for which refuse is removed once per week at 30 June 2020	Number of househo lds which are billed for refuse removal at 30 June 2020	Embed good governan ce and integ rated service delivery t hrough partnershi ps and spatial alignment	All	Direct or Finan ce	9 505	Debtors Accrual Report extracted from VESTA Financial System	Last Value	Num ber	9 573	0	0	0	9 573
55	Finan cial Servic es	A respons ive and accoun table, effective and efficient local government system	Municipal Financial Viability and Management	Developin g a capable and Developm ent State	Streng then Financi al Sustai nabilit y and further enhan ce Good Gover nance	Municip al Financia I Viability and Manage ment	Provide free basic water to indigent household s	Number of househo lds receivin g free basic water	Embed good governan ce and integ rated service delivery t hrough partnershi ps and spatial alignment	All	Direct or Finan ce	1 800	Indigent Report extracted from Vesta Financial System	Last Value	Num ber	1 702	0	0	0	1 702
56	Finan cial Servic es	A respons ive and accoun table, effective and efficient local government system	Municipal Financial Viability and Management	Developin g a capable and Developm ent State	Streng then Financi al Sustai nabilit y and further enhan ce Good Gover nance	Municip al Financia I Viability and Manage ment	Provide free basic electricity to indigent household s	Number of househo lds receivin g free basic electricit y	Embed good governan ce and integ rated service delivery t hrough partnershi ps and spatial alignment	All	Direct or Finan ce	1 800	Indigent Report extracted from Vesta Financial System & CONLOG pre-paid monthly electricity report	Last Value	Num ber	583	0	0	0	583

57	Finan cial Servic es	A respons ive and accoun table, effective and efficient local government system	Municipal Financial Viability and Management	Developin g a capable and Developm ent State	Streng then Financi al Sustai nabilit y and further enhan ce Good Gover nance	Municip al Financia I Viability and Manage ment	Provide free basic sanitation to indigent household s	Number of househo lds receivin g free basic sanitatio n	Embed good governan ce and integ rated service delivery t hrough partnershi ps and spatial alignment	All	Direct or Finan ce	1 600	Indigent Report extracted from Vesta Financial System	Last Value	Num ber	1 502	0	0	0	1 502
58	Finan cial Servic es	A respons ive and accoun table, effective and efficient local government system	Municipal Financial Viability and Management	Developin g a capable and Developm ent State	Streng then Financi al Sustai nabilit y and further enhan ce Good Gover nance	Municip al Financia I Viability and Manage ment	Provide free basic refuse removal to indigent household s	Number of househo lds receivin g free basic refuse removal	Embed good governan ce and integ rated service delivery t hrough partnershi ps and spatial alignment	All	Direct or Finan ce	1 800	Indigent Report extracted from Vesta Financial System	Last Value	Num ber	1 706	0	0	0	1 706
59	Corpo rate Servic es	A skilled and capable workfor ce to support inclusiv e growth	Municipal Transformati on and Institutional Developmen t	Developin g a capable and Developm ent State	Streng then Financi al Sustai nabilit y and further enhan ce Good Gover nance	Municip al Transfo rmation and Instituti onal Develop ment	The percentag e of a municipali ty's personnel and training budget actually spent on implement ing its workplace skills plan as at 30 June 2020 [(Total	% of personn el and training budget spent on training [(Total expendit ure on training/ total personn el budget) /100] as at 30	Embed good governan ce and integ rated service delivery t hrough partnershi ps and spatial alignment	All	Direct or Corpo rate Servic es	1%	Section 71 In-Year Monthly & Quarterly Budget Statement	Last Value	Perce ntage	1%	0%	0%	0%	1%

							expenditur e on training/to tal personnel budget)/1 00]	June 2020												
60	Finan cial Servic es	A respons ive and accoun table, effective and efficient local government system	Municipal Financial Viability and Management	Developin g a capable and Developm ent State	Streng then Financi al Sustai nabilit y and further enhan ce Good Gover nance	Municip al Financia I Viability and Manage ment	Financial viability measured into municipali ty's ability to meet its service debt obligations as at 30 June 2020 (Short Term Borrowing + Bank Overdraft + Short Term Lease + Long Term Borrowing + Long Term Lease) / Total Operating Revenue – Operating Conditiona I Grant)	Debt to Revenue as at 30 June 2020 (Short Term Borrowi ng + Bank Overdraf t + Short Term Lease + Long Term Borrowi ng + Cong Term Lease) / Total Operatin g Revenue - Operatin g Conditio nal Grant)	Embed good governan ce and integ rated service delivery t hrough partnershi ps and spatial alignment	All	Direct or Finan ce	45%	Annual Financial Statement s, supported by figures as per the VESTA financial system	Last Value	Num ber	20%	0	0	0	20%

61	Finan cial Servic es	A respons ive and accoun table, effective and efficient local government system	Municipal Financial Viability and Management	Developin g a capable and Developm ent State	Streng then Financi al Sustai nabilit y and further enhan ce Good Gover nance	Municip al Financia I Viability and Manage ment	Financial viability measured in terms of outstandin g service debtors as at 30 June 2020 (Total outstandin g service debtors/ revenue received for services)	Service debtors to revenue as at 30 June 2020– (Total outstan ding service debtors/ revenue received for services)	Embed good governan ce and integ rated service delivery t hrough partnershi ps and spatial alignment	All	Direct or Finan ce	33%	Annual Financial Statement s, supported by figures as per the VESTA financial system	Revers e Last Value	Perce ntage	34%	0%	0%	0%	34%
62	Finan cial Servic es	A respons ive and accoun table, effectiv e and efficien t local govern ment system	Municipal Financial Viability and Management	Developin g a capable and Developm ent State	Streng then Financi al Sustai nabilit y and further enhan ce Good Gover nance	Municip al Financia I Viability and Manage ment	Financial viability measured in terms of available cash to cover fixed operating expenditur e as at 30 June 2020 ((Cash and Cash Equivalent s - Unspent Conditiona I Grants - Overdraft) + Short Term Investmen t) /Monthly Fixed Operation al	Cost coverag e as at 30 June 2020 ((Cash and Cash Equivale nts - Unspent Conditio nal Grants - Overdraf t) + Short Term Investm ent) / Monthly Fixed Operatio nal Expendit ure excl (Depreci	Embed good governan ce and integ rated service delivery t hrough partnershi ps and spatial alignment	All	Direct or Finan ce	2.5	Annual Financial Statement s, supported by figures as per the VESTA financial system	Last Value	Num ber	2.9	0	0	0	2.9

							Expenditur e exc (Depreciati on, Amortisati on, & Provision for Bad Debts, Impairmen t & Loss on Disposal of Assets))	ation, Amortis ation, and Provisio n for Bad Debts, Impairm ent and Loss on Disposal of Assets))	unity Service	S										
63	Com munit y Servic es	A respons ive and accoun table, effectiv e and efficien t local govern ment system	Basic Service Delivery	Improving Education , training and innovatio n	Promo te a safe, health y, educat ed and integra ted comm unity	Basic Service Delivery	95% spent of library grant by 30 June 2020 i.t.o approved business plan [(Actual amount spent/Tota I allocation received)x 100]	% of library grant spent by 30 June 2020	Embed good governan ce and integ rated service delivery t hrough partnershi ps and spatial alignment	All	Direct or Com munit y Servic es	95%	Monthly Budget Statement transfers & grant expenditu re (Table SC7) of Section 71 Budget Statement & Detailed Excel Capital Report & Trial Balance from VESTA	Last Value	Perce ntage	95%	10%	25%	50%	95%

64	Com munit y Servic es	All people in south Africa protect ed and feel safe	Basic Service Delivery	Building Safer Communi ties	Promo te a safe, health y, educat ed and integra ted comm unity	Basic Service Delivery	Collect 95% of budgeted income by 30 June 2020 for speeding fines (Excl budgeted debt provision) [(Actual amount collected/t otal amount budgeted) x 100]	% of budgete d income for speedin g fines collecte d by 30 June 2020	Embed good governan ce and integ rated service delivery t hrough partnershi ps and spatial alignment	All	Direct or Com munit y Servic es	95%	Monthly Budget Statement transfers & grant expenditu re (Table SC7) of Section 71 Budget Statement & Balance in savings account	Last Value	Perce ntage	95%	0%	0%	0%	95%
65	Com munit y Servic es	A respons ive and accoun table, effective and efficient local government system	Basic Service Delivery	Developin g a capable and Developm ent State	Streng then Financi al Sustai nabilit y and further enhan ce Good Gover nance	Basic Service Delivery	Collect 95% of budgeted income by 30 June 2020 for resorts (Excl budgeted debt provision)[ (Actual amount collected /total amount budgeted) x100]	% of budgete d income for resorts collecte d by 30 June 2020	Embed good governan ce and integ rated service delivery t hrough partnershi ps and spatial alignment	All	Direct or Com munit y Servic es	95%	Monthly Budget Statement transfers & grant expenditu re (Table SC7) of Section 71 Budget Statement & Detailed Excel Capital Report & Trial Balance from VESTA	Last Value	Perce ntage	95%	10%	40%	70%	95%

66	Com munit y Servic es	A develo pment-orienta ted public service and inclusiv e citizens hip	Basic Service Delivery	Developin g a capable and Developm ent State	Promo te a safe, health y, educat ed and integra ted comm unity	Basic Service Delivery	Submit Business Plan for external funding for sport facilities (excluding libraries) to Portfolio Committe e by June 2020	Number of Business plans submitt ed for Sport facilities to Portfolio Committ ee by June 2020	Increase wellness, safety and tackle social ills	All	Direct or Com munit y Servic es	New KPI	Minutes of Portfolio Committe e Meeting	Carry Over	Num ber	1	0	0	0	1
67	Com munit y Servic es	A respons ive and accoun table, effective and efficient local government system	Good Governance and Public Participation	Developin g a capable and Developm ent State	Streng then Financi al Sustai nabilit y and further enhan ce Good Gover nance	Municip al Transfo rmation and Instituti onal Develop ment	Develop a culture of zero tolerance to corruption and dishonesty by the efficient completio n of disciplinar y steps in terms of the Anti Fraud and Corruption Policy .	% of transgre ssions inititate d in terms of the Anti- Fraud and Corrupti on Policy	Embed good governan ce and integ rated service delivery t hrough partnershi ps and spatial alignment	All	Direct or Com munit y Servic es	100%	Quarterly reports to Portfolio Committe e or EMC when applicable	Stand- Alone	Perce ntage	100 %	100 %	100 %	100 %	100 %
68	Com munit y Servic es	A respons ive and accoun table, effective and efficient local govern	Municipal Transformati on and Institutional Developmen t	Developin g a capable and Developm ent State	Streng then Financi al Sustai nabilit y and further enhan ce Good	Municip al Transfo rmation and Instituti onal Develop ment	Commenc ement of recruitme nt and selection process of all vacant funded positions to ensure sustainabl	Proof of Selectio n and Recruit ment Requisiti on submitt ed to HR within 30 days	Embed good governan ce and integ rated service delivery t hrough partnershi ps and	All	Direct or Com munit y Servic es	New KPI	Signed requisition for filling of vacant position	Stand- Alone	Perce ntage	100 %	100 %	100 %	100 %	100

		ment system			Gover nance		e service delivery within 30 days of vacancy occuring.	of vacancy occuring	spatial alignment											
69	Com munit y Servic es	Sustain able human settlem ents and improv ed quality of househ old life	Basic Service Delivery	Transfor ming Human Settlemen ts	Sustai nable and inclusi ve living enviro nment	Basic Service Delivery	Facilitate 80 % of title deeds transferre d to eligible beneficiari es by 30 June 2020	% of title deeds transferr ed to eligible benefici aries by 30 June 2020	Enable a resilient, sustainabl e, quality and inclusive living environm ent	All	Direct or Com munit y Servic es	New KPI	Proof of submissio n of title deeds to be transferre d	Last Value	Perce ntage	80%	0%	0%	0%	80%
70	Com munit y Servic es	An effectiv e, compet itive and respons ive econo mic infrastr ucture networ k	Local Economic Developmen t	Inclusive Rural Economy	Facilita te an enabli ng enviro nment for econo mic growth	Local Econom ic Develop ment	Monitor the performan ce of Bergrivier Tourism Organisati on in accordanc e with the SLA by 30 June 2020	Number of reports submitt ed from BTO to Portfolio Committ ee by 30 June 2020	Create opportuni ties for growth and jobs	All	Direct or Com munit y Servic es	New KPI	Quarterly reports to Portfolio Committe e	Accum ulative	Num ber	4	1	1	1	1
71	Com munit y Servic es	An effectiv e, compet itive and respons ive econo mic infrastr ucture	Basic Service Delivery	Building Safer Communi ties	Promo te a safe, health y, educat ed and integra ted comm unity	Basic Service Delivery	Facilitate the upgrading of at least 2 play parks in the municipal area by 30 June 2020	Number of play parks upgrade d in municip al area by 30 June 2020	Embed good governan ce and integ rated service delivery t hrough partnershi ps and	All	Direct or Com munit y Servic es	New KPI	Reports submitted to the Portfolio Committe e	Accum ulative	Num ber	2	0	1	0	1

		networ k							spatial alignment											
72	Com munit y Servic es	All people in south Africa protect ed and feel safe	Basic Service Delivery	Building Safer Communi ties	Promo te a safe, health y, educat ed and integra ted comm unity	Basic Service Delivery	Develop a Disaster Managem ent Contingen cy Plan and submit to Portfolio Committe e by 30 June 2020	Number of Disaster Manage ment Conting ency Plans develop ed and submitt ed to Portfolio Committ ee by 30 June 2020	Increase wellness, safety and tackle social ills	All	Direct or Com munit y Servic es	New KPI	Minutes of Portfolio Committe e Meeting	Carry Over	Num ber	1	0	0	0	1
73	Com munit y Servic es	A respons ive and accoun table, effective and efficient local government system	Municipal Transformati on and Institutional Developmen t	Developin g a capable and Developm ent State	Sustai nable Service Deliver y	Municip al Transfo rmation and Instituti onal Develop ment	Develop an Emergenc Y Evacuation Plan for Piketberg Offices and submit to Portfolio Committe e by 30 June 2020	Number of Emergen Cy Evacuati on Plans for Piketber g Offices develop ed and submitt ed to Portfolio Committ ee by 30 June 2020	Embed good governan ce and integ rated service delivery t hrough partnershi ps and spatial alignment	All	Direct or Com munit y Servic es	New KPI	Minutes of Portfolio Committe e Meeting	Carry Over	Num ber	1	0	0	0	1

74	Com munit y Servic es	A respons ive and accoun table, effective and efficient local government system	Basic Service Delivery	Developin g a capable and Developm ent State	Sustai nable Service Deliver Y	Basic Service Delivery	Redesign and develop the Piketberg Town Entrance before 15 December 2019	Number of designs for Piketber g Town Entrance submitt ed to Portfolio Committ ee by 15 Decemb er 2019	Embed good governan ce and integ rated service delivery t hrough partnershi ps and spatial alignment	All	Direct or Com munit y Servic es	New KPI	Minutes of Portfolio Committe e Meeting	Carry Over	Num ber	1	0	0	1	0
75	Com munit y Servic es	A respons ive and accoun table, effective and efficient local government system	Basic Service Delivery	Developin g a capable and Developm ent State	Sustai nable Service Deliver y	Basic Service Delivery	Compile traffic and law enforceme nt festive operationa I plan approved by the Director Communit y Services before 30 September 2019.	Number of traffic and law enforce ment festive operatio nal plan approve d by the Director Commu nity Services before 30 Septem ber 2019.	Embed good governan ce and integ rated service delivery t hrough partnershi ps and spatial alignment	All	Direct or Com munit y Servic es	New KPI	Approved plan signed of by Director Communit y Services	Carry Over	Num ber	1	1	0	0	0

## **Abbreviations**

ART Ante-retroviral treatment

BTO Bergrivier Tourism Association

CBD Central Business District

COGTA The Department of Co-Operative Governance

DEA DP Department of Environmental Affairs and Development Planning

DOE Department of Education

DORA Division of Revenue Act

DSD Department of Social Development

FASD Fetal Alcohol Spectrum Disorder

GPS Global Positioning system

HIV

ICT Information Communication Technology

IDP Integrated Development Plan

IWMP Integrated Waste Management Plan

JPI Joint Planning Initiative

KPA Key Performance Areas

KPI Key Performance Indicators

LDAC Local Drug Action Committee

MERO Municipal Economic Review and Outlook

MFMA Municipal Financial Management Act

MIG Municipal Infrastructure Grant

MTSF Medium Term Strategic Framework

MOU Memorandum of Understanding

MSA Municipal System Act

NBSAP National Biodiversity strategy and Action Plan

NDP National Development Plan

NGO Non governmental organization

## DRAFT BERGRIVIER FOURTH GENERATION IDP – 2017 - 2022

PSDF Provincial Spatial Development Framework

RDP Reconstruction and Development Programme

RGDP Regional Gross Domestic Product

SDF Spatial Development Framework

SEP Socio Economic Programme

SMME Small Medium and Micro Enterprises

TB Tuberculoses

VIP Ventilated Improved Pit

WC Western Cape

WCBDC West Coast Business Development Centre

WCD West Coast District

WCDM West Coast District Municipality

WCED West Coast Education Department

WHO World Health Organization

WTW Water Treatment Works

WWTW Waste Water Treatment Works